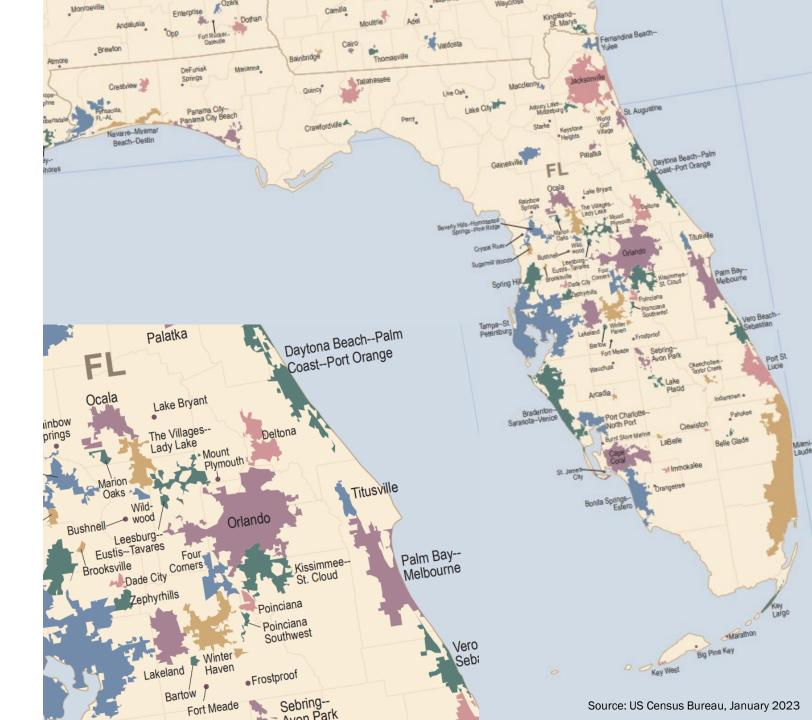
## Presentation & Discussion 2020 Census Impacts on Urbanized Areas

April 2023

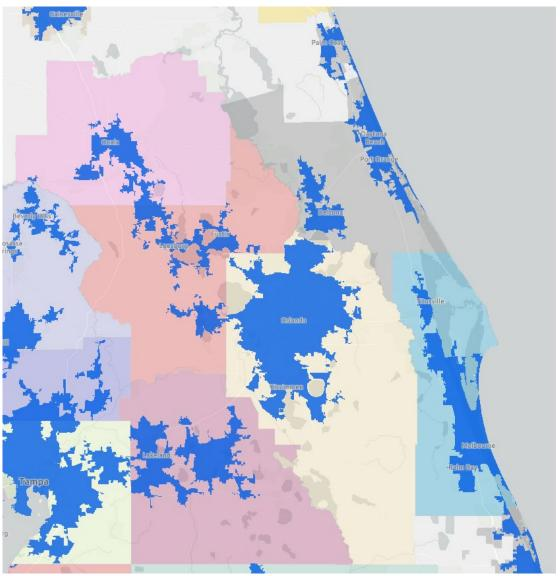


### 2020 Census

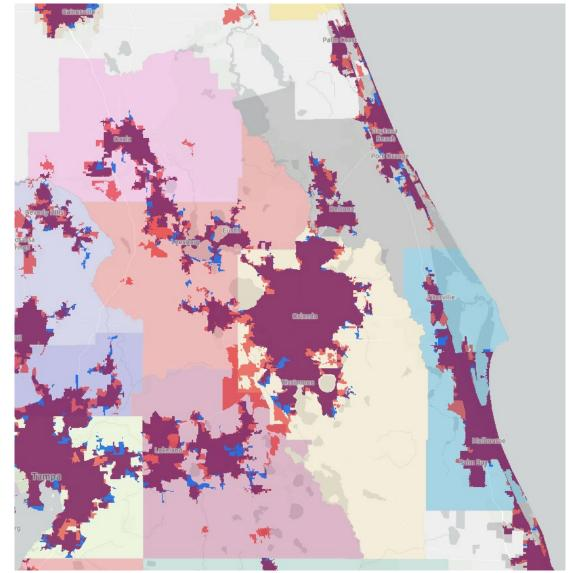
- More People
- Rising Urban Population
- New Urban Areas
- Growing Together



#### 2010 Urban Areas (approved)




2020 Urban Areas (preliminary)

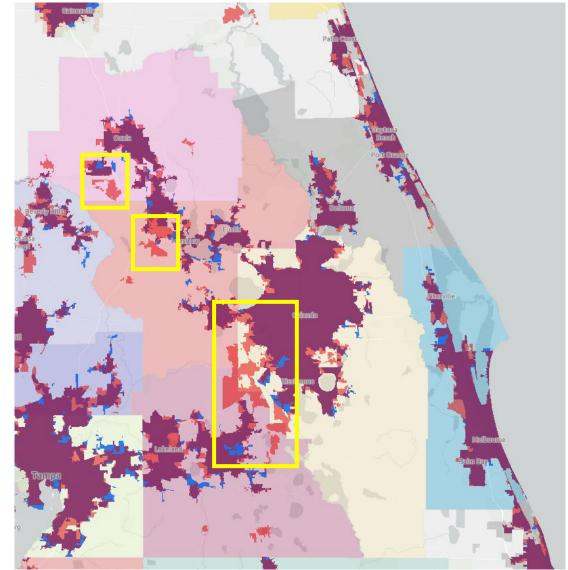


https://fdot.maps.arcgis.com/apps/webappviewer/index.html?id=9ed8524968cc4ac9a08ac175119fd46d

#### 2010 Urban Areas (approved)



2020 Urban Areas (preliminary)



https://fdot.maps.arcgis.com/apps/webappviewer/index.html?id=9ed8524968cc4ac9a08ac175119fd46d

# What does this mean to Florida's 27 MPOs?

Must consider changes to...

**Urban Area Boundaries** 

Metropolitan Planning Areas

**Board Apportionment** 

