

COMMUNITY ADVISORY COMMITTEE AGENDA

June 28, 2017 • 9:30 A.M.



COMMUNITY ADVISORY COMMITTEE MEETING NOTICE

DATE: Wednesday, June 28, 2017

LOCATION: MetroPlan Orlando

David L. Grovdahl Board Room 250 S. Orange Avenue, Suite 200

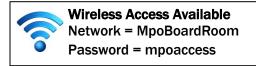
Orlando, FL 32801

**Click here for Directions to Our Office **

TIME: 9:30 a.m.

AGENDA

Thank you for silencing your cell phones during the meeting.



- I. CALL TO ORDER
- II. PLEDGE OF ALLEGIANCE
- III. CHAIRMAN'S COMMENTS Chairman Tom O'Hanlon
- IV. AGENDA REVIEW Ms. Cynthia Lambert
- V. CONFIRMATION OF QUORUM Ms. Cathy Goldfarb
- VI. PUBLIC COMMENTS ON ACTION ITEMS

Comments from the public will be heard pertaining to <u>Action Items</u> on the agenda for this meeting. People wishing to speak must complete a "Speakers Introduction Card" at the reception desk. Each speaker is limited to two minutes. People wishing to speak on other items will be acknowledged under Agenda Item XI.

VII. ACTION ITEMS

A. Approval of May 24, 2017 Meeting Minutes (Tab 1)

Approval is requested of the May 24, 2017 meeting minutes, provided at **Tab 1**.

B. FY 2017/18 - 2021/22 Transportation Improvement Program (Tab 2)

Action is requested by Mr. Keith Caskey, MetroPlan Orlando staff, to recommend approval of the FY 2017/18 - 2021/22 Transportation Improvement Program (TIP). This document includes the transportation projects in the MetroPlan Orlando region that are programmed for funding over the next five years. The draft TIP is included at **Tab 2**. A fact sheet on the TIP, the TIP public hearing summary and the draft TIP approval resolution for the July 12th Board meeting are also included.

C. FY 2022/23 - 2039/40 Prioritized Project List (Tab 3)

Action is requested by Mr. Nick Lepp, MetroPlan Orlando staff, to recommend approval of the FY 2022/23 - 2039/40 Prioritized Project List (PPL). This document includes a list of highway, transportation systems management and operations, bicycle and pedestrian, and transit projects that have been ranked in order of priority. FDOT will use the PPL in developing their FY 2018/19-2022/23 Five Year Work Program. The draft PPL and a fact sheet are found at **Tab 3**.

D. Approval of Revised Community Advisory Committee Bylaws (Tab 4)

The CAC Bylaws Review Subcommittee met on May 24th to conduct the biannual review of the CAC bylaws. Based on this review, there are several recommended revisions to the bylaws, with the primary revision being made to Section 4-D (Removal from Office). All recommended revisions are highlighted by strike-through and underlining in the attached bylaws in **Tab 4**. A fact sheet summarizing major revisions is also included. Action is requested to approve the revised CAC bylaws.

VIII. PRESENTATIONS AND STATUS REPORTS

A. Presentation on Transportation Systems Management & Operations (TSMO) Activities

Ms. Crystal Mercedes, MetroPlan Orlando staff, will give a presentation on the latest Transportation Systems Management and Operations (TSMO) activities underway in the MetroPlan Orlando region.

B. Assessing Property Impacts of Phase I SunRail Stations

Ms. Elizabeth Whitton, MetroPlan Orlando staff, will present results of a SunRail Phase 1 Transit-Oriented Development analysis. Florida State University conducted this research for FDOT Central Office.

IX. GENERAL INFORMATION (Tab 5)

A. PD&E Study Tracking Status Report

A status report tracking the progress of PD&E studies in the MetroPlan Orlando region is enclosed for information purposes.

B. FDOT Quarterly Variance Report

The latest FDOT Quarterly Variance Report for the MetroPlan Orlando region is enclosed.

C. FDOT Monthly Construction Status Report

The latest FDOT monthly construction status report for the Orlando area is enclosed.

D. Air Quality Report

The latest air quality report for the MetroPlan Orlando area will be provided at the meeting.

E. MetroPlan Orlando Board Highlights

Highlights from the June 2017 MetroPlan Orlando Board meeting are enclosed.

X. UPCOMING MEETINGS OF INTEREST

A. Next Community Advisory Committee meeting

The next CAC meeting will be on **August 23, 2017.** Please note that there is **no meeting scheduled in July**.

XI. MEMBER COMMENTS

XII. PUBLIC COMMENTS (GENERAL)

XIII. ADJOURNMENT

In accordance with the Americans with Disabilities Act (ADA), *if any person with a disability as defined by the ADA needs special accommodations* to participate in this proceeding, he or she should contact MetroPlan Orlando staff member Ms. Cathy Goldfarb (contact info below), at least three days prior to the event. In addition, *persons requiring translation services, which are provided at no cost,* should also contact Ms. Goldfarb at least three business days prior to the event. Contact Information: Cathy Goldfarb | (407) 481-5672 x315 | Email: cgoldfarb@metroplanorlando.org | Address: MetroPlan Orlando, 250 S. Orange Avenue, Suite 200, Orlando, Florida, 32801



COMMUNITY ADVISORY COMMITTEE MEETING MINUTES

DATE: Wednesday, May 24, 2017

LOCATION: MetroPlan Orlando

250 S. Orange Avenue, Suite 200

Orlando, Florida 32801

TIME: 9:30 a.m.

Chairman Tom O'Hanlon presided

Members in attendance were:

Ms. Asima Azam, Orange County

Fr. Jabriel Ballentine, Orange County

Mr. Jeffrey Campbell, Seminole County

Ms. Karolyn Campbell, MetroPlan Appointee

Mr. Bill Dehlinger, MetroPlan Appointee

Ms. Sarah Elbadri, City of Orlando

Mr. Russ Hauck City of Altamonte Springs

Mr. Mark Loeb, MetroPlan Appointee

Mr. Christopher Maier, MetroPlan Appointee

Mr. Robert McKey, MetroPlan Appointee

Mr. Atlee Mercer, Osceola County

Ms. Theresa Mott, City of Apopka

Mr. R.J. Mueller, MetroPlan Appointee

Mr. Thomas O'Hanlon, Seminole County

Mr. Brindley Pieters, Seminole County

Ms. Lisa Portelli, MetroPlan Appointee

Ms. Marissa Salas, MetroPlan Appointee

Mr. Dan Stephens, MetroPlan Appointee

Mr. Tony Tizzio, Seminole County

Mr. Keith Trace, City of St. Cloud

Mr. Scott Zubarik, MetroPlan Appointee

Members not in attendance were:

Ms. Keri Caffrey, MetroPlan Appointee

Mr. Tyghe (T.J.) Legacy-Cole, MetroPlan Appoint

Mr. Gregory Eisenberg, MetroPlan Appointee

Mr. Brady Lessard, City of Sanford

Mr. Hector Lizasuain, Osceola County

Mr. Casmore Shaw, Osceola County

Mr. Wade Vose, Orange County

Mr. Adam Valencic, MetroPlan Appointee

Ms. Venise White, MetroPlan Appointee

Vacant, City of Kissimmee

Others in attendance were:

Ms. Carol Scott, Florida's Turnpike Enterprise

Ms. Kellie Smith, FDOT

Mr. Myles O'Keefe, LYNX

Mr. Keith Caskey, MetroPlan Orlando

Mr. Nick Lepp, MetroPlan Orlando

Mr. Harry Barley, MetroPlan Orlando

Mr. Gary Huttmann, MetroPlan Orlando

Ms. Cynthia Lambert, MetroPlan Orlando

Ms. Cathy Goldfarb, MetroPlan Orlando

A complete listing of other attendees may be obtained upon request.

I. CALL TO ORDER

Chairman Tom O'Hanlon called the Community Advisory Committee meeting to order at 9:30 a.m.

II. PLEDGE OF ALLEGIANCE

Mr. Brindley Pieters led the Committee in the Pledge of Allegiance.

III. CHAIRMAN'S COMMENTS

Chairman O'Hanlon welcomed everyone and thanked them for attending.

IV. AGENDA REVIEW

Ms. Cynthia Lambert told CAC members that the CAC Bylaws Task Force met right before the CAC meeting and the information on the proposed revisions would be presented at the June meeting. She reported that the Corrine Drive Complete Streets Study survey closes on May 30th and they have had a lot of public participation, with over 1700 surveys completed so far. She added that the survey could be accessed online at the MetroPlan Orlando website. Mr. Dan Stephens told committee members that the City of Kissimmee is conducting a study on Central Avenue and information on that study could be found on the City of Kissimmee website. Ms. Lambert called attention to the items in the supplemental folders which included additional information for the FDOT Construction Report, the Air Quality update including a memo on monitoring sites, and print outs of the project lists for the 2040 Long Range Transportation Plan.

V. CONFIRMATION OF QUORUM

Ms. Cathy Goldfarb confirmed that a quorum was present.

VI. PUBLIC COMMENTS ON ACTION ITEMS

None.

VII. ACTION ITEMS

A. Approval of April 26, 2017 Meeting Minutes

Approval was requested of the April 26, 2017 meeting minutes, which were provided. Mr. Dan Stephens called attention to a typo on page two where Ms. Nikhila Rose was listed as a MetroPlan Appointee as opposed to MetroPlan staff.

MOTION: Mr. Atlee Mercer moved for approval of the April 26, 2017 meeting minutes as amended. Fr. Jabriel Ballentine seconded the motion, which passed unanimously.

B. 2040 Long Range Transportation Plan Amendments

Mr. Nick Lepp, MetroPlan Orlando staff, requested approval of amendments to add several new projects to the 2040 Long Range Transportation Plan (LRTP) Cost Feasible Plan. More information on these projects was provided. Mr. Lepp told committee members that the amendments were major and would require them to go through the public hearing process. The public hearing was scheduled for Monday, June 5, 2017 in conjunction with the TIP Public Hearing. Mr. Lepp noted that the projects requested in the amendment would not impact cost feasibility. He reviewed the projects included in the request. Ms. Lisa Portelli asked how someone would know if bike lanes are included in the projects. Mr. Lepp responded that project specific planning, such as bike lanes, was determined later in the process.

MOTION: Mr. Scott Zubarik moved for approval of the amendments to the 2040 Long Range Transportation Plan. Mr. Tony Tizzio seconded the motion, which passed unanimously.

VIII. PRESENTATIONS AND STATUS REPORTS

A. Preview of FY 2017/18 - 2021/22 Transportation Improvement Program

Mr. Keith Caskey, MetroPlan Orlando staff, presented a preview of the new FY 2017/18 -2021/22 Transportation Improvement Program (TIP). Copies of the FDOT highway, TSMO, bicycle and pedestrian, transit and commuter rail sections of the TIP were provided. A copy of the FY 2021/22 - 2039/40 Prioritized Project List (PPL) that was adopted last year and has been updated to show the latest project phases that have been funded based on the new TIP was also provided. The TIP will be presented for approval at the June 28th CAC meeting. Mr. Caskey provided a brief background on the Transportation Improvement Program noting that the TIP is updated annually. He reviewed the projects that have had changes from the previous TIP. Mr. Caskey reported that major toll roads are not included on the Prioritized Project List due to being funded by toll revenue. He called attention to a policy change that now allowed up to 30% of District Dedicated Revenue (DDR) funds to be allocated for premium transit projects. Discussion ensued regarding SunRail Phase III as the number one premium transit project, removal of the SR 417 project, advancing bicycle and pedestrian projects, how premium transit projects were ranked, and what was the CFX laser scanner. Mr. Caskey explained that the SR 417 project was removed due to lack of local support. He added that 4P applications need to be submitted in order to advance projects and premium transit projects needed to be in the LRTP. Mr. Atlee Mercer recently attended a demonstration on the laser scanner and he explained that the scanner was a new, efficient technology used to measure traffic homicide locations. Mr. Rob

McKey asked Mr. Caskey to explain the steps in the project process. Mr. Caskey responded that there are four basic steps PD&E, design, right-of-way acquisition, and construction and the process usually took eight to ten years to complete. Mr. Jeffrey Campbell asked who to contact for information about a specific project. Mr. Caskey responded that the project manager was the best option for project specific information. Ms. Lambert added that CFLRoads.com was also a good resource for project information. Mr. R. J. Mueller inquired about the project origination process. Mr. Caskey responded that the FDOT ETDM process, which reviews potential projects for their environmental impact, was the first step in the process along with then adding projects to the LRTP.

B. Preview of 2021/22 - 2039/40 Prioritized Project List

Mr. Nick Lepp, MetroPlan Orlando staff, presented a preview of the new FY 2022/23 - 2039/40 Prioritized Project List (PPL). This year, the PPL must be submitted to FDOT in July and will be presented to the committees and board for approval in the June/July committee and board meetings. A copy of the draft PPL was provided. Mr. Lepp reviewed the purpose of the Prioritized Project List, the SU funding policy, the project application tool, and the top projects in the various categories. He noted the new Off-System Complete Street category that had been added. Mr. Dan Stephens asked how this new list would impact funding for projects. Mr. Lepp responded that the Off-System Complete Street list would require local funding participation and work on prioritizing the list would be conducted in the future. Discussion ensued regarding the NeoCity Loop, the Safe-Routes-to-School program, project application data, and where the applications go, prioritizing projects, and the City of Orlando Bike share program. Ms. Lisa Portelli noted that she has been tracking traffic data at school sites, but did not have an agency to submit Safe-Routes-to-School applications. She asked in MetroPlan Orlando could assist with the application process. Mr. Lepp responded that MetroPlan Orlando could assist with the application process. He added that he did not have information regarding the City of Orlando Bike Share program, but could get back to Mr. Mueller with that information.

Mr. Rob McKey commented on traffic issues traveling on Florida's Turnpike to I-75 when he travels from Ocoee to the Villages. He asked if there were any plans to widen that road to accommodate the traffic volume. Ms. Carol Scott responded that the new interchange at Mineola was opening that should help mitigate traffic in the area and design work has been done on further phases of the Turnpike to the Leesburg toll plaza. Mr. McKey added that funding that is being allocated to landscaping could possibly be diverted to the road project. Ms. Scott responded that DOT has a policy set for landscaping that requires a percentage of the project funding specifically for landscaping.

IX. GENERAL INFORMATION

A. FDOT Monthly Construction Status Report

The latest FDOT monthly construction status report for the Orlando area was provided.

B. Air Quality Report

The latest air quality report for the MetroPlan Orlando area was provided at the meeting.

C. MetroPlan Orlando Board Highlights

Highlights from the May 2017 MetroPlan Orlando Board meeting were provided.

X. UPCOMING MEETINGS OF INTEREST

A. Next Community Advisory Committee meeting

The next CAC meeting will be on June 28, 2017.

B. Public Hearing for FY 2017/18-2021/22 Transportation Improvement Program & 2040 Long Range Transportation Plan Amendments

A public hearing to review the FY 2017/18-2021/22 TIP and amendments to the 2040 LRTP was held on Monday, June 5, 2017 in the MetroPlan Orlando Board Room, 250 South Orange Avenue, Suite 200, Orlando, FL 32801. Maps were available for review at 5:30 p.m. and the public hearing began at 6:00 p.m.

XI. MEMBER COMMENTS

Mr. Jeffrey Campbell commented on the number of issues locally in terms of bicycle and pedestrian collisions with trains. Mr. Dan Stephens commented that Mr. Mighk Wilson, MetroPlan Orlando staff, had researched information on rails and trails, where trails were built adjacent to rail lines. Mr. Gary Huttmann added that he did not know how local rail incidents compared to other areas, but local incident data most likely is reported to the Commuter Rail Commission.

Mr. Bill Dehlinger commented that he would like an update on SunRail. Chairman O'Hanlon requested a SunRail update at the next CAC meeting.

Fr. Jabriel Ballentine commented that based on his experience in other areas with rail systems, expectations from local residents for SunRail, which is a commuter rail system, were more in line with how a light rail system would perform.

Mr. Tony Tizzio commented that a task force formed many years ago had looked at the rails and trails issue.

Mr. Atlee Mercer commented that there is an education process in terms of implementing a new rail system and people learn over time what not to do, such as stopping on the tracks.

Mr. Mark Loeb commented that transit-oriented development should help with SunRail ridership numbers. He noted that \$2 billion had already been invested in transit-oriented development locally. Mr. Loeb added that low gas prices impact ridership negatively as well.

Ms. Lisa Portelli asked if there could be a presentation at a future meeting explaining the barriers to constructing trails adjacent to rail lines.

Mr. Dan Stephens told CAC members that he could forward them a report he did 5-6 years ago on the success or failure of a transit system.

	None.					
l.	ADJOURNMENT					
	There being no further business, the meeting adjourned at 10:57 a.m.					
	Respectfully transcribed and submitted by Ms. Cathy Goldfarb, MetroPlan Orlando.					
	Approved this 28th day of June 2017.					
	Mr. Tom O'Hanlon, Chairperson					
	Ms. Cathy Goldfarb, Senior Board Services Coordinator					

XII.

PUBLIC COMMENTS (GENERAL)

As required by Section 286.0105, Florida Statutes, MetroPlan Orlando hereby notifies all interested parties that if a person decides to appeal any decision made by MetroPlan Orlando with respect to any matter considered at such meeting or hearing, he or she may need to ensure that a verbatim record is made to include the testimony and evidence upon which the appeal is to be based.



Board Action Fact Sheet

Meeting Date: July 12, 2017

Agenda Item: IX.A (Tab 2)

Roll Call Vote: Yes

Action Requested: Board approval is requested for the FY 2017/18 - 2021/22

Transportation Improvement Program (TIP) and Resolution No. 17-04.

Reason: Approval of the TIP by the Board is required before the TIP can be

submitted to FDOT and other state and federal agencies by the July

deadline.

Summary/Key Information: The FY 2017/18 - 2021/22 TIP includes:

 Over \$2.8 billion in federal and state funds for highway projects, including new phases for the I-4 Beyond the Ultimate projects

- Over \$525 million in funding for Florida's Turnpike Enterprise projects, including managed toll express lanes on Florida's Turnpike and PD&E studies for the Colonial Parkway
- Nearly \$33 million in federal and state funds for Transportation System Management & Operations (TSMO) projects
- Over \$92 million in federal and state funds for bicycle and pedestrian projects, including segments of Shingle Creek Trail in Orange and Osceola Counties
- Nearly \$1 billion in federal and state funds for transit projects
- Nearly \$300 million in federal and state funds for commuter rail projects
- Over \$200 million in federal and state funds for aviation projects

MetroPlan Budget Impact: None

Local Funding Impact: Over \$2.7 billion in locally funded projects included in the TIP

Committee Action: CAC: to be determined

TSMO: to be determined TAC: to be determined MAC: to be determined

Staff Recommendation: Recommends approval

Supporting Information: These documents are provided at Tab 2:

Draft FY 2017/18 - 2021/22 TIP

Proposed Board Resolution No. 17-04

Comments from TIP public hearing



RESOLUTION NO. 17-04

SUBJECT: ENDORSEMENT OF FY 2017/18 - 2021/22 TRANSPORTATION IMPROVEMENT PROGRAM

WHEREAS, MetroPlan Orlando is the organization designated by the Governor as being responsible, together with the State, for carrying out the provisions of 23 U.S.C. 134, as provided in 23 U.S.C. 104 (f) (3), and capable of meeting the requirements of Section 3 (a) (2) and (e) (1), and 4 (a), and 5 (9) (1) and (1) of the Federal Transit Act 49 U.S.C. 1602 (a) (2) and (e) (1), 1603 (a) and 1604 (9) (1) and (1); and

WHEREAS, the Transportation Improvement Program, including the annual element, shall be endorsed annually by the MetroPlan Orlando Board and submitted (1) to the Governor and the Federal Transit Administrator and (2) through the State to the Federal Highway Administrator as provided in 23 U.S.C. 450.316;

NOW, THEREFORE, BE IT RESOLVED by the MetroPlan Orlando Board that the FY 2017/18 - 2021/22 Orlando Urban Area Transportation Improvement Program (TIP) is hereby endorsed as an accurate representation of the area's priorities as developed through a continuing, comprehensive planning process carried on cooperatively by the State and local communities in accordance with the provisions of 23 U.S.C. 134.

PASSED AND DULY ADOPTED this 12th day of July, 2017.

CERTIFICATE

The undersigned duly qualified as Chairman of the MetroPlan Orlando Board certifies that the foregoing is a true and correct copy of a Resolution adopted at a legally convened meeting of the MetroPlan Orlando Board.

	Honorable Bob Dallari, Chairman
Attest:	
Cathy Goldfarb, Sr. Board Services Coordinator and Recording Secretary	



FY 2017/18-2021/22 TRANSPORTATION IMPROVEMENT PROGRAM/ 2040 LONG RANGE TRANSPORTATION PLAN AMENDMENTS

PUBLIC HEARING SUMMARY OF COMMENTS

DATE: Monday, June 5, 2017 TIME: 5:30 p.m. – Map Review

6:00 p.m. - Public Hearing

LOCATION: MetroPlan Orlando Board Room

250 S. Orange Avenue, Suite 200

Orlando, Florida 32801

Those in attendance were:

Ms. Carol Scott, Florida Turnpike Enterprises

Ms. Kellie Smith, Florida Department of Transportation

Mr. Steven Sukon, II, Florida Hospital

Mr. Jignesh Patel, RNV,LLC

Ms. Beverly Sanchez, UCF Graduate Student

Mr. Hector Guerrero, Tran Systems

Ms. Veronica Brezina, Orlando Business Journal

Mr. Rob Best, OM Engineering Services

Mr. Renzo Nastasi, Orange County

Mr. John Hancoth, Orange Tech

Ms. Teresa Price, Jacobs Engineering Group

Mr. Scott Stewart, WBQ Design and Engineering

Ms. Kayla Mitchell

Mr. Gordon Spears

Ms. Adilia Richmond, UCF

Ms. Sarah Elbadri, MetroPlan Orlando CAC member

Staff in attendance:

Mr. Keith Caskey, MetroPlan Orlando Staff

Mr. Nick Lepp, MetroPlan Orlando Staff

Mr. Eric Hill, MetroPlan Orlando Staff

Ms. Mary Ann Horne, MetroPlan Orlando Staff

Ms. Lisa Smith. MetroPlan Orlando Staff

Mr. Keith Caskey, MetroPlan Orlando Staff opened the public hearing at 6:00 p.m. and introduced MetroPlan Orlando staff members in attendance. Mr. Keith Caskey provided an overview of the draft

FY 2017/18/17-2021/22 Transportation Improvement Plan. The plan includes highway, transit, aviation and bicycle/pedestrian projects that are programmed for funding over the next five years. Mr. Caskey also reviewed local toll road projects, which normally are not included due to the projects being self-funded through toll revenue.

Mr. Nick Lepp, MetroPlan Orlando staff, provided an overview of the Long Range Transportation Plan (LRTP). He explained that the LRTP is the vision document for all modes of transportation planned out to the year 2040. Mr. Lepp discussed the six projects that will be added to the cost feasible plan. He explained that in order to be compliant with federal legislation, the cost feasible table was revised and now gives project costs in year of expenditure for each phase of a project in the plan. Following the presentation, Mr. Lepp opened the floor for public comments on both the proposed draft of the FY 2017/18-2021/22 Transportation Improvement Plan and the 2040 LRTP.

The following comments were received:

<u>Verbal Comments at Public Hearing:</u> Mr. Gordon Spears, 1626 Baltimore Avenue, Orlando, FL 32803. Mr. Spears stated that there is a real need for protected bike lanes that are totally separate from vehicle lanes for safety and life-saving purposes. He expressed support of the northern extension of Lymmo. Mr. Spears opposed the planned expressway for east Orange County that parallels Highway 50. He did not feel that it is warranted by the current traffic; would compromise the rural character of the area by opening up unwanted development; and is contrary to the longstanding Orange County moratorium on extending the urban service area east of the Econ.

<u>Verbal Comments at Public Hearing:</u> Ms. Sarah Elbadri, 335 North Magnolia Avenue, Suite 1509, Orlando, FL. Ms. Elbadri expressed concern that \$200,000 was vetoed from the state budget for context sensitive improvements to Pine Hills and Silver Star Roads. She questioned staff as to how the loss of that funding would affect the project in the Transportation Improvement Plan or in the Long Range Transportation Plan. Mr. Lepp responded that if the project is on the Prioritized Project List (PPL) and out of the state budget, the project could still be funded by MetroPlan Orlando and that staff would have to check on the current status of the project.

RECEIVED VIA EMAIL DURING PUBLIC COMMENT PERIOD:

No emails were received during the public comment period.


Mr. Caskey called for any additional comments; there being none the public hearing was closed at 6:35 p.m.

Transcribed and recorded by Lisa Smith, Recording Secretary

Draft

FY 2017/18 - 2021/22 Orlando Urban Area Transportation Improvement Program





FY 2017/18-2021/22 Orlando Urban Area

Transportation Improvement Program

Prepared By

MetroPlan Orlando

To be presented to the MetroPlan Orlando Board for approval on July 12, 2017

This report was prepared under the FY 2016/17 Orlando Urban Area Unified Planning Work Program Element 300. It was financed by a grant through the U.S. Department of Transportation in conjunction with the Florida Department of Transportation and local governments of the Orlando Urban Area.

This data was developed for use by MetroPlan Orlando for planning purposes. MetroPlan Orlando is not liable for any direct, indirect, special, incidental or consequential damages (such as, but not limited to damages for loss of profits, business, savings or data) related to the use of this product or data, or its interpretation. This information is publicly available, and is provided with no warranty or promises of any kind whatsoever, expressed or implied, including warranties for merchantability or fitness for a particular purpose. While every effort is made to confirm the accuracy of the data and any analytical methods used to develop the data, no assurance of accuracy can be or is given. By using this data in any way, the User is acknowledging this limitation, and is agreeing to use the data at his or her own risk.


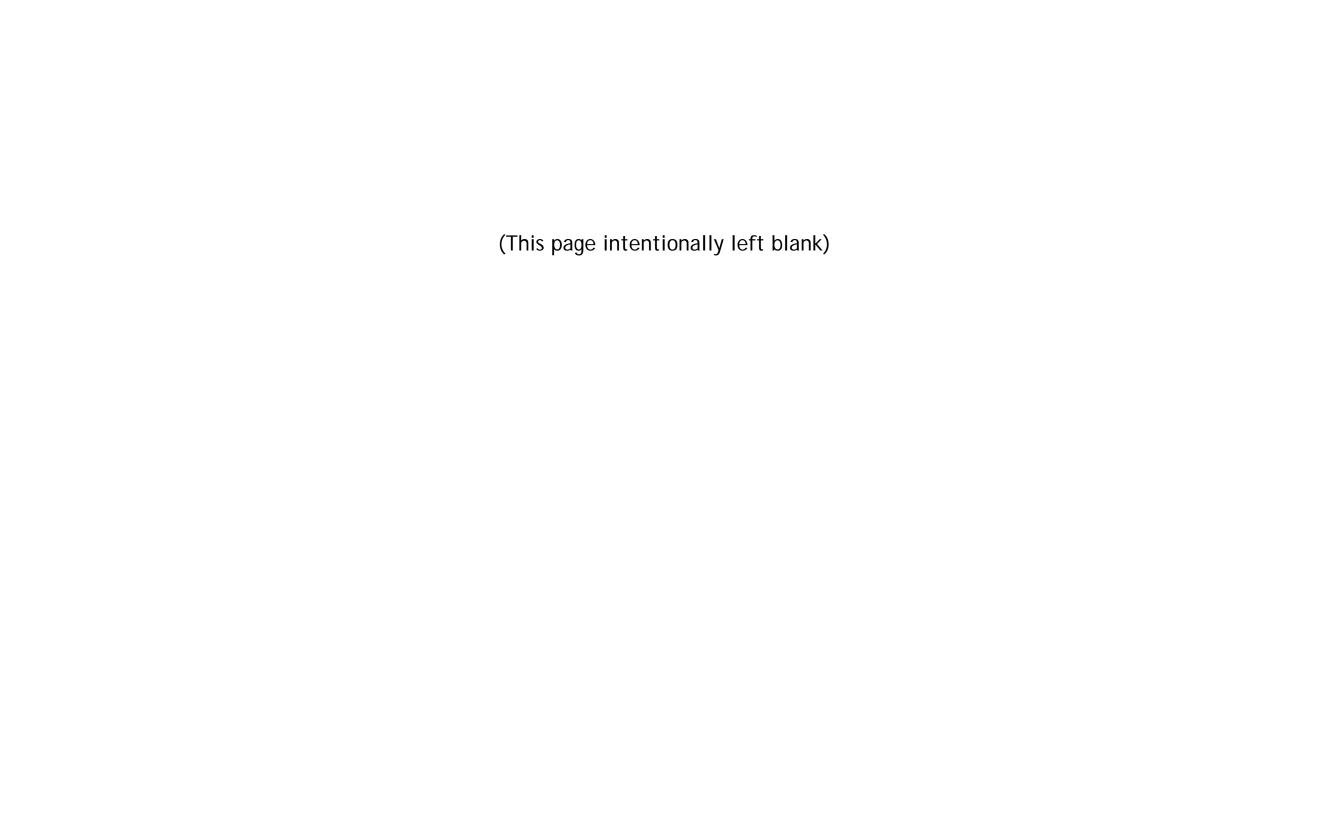


Table of Contents

Section Number				
1	Executive Summary	I-1		
II	Regionally Significant Highway Projects	II-1		
III	Financial Summary	III-1		
IV	Interstate Highway Projects	IV-1		
٧	State Highway Projects	V-1		
VI	Toll Road Projects	VI-1		
VII	Transportation Systems Management & Operations Projects	VII-1		
VIII	Maintenance Projects	VIII-1		
IX	Bicycle & Pedestrian Projects	IX-1		
X	Locally Funded Highway Projects	X-1		
XI	Aviation Projects	XI-1		
XII	Transit Projects	XII-1		
XIII	Commuter Rail Projects	XIII-1		
XIV	Transportation Disadvantaged Projects	XIV-1		
XV	Transportation Planning Projects	XV-1		
XVI	Miscellaneous Projects	XVI-1		
XVII	Abbreviations & Acronyms	XVII-1		



Section I

MetroPlan Orlando Transportation Improvement Program Executive Summary

Executive Summary

I. Purpose of the TIP

The purpose of MetroPlan Orlando's Transportation Improvement Program (TIP) is to identify all federal and state funded transportation projects that have been scheduled for implementation in the Orlando Urban Area (Orange, Seminole and Osceola Counties) during the FY 2017/18 - 2021/22 time period. The projects listed in the TIP include improvements to the area's highway, transit, and aviation systems. Rail projects are also included. All regionally significant projects requiring FHWA or FTA approval are included in the TIP. Some locally funded projects are included as well, for information purposes, and the local governments and agencies in the area are contacted each year to obtain this information. The TIP also identifies the transportation disadvantaged projects, as well as the bicycle and pedestrian facilities, sidewalks, and other enhancement projects scheduled during this time period. The TIP has been prepared in accordance with Title 23 CFR Part 450 and Title 49 CFR Part 613.

II. Financial Plan

The TIP is financially constrained for each year in accordance with Title 23 CFR Part 450.324 (e and h). The federal and State-funded projects contained in the TIP are taken from the FDOT Five Year Work Program, which is financially constrained. The projects within the TIP are financially feasible, and the federally funded projects identified in the TIP can be implemented using current and proposed revenue sources based on FDOT's Tentative Five Year Work Program and locally dedicated transportation revenues. Project costs reported in the TIP are in Year of Expenditure (YOE) dollars, which takes into account the inflation rate over the five years covered by the TIP.

III. Project Selection

The projects included in the TIP are priorities of MetroPlan Orlando, and have been drawn from MetroPlan Orlando's adopted Long Range Transportation Plan. The process used in prioritizing the projects is described below in Section V, and is consistent with federal requirements in 23 C.F.R. 450.330(c). These prioritized projects were approved by the MetroPlan Orlando Board in September 2016, and were forwarded to FDOT to be used in developing their FY 2017/18 - 2021/22 Tentative Five Year Work Program.

IV. Consistency with Other Plans

All projects included in the TIP have been drawn from MetroPlan Orlando's adopted Long Range Transportation Plan, as stated above. The TIP projects are consistent with the Florida Department of Transportation's (FDOT) Adopted Work Program. They are also consistent with the local transit authority's transit development plan, the local airport master plans, the local expressway authority's master plan, and the approved comprehensive plans of the local governments located within the Orlando Urban Area.

V. Project Priority Statement

The process of compiling each TIP begins with the development of the Prioritized Project List (PPL) the previous year. This document, which is updated each year, contains a list of unfunded highway, transit, and bicycle and pedestrian projects that have been prioritized for funding based on the criteria that are described in detail below. The FY 2021/22 - 2039/40 PPL, which was adopted by MetroPlan Orlando in September 2016, was used by FDOT in developing the FY 2017/18 - 2021/22 Tentative Five Year Work Program based on the priority of the projects. That Five Year Work Program was then used to develop this TIP.

Highway Projects

In preparing the highway section of the FY 2021/22 - 2039/40 PPL, the MetroPlan Orlando Board and its subsidiary committees developed two separate lists of unfunded major highway projects that have been prioritized for funding based on their potential to help relieve traffic congestion in the area. These projects are considered to be cost feasible in MetroPlan Orlando's 2040 Long Range Transportation Plan (LRTP).

The first list includes major capacity improvements to I-4 that involve adding four managed toll lanes along with six general use lanes in the I-4 corridor. The second list includes the Surface Transportation Program (STP) projects, which are improvements to major arterials within the urban area, primarily on the state road system). These projects include traditional road widening projects as well as non-capacity multimodal Context Sensitive projects that utilize a combination of bicycle & pedestrian, transit and intersection improvements to improve traffic flow on constrained roadways without adding lanes.

Transportation Systems Management and Operations Projects

A list of Transportation Systems Management & Operations (TSMO) projects is also included in the PPL. These are relatively low-cost projects that alleviate traffic congestion on existing roadways without adding capacity and utilize such methods as adding turn lanes at intersections, computerized traffic signal systems, dynamic message signs, etc. The TSMO category includes projects pertaining to incident management, Transportation Demand Management, and other related activities.

Bicycle and Pedestrian Projects

The list of bicycle and pedestrian projects in the PPL includes local and regional trail projects that can be used by cyclists and pedestrians for recreational and/or commuting purposes, on-street bicycle lanes, sidewalk improvements, particularly for safety purposes around elementary schools, and other projects that will improve overall bicycle and pedestrian mobility.

Transit Projects

The list of transit projects includes what are known as "premium transit" projects. These projects are defined by the Federal Transit Administration as "transit modes that provide higher comfort, capacity, speed and frequency than typical local bus operations or create a positive perception to users." Projects meeting this definition include commuter rail, light rail, bus rapid transit (BRT), streetcars, etc. The PPL transit section also includes ongoing federal formula transit projects pertaining to the fixed-route bus service operated by LYNX, the local transit provider. Fixed-route bus service is not considered to be premium transit.

MetroPlan Orlando has adopted a policy of using up to 30% of its state DDR funds for the operation of premium transit projects beginning in FY 2020/21. In order to qualify for the DDR funds, the projects must be identified as cost feasible in the 2040 LRTP, and must have gone through either an Alternatives Analysis or similar analysis to evaluate measures of effectiveness, costs and benefits with study results being incorporated in the LRTP. The transit projects in the PPL are divided into four categories and ranked separately based on the types of the projects and the status of the planning/feasibility studies for the projects. The four transit project categories include:

Category A: Projects identified as premium transit in the 2040 LRTP with adopted transit planning/feasibility studies; eligible for DDR operating funds

Category B: Projects requiring planning/feasibility studies; premium transit status and eligibility for DDR operating funds to be determined

Category C: Enhancements to LYNX's fixed route bus system; not premium transit and not eligible for DDR operating funds

Category D: Unranked ongoing federal formula transit projects; not premium transit and not eligible for DDR operating funds

TRIP Projects

A list of candidate projects for Transportation Regional Incentive Program (TRIP) funds is also included in the PPL. TRIP funds are state funds provided for the purpose of improving growth management planning and increasing available funding for regionally significant transportation facilities in regional transportation areas. Under this program, FDOT will provide up to 50% of the total cost of selected regional transportation projects, with the balance coming from local match funds. (Some projects on the TRIP list are also on the STP list, and these projects are highlighted on both lists.) The TRIP projects in the PPL include highway and transit projects.

Prioritization Methodology

The process of prioritizing the highway, bicycle and pedestrian, transit and TRIP projects in the PPL is the responsibility of MetroPlan Orlando's Technical Advisory Committee (TAC). TSMO projects are prioritized by the TSMO Advisory Committee. These committees rank the projects based on such factors as the need for the projects in relieving traffic congestion and/or improving safety, the readiness of the projects for implementation, the cost and availability of funding for the projects, and the balance of funding equity among the three counties.

Once the draft PPL has been compiled, it is reviewed by the TAC and TSMO Advisory Committees as well as by the Community Advisory Committee (CAC) and the Municipal Advisory Committee (MAC). The PPL is then reviewed by the Regional Leadership Council (RLC), comprised of the officers of the four advisory committees and the MetroPlan Orlando Board, which makes its recommendation to the MetroPlan Orlando Board, and the Board gives final approval to the PPL before it is submitted to FDOT.

MetroPlan Orlando has created an online Project Application Tool (PAT) for TAC and TSMO representatives to use to streamline the information-gathering process for new projects being submitted for inclusion in the PPL. Once a representative has completed the online application, the PAT creates a Priority Projects Programming Process (4P) application that can be submitted to FDOT. This is helpful in moving projects forward, since a PPL project must have the 4P application submitted to FDOT by the sponsoring jurisdiction in order for the project to be eligible for programming in FDOT's Five Year Work Program and the TIP once funding becomes available.

The PAT also compiles data inputs for each project and produces reports that can be used by TAC and TSMO representatives and by MetroPlan Orlando staff to review and evaluate projects as part of the prioritization process. These data inputs pertain to such factors as:

- Current and future volume/capacity ratios
- Annual average daily traffic (AADT) and truck volume
- Crash data (rate, intensity, density)
- Land use context (population and employment concentrations)
- Planning consistency (LRTP, comprehensive plans, etc.)
- Environmental sensitivity (wetlands and natural lands)
- Environmental justice (neighborhood demographics)
- Local funding contribution

It should be emphasized that the PAT does <u>not</u> automatically prioritize the projects in the PPL or dictate outcomes to decision makers on how projects should be ranked. As previously described, decisions on project prioritization are initially recommended by the TAC and TSMO committees, with input from the CAC, MAC and RLC, and are ultimately approved by the MetroPlan Orlando Board.

Funding Allocation

For the purpose of the FY 2021/22 - 2039/40 PPL, MetroPlan Orlando's policy was to divide the SU funding allocation for the transportation improvements for FY 2021/22 based on a percentage split of 32% for highway projects, 30% for transit projects, 21% for TSMO projects, and 17% for bicycle and pedestrian projects. In addition, up to 30% of MetroPlan Orlando's DDR funds can be allocated for the operation of the premium transit projects that are identified in the 2040 LRTP. The remaining DDR funds are combined with the SU funds for the highway projects.

As stated earlier, the projects included in the TIP are consistent with FDOT's Five Year Work Program, and are financially feasible based on the availability of the funds in each funding category. These projects represent the project priorities established by MetroPlan Orlando. The list of transportation projects in the PPL is reevaluated annually by the MetroPlan Orlando Board and its advisory committees.

VI. Regionally Significant Projects

The list of federal and state-funded highway projects considered by MetroPlan Orlando to be of regionally significant size and scope, along with their implementation status, is shown in Section II of the TIP. In addition, the implementation of the projects contained in the TIP is monitored in reports published by FDOT on a quarterly basis.

VII. Previous Conforming Projects

This does not apply. The Orlando Urban Area is currently in attainment for all air pollutants, and has been since before the 1990 Clean Air Act Amendments were enacted.

VIII. Public Involvement

MetroPlan Orlando has a Community Advisory Committee (CAC) that meets on a regular basis. The members of the CAC are private citizens with an interest in the transportation issues affecting the area. These individuals receive information on transportation issues from the MetroPlan Orlando staff and other agencies, and provide input to the local governing bodies regarding these issues. The CAC assists the MetroPlan Orlando Board in developing transportation-related goals and objectives for shaping the urban environment, and also conducts public information programs. The meetings of the MetroPlan Orlando Board and its advisory committees are all open to the public, and provide opportunities for public comments. In addition, public hearings are held during the development of the Long Range Transportation Plan to give private citizens an opportunity to provide input on the Plan before it is approved by the MetroPlan Orlando Board. MetroPlan Orlando's public information process also includes such activities as publishing a transportation annual report, holding periodic news conferences and public hearings on transportation issues, and publishing transportation-related newsletters.

In regard to public involvement as related to the TIP, the TIP is reviewed and approved by the CAC, the TAC, the Transportation Systems Management and Operations (TSMO) Advisory Committee, the Municipal Advisory Committee (MAC), and the MetroPlan Orlando Board at meetings that are open to the public. On June 5, 2017, the FY 2017/18 - 2021/22 TIP was presented at a public hearing before being adopted by the MetroPlan Orlando Board.

The TIP is also made available on MetroPlan Orlando's web site. This meets the public hearing requirements of 49 U.S.C. Section 5307(c), and the public notice of public involvement activities and the time established for public review and comment on the TIP satisfies the program of projects requirements of the Federal Transit Administration's Urbanized Area Formula Program. In addition, FDOT presents the Five Year Work Program at a public hearing before the Work Program is adopted.

IX. Certification

The latest federal certification review of the transportation planning process in the Orlando Urban Area by FHWA and FTA was conducted in February 2015. It is anticipated that MetroPlan Orlando's next federal certification review will occur in 2019. The latest annual FDOT certification review for MetroPlan Orlando was also conducted in January 2017.

X. Congestion Management Process

MetroPlan Orlando has included a Congestion Management Process (CMP) component in the Year 2040 Long Range Transportation Plan, which was adopted in June 2014 and updated in December 2015. CMP projects are designed to get the greatest efficiency out of the existing transportation network. CMP strategies include such techniques as freeway ramp metering, frontage roads, parking management, freeway lane restrictions, and lane pricing. Other strategies include Intelligent Transportation System (ITS) techniques such as computerized traffic signals and advanced traveler information systems, as well as intersection improvements. The CMP strategies are being incorporated into the TIP as they become scheduled for implementation and are shown in the TIP as TSMO projects in Section VII of the TIP. As mentioned previously, a list of TSMO projects is included each year in the PPL.

XI. Transportation Disadvantaged Services

As required under Chapter 427.015 of the Florida Statutes, MetroPlan Orlando serves as the designated official planning agency in coordinating transportation services for the transportation disadvantaged in Orange, Osceola and Seminole Counties.

XII. Amending the TIP

This TIP can be amended at any time during the year in which it is adopted. MetroPlan Orlando uses the criteria for amending the TIP included in the FDOT Metropolitan Planning Organization Program Management Manual. Under these criteria, the TIP must be amended if:

- The change adds new individual projects to the current TIP
- The change affects air quality conformity
- The change adversely impacts financial constraints
- The change results in major project scope changes
- The change removes or deletes an individually listed project from the TIP

All amendments to the TIP are presented to MetroPlan Orlando's advisory committees for their recommendations, and to the Board for final approval. Once TIP amendments are approved by the MetroPlan Orlando Board, the amendments are incorporated into the adopted TIP shown on MetroPlan Orlando's web site, and the Board resolutions documenting the approval of the amendments are sent to FDOT staff.

In the case where a TIP amendment must be approved prior to the next MetroPlan Orlando Board meeting in order for the amended project to receive funding, the MetroPlan Orlando Board Chairman is authorized to approve the amendment and sign the corresponding resolution on behalf of the Board without having to call an emergency meeting of the Board. The Chairman's approval of the amendment will then be ratified at the next regularly scheduled Board meeting.

During the TIP amendment process, members of the general public are provided opportunities to address their concerns about the requested amendments. At each advisory committee meeting or Board meeting where a TIP amendment is being requested, the meeting agenda includes a time for comments from the public on any action items on the agenda. Concerns about TIP amendments may be addressed at that time. If an individual has a concern about a TIP amendment but is unable to attend MetroPlan Orlando's regularly scheduled committee or Board meeting where the amendment will be acted on, that individual may send his or her comments to MetroPlan Orlando prior to the meeting through email or by phone. These comments will be entered into the meeting record for consideration by the committee or Board at the time they take action on the amendment.

XIII. TIP Format

In order to meet the federal requirements in 23 CFR 450.324(e)(2) for MPOs to show the total costs of the projects in their TIPs, MetroPlan Orlando's TIP is now formatted to include costs prior to, within, and beyond the five-year timeframe of the TIP. As a result, the spreadsheets in the TIP include the historic costs for each project prior to FY 2017/18 (if applicable), the funding programmed during the FY 2017/18 - 2021/22 timeframe of the TIP, and estimates of any future costs after FY 2021/22 (if applicable). These figures are added to show the total cost of the project.

The historic, current and future cost figures are provided by the Florida Department of Transportation for the federal and state funded projects and by local governments and agencies for locally funded projects. For those projects for which the historic or future costs are not known, the spaces for the historic or future and total cost figures are shown as "TBD" (to be determined).

Each project in the TIP that is specifically listed in the MetroPlan Orlando's 2040 Long Range Transportation Plan (LRTP) has a reference showing the LRTP page that provides the information necessary to locate the full project cost estimate and/or additional details regarding the project in the LRTP. The link to the LRTP on MetroPlan Orlando's web site is https://metroplanorlando.org/plans/long-range-transportation-plan/.

The projects in the TIP include projects on the Strategic Intermodal System (SIS). The SIS is a network of high priority transportation facilities which include interstate highways, major toll roads and other designated highways, as well as the state's largest and most significant commercial service airports, deep-water seaports, freight rail terminals, passenger rail and intercity bus terminals, rail corridors, waterways and the spaceport. Each project on the SIS will have a SIS identifier (*SIS Project*) in the far-left column on the TIP spreadsheet on which the project is located.

XIV. Federal Obligated Funds

In order to meet federal requirements for MPOs, MetroPlan Orlando annually publishes a list of transportation projects for which federal funds were obligated during the preceding federal fiscal year (October 1st through September 30th). The information for the FY 2015/16 document can be found at this link:

https://www.metroplanorlando.com/wp-content/uploads/federally funded transportation projects fy 2015 16.pdf

Section II

MetroPlan Orlando Transportation Improvement Program Regionally Significant Highway Projects

II-1

June 2017

MetroPlan Orlando Transportation Improvement Program Federal & State Funded Regionally Significant Highway Projects

Interstate Projects

Project <u>Number</u> <i>Orange County</i>	Project Name	From	То	Work Description	TIP Page #	Changes from FY 2016/17-2020/21 TIP		
2424847	I-4	W of SR 528/Beachline Expy.	W of SR 435/Kirkman Rd.	Add 4 Managed Lanes	IV-2	Construction added for 2019/20		
2424848	I-4	E of Osceola Pkwy.	W of SR 528/Beachline Expy.	Add 4 Managed Lanes	IV-2	ROW added for 2017/18 to 2021/22		
Osceola County								
4314561	I-4	Polk/Osceola Co. Line	Orange/Osceola Co. Line	Add 4 Managed Lanes	IV-2	ROW added for 2017/18 to 2021/22		
Seminole County								
2425924	I-4	E of SR 434	E of SR 15/600/US 17/92	Add 4 Managed Lanes	IV-2	Partial ROW added for 2021/22		
Orange & Seminole (
4321931	I-4	W of SR 435/Kirkman Rd.	E of SR 434	Add 4 Managed Lanes	IV-3	No change		
	State Highway Projects							
Orange County								
2392033	SR 50	E of SR 417	Dean Rd.	Widen to 6 Lanes	V-2	No change		
2392034	SR 50	Dean Rd.	E of Old Cheney Hwy.	Widen to 6 Lanes	D	Construction underway		
2392037	SR 50	E. Old Cheney Hwy.	Chuluota Rd.	Widen to 6 Lanes	V-2	Construction added for 2021/22		
2392663/2392664	SR 15/Hoffner Ave.	N of Lee Vista Blvd.	Conway Rd.	Widen to 4 Lanes	V-2	No change		
2394221	SR 434/Forest City Rd.	SR 424/Edgewater Dr.	Orange/Seminole Co. Line	Widen to 6 Lanes	V-2	No change		
2394963	SR 423/John Young Pkwy.	SR 50	Shader Rd.	Widen to 6 Lanes	V-2	Construction moved from 2020/21 to 2017/18		
2395353	SR 50	SR 429/Western Expy.	E of West Oaks Mall	Widen to 6 Lanes	V-2	No change		
4071434	SR 482/Sand Lake Rd.	Turkey Lake Rd.	Universal Blvd.	Widen to 6 Lanes	V-2	No change		
4071435	SR 482/Sand Lake Rd.	Universal Blvd.	W of John Young Pkwy.	Widen to 6 Lanes	V-2	No change		
4071436	John Young Pkwy.	at SR 482/Sand Lake Rd.		Flyover	V-2	No change		
4242171	SR 414/Maitland Blvd.	I-4	Maitland Ave.	Widen to 6 Lanes	V-2	No change		
4371751	SR 535	Orange/Osceola Co. Line	1-4	PD&E Study	V-2	No change		

① Projects without TIP page numbers were included in the FY 2016/17-2020/21 TIP but are not included in the FY 2017/18-2021/22 TIP since they are now under construction or were removed from the new TIP.

June 2017

MetroPlan Orlando

Transportation Improvement Program Federal & State Funded Regionally Significant Highway Projects

State Highway Projects

Project <u>Number</u> Osceola County	Project Name	From	То	Work Description	TIP Page #	Changes from FY 2016/17-2020/21 TIP	
2396821	US 192	Aeronautical Blvd.	Buddinger/Columbia Ave.	Widen to 6 Lanes	V-6	No change	
2396831	US 192	Eastern Ave.	CR 532/Nova Rd.	Widen to 6 Lanes	V-6	No change	
2397141	SR 600/US 17/92	W of Poinciana Blvd.	CR 535/Ham Brown Rd.	Widen to 4 Lanes	V-6	Construction moved from 2017/18 to 2018/19	
4184032	John Young Pkwy.	Portage St.	SR 530/US 192	Widen to 6 Lanes	V-6	No change	
4184033	John Young Pkwy.	Pleasant Hill Rd.	Portage St.	Widen to 6 Lanes	V-6	ROW moved from 2019/20 to 2020/21	
4283284/4283285	Hoagland Blvd.	US 17/92	5th St.	Widen to 4 Lanes/Realign	V-6	No change	
4332041	Carroll St.	E of John Young Pkwy.	Michigan Ave.	Widen to 4 & 6 Lanes	V-6	No change	
4336931	Poinciana Pkwy.	Florida's Turnpike	Pleasant Hill Rd.	PD&E Study	V-6	No change	
4371741	SR 535	US 192	Orange/Osceola Co. Line	PD&E Study	V-6	No change	
4372001	US 17/92	Polk/Osceola Co. Line	W of Poinciana Blvd.	PD&E Study	V-6	No change	
4374821	CR 530/Simpson Rd.	Myers Rd.	Boggy Creek Rd.	Widen to 4 Lanes	V-7	Construction added for 2021/22	
Seminole County							
2401961	US 17/92	Shepard Rd.	Lake Mary Blvd.	Widen to 6 Lanes	V-8	No change	
2402002	SR 429/46 (Wekiva Pkwy.)	Wekiva River Rd.	Orange Blvd.	New Road Construction	V-8	No change	
2402003	SR 46/Wekiva Pkwy.	W of Center Rd.	I-4	Widen to 6 Lanes	V-8	No change	
2402004	SR 429/46 (Wekiva Pkwy.)	Orange Blvd.	W of I-4	New Road Construction	V-8	No change	
2402162	SR 46	Mellonville Ave.	SR 415	Widen to 4 Lanes	V-8	No change	
2402168	SR 46	SR 415	CR 426	Widen to 4 Lanes	V-8	Design moved from 2020/21 to 2021/22	
4150305	SR 434	Smith St.	Franklin St.	Widen to 4 Lanes		Construction underway	

II-3

June 2017

MetroPlan Orlando

Transportation Improvement Program Federal & State Funded Regionally Significant Highway Projects

State Highway Projects

Project <u>Number</u> Seminole County	<u>Project Name</u>	<u>From</u>	<u>To</u>	Work Description	TIP Page #	Changes from FY 2016/17-2020/21 TIP		
4150306	SR 426/CR 419	Pine Ave.	Avenue B	Widen to 4 Lanes	V-9	No change		
4130300	OK 420/ OK 410	Tille /We.	/Weilde B	Wideli to 4 Ediles	V 3	The ondinge		
4366791	SR 15/600/US 17/92	N of Lake Mary Blvd.	N of Airport Blvd.	Continuous Right Turn Lanes	V-9	Construction moved from 2017/18 to 2019/20		
	Turnpike Projects							
Orange County								
4336631	Florida's Turnpike	at Sand Lake Rd.		New Interchange	VI-2	No change		
4357841	Florida's Turnpike	SR 50	Orange/Lake Co. Line	Variable Toll Express Lanes	VI-2	No change		
4371561	SR 528/Beachline Expy.	Florida's Turnpike	McCoy Rd.	Variable Toll Express Lanes		Construction underway		
4371662	Florida's Turnpike	at I-4		Build Direct Connect Ramps	VI-2	No change		
4403141	Colonial Pkwy.	Woodbury Rd.	SR 520	New Road Construction	VI-3	PD&E added for 2017/18		
4403151	Colonial Pkwy.	SR 520	SR 528/Beachline Expy.	New Road Construction	VI-3	PD&E added for 2021/22		
Osceola County								
4114064	Florida's Turnpike	S of Osceola Pkwy.	Orange/Osceola Co. Line	Variable Toll Express Lanes	VI-4	No change		
4361941	Florida's Turnpike	US 192/441	Osceola Pkwy.	Variable Toll Express Lanes	VI-4	No change		
Seminole County								
4175451	SR 417	Aloma Ave.	SR 434	Variable Toll Express Lanes		Project removed from TIP		
4379521	SR 417	SR 434	N of CR 427	Variable Toll Express Lanes		Project removed from TIP		

June 2017 II-4

Section III

MetroPlan Orlando Transportation Improvement Program Financial Summary by Funding Categories (\$000's)

MetroPlan Orlando Transportation Improvement Program Financial Summary by Funding Categories (\$000's)

Funding Category (Funding Code)	2017/18	2018/19	2019/20	2020/21	2021/22	Totals
Federal Funding Categories						
Congestion Mitigation (CM) Orange Co.	1,386	2,893	2,948	0	0	7,227
Seminole Co. Total	<u>1,458</u> 2,844	<u>0</u> 2,893	<u>0</u> 2,948	<u>0</u> 0	<u>o</u> o	<u>1,458</u> 8,685
Pass-Through Funds from FTA (DFTA) Region (SunRail)	17,495	8,503	8,760	0	0	34,758
State Primary/Federal Reimbursement (DU) Orange Co.	1,268	1,305	1,360	1,140	1,180	6,253
Federal Aviation Administration (FAA) Orange Co. Osceola Co. Total	7,528 <u>0</u> 7,528	3,629 <u>3,510</u> 7,139	1,361 <u>0</u> 1,361	0 <u>2.808</u> 2,808	0 <u>1,800</u> 1,800	12,518 <u>8,118</u> 20,636
Federal Transit Administration (FTA) Orange Co.	54,004	53,300	53,300	51,400	43,000	255,004
FHWA Transfer to FTA (FTAT) Orange Co.	7,107	7,334	7,102	7,191	8,911	37,645
Highway Safety Program (HSP) Orange Co. Osceola Co. Seminole Co. Total	870 1,223 <u>245</u> 2,338	4,688 753 <u>0</u> 5,441	485 643 <u>160</u> 1,288	8,898 1,324 <u>0</u> 10,222	149 0 <u>0</u> 149	15,090 3,943 <u>405</u> 19,438

Funding Category (Funding Code)	2017/18	2018/19	2019/20	2020/21	2021/22	Totals
Federal Funding Categories (cont'd)						
National Highway Performance Program (NHPP, NHRE)						
Orange Co.	0	0	10,776	0	0	10,776
Seminole Co.	<u>1,408</u>	<u>O</u>	<u>0</u>	<u>O</u>	<u>0</u>	<u>1,408</u>
Total	1,408	0	10,776	0	0	12,184
Planning (PL)						
Orange Co.	1,592	1,642	1,697	1,697	1,697	<i>8,325</i>
Rail Highway Crossings (RHH, RHP)						
Orange Co.	945	0	0	0	0	945
STP, Any Area (SA)						
Orange Co.	0	14,074	10,269	49	0	24,392
Osceola Co.	5	0	0	0	0	5
Seminole Co.	<u>30,294</u>	<u>7,000</u>	<u>0</u>	<u>O</u>	<u>0</u>	<u>37,294</u>
Total	30,299	21,074	10,269	49	0	61,691
STP over 200,000 Pop. (SU)						
Orange Co.	30,021	19,744	23,421	25,706	21,314	120,206
Osceola Co.	3,506	5,539	4,534	2,764	1,682	18,025
Seminole Co.	<u>2,947</u>	<u>2,303</u>	<u>781</u>	<u>278</u>	<u>5,749</u>	<u>12,058</u>
Total	36,474	27,586	28,736	28,748	28,745	<i>150,289</i>
Transportation Alternative Program (TALT, TALU)						
Orange Co.	1,979	2,324	4,521	2,723	2,323	13,870
Seminole Co.	<u>347</u>	<u>0</u>	<u>O</u>	<u>0</u>	<u>0</u>	<u>347</u>
Total	2,326	2,324	4,521	2,723	2,323	14,217
Total Federal Funds						
Orange Co.	106,700	110,933	117,240	98,804	78,574	512,251
Osceola Co.	4,734	9,802	5,177	6,896	3,482	30,091
Seminole Co.	36,699	9,303	941	278	5,749	52,970
Region (SunRail)	<u>17,495</u>	<u>8,503</u>	<u>8,760</u>	<u>0</u>	<u>0</u>	<u>34,758</u>
Total	165,628	138,541	132,118	105,978	87,805	630,070

Funding Category (Funding Code)	2017/18	2018/19	2019/20	2020/21	2021/22	Totals
State Funding Categories						
Advance Construction Bridge Replacement on-system (ACBR)						
Orange & Seminole Co. (I-4 Managed Lanes)	0	0	0	14,685	14,685	29,370
Advance Construction Bridge Replacement off-system (ACBZ)						
Orange Co.	0	0	0	0	665	665
Advance Construction Principal Arterials (ACNH, ACNP)						
Orange Co.	22,766	77,589	285,278	61,404	6,986	454,023
Osceola Co.	100	10,600	12,475	4,295	0	27,470
Seminole Co.	66,561	124,780	0	0	0	191,341
Orange & Seminole Co. (I-4 Managed Lanes)	<u>130,264</u>	<u>83,486</u>	<u>7,500</u>	<u>9,500</u>	3,000	<u>233,750</u>
Total	219,691	296,455	305,253	75,199	9,986	906,584
Advance Construction SS, HSP (ACSS)						
Orange & Seminole Co. (I-4 Managed Lanes)	11,000	11,000	11,000	11,000	0	44,000
Advance Construction STP, Urban Area >200k (ACSU)						
Orange Co.	19,537	0	0	0	0	19,537
State Bond Funds (BNBR, BNCA, BNDS, BNIR, BNPK)						
Orange Co.	11,593	1,250	103,762	0	37,532	154,137
Osceola Co.	6,674	<u>0</u>	<u>0</u>	<u>0</u>	<u>O</u>	6,674
Total	18,267	1,250	103,762	0	37,532	160,811
Bridge Repair and Rehabilitation (BRP, BRRP, RBRP)						
Orange Co.	800	0	0	0	0	800
Osceola Co.	249	<u>0</u>	<u>0</u>	<u>O</u>	<u>O</u>	<u>249</u>
Total	1,049	0	ō	<u></u>	0	1,049
County Incentive Grant Program (CIGP)						
Osceola Co.	5,941	0	0	0	8,278	14,219
Seminole Co.	, <u>O</u>	<u>0</u>	<u>0</u>	<u>7,740</u>	<u>0</u>	<u>7,740</u>
Total	5,941	0	0	7,740	8,278	21,959

Funding Category (Funding Code)	2017/18	2018/19	2019/20	2020/21	2021/22	Totals
State Funding Categories (cont'd)						
Unrestricted State Primary (D)						
Orange Co.	10,048	6,399	6,599	6,789	7,380	37,215
Osceola Co.	787	851	867	877	878	4,260
Seminole Co.	2,300	1,752	1,718	1,968	2,025	9,763
Orange & Seminole Co. (I-4 Managed Lanes)	3,277	3,345	0	11,809	3,703	22,134
Region (SunRail)	<u>6,840</u>	<u>6,855</u>	<u>6,875</u>	<u>6,890</u>	<u>0</u>	<u>27,460</u>
Total	23,252	19,202	16,059	28,333	13,986	100,832
District Dedicated Revenue (DDR, DDRF)						
Orange Co.	28,568	24,739	31,437	13,607	36,921	135,272
Osceola Co.	6,783	21,877	13,258	16,737	1,660	60,315
Seminole Co.	43,657	29,574	33,140	10,529	9,451	126,351
Orange & Seminole Co. (I-4 Managed Lanes)	<u>0</u>	<u>O</u>	<u>675</u>	28,439	<u>38,155</u>	67,269
Total	79,008	76,190	78,510	69,312	86,187	389,207
Inter/Intrastate Highway (DI)						
Orange Co.	0	0	0	100	0	100
Seminole Co.	0	0	3,809	0	7,931	11,740
Orange & Seminole Co. (I-4 Managed Lanes)	0	8,460	0	0	0	8,460
Region (SunRail)	<u>7,500</u>	<u>7,500</u>	<u>7,000</u>	<u>2,315</u>	<u>0</u>	<u>24,315</u>
Total	7,500	15,960	10,809	2,415	7,931	44,615
In-House Product Support (DIH)						
Orange Co.	498	1,016	66	552	57	2,189
Osceola Co.	694	344	34	0	0	1,072
Seminole Co.	2,036	1,902	562	0	677	5,177
Region (SunRail)	<u>50</u>	<u>50</u>	<u>0</u>	<u>0</u>	<u>0</u>	<u>100</u>
Total	3,278	3,312	662	552	734	<i>8,538</i>
Strategic Intermodal System (DIS)						
Orange Co.	526	541	556	8,593	0	10,216
Osceola Co.	173	0	0	0	0	173
Orange & Seminole Co. (I-4 Managed Lanes)	<u>300</u>	<u>150</u>	<u>0</u>	<u>0</u>	<u>0</u>	<u>450</u>
Total	999	691	556	8,593	0	10,839

Funding Category (Funding Code)	2017/18	2018/19	2019/20	2020/21	2021/22	Totals
State Funding Categories (cont'd)						
Statewide ITS (DITS)						
Orange Co.	762	100	100	0	100	1,062
Osceola Co.	173	0	0	0	0	173
Seminole Co.	<u>695</u>	<u>557</u>	<u>0</u>	<u>0</u>	<u>0</u>	<u>1,252</u>
Total	1,630	657	100	<u></u>	100	2,487
State Public Transportation Office (DPTO)						
Orange Co.	17,995	12,373	10,825	11,208	11,746	64,147
Osceola Co.	250	456	206	352	0	1,264
Seminole Co.	2,200	115	158	106	125	2,704
Region (SunRail)	9,925	<u>8,485</u>	<u>8,853</u>	<u>4,062</u>	<u>468</u>	31,793
Total	30,370	21,429	20,042	15,728	12,339	99,908
Primary Highways and PTO (DS)						
Orange Co.	3,436	7,475	0	0	4,039	14,950
Osceola Co.	7,640	651	9,545	0	0	17,836
Seminole Co.	2,776	0	1,425	0	4,161	8,362
Orange & Seminole Co. (I-4 Managed Lanes)	6,569	9,452	7,500	1,325	200	25,046
Region (SunRail)	<u>13,263</u>	<u>15,176</u>	<u>18,229</u>	<u>0</u>	<u>0</u>	<u>46,668</u>
Total	33,684	32,754	36,699	1,325	8,400	112,862
I-4 Toll Capacity Improvement (DSBH)						
Orange Co.	0	0	29,228	300	444	29,972
Growth Management for SIS (GMR)						
Osceola Co.	0	0	0	0	1,500	1,500
New Starts Transit Program (NSTP)						
Osceola Co.	1,200	0	0	0	0	1,200
Region (SunRail)	<u>0</u>	<u>5,903</u>	<u>0</u>	<u>O</u>	<u>0</u>	<u>5,903</u>
Total	1,200	5,903	0	0	0	7,103
State Toll Road/Turnpike Funds (PKBD, PKBR, PKED, PKM1, Pk	(YI, PKYO, PKYR)					
Orange Co.	133,518	34,780	36,025	87,088	6,429	297,840
Osceola Co.	34,924	119,271	31,536	9,387	0	195,118
Seminole Co.	37,043	28,778	21,148	3,356	2,507	92,832
Orange & Seminole Co. (I-4 Managed Lanes)	<u>0</u>	<u>0</u>	<u>0</u>	<u> 10,928</u>	<u>0</u>	<u> 10,928</u>
Total	205,485	182,829	88,709	110,759	8,936	<i>596,718</i>
June 2017		III-6				

Funding Category (Funding Code)	2017/18	2018/19	2019/20	2020/21	2021/22	Totals
State Funding Categories (cont'd)						
State Infrastructure Bank Loan (SIB1) Orange & Seminole Co. (I-4 Managed Lanes)	0	0	0	180,000	50,000	230,000
Strategic Intermodal System (SIWR) Orange Co.	10,000	0	0	0	0	10,000
SunRail Revenues for Operations & Maintenance (SROM) Orange Co. Region (SunRail) Total	232 <u>7.429</u> 7,661	254 <u>9.337</u> 9,591	550 <u>9.697</u> 10,247	0 <u>10,478</u> 10,478	0 <u>0</u> 0	1,036 <u>36,941</u> 37,977
Strategic Economic Corridors (STED) Orange Co. Seminole Co. Orange & Seminole Co. (I-4 Managed Lanes) Total	0 16,468 <u>130,708</u> 147,176	0 0 <u>50,000</u> 50,000	51,143 0 <u>33,204</u> 84,347	0 0 <u>8,376</u> 8,376	0 0 <u>2,660</u> 2,660	51,143 16,468 224,948 292,559
CFX System Funds (TM11, TO11) Orange Co.	12,907	12,957	12,957	12,958	12,958	64,737
I-4 Managed Lanes Toll Operations (TOBH) Orange & Seminole Co. (I-4 Managed Lanes)	0	0	4,418	14,019	23,305	41,742
SB2514A Trail Network (TLWR) Orange Co.	0	2,172	0	0	0	2,172
Transportation Regional Incentive Program (TRIP, TRWR) Orange Co. Osceola Co. Seminole Co. Region (SunRail) Total	232 3,369 0 <u>7,679</u> 11,280	254 0 0 9.587 9,841	20,903 0 0 9,947 30,850	1,750 0 3,644 <u>250</u> 5,644	0 5,723 0 <u>16,250</u> 21,973	23,139 9,092 3,644 43,713 79,588
2012 SB1998-Repayment OOC Debt (WKOC) Seminole Co.	9,863	120,833	0	0	0	130,696

Funding Category (Funding Code)	2017/18	2018/19	2019/20	2020/21	2021/22	Totals
State Funding Categories (cont'd)						
Total State Funds						
Orange Co.	273,418	181,899	589,429	204,349	125,257	1,374,352
Osceola Co.	68,957	154,050	67,921	31,648	18,039	340,615
Seminole Co.	183,599	308,291	61,960	27,343	26,877	608,070
Orange & Seminole Co. (I-4 Managed Lanes)	282,118	165,893	64,297	290,081	135,708	938,097
Region (SunRail)	<u>52,686</u>	<u>62,893</u>	<u>60,601</u>	<u>23,995</u>	<u>16,718</u>	<u>216,893</u>
Total	860,778	873,026	844,208	577,416	322,599	3,478,027
Local Funding Categories						
Local Funds for Federal/State Projects (LF, LFD, LFF, LFP, LF	R, LFRF)					
Orange Co.	144,228	132,231	132,546	139,235	128,212	676,452
Osceola Co.	17,961	479	82	110	18,240	36,872
Seminole Co.	4,713	2,714	2,710	2,934	1,043	14,114
Orange & Seminole Co. (I-4 Managed Lanes)	75,000	75,000	80,000	0	0	230,000
Region (SunRail)	<u>0</u>	<u>9,581</u>	<u>0</u>	<u>4,885</u>	<u>O</u>	<u>14,466</u>
Total	241,902	220,005	215,338	147,164	147,495	971,904
Other Local Funds						
Orange Co.	674,659	604,841	478,665	385,649	228,098	2,371,912
Osceola Co.	300	7,199	23,058	19,079	294,459	344,095
Seminole Co.	9,000	16,050	10,500	5,000	17,850	58,400
Total	683,959	628,090	512,223	409,728	540,407	2,774,407
Total Local Funds						
Orange Co.	818,887	737,072	611,211	524,884	356,310	3,048,364
Osceola Co.	18,261	7,678	23,140	19,189	312,699	380,967
Seminole Co.	13,713	18,764	13,210	7,934	18,893	72,514
Orange & Seminole Co. (I-4 Managed Lanes)	75,000	75,000	80,000	0	0	230,000
Region (SunRail)	<u>0</u>	<u>9,581</u>	<u>0</u>	<u>4,885</u>	<u>0</u>	<u>14,466</u>
Total	925,861	848,095	727,561	556,892	687,902	3,746,311
Total Programmed Funds	1,952,267	1,859,662	1,703,887	1,240,286	1,098,306	7,854,408
Total Non-Programmed Candidate Funds	11,188	16,052	35,043	10,504	25,255	98,042
Grand Total Funding	1,963,455	1,875,714	1,738,930	1,250,790	1,123,561	7,952,450
June 2017		III-8				

Section IV

MetroPlan Orlando Transportation Improvement Program Interstate Highway Projects


Note: In order to meet the federal requirements for MPOs to include the total costs of the projects in their TIPs, MetroPlan Orlando's TIP is formatted to include the FY 2017/18-2021/22 cost figures, as well as the historic cost and estimated future cost of each project. For each TIP project that is also included in MetroPlan Orlando's 2040 Long Range Transportation Plan (LRTP), the project's LRTP page reference is shown in the column to the right of the project's Work Description column in the TIP. For more details on the TIP format, see page I-10 in the Executive Summary.

			Project Description				Historic				: Status ar	d Cost			Estimated		
FDOT Financial Management Number	Project Name or Designation	From	То	Length (Miles)	Work Description	2040 LRTP Reference	Cost Prior to 2017/18 (\$000's)	2017/18	2018/19		(\$000's)	2021/22	Funding Sources	Project Phases	Future Cost After 2021/22 (\$000's)	Total Project Cost (\$000's)	Responsible Agency
2424847 SIS Project	I-4	W of SR 528/Beachline Expy.	W of SR 435/Kirkman Rd.	3.60	Add 4 Managed Lanes	Tech. Rep. 3 page 47	(\$000 3)	50 0 17,330 0 0	550 0 10,875 0 0	2,850 600 8,302 6,200 0	30 0 4,399 0 4,700 300	30 0 0 0 0 6,956	ACNP DDR ACNP ACNP ACNP DSBH	PE PE ROW RRU INC	(\$000 3)	(40003)	FDOT
2424848	1-4	E of SR 522/Osceola Pkwy.	W of SR 528/Beachline Expy.	5.65	Add 4 Managed Lanes	Tech. Rep. 3	9,128	0 0 0 0 17,380	1,056 0 0 12,481 63,350	267,047 29,228 <u>51,143</u> 365,370	9,429	0 0 <u>0</u> 7,430	ACNP DSBH STED Total ACNP	DSB DSB DSB	0	421,218	FDOT
SIS Project	1-4	E UI SN 322/ Osceola Prwy.	w of SN 328/ Beaching Expy.	5.05	Auu 4 Manageu Lanes	page 47	25,786	11,593	1,250 64,600	103,762 104,640	52,275 52,275	37,532	BNIR Total	ROW	301,200	597,826	PDOT
4084161 SIS Project	I-4 Master Plan	Orange/Osceola Co. Line	Orange/Seminole Co. Line	24.67	Advance Right-of-Way Acquisition	Tech. Rep. 3 page 47	366,438	5,186 <u>10</u> 5,196	0 <u>0</u> 0	0 <u>0</u> 0	0 0 0	<u>0</u>	ACNP <u>DIH</u> Total	ROW ROW	0	371,634	FDOT
4409471 SIS Project	1-4	W of SR 528	W of SR 435/Kirkman Rd.	3.60	Landscaping	Overview page 9	0	<u>0</u> 0	<u>0</u> 0	<u>0</u> 0	100 100		<u>DI</u> Total	PE	4,263	4,363	FDOT
					Osceola	County											
4314561 SIS Project	I-4	W of CR 532	E of SR 522/Osceola Pkwy.	7.89	Add 4 Managed Lanes	Tech. Rep. 3 page 47	24,128	100 <u>6,674</u> 6,774	10,600 <u>0</u> 10,600	12,475 <u>0</u> 12,475	4,295 <u>0</u> 4,29 5	4,283	ACNP <u>BNBR</u> Total	ROW ROW	70,930	133,485	FDOT
					Seminole	County											
2425924 SIS Project	1-4	E of SR 434	E of SR 15/600/US 17/92	8.99	Add 4 Managed Lanes	Tech. Rep. 3 page 47	12,241	0 0 0 <u>250</u> 250	0 0 0 <u>0</u> 0	0 0 0 <u>0</u> 0	0 0 0 0	200 <u>0</u>	DDR DI DIH <u>DDR</u> Total	ROW ROW ROW ENV	688,046	712,024	FDOT
4396823 SIS Project	I-4			6.45	Eastbound Hard Shoulder Special Use Lane	Overview page 7	0	1,000 10 0 0 1,010	0 0 0 <u>0</u> 0	0 0 10,938 <u>11</u> 10,949	0 0 0 <u>0</u>	0	DDR DIH DDR <u>DIH</u> Total	PE PE CST CST	0	11,959	FDOT

MetroPlan Orlando Transportation Improvement Program Interstate Highway Projects Orange & Seminole Counties

			Project Description				Historic			Projec	t Status and	Cost			Estimated		
FDOT Financial Management Number	Project Name or Designation	From	То	Length (Miles)	Work Description	2040 LRTP Reference	Cost Prior to 2017/18 (\$000's)	2017/18	2018/19	2019/20	(\$000's) 2020/21	2021/22	Funding Sources	Project Phases	Future Cost After 2021/22 (\$000's)	Total Project Cost (\$000's)	Responsible Agency
4321931	I-4	W of SR 435/Kirkman Rd.	E of SR 434	20.58	Add 4 Managed Lanes	Tech. Rep. 2		0	0	675	0	0	DDR	PE			FDOT
SIS Project						page 11		300		0	0	0	DIS	PE			
								842	992	450	1,325	200	DS	PE			
								0 750	0 004	7,050	44.000	0 700	DS	INC			
								2,752	2,821	0	11,809 9,213	3,703 18,087	D TOBH	OPS OPS			
								0	0	0	14,685	14,685	ACBR	DSB			
								130,264	83,486	7,500	9,500	3,000	ACNP	DSB			
								11,000		11,000	11,000	0	ACSS	DSB			
								0	0	0	28,439	38,155	DDR	DSB			
								0	8,460	0	0	0	DI	DSB			
								5,727	8,460	0	0	0	DS	DSB			
								75,000	75,000	80,000	0	0	LF	DSB			
								0	0	0	10,928	0	PKYI	DSB			
								130,708	50,000	33,204	180,000 8,376	50,000 2,660	SIB1 STED	DSB DSB			
								130,708	30,000	4,418	4,806	5,218	TOBH	OPS			
								<u>525</u>	524	0	0	0,210	D	MNT			
							1,095,482			144,297	290,081	135,708	Total		3,224,410	5,487,989	

Note: The estimated future cost of \$3.321 billion for the I-4 ultimate project from west of Kirkman Road to east of SR 434 is for availability payments to the concessionaire to operate and maintain the facility from FY 2022/23 through FY 2053/54.



Section V

MetroPlan Orlando Transportation Improvement Program State Highway Projects

			Project Description				Historic			Project Status a	nd Cost			Estimated		
FDOT Financial Management Number	Project Name or Designation	From	То	Length (Miles)	Work Description	2040 LRTP Reference	Cost Prior to 2017/18 (\$000's)	2017/18	2018/19 20:	(\$000's)	2021/22	Funding Sources	Project Phases	Future Cost After 2021/22 (\$000's)	Total Project Cost (\$000's)	Responsible Agency
2392033	SR 50	0.3 mi. E of SR 417	Dean Rd.	1.04	Widen to 6 Lanes	Tech. Rep. 3 page 5	31,888	7,401 7,401		<u>0</u> 0	<u>0</u> <u>0</u> 0	DDR Total	Payback	0	39,289	FDOT
2392037	SR 50	E of Old Cheney Hwy. (Avalon Park Blvd.)	Chuluota Rd.	2.15	Widen to 6 Lanes	Tech. Rep. 3 page 48	6,729	0 0 0 0	"	0 0 0 0 0 0 0 0 0 0 0 0 0 0 0 0 0 0 0	4,039	DDR DIH <u>DS</u> Total	CST CST CST	0	34,584	FDOT
2392663	SR 15/Hoffner Ave.	N of Lee Vista Blvd.	W of SR 436	2.68	Widen to 4 Lanes	Tech. Rep. 3 page 48	34,790	77 77		<u>0</u> 0	0 0	<u>DS</u> Total	CST	0	34,977	FDOT
2392664	SR 15/Hoffner Ave.	W of SR 436	Conway Rd.	1.13	Widen to 4 Lanes	Tech. Rep. 3 page 48	14,161	77 77		0 0	0 0	<u>DS</u> Total	CST	0	14,285	FDOT
2394221	SR 434/Forest City Rd.	SR 424/Edgewater Dr.	Orange/Seminole Co. Line	2.11	Widen to 6 Lanes	Tech. Rep. 3 page 48	4,339	1,000 1,386 0 0 0 0 2,386	176 0 0 0 0	0 0 0 0 0 0 0 0 0 0 0 0 0 0 0 0 0 0 0	_	DDR CM CM DDR DIH <u>SA</u> Total	PE ROW CST CST CST CST	0	16,770	FDOT
2394963	SR 423/John Young Pkwy.	SR 50	Shader Rd.	2.28	Widen to 6 Lanes	Tech. Rep. 3 page 48	4,190	19,537 758 10,940 31,235	0 <u>0</u>	0 0 0 0 0 0 0 0 0 0 0 0 0 0 0 0 0 0 0	0 0	ACSU DDR <u>SU</u> Total	CST CST CST	0	35,425	FDOT
2395353	SR 50	SR 429/Western Expy.	E of West Oaks Mall	2.56	Widen to 6 Lanes	Tech. Rep. 3 page 5	67,480	853 853		<u>O</u> <u>O</u>	0 0	<u>DS</u> Total	CST	0	68,333	FDOT
4071434	SR 482/Sand Lake Rd.	W of International Dr.	Universal Blvd.	0.37	Widen to 6 Lanes	Tech. Rep. 3 page 5	14,368	<u>0</u>	1 -	23 23	0 0	<u>DDR</u> Total	CST	0	14,391	FDOT
4071435	SR 482/Sand Lake Rd.	Universal Blvd.	W of John Young Pkwy.	2.13	Widen to 6 Lanes	Tech. Rep. 3 page 5	46,508	42 42		0 0	0 0	DDR Total	CST	0	46,550	FDOT
4071436	John Young Pkwy.	at SR 482/Sand Lake Rd.		2.07	Flyover	Tech. Rep. 3 page 5	27,672	<u>0</u> 0	1 -		0 0	<u>DDR</u> Total	CST	0	27,719	FDOT/ Orange Co.
4242171	SR 414/Maitland Blvd.	I-4	Maitland Ave.	1.39	Widen to 6 Lanes	Tech. Rep. 3 page 48	3,516	0 15 488 1,527 0 0 0 0 2,030	15 1,500 0 2,717 1,232 53 7,928	7 0 0 0 0 0 0 0 0 0 0 0 0 0 0 0 0 829 875		DDR DIH LF SU CM DDR DIH SA Total	ROW ROW ROW CST CST CST CST	0	20,701	FDOT
4371751	SR 535	Orange/Osceola Co. Line	1-4	2.31	Project Development & Environment Study	Tech. Rep. 3 page 48	114	0 <u>0</u> 0	0 <u>0</u> 0	1,400 (1) 14 (1) 1,414 (1)	0	DDR <u>DIH</u> Total	PD&E PD&E	0	1,528	FDOT

			Project Description				Historic			Project S	Status an	d Cost			Estimated		
FDOT Financial							Cost Prior to				(\$000's)	u 000t			Future Cost After	Total Project	
Management Number	Project Name or Designation	From	То	Length (Miles)	Work Description	2040 LRTP Reference	2017/18 (\$000's)	2017/18	2018/19	2019/20 2	2020/21	2021/22	Funding Sources	Project Phases	2021/22 (\$000's)	Cost (\$000's)	Responsible Agency
4373301	SR 527/Orange Ave.	Southbound Bifurcation	Grant Street	2.28	Resurfacing	Overview page 7	1,290	0 0 0 0	296 3,398 358 358 4,410	0 0 0 <u>0</u> 0	0 0 0 <u>0</u>	0 0 0 <u>0</u> 0	DDR DS LF <u>SU</u> Total	CST CST CST CST	0	5,700	FDOT
4373311	SR 500/US 441	N of Jones Ave.	S of Wadsworth Rd.	3.05	Resurfacing	Overview page 7	700	0 0 0	296 3,921 4,217	0 <u>0</u> 0	0 <u>0</u> 0	<u>0</u>	DDR <u>DS</u> Total	CST CST	0	4,917	FDOT
4373381	SR 500/US 441	E of Lake Doe Cove	SR 429 Connector Rd.	1.89	Resurfacing	Overview page 7	978	3,142 439 2,429 6,010	0 0	0 0 <u>0</u> 0	0 0 <u>0</u> 0	0 <u>0</u>	DDR DIH <u>DS</u> Total	CST CST CST	0	6,988	FDOT
4373411	SR 435/Kirkman Rd.	N of SR 482/Sand Lake Rd.	S of SR 408	6.56	Resurfacing	Overview page 7	1,527	0 0 0 0	860 6,146	0 0 <u>0</u> 0	0 0 <u>0</u> 0		DDR DIH <u>SA</u> Total	CST CST CST	0	13,902	FDOT
4374581	N. Fort Christmas Rd.	Lake Pickett Rd.	NW of Lake Pickett Rd.	0.40	Pave Shoulders	Overview page 7	172	<u>0</u> 0		<u>0</u> 0	<u>0</u> 0		HSP Total	CST	0	602	FDOT
4375441	SR 551/Goldenrod Rd.	SR 15/Hoffner Rd.	SR 552/Curry Ford Rd.	2.50	Resurfacing	Overview page 7	0	772 5 0 <u>0</u> 777	0 0 0	0 0 3,410 <u>5</u> 3,415	0 0 0 <u>0</u>	0 0 0	DDR DIH DDR <u>DIH</u> Total	PE PE CST CST	0	4,192	FDOT
4376341	SR 551/Goldenrod Rd.	SR 408	SR 50	1.80	Safety Project	Overview page 10	1,710	0 0 0 0	0 0	485 0 <u>0</u> 485	229 552 <u>8,669</u> 9,450	0 <u>0</u>	HSP DIH <u>HSP</u> Total	ROW CST CST	0	12,294	FDOT
4392331	SR 520	W of WB off-ramp to SR 50	W of WB off-ramp to SR 528	7.82	Resurfacing	Overview page 7	0	850 5 0 0 0 855	0 0 0 0 0	0 0 1,107 5 10,776 11,888	0 0 0 0 <u>0</u>	0 0 0 0	DDR DIH DDR DIH NHRE Total	PE PE CST CST CST	0	12,743	FDOT
4392351	SR 551/Goldenrod Rd.	S of SR 408 off-ramp	SR 426/Aloma Ave.	2.51	Resurfacing	Overview page 7	0	940 5 0 0 <u>0</u> 945	0 0 0 0 0	0 0 1,676 5 3,189 4,870	0 0 0 0 0	0 0 0 0	DDR DIH DDR DIH <u>SA</u> Total	PE PE CST CST CST	o	5,815	FDOT

V-3

			Project Description				Historic			Project	: Status an	d Coet			Estimated		
FDOT Financial							Cost Prior to			Frojec	(\$000's)	u cost			Future Cost After	Total Project	
Management Number	Project Name or Designation	From	То	Length (Miles)	Work Description	2040 LRTP Reference	2017/18 (\$000's)	2017/18	2018/19	2019/20	2020/21	2021/22	Funding Sources	Project Phases	2021/22 (\$000's)	Cost (\$000's)	Responsible Agency
4392361	SR 50	Tampa Ave.	SR 500/US 441	0.62	Resurfacing	Overview page 7	0	300 5 0 <u>0</u> 305	0 0 0 0	0 0 1,532 <u>5</u> 1,537	0 0 0 0	0 0 0 0 0	DDR DIH DDR <u>DIH</u> Total	PE PE CST CST	0	1,842	FDOT
4392371	SR 535	N of Lake Bryan Beach Blvd.	Lake Bryan Dr.	0.75	Resurfacing	Overview page 7	0	465 5 0 <u>0</u> 775	0 0 0 0	0 0 2,654 <u>5</u> 4,196	0 0 0 0	0 0 0 0 0	DDR DIH DDR <u>DIH</u> Total	PE PE CST CST	0	4,971	FDOT
4392761	SR 414/Maitland Blvd.	over US 17/92		0.14	Bridge Repair/Rehabilitation	Overview page 7	72	800 2 802	<u>0</u>	0 <u>0</u> 0	0 <u>0</u> 0	0 <u>0</u> 0	BRRP <u>DIH</u> Total	CST CST	0	874	FDOT
4393591	Wilshire Rd.	over retention pond		0.19	Bridge Repair/Rehabilitation	Overview page 7	33	<u>0</u>	0 0 0 0	0 <u>0</u> 0	0 <u>0</u> 0	<u>182</u>	ACBZ <u>LF</u> Total	CST CST	0	880	Orlando
4398801	Orange Co. Pedestrian Lighting - Bundle A			7.44	Lighting at 16 Intersections	Overview page 7	170	<u>C</u>			0	-1	HSP Total	CST	0	728	FDOT
4398802	Orange Co. Pedestrian Lighting - Bundle B			28.42	Lighting at 82 Intersections	Overview page 7	0	385 870 0 <u>0</u> 1,25 5	0 0 0 0 0	0 0 3,994 <u>11</u> 4,005	0 0 0 <u>0</u>	0 0 0 0 0	DDR HSP DDR <u>DIH</u> Total	PE PE CST CST	0	5,260	FDOT
4398803	Orange Co. Pedestrian Lighting - Bundle C			7.65	Lighting at 12 Intersections	Overview page 7	210	<u>C</u>			<u>0</u>	1 -1	HSP Total	CST	0	852	FDOT
4398804	Orange Co. Pedestrian Lighting - Bundle D			32.93	Lighting at 85 Intersections	Overview page 7	1,255	<u>0</u>	3,894 0 <u>11</u> 0 3,905	<u>0</u>	0 0 0	<u>0</u>	DDR <u>DIH</u> Total	CST	0	5,160	FDOT
4398805	Orange Co. Pedestrian Lighting - Bundle E			6.37	Lighting at 17 Intersections	Overview page 7	270	<u>C</u>			0		HSP Total	CST	0	1,103	FDOT
4398806	Orange Co. Pedestrian Lighting - Bundle F			3.75	Lighting at 13 Intersections	Overview page 7	175	<u>C</u>			0	1 -1	HSP Total	CST	0	733	FDOT
4398807	Orange Co. Pedestrian Lighting - Bundle G			11.69	Lighting at 24 Intersections	Overview page 7	370	<u>C</u>			0		HSP Total	CST	0	1,538	FDOT
4406071	Railroad Crossing	at Mott Ave. in Orlando			Railroad Signal Safety Project	Overview page 7	0	203 203		<u>0</u>	0	1 -1	RHH Total	RRU	0	203	FDOT
4406101	Railroad Crossing	at Shader Rd. in Apopka			Railroad Signal Safety Project	Overview page 7	0	175 175		<u>0</u> 0	<u>0</u>	<u>0</u> 0	RHH Total	RRU	0	175	FDOT


			Project Description				Historic			-	Status an	d Cost			Estimated		
FDOT Financial Management Number	Project Name or Designation	From	То	Length (Miles)	Work Description	2040 LRTP Reference	Cost Prior to 2017/18 (\$000's)	2017/18	2018/19 20		(\$000's) 2020/21	2021/22	Funding Sources		Future Cost After 2021/22 (\$000's)	Total Project Cost (\$000's)	Responsible Agency
4406111	Railroad Crossing	at Wastewater Rd. in Ocoee			Railroad Signal Safety Project	Overview page 7	0	213 213	<u>0</u>	<u>0</u>	<u>0</u> 0	<u>0</u> 0	RHH Total	RRU	0	213	FDOT
4408551	Railroad Crossing	at Edgewater Dr. in Orlando			Railroad Signal Safety Project	Overview page 7	0	354 354	<u>0</u>	<u>0</u> 0	<u>0</u> 0	<u>0</u> 0	<u>RHH</u> Total	RRU	0	354	FDOT

			Project Description				Historic			Projec	t Status and	d Cost			Estimated		
FDOT							Cost				(\$000's)				Future	Total	
Financial Management Number	Project Name or Designation	From	То	Length (Miles)	Work Description	2040 LRTP Reference	Prior to 2017/18 (\$000's)	2017/18	2018/19	2019/20	2020/21	2021/22	Funding Sources	Project Phases	Cost After 2021/22 (\$000's)	Project Cost (\$000's)	Responsible Agency
2396821	SR 500/US 192	Aeronautical Blvd.	Budinger/Columbia Ave.	3.97	Widen to 6 Lanes	Tech. Rep. 3 page 7	55,743	<u>0</u> 0	165 165		<u>0</u> 0	<u>0</u> 0	<u>DS</u> Total	CST	0	55,908	FDOT
2396831	SR 500/US 192	Eastern Ave.	CR 532/Nova Rd.	3.18	Widen to 6 Lanes	Tech. Rep. 3 page 7	24,548	127 127	<u>0</u> 0	<u>0</u> 0	<u>0</u> 0	<u>0</u>	<u>DS</u> Total	CST	0	24,675	FDOT
2397141	SR 600/US 17/92	W of Poinciana Blvd.	CR 535/Ham Brown Rd.	2.22	Widen to 4 Lanes	Tech. Rep. 3 page 7	7.634	0 0 0 <u>0</u>	1,895 325 18,430 <u>148</u> 20,798	0 0 <u>0</u>	0 78 <u>0</u>	0 0 0 0	DDR LF DDR <u>DIH</u> Total	RRU RRU CST CST	0	28,510	FDOT
4184032	SR 600/US 17/92/ John Young Pkwy.	Portage St.	SR 530/US 192	1.37	Widen to 6 Lanes	Tech. Rep. 3 page 7	22,696	<u>0</u> 0	<u>55</u>	<u>0</u>		<u>0</u> 0	DDR Total	CST	0	22,751	FDOT
4184033	SR 600/US 17/92/ John Young Pkwy.	Pleasant Hill Rd.	Portage St.	2.38	Widen to 6 Lanes	Tech. Rep. 3 page 48	6,997	0 <u>132</u> 132	0 <u>120</u> 120	<u>0</u>	16,536 <u>0</u> 16,536	700 <u>0</u> 700	DDR <u>DIH</u> Total	ROW ROW	39,500	71,525	FDOT
4283284	Hoagland Blvd.	US 17/92	N of Shingle Creek	0.94	Widen to 4 Lanes/Realign	Tech. Rep. 3 page 48	0	203 3,932 <u>3,369</u> 7,504	0 0 <u>0</u> 0	0 <u>0</u>	0 0 <u>0</u>	0 0 <u>0</u>	CIGP LFP <u>TRWR</u> Total	CST CST CST	0	7,504	Osceola Co.
4283285	Hoagland Blvd.	N of Shingle Creek	5th St.	1.77	Widen to 4 Lanes/Realign	Tech. Rep. 3 page 48	0	5,738 5,738 11,476	0 <u>0</u> 0	<u>0</u>	<u>0</u>	0 <u>0</u> 0	CIGP <u>LF</u> Total	CST CST	0	11,476	Osceola Co.
4332041	Carroll St.	E of John Young Pkwy.	Michigan Ave.	1.52	Widen to 4 & 6 Lanes	Tech. Rep. 3 page 35	3,151	6,728 <u>5</u> 6,733	0 <u>0</u> 0	<u>0</u>	0 <u>0</u> 0	0 <u>0</u> 0	LFP <u>SA</u> Total	ROW ROW	21,824	31,708	Osceola Co.
4336931	Poinciana Pkwy./ Southport Connector	Florida's Turnpike	Pleasant Hill Rd.		Project Development & Environment Study	Tech. Rep. 3 page 40	3,645	15 15	<u>0</u> 0		<u>0</u> 0	<u>0</u>	<u>SU</u> Total	PD&E	0	3,660	FDOT
4344061	SR 15/US 441	E of Bridge over Turnpike	N of Tyson Creek Bridge	16.95	Resurfacing	Overview page 7	1,313	3,989 550 <u>6,013</u> 10,552	0 0 <u>0</u> 0	0 <u>0</u>	0 <u>0</u>	0 0 <u>0</u> 0		CST CST CST	0	11,865	Osceola Co.
4363641	US 192	Bradley Dr.	Sapling Ln.	25.18	Signing/Pavement Markings	Overview page 7	117	8 <u>836</u> 844	0 <u>0</u> 0	<u>0</u>	0 <u>0</u> 0	0 <u>0</u> 0	DDR <u>HSP</u> Total	CST CST	0	961	FDOT
4371741	SR 535	US 192/Vineland Rd.	Orange/Osceola Co. Line	1.15	Project Development & Environment Study	Tech. Rep. 3 page 38	114	0 <u>0</u> 0	0 <u>0</u> 0	<u>5</u>	<u>0</u>	0 <u>0</u> 0	DDR <u>DIH</u> Total	PD&E PD&E	0	669	FDOT
4372001	US 17/92	Polk/Osceola Co. Line	W of Poinciana Blvd.	5.56	Project Development & Environment Study	Tech. Rep. 3 page 38	184	0 0 0	0 <u>0</u> 0	<u>8</u>	<u>0</u>	0 <u>0</u> 0	DDR <u>DIH</u> Total	PD&E PD&E	0	1,192	FDOT

FDOT Financial			Project Description				Historic Cost Prior to			Projec	et Status and (\$000's)	l Cost			Estimated Future Cost After	Total	
Management Number	Project Name or Designation	From	То	Length (Miles)	Work Description	2040 LRTP Reference	2017/18 (\$000's)	2017/18	2018/19	2019/20	2020/21	2021/22	Funding Sources	Project Phases	2021/22 (\$000's)	Project Cost (\$000's)	Responsible Agency
4374821	CR 530/Simpson Rd.	Myers Rd.	Boggy Creek Rd.	0.79	Widen to 4 Lanes	Tech. Rep. 3 page 52	0	0 0 0 <u>0</u>	0 0 0 <u>0</u>	0 0	0 0 0 0 0	8,278 16,500 2,158 3,565 30,501	CIGP LF TRIP TRWR Total	CST CST CST CST	0	30,501	Osceola Co.
4375431	SR 15/US 441	N of Tyson Creek Rd.	SR 500/US 192	14.95	Resurfacing	Overview page 7	0	1,000 5 0 0 0 1,005	0 0 0 0 0	972 5 9,545	0 0 0 0	0 0 0 0 0 0	DDR DIH DDR DIH <u>DS</u> Total	PE PE CST CST CST	0	11,527	FDOT
4391221	SR 500/US 192	W of Arthur J. Gallagher Blvd.	E of Harmony Square Dr.	0.92	Resurfacing	Overview page 7	0	315 5 0 <u>0</u> 320	0 0 0 <u>0</u> 0	0 0 1,693 5 1,698	<u>0</u>	0 0 0 <u>0</u> 0	DDR DIH DDR <u>DIH</u> Total	PE PE CST CST	0	2,018	FDOT
4392721	US 192	Bridge #920014 over C-57 Canal		0.05	Bridge Repair/Rehabilitation	Overview page 7	10	249 <u>2</u> 251	0 <u>0</u> 0	0	0 <u>0</u> 0	0 <u>0</u> 0	BRRP <u>DIH</u> Total	CST CST	0	261	FDOT
4398251	Pleasant Hill Rd.	at Eagle Lake Rd./Oak Point Blvd.		0.02	Safety Project	Overview page 7	0	<u>0</u> 0	<u>0</u> 0		<u>0</u> 0	<u>0</u> 0	HSP Total	CST	0	498	Osceola Co.
4398851	Osceola Co. Pedestrian Lighting - Bundle A			14.84	Lighting at 32 Intersections	Overview page 7	460	0 <u>0</u> 0	1,123 <u>315</u> 1,438	<u>0</u>	-	0 <u>0</u> 0	DDR <u>HSP</u> Total	CST CST	0	1,898	FDOT
4398852	Osceola Co. Pedestrian Lighting - Bundle B			15.16	Lighting at 27 Intersections	Overview page 7	0	385 0 <u>0</u> 385	0 0 <u>0</u> 0	1,222 11	0 <u>0</u>	0 0 <u>0</u> 0	HSP DDR <u>DIH</u> Total	PE CST CST	0	1,618	FDOT
4407151	US 192	SR 429	Oren Brown Rd.	11.09	Landscaping	Overview page 9	500	1,500 1,500	<u>0</u> 0		<u>0</u> 0	<u>0</u> 0	<u>DS</u> Total	CST	0	2,000	FDOT

			Project Description				Historic			Projec	t Status an	d Cost			Estimated		
FDOT Financial Management	Project Name or			Length		2040 LRTP	Cost Prior to 2017/18				(\$000's)		Funding	Project	Future Cost After 2021/22	Total Project Cost	Responsible
Number	Designation	From	То	(Miles)	Work Description	Reference	(\$000's)	2017/18	2018/19	2019/20	2020/21	2021/22	Sources	Phases	(\$000's)	(\$000's)	Agency
2401961	SR 15/600/US 17/92	Shepard Rd.	Lake Mary Blvd.	3.65	Widen to 6 Lanes	Tech. Rep. 3 page 48	66,235	<u>0</u>		<u>0</u> 0	<u>0</u> 0	<u>0</u> 0	<u>DDR</u> Total	CST	0	66,389	FDOT
2402002 SIS Project	SR 46/429/Wekiva Pkwy.	Wekiva River Rd.	Orange Blvd.	3.53	New Road Construction	Tech. Rep. 3 page 47		9,338 500 4,517 3,024 66,561 1,458 901 895 34,136 23,563 16,468 6,089	0 0 11,087 0 0 1,200 0 0 0	4,462 0 0 0 0 0 0 0 0	0 0 0 0 0 0 0 0	0 0 0 0 0 0 0 0	DDR DIH SA WKOC ACNP CM DDR DIH PKED SA STED WKOC	ROW ROW ROW CST			FDOT
							65,992			4,462	0	_	Total		0	252,487	
2402003 SIS Project	SR 46/Wekiva Pkwy.	W of Center Rd.	1-4	1.88	Widen to 6 Lanes	Tech. Rep. 3 page 47	2,008	0 0 <u>0</u> 0	79 238	0 0 <u>0</u> 0	0 0 <u>0</u> 0	0 <u>0</u>	ACNP DDR <u>DIH</u> Total	CST CST CST	0	23,936	FDOT
2402004 SIS Project	SR 46/429/Wekiva Pkwy.	Orange Blvd.	W of I-4	2.64	New Road Construction	Tech. Rep. 3 page 47	49,287	2,472 25,400 0 30 750 0 0 0 0 28,652	5,412 0 29 1,800 103,169 0 1,498 24,399 107,947	0 2,819 3,809 0 0 0 1,800 0 0 0	0 3,775 0 0 0 0 0 0 0 0 0 0	0 0 0 0 0 0	DDR DDR DI DIH WKOC ACNP DDR DIH PKED WKOC Total	PE ROW ROW ROW DSB DSB DSB DSB DSB	o	334,396	FDOT
2402162	SR 46	Mellonville Ave.	SR 415	2.83	Widen to 4 Lanes	Tech. Rep. 3 page 48	35,308	0 103 0 0 103	0 590 <u>15,460</u>	0 0 0 <u>0</u>	0 0 0 <u>0</u> 0	0 0 0 0 <u>0</u>	DDR DS DDR <u>DDR</u> Total	CST CST INC Payback	0	51,576	FDOT
2402168	SR 46	SR 415	CR 426	8.56	Widen to 4 Lanes	Tech. Rep. 3 page 48	0	0 0 0	<u>0</u>	0 <u>0</u> 0	0 <u>0</u> 0	5,175 <u>30</u> 5,205	DDR <u>DIH</u> Total	PE PE	TBD	TBD	FDOT
4150303	SR 426/CR 419	Pine Ave.	Avenue B	1.41	Widen to 4 Lanes	Tech. Rep. 3 page 48	11,151	3,749 0 1,217 <u>0</u> 4,966	115 150 <u>7,000</u>	5,500 0 60 <u>0</u> 5,560	2,679 0 0 0 2,679	0 0 <u>0</u>	DDR DIH LF <u>SA</u> Total	ROW ROW ROW		32,321	FDOT

			Project Description							Dueleed	. 04-4	404					
FDOT Financial							Historic Cost Prior to			Project	t Status an (\$000's)	d Cost			Estimated Future Cost After	Total Project	
Management Number	Project Name or Designation	From	То	Length (Miles)	Work Description	2040 LRTP Reference	2017/18 (\$000's)	2017/18	2018/19	2019/20	2020/21	2021/22	Funding Sources	Project Phases	2021/22 (\$000's)	Cost (\$000's)	Responsible Agency
4150306	SR 426/CR 419	Pine Ave.	Avenue B	1.41	Widen to 4 Lanes	Tech. Rep. 3 page 48	0	0 0 0 0	0 0 0 0	0 0 0 <u>0</u>	7,740 1,116 115 <u>3,529</u> 12,500	0 0 0 0	CIGP DDR TRIP TRWR Total	CST CST CST CST		12,500	Seminole Co.
4150307	SR 434	Smith St.	Franklin St.	0.56	Landscaping	Overview page 9	0	92 92	0	<u>0</u>	0 0	<u>0</u>	DS Total	CST	0		Oviedo
4344121	SR 436	Boston Ave.	E of Anchor Rd.	1.66	Resurfacing	Overview page 7	1,039	341 1,296 2,204 3,841	0 <u>0</u>	0 <u>0</u>	0 0 <u>0</u> 0	0 0 <u>0</u> 0	DIH LF <u>SA</u> Total	CST CST CST	0	4,880	FDOT
4356611	SR 436	Orange/Seminole Co. Line	W of Avery Ln.	0.75	Resurfacing	Overview page 7	225	201 1,408 <u>10</u> 1,619	0 <u>0</u>	0 <u>0</u>	0 0 0 0	0 0 0 0	DIH NHRE <u>SA</u> Total	CST CST CST	0	1,844	FDOT
4366791	SR 15/600/US 17/92	N of Lake Mary Blvd.	N of Airport Blvd.	1.07	Add Continuous Right Turn Lanes	Tech. Rep. 3 page 7	1,585	130 1 0 0	8 0 0	0 3,912 <u>361</u>	131 0 0 0 131	0 0 <u>0</u>	DDR DIH DDR <u>DIH</u> Total	ROW ROW CST CST	0	7,167	FDOT
4368571	SR 15/600/US 17/92	N of Lake Mary Blvd.	Airport Blvd.	1.06	Resurfacing	Overview page 7	263	0 0 <u>0</u>	0 0 0	11 180 <u>1,425</u>	0 0 <u>0</u>	0 0 0	DDR DIH <u>DR</u> Total	CST CST CST	0		FDOT
4371147 SIS Project	SR 46/429/Wekiva Pkwy.	Wekiva River Rd.	Orange Blvd.	3.53	Landscaping	Overview page 9	0	0 <u>0</u> 0	<u>0</u>	<u>0</u>	0 <u>0</u> 0	394 3,818 4,212	DIH <u>DS</u> Total	CST CST	0	4,212	FDOT
4371148 <i>SIS Project</i>	SR 46	Orange Blvd.	I-4	1.88	Landscaping	Overview page 9	0	0 <u>0</u> 0	0 0 0	<u>0</u>	0 <u>0</u> 0	<u>343</u>	DIH <u>DS</u> Total	CST	0	396	FDOT
4392431	SR 46/429/Wekiva Pkwy.	E of Wekiva River Rd.	E of Orange Blvd.	3.53	Relocate Utility Systems	Tech. Rep. 3 page 47	0	2,068 2,068			0		DS Total	CST	0	2,068	FDOT
4398841	Seminole Co. Pedestrian Lighting - Bundle A			5.41	Lighting at 15 Intersections	Overview page 7	0	245 0 0 0 245	0 0 <u>0</u>	488 11 <u>160</u>	0 0 0 0	0 0 0 0 0	HSP DDR DIH <u>HSP</u> Total	PE CST CST CST	0	904	FDOT



Section VI

MetroPlan Orlando Transportation Improvement Program Toll Road Projects

Note: The Toll Road section of the TIP includes Florida's Turnpike Enterprise (FTE) projects and Central Florida Expressway Authority (CFX) projects. The FTE and CFX projects are funded with toll revenues rather than traditional federal and state funding categories and are therefore not subject to approval by the MetroPlan Orlando Board. However, these projects are required to be shown in the TIP for information purposes based on federal and state statutes. Projects sponsored by the Osceola County Expressway Authority (OCX), such as the Poinciana Parkway/Southport Connector, are currently shown in the State Highway section of the TIP since the funds programmed for these projects are traditional federal and state funds and are subject to Board approval. Once the OCX projects are funded with toll revenues, they will be shown in the Toll Road section of the TIP.

VI-1

MetroPlan Orlando Transportation Improvement Program <u>Toll Road Projects - Florida's Turnpike Enterprise</u> Orange County

			Project Description				Historic			Proiec	t Status and	d Cost			Estimated		
FDOT Financial Management	Project Name or			Length		2040 LRTP	Cost Prior to 2017/18				(\$000's)		Funding	Project	Future Cost After 2021/22	Total Project Cost	Responsible
Number	Designation	From	То	(Miles)	Work Description	Reference	(\$000's)	2017/18	2018/19	2019/20	2020/21 :		Sources	Phases	(\$000's)	(\$000's)	Agency
4060907 SIS Project	SR 528/Beachline Expy.	1-4	Florida's Turnpike	4.30	Signing/Pavement Markings	Overview page 7	0	<u>0</u> 0	465 465	<u>0</u> 0	<u>0</u> 0	<u>0</u>	PKYI Total	CST	0	465	FTE
4336631 SIS Project	Florida's Turnpike	at Sand Lake Rd.		1.89	New Interchange	Tech. Rep. 2 page 13	4,569	1,300 0 0 0 1,300	0 0 0 <u>100</u> 100	0 0 0 <u>0</u> 0	0 7,000 49,802 <u>0</u> 56,802	0 0 1,550 <u>0</u> 1,550	PKYI PKBD PKBD <u>PKYI</u> Total	PE RRU CST ENV	0	64,321	FTE
4357841 SIS Project	Florida's Turnpike	SR 50	Orange/Lake Co. Line	1.16	Add 2 Variable-Toll Express Lanes in Each Direction	Tech. Rep. 3 page 40	1,482	630 0 <u>0</u> 630	0 0 <u>0</u> 0	0 0 <u>500</u> 500	0 29,702 <u>0</u> 29,702	0 2,700 <u>0</u> 2,700	PKYI PKBD <u>PKYI</u> Total	PE CST ENV	o	35,014	FTE
4371564 SIS Project	SR 528/Beachline Expy.	Milepost 4.30	Milepost 8.42	4.12	Signing/Pavement Markings	Overview page 7	0	<u>0</u>	<u>0</u> 0	282 282	<u>0</u> 0	<u>0</u>	PKYI Total	CST	0	282	FTE
4371662 SIS Project	Florida's Turnpike	at I-4		0.60	Build Direct Connect Ramps	Tech. Rep. 2 page 11	4,473	914 125 <u>110,496</u> 111,535	0 0 <u>0</u> 0	0 0 <u>5,151</u> 5,151	0 0 <u>0</u> 0	0 0 <u>0</u> 0	PKYI PKYI <u>PKYI</u> Total	PE ENV DSB	0	121,159	FTE
4379871 SIS Project	Florida's Turnpike	Milepost 255.5	Milepost 259.4	3.90	Resurfacing	Overview page 7	0	10,958 10,958	<u>0</u> 0	<u>0</u> 0	<u>0</u> 0	<u>0</u> 0	PKYR Total	DSB	0	10,958	FTE
4385471 SIS Project	SR 528/Beachline Expy.	at Florida's Turnpike		1.90	Interchange Improvement	Amended into 2040 LRTP	2,103	2,000 <u>0</u> 2,000	0 <u>14,063</u> 14,063	0 <u>0</u> 0	0 <u>0</u> 0	0 <u>0</u> 0	PKYI <u>PKYI</u> Total	PD&E PE	190,796	208,962	FTE
4385481 SIS Project	Florida's Turnpike	at SR 429		1.54	Bridge Painting	Overview page 7	0	0 <u>0</u> 0	532 <u>0</u> 532	0 <u>7,630</u> 7,630	0 <u>0</u> 0	0 <u>0</u> 0	PKYR <u>PKYR</u> Total	PE CST	0	8,162	FTE
4394571 SIS Project	Florida's Turnpike	Milepost 269.4	Milepost 274.0	9.17	Resurfacing	Overview page 7	65	1,404 <u>0</u> 1,404	0 <u>13,402</u> 13,402	0 <u>0</u> 0	0 <u>0</u> 0	0 <u>0</u> 0	PKYR <u>PKYR</u> Total	PE CST	0	14,871	FTE
4394572 SIS Project	Florida's Turnpike	ramps at SR 408, SR 429 & SR 50		4.39	Guardrail Improvements	Overview page 7	306	<u>0</u> 0	3,680 3,680	<u>0</u> 0	<u>0</u> 0	<u>0</u> 0	PKYR Total	CST	0	3,986	FTE
4394781 SIS Project	SR 528/Beachline Expy.	Milepost 30.8	Milepost 35.8	4.96	Resurfacing	Overview page 7	144	<u>560</u> 560	<u>0</u> 0	<u>0</u> 0	<u>0</u>	<u>0</u>	PKYR Total	CST	0	704	FTE
4402901 SIS Project	SR 429/Western Beltway	Milepost 5.3	Milepost 11.0	5.33	Resurfacing	Overview page 7	0	<u>0</u> 0	<u>0</u> 0	1,242 1,242	<u>0</u>	<u>0</u>	PKYR Total	PE	TBD	TBD	FTE
4402902 SIS Project	SR 429/Western Beltway	Milepost 5.3	Milepost 11.0	5.33	Guardrail Improvements	Overview page 7	0	0 <u>0</u> 0	400 <u>0</u> 400	0 <u>0</u> 0	0 <u>405</u> 405	0 <u>0</u> 0	PKYR <u>PKYR</u> Total	PE CST	0	805	FTE
4402931	Florida's Turnpike	Milepost 259.9	Milepost 266.8	6.90	Resurfacing	Overview page 7	2	0 <u>0</u> 0	1,971 <u>0</u> 1,971	0 20,364 20,364	0 <u>0</u> 0	0 <u>0</u> 0	PKYR <u>PKYR</u> Total	PE CST	0	22,337	

MetroPlan Orlando Transportation Improvement Program <u>Toll Road Projects - Florida's Turnpike Enterprise</u>

Orange County

FDOT			Project Description				Historic Cost			Proje	ect Status a (\$000's)				Estimated Future	Total	
Financial Management Number	Project Name or Designation	From	То	Length (Miles)	Work Description	2040 LRTP Reference	Prior to 2017/18	2017/18	2018/19	2019/20	,		Funding Sources	Project Phases	Cost After 2021/22 (\$000's)	Project Cost (\$000's)	Responsible Agency
4402932	Florida's Turnpike	Milepost 259.9	Milepost 266.8	6.90	Guardrail Improvements	Overview page 7	2	450 <u>0</u> 450	<u>0</u>	0 <u>677</u> 677		0 <u>0</u> 0	PKYR <u>PKYR</u> Total	PE CST	0	1,129	
4403141	Colonial Pkwy.	Woodbury Rd.	SR 520	7.00	New Road Construction	Amended into 2040 LRTP	238	4,000 4,000	<u>0</u> 0	<u>0</u> 0	<u>0</u> 0	<u>0</u> 0	<u>PKYI</u> Total	PD&E	TBD	TBD	
4403151	Colonial Pkwy.	SR 520	SR 528/Beachline Expy.		New Road Construction	Amended into 2040 LRTP	15	<u>0</u> 0	<u>0</u> 0	<u>0</u> 0	<u>0</u> 0	2,000 2,000	PKYI Total	PD&E	TBD	TBD	

MetroPlan Orlando Transportation Improvement Program <u>Toll Road Projects - Florida's Turnpike Enterprise</u> Osceola County

					0200014	-											
FDOT			Project Description			_	Historic Cost			Proje	ect Status a (\$000's)				Estimated Future	Total	
Financial Management Number	Project Name or Designation	From	То	Length (Miles)	Work Description	2040 LRTP Reference	Prior to 2017/18 (\$000's)	2017/18	2018/19	2019/20	2020/21	2021/22	Funding Sources	Project Phases	Cost After 2021/22 (\$000's)	Project Cost (\$000's)	Responsible Agency
4114064 SIS Project	Florida's Turnpike	S of Osceola Pkwy.	Orange/Osceola Co. Line	0.76	Add 2 Variable-Toll Express Lanes in Each Direction	Tech. Rep. 3 page 40	9,877	<u>0</u> 0	_	<u>0</u> 0	<u>0</u> 0	<u>0</u> 0	<u>PKYI</u> Total	CST	0	9,882	FTE
4289711 SIS Project	SR 417/Southern Connector Extension			1.40	Bridge Painting	Overview page 7	211	0 <u>0</u> 0	<u>0</u>	94 <u>4,898</u> 4,992	<u>0</u>	0 <u>0</u> 0	PKYI <u>PKYR</u> Total	CST CST	0	5,203	FTE
4328264 SIS Project	Florida's Turnpike	Milepost 217.0	Milepost 220.1	3.13	Resurfacing	Overview page 7	2	6,142 6,142		<u>0</u> 0	<u>0</u> 0	<u>0</u> 0	PKYR Total	CST	0	6,144	FTE
4328265 SIS Project	Florida's Turnpike	Milepost 217.0	Milepost 220.1	3.13	Guardrail Improvements	Overview page 7	2	<u>539</u> 539		<u>0</u> 0	_	<u>0</u> 0	PKYI Total	CST	0	541	FTE
4351691 SIS Project	Florida's Turnpike	Milepost 207.0	Milepost 216.95	9.95	Resurfacing	Overview page 7	1,499	22,943 22,943		<u>0</u> 0	<u>0</u> 0	<u>0</u> 0	PKYR Total	CST	0	24,442	FTE
4351693 SIS Project	Florida's Turnpike	Milepost 207.0	Milepost 216.95	9.95	Guardrail Improvements	Overview page 7	341	3,505 3,505		<u>0</u> 0	_	<u>0</u> 0	<u>PKYI</u> Total	CST	0	3,846	FTE
4361941 SIS Project	Florida's Turnpike	US 192/441	Osceola Pkwy.	6.93	Add 2 Variable-Toll Express Lanes in Each Direction	Tech. Rep. 3 page 40	10,265	800 0 0 0 800	1,000 115,434 <u>150</u>	0 0 0 <u>0</u>		<u>0</u>	PKYI PKYI PKYI <u>PKYI</u> Total	PE ROW CST ENV	0	136,649	FTE
4365161 SIS Project	Florida's Turnpike	Milepost 235.0	Milepost 238.8	3.81	Resurfacing	Overview page 7	23	0 <u>0</u> 0	<u>0</u>	0 <u>4,997</u> 4,997	0 <u>0</u> 0	0 <u>0</u> 0	PKYR <u>PKYR</u> Total	PE CST	0	5,504	FTE
4365163 SIS Project	Florida's Turnpike	Milepost 235.0	Milepost 238.8	3.81	Guardrail Improvements	Overview page 7	242	<u>0</u> 0		1,098 1,098			PKYR Total	CST	0	1,340	FTE
4402891 SIS Project	SR 429/Western Beltway	Milepost 0.0	Milepost 5.3	4.53	Resurfacing	Overview page 7	0	<u>0</u>		1,249 1,249		<u>0</u>	PKYR Total	PE	TBD	TBD	FTE
4402892 SIS Project	SR 429/Western Beltway	Milepost 0.0	Milepost 5.3	4.53	Guardrail Improvements	Overview page 7	0	0 <u>0</u> 0	0	0 <u>0</u> 0	387	<u>0</u>	PKYR <u>PKYR</u> Total	PE CST	0	787	FTE
4407001 SIS Project	Florida's Turnpike	Milepost 190.5	Milepost 198.5	8.00	Resurfacing	Overview page 7	2	0 <u>0</u> 0	<u>0</u>	0 <u>18,575</u> 18,575		0 <u>0</u> 0	PKYR <u>PKYR</u> Total	PE CST	0	20,375	FTE
4407002 SIS Project	Florida's Turnpike	Milepost 190.5	Milepost 198.5	8.00	Guardrail Improvements	Overview page 7	0	500 <u>0</u> 500	<u>0</u>	0 <u>625</u> 625		0 <u>0</u> 0	PKYR <u>PKYR</u> Total	PE CST	0	1,125	FTE
4408591 SIS Project	Florida's Turnpike	at Kissimmee Park Rd.		0.40	Convert Toll Plaza to All Electronic	Overview page 7	0	495 495		<u>0</u> 0	<u>0</u> 0	<u>0</u>	<u>PKYI</u> Total	PE	TBD	TBD	FTE

MetroPlan Orlando Transportation Improvement Program <u>Toll Road Projects - Florida's Turnpike Enterprise</u> Seminole County

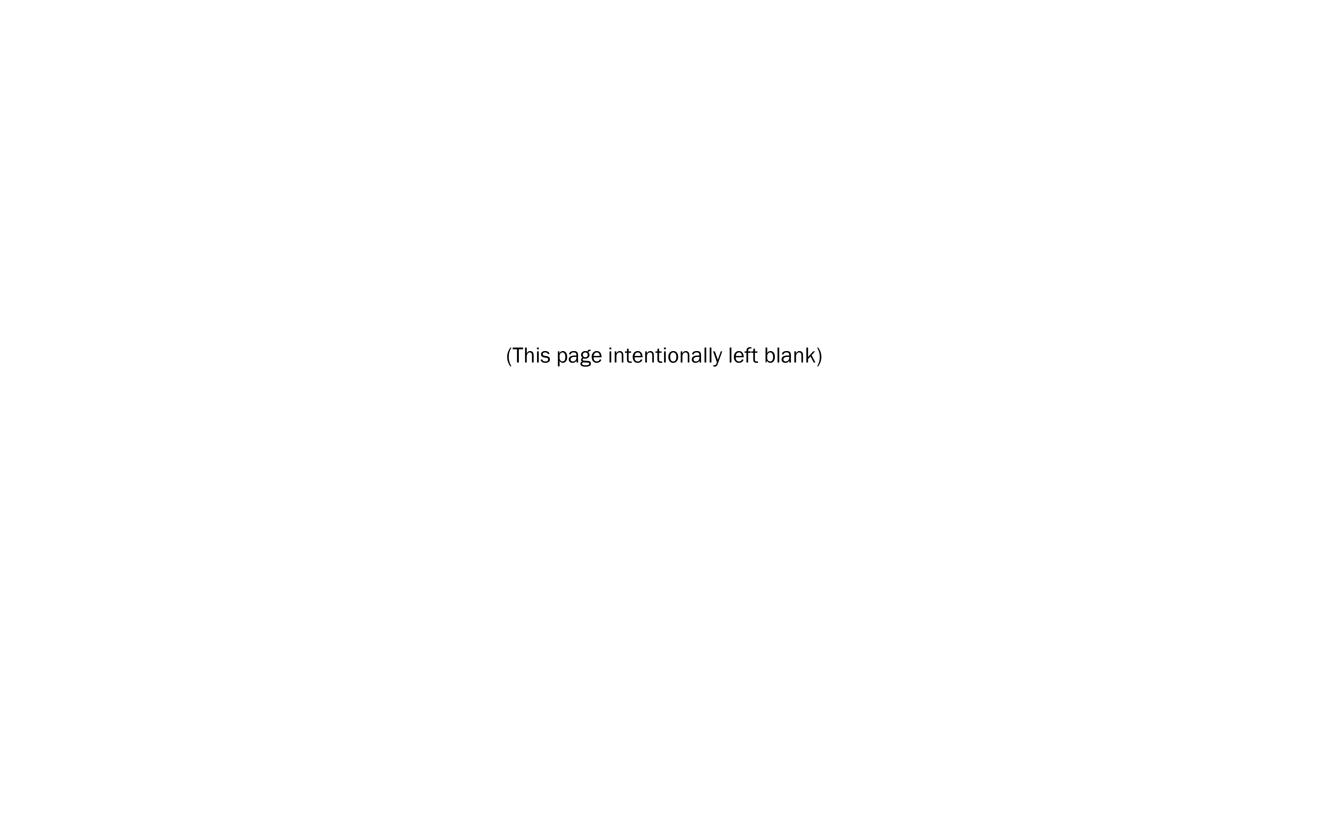
			Project Description				Historic			Proje	ct Status a				Estimated		
FDOT Financial Management Number	Project Name or Designation	From	То	Length (Miles)	Work Description	2040 LRTP Reference	Cost Prior to 2017/18 (\$000's)	2017/18	2018/19	2019/20	(\$000's) 2020/21	2021/22	Funding Sources	Project Phases	Future Cost After 2021/22 (\$000's)	Total Project Cost (\$000's)	Responsible Agency
2402592 SIS Project	SR 417	E of Old Lake Mary Rd.	2,157' E of Rinehart Rd.	2.66	New 4-Lane Expressway	Completed before 2010	31,495	2,482 2,482		2,482 2,482	2,482 2,482	2,482 2,482	<u>PKYI</u> Total	Payback	8,065	51,970	FTE
4385491 SIS Project	SR 417	Milepost 50.3	Milepost 54.6	4.51	Bridge Painting	Overview page 7	0	0 <u>0</u> 0	156 <u>0</u> 156	0 <u>2,245</u> 2,245	0 <u>0</u> 0	0 <u>0</u> 0	PKYR <u>PKYR</u> Total	PE CST	O	2,401	FTE
4402911 SIS Project	SR 417	Milepost 38.0	Milepost 44.5	6.50	Resurfacing	Overview page 7	2	0 <u>0</u> 0	1,316 <u>0</u> 1,316	0 <u>14,687</u> 14,687	0 <u>0</u> 0	0 <u>0</u> 0	PKYR <u>PKYR</u> Total	PE CST	0	16,005	FTE
4402912 SIS Project	SR 417	Milepost 38.0	Milepost 44.5	6.50	Guardrail Improvements	Overview page 7	0	400 <u>0</u> 400	0 <u>0</u> 0	0 <u>785</u> 785	0 <u>0</u> 0	0 <u>0</u> 0	PKYR <u>PKYR</u> Total	PE CST	0	1,185	FTE
4402921 SIS Project	SR 417	Milepost 44.5	Milepost 49.9	5.40	Resurfacing	Overview page 7	0	<u>0</u> 0	<u>0</u>	<u>924</u> 924	<u>0</u> 0	<u>0</u> 0	PKYR Total	PE	TBD	TBD	FTE
4402922 SIS Project	SR 417	Milepost 44.5	Milepost 49.9	5.40	Guardrail Improvements	Overview page 7	0	0 <u>0</u> 0	400 <u>0</u> 400	0 <u>0</u> 0	0 <u>850</u> 850	0 <u>0</u> 0	PKYR <u>PKYR</u> Total	PE CST	0	1,250	FTE

			Project Description				Historic			Proje	ect Status a	nd Cost			Estimated		
							Cost Prior to				(\$000's)				Future Cost After	Total Project	
Project Number	Project Name or Designation	From	То	Length (Miles)	Work Description	2040 LRTP Reference	2017/18 (\$000's)	2017/18	2018/19	2019/20	2020/21	2021/22	Funding Sources	Project Phases	2021/22 (\$000's)	Cost (\$000's)	Responsible Agency
99092 SIS Project	SR 417	Econlockhatchee Tr.	Orange/Seminole Co. Line	2.30	Widen to 6 Lanes	Tech. Rep. 3 page 4	0	7,080 7,080		<u>0</u> 0	<u>0</u> 0	<u>0</u> 0	<u>SP</u> Total	PE/CST	0	32,850	CFX
99120 SIS Project	SR 417	International Dr.	John Young Pkwy.	3.60	Widen to 6 Lanes	Tech. Rep. 3 page 41	0	4,559 4,559		47,309 47,309		<u>0</u> 0	<u>SP</u> Total	PE/CST	0	77,510	CFX
99121 SIS Project	SR 417	John Young Pkwy.	Landstar Blvd.	3.80	Widen to 6 Lanes	Tech. Rep. 3 page 41	0	2,700 2,700		42,061 42,061	21,031 21,031	<u>0</u> 0	<u>SP</u> Total	PE/CST	0	68,504	CFX
99138 SIS Project	SR 417	Landstar Blvd.	Boggy Creek Rd.	2.60	Widen to 6 Lanes	Tech. Rep. 3 page 41	0	<u>0</u> 0		16,491 16,491	32,962 32,962	<u>0</u> 0	<u>SP</u> Total	PE/CST	0	53,688	CFX
99139 SIS Project	SR 417	Narcoossee Rd.	SR 528	3.90	Widen to 6 Lanes	Tech. Rep. 3 page 41	0	<u>0</u> 0	_	3,613 3,613	21,860 21,860	43,699 43,699	<u>SP</u> Total	PE/CST	0	69,172	CFX
99140 SIS Project	SR 417	Boggy Creek Rd.	Narcoossee Rd.	5.30	Widen to 6 Lanes	Tech. Rep. 3 page 41	0	<u>0</u> 0	_	<u>0</u> 0	_	7,825 7,825	<u>SP</u> Total	PE	TBD	TBD	CFX
99099 SIS Project	SR 417	at SR 528			Ramp Improvements	Overview page 7	461	7,014 7,014		<u>0</u> 0	_	<u>0</u> 0	<u>SP</u> Total	Bid./CST	0	10,979	CFX
99117 SIS Project	SR 417	at Curry Ford Rd.			Southbound On-Ramp Improvements	Overview page 7	0	302 302		<u>0</u> 0		<u>0</u> 0	<u>SP</u> Total	CST	0	302	CFX
99125 SIS Project	SR 417	Curry Ford Rd.	Lake Underhill Rd.	1.60	Landscaping	Overview page 9	0	<u>0</u> 0		<u>19</u> 19			<u>SP</u> Total	PE/CST/ Maintenance	0	347	CFX
99126 SIS Project	SR 408	at SR 417			Landscaping	Overview page 9	0	<u>0</u> 0	_	<u>0</u> 0		81 81	<u>SP</u> Total	PE/Bid.	0	81	CFX
99127 SIS Project	SR 417	at Florida's Turnpike			Landscaping	Overview page 9	0	<u>0</u> 0	_	<u>59</u>			<u>SP</u> Total	PE/CST/ Maintenance	0	854	CFX
99141 SIS Project	SR 429	at Florida's Turnpike			Improve Interchange	Overview page 9	0	113 113	411 411	1,246 1,246			<u>SP</u> Total	PE/CST	0	31,833	CFX
99122 SIS Project	SR 429	Florida's Turnpike/SR 50	West Rd.	4.20	Widen to 6 Lanes	Tech. Rep. 3 page 41	0	<u>0</u> 0		22,119 22,119	44,218 44,218	<u>0</u> 0	<u>SP</u> Total	PE/CST	0	72,018	CFX
99142 SIS Project	SR 429	West Rd.	CR 437A	2.50	Widen to 6 Lanes	Tech. Rep. 3 page 41	0	<u>0</u> 0		3,286 3,286	12,790 12,790	26,040 26,040	<u>SP</u> Total	PE/CST	0	42,116	CFX
99143 SIS Project	SR 429	CR 535	Florida's Turnpike	3.10	Widen to 6 Lanes	Tech. Rep. 3 page 41	0	<u>0</u> 0	_	4,452 4,452	17,325 17,325	34,630 34,630	<u>SP</u> Total	PE/CST	0	56,407	CFX
99100 SIS Project	SR 429	at CR 535			Northbound On-Ramp Improvements	Overview page 7	186	3,057 3,057		<u>0</u>	<u>0</u> 0	<u>0</u> 0	<u>SP</u> Total	Bid./CST	0	4,767	CFX
99093 SIS Project	SR 408	Good Homes Rd.	E of Hiawassee Rd.	1.80	Widen to 8 Lanes	Tech. Rep. 3 page 4	14,193	13,440 13,440	<u>0</u>	<u>0</u>		<u>0</u> 0	<u>SP</u> Total	CST	0	27,633	CFX
99094 SIS Project	SR 408	SR 417	Alafaya Tr.	4.10	Widen to 8 Lanes	Tech. Rep. 3 page 4	0	33,203 33,203		11,067 11,067	<u>0</u> 0	<u>0</u> 0	<u>SP</u> Total	PE/CST	0	88,539	CFX
99144 SIS Project	SR 528	SR 436	Goldenrod Rd.	1.40	Widen to 8 Lanes	Tech. Rep. 3 page 41	0	2,549 2,549		39,680 39,680		<u>0</u> 0	<u>SP</u> Total	PE/CST	0	64,629	CFX
99095 SIS Project	SR 528	Narcoossee Rd.	SR 417	1.90	Widen to 8 Lanes	Tech. Rep. 3 page 41	0	<u>0</u> 0	<u>0</u> 0	901 901	1,130 1,130	29,881 29,881	<u>SP</u> Total	PE/CST	0	31,912	CFX

			Project Description				Historic			Proje	ect Status a				Estimated		
							Cost Prior to				(\$000's)				Future Cost After	Total Project	
Project Number	Project Name or Designation	From	То	Length (Miles)	Work Description	2040 LRTP Reference	2017/18 (\$000's)	2017/18	2018/19	2019/20	2020/21	2021/22	Funding Sources	Project Phases	2021/22 (\$000's)	Cost (\$000's)	Responsible Agency
99097 SIS Project	SR 528	at Econlockhatchee River			Bridge Replacement/Widening	Overview page 7	6,343	13,171 13,171		<u>0</u> 0		<u>0</u>	<u>SP</u> Total	CST	0	22,807	CFX
99137 SIS Project	SR 528 Frontage	Boggy Creek Rd.	SR 436	2.10	Landscaping	Overview page 9	0	<u>0</u> 0	-	<u>0</u> 0			<u>SP</u> Total	PE/CST/ Maintenance	0	270	CFX
99026 SIS Project	Misc. Safety, Guardrail, Drainage & Lighting	Systemwide			Miscellaneous Upgrades	Overview page 7	7,466	404 404		781 781	<u>756</u> 756		<u>SP</u> Total	PE/CST	0	10,562	CFX
99124 SIS Project	Multimodal/Intermodal Opportunity Study				Multimodal/Intermodal Study	Overview page 7	0	300 300		300 300		300 300	<u>SP</u> Total	Study	0	1,500	CFX
99145 SIS Project	Safety Campaign				Safety Communications Project	Overview page 7	0	193 193	176 176	160 160	120 120	100 100	<u>SP</u> Total	Communic.	0	749	CFX
99146 SIS Project	SR 528 Fencing	Narcoossee Rd.	E of SR 520	18.00	Safety Project	Overview page 7	0	10 10		<u>0</u> 0		<u>0</u> 0	<u>SP</u> Total	PE/CST	0	3,149	CFX
99104 SIS Project	SR 408 Eastern Extension	Challenger Pkwy.	SR 520	7.30	New 4-Lane Expressway	Tech. Rep. 3 page 40	2,305	1,000 1,000		1,675 1,675		<u>0</u> 0	<u>SP</u> Total	PD&E/Line & Grade	TBD	TBD	CFX
99129	SR 528 Northeast District Connector Study	SR 528	Northeast District	8.00	New Expressway Study	2040 LRTP to be amended	0	995 995		<u>0</u> 0	_	<u>0</u> 0	<u>SP</u> Total	Study	0	1,985	CFX
99147	Osceola Pkwy. Extension Feasibility Study	Northeast Connector	SR 417		New Expressway Study	Overview page 7	0	1,125 1,125		<u>0</u> 0		<u>0</u> 0	<u>SP</u> Total	Study	0	1,125	CFX
99148	Northwest Connector Expressway Study	Florida's Turnpike	Osceola Pkwy. Extension		New Expressway Study	Overview page 7	0	1,125 1,125		<u>0</u> 0		<u>0</u> 0	<u>SP</u> Total	Study	0	1,125	CFX
99149	Southport Connector Feasibility Study	Poinciana Pkwy.	Florida's Turnpike		New Expressway Study	Overview page 7	0	938 938		<u>0</u> 0	<u>0</u> 0	<u>0</u> 0	<u>SP</u> Total	Study	0	938	CFX
99150	Poinciana/I-4 Connector Feasibility Study	1-4	Poinciana Pkwy.		New Expressway Study	Overview page 7	0	1,125 1,125		<u>0</u> 0		<u>0</u> 0	<u>SP</u> Total	Study	0	1,125	CFX
99151	SR 414 Direct Connection Study	US 441	SR 434		New Expressway Study	Overview page 7	0	150 150		<u>0</u> 0		<u>0</u> 0	<u>SP</u> Total	Study	0	150	CFX
99152	Lake/Orange Connector Feasibility Study	US 27	SR 429		New Expressway Study	Overview page 7	0	<u>0</u> 0		825 825	<u>0</u> 0	<u>0</u> 0	<u>SP</u> Total	Study	0	1,110	CFX
99153	Expansion PD&E Based on Feasibility Studies (1)				New Expressway Study	Overview page 7	0	<u>0</u> 0		1,046 1,046			<u>SP</u> Total	PD&E/Line & Grade	0	4,318	CFX
99154	Expansion PD&E Based on Feasibility Studies (2)				New Expressway Study	Overview page 7	0	<u>0</u> 0		1,085 1,085	1,074 1,074	1,142 1,142	SP Total	PD&E/Line & Grade	0	3,301	CFX
99103 SIS Project	SR 429	at SR 414			Landscaping	Overview page 9	3,911	<u>5</u> 5	<u>0</u>	<u>0</u> 0		<u>0</u> 0	SP Total	Maintenance	0	3,916	CFX
99128 SIS Project	SR 429	at SR 414			Landscaping Phase 2	Overview page 9	947	825 825		<u>5</u> 5	_	<u>0</u> 0	<u>SP</u> Total	CST/ Maintenance	0	1,797	CFX
99105 SIS Project	Wekiva Pkwy Section 1A	US 441 Interchange	N of Ponkan Rd.	2.30	New 4-Lane Expressway	Tech. Rep. 3 page 47	75,855	2,100 2,100		<u>0</u> 0	<u>0</u> 0	<u>0</u> 0	SP/CF Total	CST	0	77,955	CFX
99078 SIS Project	Wekiva Pkwy Section 1B	N of Ponkan Rd.	N of Kelly Park Rd.	2.30	New 4-Lane Expressway	Tech. Rep. 3 page 47	60,992	2,625 2,625		<u>0</u> 0	<u>0</u> 0	<u>0</u> 0	SP/CF Total	CST	0	63,617	CFX

					*		-	-									
			Project Description				Historic Cost Prior to			Proje	ect Status a (\$000's)				Estimated Future Cost After	Total Project	
Project Number	Project Name or Designation	From	То	Length (Miles)	Work Description	2040 LRTP Reference	2017/18 (\$000's)	2017/18	2018/19	2019/20	2020/21	2021/22	Funding Sources	Project Phases	2021/22 (\$000's)	Cost (\$000's)	Responsible Agency
99080 SIS Project	Wekiva Pkwy Section 2A	E of CR 437	E of Mt. Plymouth Rd.	2.00	New 4-Lane Expressway	Tech. Rep. 3 page 47	47,056	21,255 21,255		<u>0</u> 0	<u>0</u> 0	<u>0</u> 0	SP/CF Total	CST	0	68,311	CFX
99079 SIS Project	Wekiva Pkwy Section 2B	N of Kelly Park Rd.	E of CR 437	2.00	New 4-Lane Expressway	Tech. Rep. 3 page 47	85,508	26,008 26,008		<u>0</u> 0	_	<u>0</u> 0	SP/CF Total	CST	0	111,516	CFX
99081 SIS Project	Wekiva Pkwy Section 2C	Orange/Lake Co. Line	SR 46 E of Round Lake Rd.	1.30	New 4-Lane Expressway	Tech. Rep. 3 page 47	53,154	17,730 17,730		<u>0</u> 0	_	<u>0</u> 0	SP/CF Total	CST	0	70,884	CFX
99131 SIS Project	Wekiva Pkwy.	US 441	Kelly Park Rd.		Landscaping	Overview page 9	0	2,451 2,451		60 60		1 —	<u>SP</u> Total	CST/ Maintenance	0	2,571	CFX
99155 SIS Project	Wekiva Pkwy.	Coronado Summerset Dr.	SR 46		Landscaping	Overview page 9	0	<u>527</u> 527		20 20			<u>SP</u> Total	PE/CST/ Maintenance	0	1,047	CFX
99156 SIS Project	Wekiva Pkwy.	SR 453	SR 429		Landscaping	Overview page 9	0	80 80		20 20		<u>0</u> 0	<u>SP</u> Total	PE/CST/ Maintenance	0	1,098	CFX
99157 SIS Project	Wekiva Pkwy.	Utility Viaduct	Mt. Plymouth Rd.		Landscaping	Overview page 9	0	26 26		295 295			<u>SP</u> Total	PE/CST/ Maintenance	0	664	CFX
99158 SIS Project	Wekiva Pkwy.	at Kelly Park Rd.			Landscaping	Overview page 9	O	<u>0</u> 0		973 973			<u>SP</u> Total	PE/CST/ Maintenance	0	1,084	CFX
99159 SIS Project	Wekiva Pkwy.	N of SR 429/453 Interchange	Coronado Summerset Dr.		Landscaping	Overview page 9	O	<u>0</u> 0		627 627	589 589	20 20	<u>SP</u> Total	PE/CST/ Maintenance	0	1,278	CFX
99160 SIS Project	Wekiva Pkwy.	Pond 1	Utility Viaduct		Landscaping	Overview page 9	O	<u>0</u> 0		<u>95</u> 95			<u>SP</u> Total	PE/CST/ Maintenance	0	1,281	CFX
99082 SIS Project	SR 429/Wekiva Pkwy.	US 441	E of Mt. Plymouth Rd. & NW to SR 46		New 4-Lane Expressway (Right of Way)	Tech. Rep. 3 page 47	142,631	47,656 47,656		648 648			SP/CF Total	ROW	0	199,432	CFX
99133 SIS Project	SR 408	at SR 417 (Phase 2)			Add Ramps, Mill & Resurface	Tech. Rep. 3 page 4	282	39,760 39,760		<u>0</u> 0			<u>SP</u> Total	CST	0	79,802	CFX
99043 SIS Project	SR 429/Western Expy.	at Schofield Rd.			Landscaping	Overview page 9	0	<u>0</u> 0	13 13	433 433			<u>SP</u> Total	PE/CST Maintenance	0	486	CFX
99083 SIS Project	SR 417	at Boggy Creek Rd. (Phase 3)			Landscaping	Overview page 9	0	<u>58</u> 58		20 20			<u>SP</u> Total	PE/CST Maintenance	0	947	CFX
99107 SIS Project	SR 528	at Innovation Way			Add New Interchange	Tech. Rep. 3 page 5	52,695	26,936 26,936		<u>0</u> 0			<u>SP</u> Total	DSB	0	79,631	CFX
99108 SIS Project	SR 408	at I-4 Ultimate			Reconstruct Interchange	Tech. Rep. 2 page 11	2,024	75,964 75,964		80,968 80,968			<u>SP</u> Total	Contribution	0	234,920	CFX
99134 SIS Project	SR 429 New Interchange Studies				Interchange Studies & Design	2040 LRTP to be amended	0	160 160	1,033 1,033	6,195 6,195	6,184 6,184		<u>SP</u> Total	Study/PE	0	13,572	CFX
99136 SIS Project	SR 528	at Innovation Way			Landscaping	Overview page 9	0	<u>0</u> 0	_	<u>0</u> 0	49 49		<u>SP</u> Total	PE/CST Maintenance	0	663	CFX
99049 SIS Project	Miscellaneous Facility Improvements				Upgrade/Replace Facilities	Overview page 7	5,394	3,378 3,378		1,330 1,330			<u>SP</u> Total	PE/CST	0	18,519	CFX
99054 SIS Project	Miscellaneous Technology Projects				System Upgrades and Equipment	Overview page 10	36,703	50,975 50,975		12,611 12,611	4,721 4,721	3,909 3,909	<u>SP</u> Total	PE/CST	0	150,667	CFX

			Historic			Estimated											
							Cost Prior to		(\$00						Future Cost After	Total Project	
Project Number	Project Name or Designation	From	То	Length (Miles)	Work Description	2040 LRTP Reference	2017/18 (\$000's)	2017/18	2018/19	2019/20	2020/21	2021/22	Funding Sources	Project Phases	2021/22 (\$000's)	Cost (\$000's)	Responsible Agency
99055	Miscellaneous Signing &	Systemwide			Signing & Pavement Markings	Overview		2,520					<u>SP</u>	PE/CST			CFX
SIS Project	Pavement Markings					page 7	1,616	2,520	1,981	1,969	1,394	180	Total		0	9,660	
99058	Miscellaneous Resurfacing,	Systemwide			Renewal/Replacement Projects	Overview		31,850	96,118	34,880	40,463	23,574	R&R	PE/CST			CFX
SIS Project	Drainage & Repair Projects					page 7	96,458	31,850	96,118	34,880	40,463	23,574	Total		0	323,343	
99059	Miscellaneous Landscape	Systemwide			Landscaping	Overview		<u>810</u>		1,435	810	<u>805</u>	SP	PE/CST			CFX
SIS Project	Projects					page 9	1,500	810	805	1,435	810	805	Total		0	6,165	
99073	Goldenrod Rd.	Lee Vista Blvd.	Narcoossee Rd.	0.90	Resurfacing	Overview		<u>715</u>		0	0	0	NSP	CST			CFX
						page 7	0	715	690	0	0	0	Total		0	1,405	



Section VII

MetroPlan Orlando Transportation Improvement Program Transportation Systems Management & Operations Projects

MetroPlan Orlando Transportation Improvement Program <u>Transportation Systems Management & Operations Projects</u> Orange County

FDOT			Project Description			_	Historic Cost			•	Status an (\$000's)	d Cost		Estimated Future	Total		
Financial Management Number	Project Name or Designation	From	То	Length (Miles)	Work Description		Prior to 2017/18 (\$000's)	2017/18	2018/19	2019/20	2020/21	2021/22	Funding Sources	Project Phases	Cost After 2021/22 (\$000's)	Project Cost (\$000's)	Responsible Agency
4176892	Traffic Control Devices	Countywide			Funding Set-Aside	Overview page 10	0	863 863		863 863	863 863			CST	0	3,452	MetroPlan Orlando
4355251	Gatlin Ave.	at Barber Park Access Rd./ Kennedy Ave.			Intersection Improvement	Overview page 10	158	<u>0</u> 0	1,338 1,338	<u>0</u> 0	<u>0</u>	-		CST	0	1,496	Orange Co.
4355261	SR 434/Alafaya Tr.	at Corporate Blvd.			Intersection Improvement	Overview page 10	220	<u>0</u> 0	_	<u>0</u> 0	<u>566</u>		SU Total	CST	0	786	Orange Co.
4355271	Powers Dr.	at North Ln.			Intersection Improvement	Overview page 10	300	<u>0</u> 0	<u>0</u> 0	<u>0</u> 0	<u>567</u> 567			CST	0	867	Orange Co.
4355541	Vineland Ave.	at SR 535			Intersection Improvement	Overview page 10	302	<u>0</u> 0	_	1,675 1,675	0		SU Total	CST	0	1,977	Orange Co.
4355871	Wallace Rd.	at Dr. Phillips Blvd.		0.50	Intersection Improvement	Overview page 10	200	1,721 1,721		<u>0</u> 0	0	<u>0</u>	SU Total	CST	0	1,921	Orange Co.
4363461	UCF Big Data Research	Countywide			Advanced Traveler Information System	Overview page 10	200	100 100		100 100	0			OPS	0	600	Orange Co.
4375081	Orlando Pedestrian Traffic Signals	Citywide			Traffic Signals	Overview page 10	0	23 443 0 <u>0</u> 466	0 0 <u>0</u>	0 0 <u>0</u>	0 0 25 <u>2,104</u> 2,129	0 0 0 0		PE PE CST CST	0	2,595	Orlando
4375921	SR 500/US 441	S of SR 482/Sand Lake Rd.	N of SR 482/Sand Lake Rd.	0.15	Intersection Improvement	Overview page 10	789	0 0 <u>0</u> 0	767 34 <u>71</u> 872	0 0 <u>0</u> 0	0 0 0	0 0 0 0	DDR DIH	CST CST CST	0	1,661	FDOT

MetroPlan Orlando Transportation Improvement Program <u>Transportation Systems Management & Operations Projects</u> Osceola County

FDOT Financial Management Number			Project Description		Histori		Historic			Estimated							
	Project Name or Designation	From	То	Length (Miles)	Work Description	2040 LRTP Reference	Cost Prior to 2017/18 (\$000's)	2017/18	2018/19	2019/20	(\$000's) 2020/21	2021/22	Funding Sources	Project Phases	Future Cost After 2021/22 (\$000's)	Total Project Cost (\$000's)	Responsible Agency
4176893	Traffic Control Devices	Countywide			Funding Set-Aside	Overview page 10	0	110 110			<u>110</u> 110		<u>SU</u> Total	CST	0	440	MetroPlan Orlando
4183211	SR 500/US 17/92	SR 530/US 192	Donegan Ave.	1.10	Add Turn Lane(s)	Overview page 10	6,055	<u>0</u> 0	46 46		<u>0</u>	<u>0</u> 0	<u>DDR</u> Total	CST	0	6,101	FDOT
4349161	W. Oak St.	at John Young Pkwy.		0.52	Intersection Improvement	Overview page 10	2,531	<u>0</u> 0	<u>0</u> 0	1,675 1,675	<u>0</u> 0	_	<u>SU</u> Total	CST	0	4,206	Kissimmee
43745111	US 192	at Hoagland Blvd.		0.03	Intersection Improvement	Overview page 10		0 0 0 0	150 288 0 <u>0</u>	145 0 <u>0</u>	0 37 33 <u>1,286</u>	0 0 <u>0</u>	HSP DDR <u>HSP</u>	PE ROW CST CST			FDOT
4375991	SR 500/600/US 17/92	at Westgate Dr.		0.28	Traffic Operations Improvement	Overview page 10	706	0 0 0 0	438 8 75 486 569	0 0 <u>0</u>	1,356 0 0 0	0 0 0 0	DDR DIH DS Total	CST CST CST	0	2,645	FDOT

MetroPlan Orlando Transportation Improvement Program <u>Transportation Systems Management & Operations Projects</u> Seminole County

FDOT Financial			Project Description				Historic								Estimated		
							Cost Prior to					Future Cost After	Total Project				
Management Number	Project Name or Designation	From	То	Length (Miles)	Work Description	2040 LRTP Reference	2017/18 (\$000's)	2017/18	2018/19	2019/20	2020/21	2021/22	Funding Sources	Project Phases	2021/22 (\$000's)	Cost (\$000's)	Responsible Agency
2402691	Regional Congestion	Regionwide			Projects to be Identified by	Overview		1,327 1,327	1,394 1,394	0	0	5,749 5,749	<u>SU</u>	CST	0	8,470	MetroPlan
	Mitigation				Congestion Management System	page 10		1,327	1,394	U	U	5,749	Total			8,470	Orlando
4176891	Traffic Control Devices	Countywide			Funding Set-Aside	Overview		278	278	278	278		SU	CST			MetroPlan
						page 10	0	278	278	278	278	0	Total		0	1,112	Orlando
4326421	SR 434	at Winding Hollow Blvd.			Add Turn Lanes	Overview		0	0	419	0		SU	CST			Winter
						page 10	147	0	0	419	0	0	Total		0	566	Springs
4326423	SR 434	at Winding Hollow Blvd.			Add Turn Lanes	Overview		<u>21</u>	0	0	0	_	<u>SU</u>	ROW			FDOT
						page 10	341	21	0	0	0	0	Total		0	362	
4398591	CR 419	at Lockwood Blvd.		0.11	Intersection Improvement	Overview		<u>0</u>	<u>631</u>	<u>0</u>	0	<u>0</u>	<u>SU</u>	CST			Seminole Co.
						page 10	0	0	631	0	0	0	Total		0	631	
4404131	SR 434 Connected			3.28	Other ITS	Overview		250	0	0	0	0	DITS	PE			FDOT
	Vehicle Pilot Project					page 10		<u>0</u>	<u>557</u>	<u>0</u>	0	<u>0</u>	DITS	CST			
ı							0	250	557	0	0	0	Total		0	807	
					Three-Count	y Region											
4354461	Greater Orlando Transit				Arterial Traffic Management	Overview		50	0	0	0	0	DS	PD&E			FDOT
	Signal Priority Equipment					page 10		150	0	0	0	0	DS	PE			
								0	104	0	0	0	DIH	CST CST			
							5,744	200	3,252 3,356	0	0	0	<u>DS</u> Total	USI	0	9,300	
							3,144	200	3,330	0		ı v	iotai			9,300	

Section VIII

MetroPlan Orlando Transportation Improvement Program Maintenance Projects

MetroPlan Orlando Transportation Improvement Program <u>Maintenance Projects</u> Orange County

						<u>-</u>	1	T									
FDOT Financial			Project Description			_	Historic Cost Prior to				Status an (\$000's)	d Cost			Estimated Future Cost After	Total Project	
Financial Management Number	Project Name or Designation	From	То	Length (Miles)	Work Description	2040 LRTP Reference	2017/18 (\$000's)	2017/18	2018/19	2019/20	2020/21	2021/22	Funding Sources	Project Phases	2021/22 (\$000's)	Project Cost (\$000's)	Responsible Agency
2442962	Primary Roads MOA	in City of Apopka			Routine Maintenance	Overview page 7	232	116 116		116 116	116 116		<u>D</u> Total	MNT	0	812	Apopka
2442981	Primary Roads MOA	in City of Ocoee			Routine Maintenance	Overview page 7	722	<u>0</u> 0	25 25	25 25	25 25		<u>D</u> Total	MNT	0	822	Ocoee
2448231	Joint Pond Agreement with Orange Co.				Routine Maintenance	Overview page 7	69	<u>3</u> 3	3 3	3 3	<u>3</u>		<u>D</u> Total	MNT	0	84	Orange Co.
2451901	CFX Facilities	in Orange Co.		22.46	Routine Maintenance	Overview page 7	44,468	2,800 2,800		2,800 2,800	2,800 2,800		TM11 Total	MNT	0	58,468	CFX
4057871	Orange Co. MOA				Routine Maintenance	Overview page 7	1,208	<u>0</u> 0	118 118	118 118	118 118		<u>D</u> Total	MNT	0	1,680	Orange Co.
4066601	1-4	within Reedy Creek Improvement District			Routine Maintenance	Overview page 7	2,872	183 183	183 183	183 183	<u>183</u> 183		<u>D</u> Total	MNT	183	3,970	RCID
4136156	Lighting Agreements	in Orange Co.			Lighting Maintenance	Overview page 7	12,003	1,604 1,604		<u>1,626</u> 1,626	1,674 1,674		<u>D</u> Total	MNT	0	20,364	Orange Co./ FDOT
4168111	SR 528/Beachline Expy.				Toll Facilities Maintenance	Overview page 7	394	61 61		7 <u>1</u> 7 1	<u>71</u> 71		PKM1 Total	MNT	379	1,108	FDOT
4181081	Primary Roads MOA	in Orange Co.			Routine Maintenance	Overview page 7	46,584	2,784 2,784		2,748 2,748	2,890 2,890		<u>D</u> Total	MNT	0	60,644	Orange Co.
4182322	SR 408/East-West Expy.	W SR 50	E SR 50		Routine Maintenance	Overview page 7	2	2 2	2 2	<u>2</u> 2	<u>2</u> 2	2 2	TM11 Total	MNT	0	12	FDOT
4182324	SR 417/Eastern Beltway	SR 536	Orange/Seminole Co. Line		Routine Maintenance	Overview page 7	3	2 2	2 2	<u>2</u> 2	<u>2</u> 2	_	TM11 Total	MNT	0	13	FDOT
4182325	SR 408/East-West Expy. Extensions				Routine Maintenance	Overview page 7	2	2 2	2 2	<u>2</u> 2	2 2		TM11 Total	MNT	0	12	FDOT
4220392	Mill & Resurface	Various Locations			Routine Maintenance	Overview page 7	1,658	1,467 1,467		<u>0</u> 0	<u>0</u> 0	_	<u>D</u> Total	MNT	0	3,125	Orange Co./ FDOT
4220427	Performance Aesthetics	Various Locations			Routine Maintenance	Overview page 7	2,999	<u>750</u> 750		<u>750</u> 750	750 750		<u>D</u> Total	MNT	0	6,374	Orange Co./ FDOT
4256361	Roadway Aesthetics	Various Locations			Routine Maintenance	Overview page 7	4,844	460 460	698 698	698 698	698 698		<u>D</u> Total	MNT	0	8,556	Orange Co./ FDOT
4256382	Drainage Repair	Various Locations			Routine Maintenance	Overview page 7	2,026	351 351		<u>0</u> 0	<u>0</u> 0		<u>D</u> Total	MNT	0	2,377	Orange Co./ FDOT
4260221	SR 500/US 441	in Hunters Creek			Routine Maintenance	Overview page 7	98	12 12		<u>12</u> 12	12 12		<u>D</u> Total	MNT	0	158	Orange Co.
4291532	Performance Sidewalk	Various Locations			Routine Maintenance	Overview page 7	1,256	634 634	320 320	320 320	320 320		<u>D</u> Total	MNT	0	3,170	Orange Co./ FDOT

MetroPlan Orlando Transportation Improvement Program <u>Maintenance Projects</u> Orange County

			Project Description				Historic			Projec	t Status an	d Cost			Estimated		
FDOT Financial							Cost Prior to				(\$000's)				Future Cost After	Total Project	
Management Number	Project Name or Designation	From	То	Length (Miles)	Work Description	2040 LRTP Reference	2017/18 (\$000's)	2017/18	2018/19	2019/20	2020/21	2021/22	Funding Sources	Project Phases	2021/22 (\$000's)	Cost (\$000's)	Responsible Agency
4291601	Pavement Markings	Various Locations			Routine Maintenance	Overview		<u>400</u>	0	<u>0</u>	0	<u>0</u>	<u>D</u>	MNT			Orange Co./
						page 7	2,650	400	0	0	0	0	Total		0	3,050	FDOT
4291611	Pipe Desilt & Video				Routine Maintenance	Overview		1,036	<u>0</u>	<u>0</u>	0	<u>0</u>	<u>D</u>	MNT			Orange Co./
						page 7	1,879	1,036	0	0	0	0	Total		0	2,915	FDOT
4291633	Performance Pavement	Various Locations			Routine Maintenance	Overview		<u>148</u>	<u>148</u>	0	0	<u>0</u>	<u>D</u>	MNT			Orange Co./
						page 7	593	148	148	0	0	0	Total		0	889	FDOT
4317341	Drainage Repairs	in Orange Co.			Routine Maintenance	Overview		100	<u>0</u>	0	0	0	<u>D</u>	MNT			Orange Co./
						page 7	89,486	100	0	0	0	0	Total		0	89,586	FDOT

Osceola County

2443831	City of Kissimmee MOA		Routine Maintenance	Overview		<u>118</u>	<u>118</u>	<u>118</u>	<u>118</u>	<u>118</u>	<u>D</u>	MNT			Kissimmee
				page 7	2,091	118	118	118	118	118	Total		0	2,681	
2448471	Osceola Co. MOA		Routine Maintenance	Overview		<u>86</u>	86	86	86	86	<u>D</u>	MNT			Osceola Co.
				page 7	1,185	86	86	86	86	86	Total		0	1,615	
2448491	Agreement between		Routine Maintenance	Overview		<u>0</u>	<u>55</u>	<u>55</u>	<u>55</u>	<u>55</u>	<u>D</u>	MNT			Orange Co.
	Osceola & Orange Co.			page 7	650	0	55	55	55	55	Total		0	870	Osceola Co.
	& OBT Devel. Board														OBT. Devel.
4067751	City of St. Cloud MOA		Routine Maintenance	Overview		<u>11</u>	<u>11</u>	<u>11</u>	<u>11</u>	<u>11</u>	<u>D</u>	MNT			St. Cloud
				page 7	190	11	11	11	11	11	Total		0	245	
4136159	Lighting Agreements	in Osceola Co.	Lighting Maintenance	Overview		<u>263</u>	<u>271</u>	287	295	<u>296</u>	DDR	MNT			Osceola Co./
				page 7	2,379	263	271	287	295	296	Total		0	3,791	FDOT
4181091	Primary Roads MOA	in Osceola Co.	Routine Maintenance	Overview		309	311	311	313	313	<u>D</u>	MNT			Osceola Co./
				page 7	4,692	309	311	311	313	313	Total		0	6,249	FDOT

MetroPlan Orlando Transportation Improvement Program <u>Maintenance Projects</u> Seminole County

			Project Descriptio	n			Historic			Projec	t Status and	Cost			Estimated		
FDOT Financial							Cost Prior to				(\$000's)				Future Cost After	Total Project	
Management Number	Project Name or Designation	From	То	Length (Miles)	Work Description	2040 LRTP Reference	2017/18 (\$000's)	2017/18	2018/19	2019/20	2020/21	2021/22	Funding Sources	Project Phases	2021/22 (\$000's)	Cost (\$000's)	Responsible Agency
2445491	City of Casselberry MOA				Routine Maintenance	Overview page 7	1,359	132 132	<u>132</u> 132	132 132	132 132	132 132	<u>D</u> Total	MNT	0	2,019	Casselberry
2448531	City of Longwood MOA				Routine Maintenance	Overview page 7	851	<u>59</u> 59	<u>59</u> 59	<u>59</u> 59	<u>59</u> 59	<u>59</u> 59	<u>D</u> Total	MNT	0	1,146	Longwood
2448801	City of Winter Springs MOA				Routine Maintenance	Overview page 7	1,014	66 66	66 66	66 66		66 66	<u>D</u> Total	MNT	0	1,344	Winter Springs
4136157	Lighting Agreements	in Seminole Co.			Lighting Maintenance	Overview page 7	2,521	314 314	324 324	289 289	297 297	354 354	<u>D</u> Total	MNT	0	4,099	Seminole Co.
4181101	Primary Roads MOA	in Seminole Co.			Routine Maintenance	Overview page 7	24,420	1,149 1,149	1,117 1,117	1,117 1,117	1,359 1,359	1,359 1,359	<u>D</u> Total	MNT	0	30,521	FDOT .
4220411	City of Oviedo MOA				Routine Maintenance	Overview page 7	489	<u>55</u> 55	<u>55</u> 55	<u>55</u> 55		<u>55</u> 55	<u>D</u> Total	MNT	0	764	Oviedo
4291632	Pavement Markings Performance	in Seminole Co.			Routine Maintenance	Overview page 7	2,563	350 350	<u>0</u> 0	<u>0</u> 0	<u>0</u> 0	<u>0</u> 0	<u>D</u> Total	MNT	0	2,913	Seminole Co./
4367303	SR 417 Highway Lighting	in Seminole Co.			Lighting	Overview page 7	290	25 25	25 25	25 25	2 <u>5</u> 25	25 25	PKM1 Total	MNT	0	415	FTE
4404631	Oviedo Operations Complex				Fixed Capital Outlay	Overview page 7	0	175 175	<u>0</u> 0	<u>0</u> 0	<u>0</u> 0	<u>0</u> 0	<u>D</u> Total	MNT	0	175	FDOT

Section IX

MetroPlan Orlando Transportation Improvement Program Bicycle & Pedestrian Projects

Note: The bicycle and pedestrian projects included in this section are funded with federal and/or state funds in FDOT's Five Year Work Program.

MetroPlan Orlando Transportation Improvement Program <u>Bicycle & Pedestrian Projects</u> Orange County

FDOT			Project Description				Historic Cost			Proje	ct Status a				Estimated Future	Total	
Financial Management Number	Project Name or Designation	From	То	Length (Miles)	Work Description	2040 LRTP Reference	Prior to 2017/18 (\$000's)	2017/18	2018/19	2019/20	2020/21	2021/22	Funding Sources	Project Phases	Cost After 2021/22 (\$000's)	Project Cost (\$000's)	Responsible Agency
2395051	Bicycle/Pedestrian Contingency Box	Orlando Urban Area (Orange, Osceola, & Seminole Counties)			Bike Path/Trail Projects to be Identified	Overview page 7	150	3,654 <u>905</u> 4,559	2,323	10,741 2,321 13,062	9	12,403 2,323 14,726	TALU	CST CST	0	56,016	MetroPlan Orlando
4302253	Shingle Creek Trail	SR 482/Sand Lake Rd.	Oak Ridge Rd.		Bike Path/Trail	Overview page 7	502	3,016 <u>1,074</u> 4,090	<u>0</u>	0 <u>0</u> 0	0 <u>0</u> 0	0 <u>0</u> 0	SU <u>TALU</u> Total	CST CST	0	4,592	Orlando
4302254	Shingle Creek Trail	Central Florida Pkwy.	SR 528/Beachline Expy.		Bike Path/Trail	Overview page 7	0	<u>0</u> 0	<u>0</u>	2,200 2,200	<u>0</u> 0	<u>0</u> 0	TALT Total	CST	0	2,200	Orange Co.
4302255	Shingle Creek Trail Segment 3	SR 528/Beachline Expy.	Destination Pkwy.		Bike Path/Trail	Overview page 7	0	0 0 <u>0</u> 0	0 0 <u>0</u> 0	0 0 <u>0</u> 0	596 400 <u>2,314</u> 3,310	0 0 <u>0</u> 0	TALT TALU	CST CST CST	0	3,310	Orange Co.
4355211	St. Andrew's Trail	Cady Way Trail	Aloma Ave.		Bike Path/Trail	Overview page 7	450	<u>0</u> 0		3,040 3,040	<u>0</u> 0	<u>0</u> 0		CST	0	3,490	Winter Park
4364331	Orange Co. Gap Segment 2	Hiawassee Rd.	N of SR 414/Maitland Blvd.		Bike Path/Trail	Overview page 7	2,215	<u>0</u> 0	2,172 2,172	<u>0</u> 0	<u>0</u> 0	<u>0</u> 0	12111	ROW	TBD	TBD	FDOT
4364351	Orange Co. Gap Segment 1	Clarcona-Ocoee Rd.	West Orange Trail	0.28	Bike Path/Trail	Overview page 7	272	318 7 0 0 325	7 0 <u>0</u>	32 7 24 <u>254</u> 317	0 0 0 <u>0</u> 0	0 0 0 <u>0</u> 0	DDR DIH DDR <u>SA</u> Total	ROW ROW CST CST	0	1,031	FDOT
4375751	Orange Blossom Trail Phase 2A	30th St.	Gore St.		Bike Path/Trail	Overview page 7	0	<u>0</u> 0	<u>0</u>	<u>0</u> 0	2,485 2,485	<u>0</u> 0		CST	0	2,485	Orange Co.
4396791	SR 500/US 441	N of Holden Ave.	37th St,	0.59	Pedestrian Safety Improvements	Overview page 7	356	0 <u>0</u> 0	991 <u>96</u> 1,087	0 <u>0</u> 0	0 <u>0</u> 0	0 <u>0</u> 0	ACNP <u>DDR</u> Total	CST CST	0	1,443	FDOT

MetroPlan Orlando Transportation Improvement Program <u>Bicycle & Pedestrian Projects</u> Osceola County

			Project Description				Historic			Proje	ct Status a	and Cost			Estimated		
FDOT Financial Management Number	Project Name or Designation	From	То	Length (Miles)	Work Description	2040 LRTP Reference	Cost Prior to 2017/18 (\$000's)	2017/18	2018/19 2	2019/20	(\$000's) 2020/21		Funding Sources	Project Phases	Future Cost After 2021/22 (\$000's)	Total Project Cost (\$000's)	Responsible Agency
4302259	Shingle Creek Trail North Project Phase 2B	Tapestry Subdivision	Osceola Pkwy.		Bike Path/Trail	Overview page 7	0	<u>0</u> 0	2,581 2,581	<u>0</u> 0	<u>0</u> 0	<u>0</u> 0	<u>SU</u> Total	CST	0	2,581	Kissimmee
4335511	Reserve Funds for Context Sensitive Projects Φ				Funding Action	Overview page 7	0	3,202 3,202	2,511 2,511	2,331 2,331	2,313 2,313	1,682 1,682	<u>SU</u> Total	CST	0	12,039	FDOT
4374731	East Lake Elementary School Sidewalks	E of Turnberry Blvd.	W of N. Point Blvd.	0.36	Sidewalk	Overview page 7	46	<u>0</u> 0	160 160	<u>0</u> 0	<u>0</u> 0	<u>0</u> 0	<u>SU</u> Total	CST	0	206	Osceola Co.
4374771	International Dr.	SR 417 Overpass	S of Gaylord Palms Resort		Sidewalk	Overview page 7	65	<u>0</u> 0	<u>0</u> 0	230 230	<u>0</u> 0	<u>0</u> 0	<u>SU</u> Total	CST	0	295	Osceola Co.
4374801	Boggy Creek Rd.	E of Fells Cove Blvd.	W of Narcoossee Rd.		Sidewalk	Overview page 7	0	97 97	<u>0</u> 0	<u>0</u> 0	<u>0</u> 0	<u>0</u> 0		CST	0	97	Osceola Co.
4374811	Highlands Elementary School Sidewalks	S of Jackson Sr.	N of Carroll St.	0.46	Sidewalk	Overview page 7	59	<u>0</u> 0	177 177	<u>0</u> 0	<u>0</u> 0	<u>0</u> 0	<u>SU</u> Total	CST	0	236	Osceola Co.
4375111	Ventura Elementary School Sidewalks	on Royal Palm Dr.			Sidewalk	Overview page 7	0	43 <u>0</u> 43	0 <u>0</u> 0	0 <u>187</u> 187	0 <u>0</u> 0	0 <u>0</u> 0	SU <u>SU</u> Total	PE CST	0	230	Osceola Co.
4390841	Toho-Valencia Trail	along US 192/Mill Slough to Valencia College			Bike Path/Trail	Overview page 7	0	39 <u>0</u> 39	0 <u>0</u> 0	0 <u>0</u> 0	0 <u>341</u> 341	0 <u>0</u> 0	SU <u>SU</u> Total	PE CST	0	380	Osceola Co.

Seminole County

4374791	Casselberry Elementary	on Queens Mirror Cir.		Pedestrian Safety Improvement	Overview	<u>0</u>	<u>0</u> <u>84</u>	0 0	<u>SU</u>	CST		Cas	sselberry
	School Sidewalks				page 7	0 0	0 84	0 0	Total		О	84	
4379311	CR 427/Ronald Reagan Blvd.	SR 434	Georgia Ave.	0.62 Pedestrian Safety Improvements	Overview	<u>1,321</u>	0 0	0 0	<u>SU</u>	CST		F	FDOT
					page 7	0 1,321	0 0	0 0	Total		0	1,321	
4379331	Cross Seminole Trail	Church Ave. at CR 427	Cross Seminole Trail	Bike Path/Trail	Overview	<u>347</u>	0 0	0 0	<u>TALU</u>	CST		Lor	ongwood
	Connector				page 7	0 347	0 0	0 0	Total		0	347	

The reserve funds in project #4335511 originated with the increase in the allocation of SU funds for MetroPlan Orlando resulting from the establishment of Kissimmee as an urbanized area. MetroPlan Orlando's policy regarding the use of these funds is that they be programmed for Context Sensitive projects throughout the MetroPlan Orlando region. These projects can include such improvements as bicycle & pedestrian facilities (bike lanes, wider sidewalks, etc.), transit improvements (bus rapid transit/BRT, designated transit lanes, bus bays and shelters, etc.) as well as minor intersection improvements, landscaping and drainage improvements that help improve traffic flow on existing roads without adding capacity.



Section X

MetroPlan Orlando Transportation Improvement Program Locally Funded Highway Projects

Note: Locally funded highway projects are included in MetroPlan Orlando's TIP for information purposes.

MetroPlan Orlando Transportation Improvement Program <u>Locally Funded Highway Projects</u>

City of Kissimmee

			Project Description	า			Historic				Project Sta	atus and Cost			Estimated		
							Cost Prior to				(\$0		Future Cost After	Total Project			
Project Number	Project Name or Designation	From	То	Length (Miles)	Work Description	2040 LRTP Reference	2017/18 (\$000's)	2017/18	2018/19	2019/20	2020/21	2021/22	Funding Sources	Project Phases	2021/22 (\$000's)	Cost (\$000's)	Responsible Agency
92106	Mabette St.	Thacker Ave.	John Young Pkwy.	0.50	Resurfacing and improvements	Overview page 7	0	0	400 400	400 400		0	<u>Local</u> Total	PE/ROW/CST	0	1,600	Kissimmee
92108	Hoagland Blvd.	5th St.	Pleasant Hill Rd.	2.00	Widen to 4 Lanes/Realign ⊕	Tech. Rep. 3	0	<u>0</u> 0	<u>0</u> 0	0 0	<u>0</u> 0	500 500	Local Total	ROW/CST	0	500	Kissimmee & Osceola Co.
92107	Hoagland Blvd.	US 192	Donnegan Ave.	1.00	Widen to 4 Lanes	Tech. Rep. 3 page 35	0	<u>0</u> 0	<u>500</u> 500	<u>500</u> 500		<u>0</u> 0	<u>Local</u> Total	PE/ROW/CST	0	1,500	Kissimmee
92109	Intelligent Transportation System (ITS)	Citywide			ITS Improvements	Overview page 10	100	100 100		100 100	100 100	<u>0</u>	<u>Local</u> Total	PE/CST	0	500	Kissimmee
92110	Traffic Signal Upgrades	Various Intersections			Improve Traffic Signals	Overview page 10	165	200 200	200 200	200 200	200 200	<u>0</u> 0	<u>Local</u> Total	PE/CST	0	965	Kissimmee

Project includes bike lanes and sidewalks.

MetroPlan Orlando Transportation Improvement Program <u>Locally Funded Highway Projects</u> City of Lake Mary

			Project Description	on			Historic			Proje		ıs and Cos	t		Estimated		
Project Number	Project Name or Designation	From	То	Work Description	2040 LRTP Reference	Cost Prior to 2017/18 (\$000's)		2018/19	2019/20 202	(\$000		Funding Sources	Project Phases	Future Cost After 2021/22 (\$000's)	Total Project Cost (\$000's)	Responsible Agency	
77024	Rinehart Rd.	CR 46A	Timacuan Blvd.	0.37	At-Grade Mid-Block U-Turns Part of the I-4 BTU Project "Michigan Lefts"	Overview page 10	0	TBD	TBD	TBD	TBD	<u>0</u> 0	1 Cent Sales Tax	CST	0	TBD	Lake Mary

Note: The cost figures for this project are unknown but will be identified once an adequate portion of the design phase has been completed.

MetroPlan Orlando Transportation Improvement Program <u>Locally Funded Highway Projects</u> Orange County

			Project Description				Historic Cost				-	atus and Co 000's)	ost		Estimated Future	Total	
Project Number	Project Name or Designation	From	То	Length (Miles)	Work Description	2040 LRTP Reference	Prior to 2017/18 (\$000's)	2017/18	2018/19	2019/20	2020/21	2021/22	Funding Sources	Project Phases	Cost After 2021/22 (\$000's)	Project Cost (\$000's)	Responsible Agency
75037	All American Blvd.	Edgewater Dr.	SR 434/Forest City Rd.	0.70	Widen to 4 Lanes & New 4-Lane Road	Tech. Rep. 3 page 5	1,084	1,129 <u>0</u> 1,129	400 <u>1,000</u> 1,400	0 3,700 3,700	0 <u>2,500</u> 2,500			ROW CST	250	10,163	Orange Co.
75002	Boggy Creek Rd.	Orange/Osceola Co. Line	SR 417	1.50	Widen to 4 Lanes	Tech. Rep. 3 page 31	2,049	600 <u>0</u> 600	230 <u>3,770</u> 4,000	0 <u>4,000</u> 4,000	0 <u>668</u> 668		Invest Invest Total	PE/ROW CST	14,557	25,874	Orange Co.
75087	Boggy Creek Rd.	Wetherbee Rd.	SR 417	1.30	Widen to 4 Lanes	Tech. Rep. 3 page 31	1,728	4,300 4,300	6,300 6,300	700 700	200 200		Invest Total	CST	0	13,228	Orange Co.
75097	CR 545/Avalon Rd.	Florida's Turnpike	SR 50	0.43	Widen to 4 Lanes	Tech. Rep. 3 page 31	0	<u>0</u>	<u>0</u>	<u>0</u>	<u>0</u>	<u>0</u>	Private Total	PE/ROW/CST	0	Φ	Orange Co.
75098	CR 545/Avalon Rd.	McKinney Rd.	Schofield Rd.	2.00	Widen to 4 Lanes	Tech. Rep. 3 page 31	Φ	<u>0</u>	<u>0</u>	<u>0</u>	<u>0</u>	<u>0</u>	<u>Private</u> Total	PE/ROW/CST	0	Φ	Orange Co.
75099	Daryl Carter Pkwy Extension	Apopka-Vineland Rd.	Palm Pkwy.	1.06	New 4-Lane Road	2040 LRTP to be amended	Φ	<u>0</u>	<u>0</u>	<u>O</u>	<u>0</u>	<u>0</u>	Private Total	PE/ROW/CST	Φ	Φ	Orange Co.
75034	Destination Pkwy. Phase IB/IIA	Tradeshow Blvd.	East of Lake Cay	0.78	New 4-Lane Road	Tech. Rep. 3 page 5	1,014	220 220	<u>0</u> 0	<u>0</u> 0	<u>0</u> 0	<u>0</u> 0	I-Drive CRA Total	CST	0	1,234	Orange Co.
75056	Econlockhatchee Tr.	Lake Underhill Rd.	Valencia College Ln.	1.44	Widen to 4 Lanes	Tech. Rep. 3 page 5	10,910	300 <u>900</u> 1,200	0 <u>10,600</u> 10,600	0 9,200 9,200	0 <u>882</u> 882			ROW CST	0	35,827	Orange Co.
75088	Ficquette Rd.	Summerlake Park Blvd.	Overstreet Rd.	1.50	Widen to 4 Lanes	Tech. Rep. 3 page 5	0	1,068 <u>0</u> 1,068	0 <u>1,380</u> 1,380	0 <u>4.140</u> 4,140	0 <u>1,200</u> 1,200		Invest Invest Total	PE ROW	1,994	14,982	Orange Co.
75010	Holden Ave.	John Young Pkwy.	Orange Blossom Tr.	1.30	Widen to 4 Lanes & New 4-Lane Road	Tech. Rep. 3 page 5	11,162	2,000 <u>6,700</u> 8,700	0 <u>5,916</u> 5,916	0 <u>275</u> 275	0 <u>0</u> 0	0 <u>0</u> 0	TIF Sales Tax Total	ROW CST	0	26,053	Orange Co.
75089	Hamlin Grove Trail Extension	N. of New Independence Pkwy.	Tiny Rd.	1.47	New 4-Lane Road	2040 LRTP to be amended	0	6,000 6,000	<u>0</u> 0	<u>0</u> 0	<u>0</u> 0	<u>0</u> 0	<u>TIF</u> Total	CST	0	6,000	Orange Co.
75059	Innovation Way	at BeachLine Exwy.		1.06	New 4-Lane Interchange with Expressway Ramps	Tech. Rep. 3 page 6	Φ	<u>0</u>	<u>0</u>	<u>0</u>	<u>0</u>	<u>0</u>	TIF/CFX/Private Total	PE/ROW/CST	Φ	Φ	Orange Co.
75013	International Dr.	S. Westwood Blvd.	N. Westwood Blvd.	2.20	Widen to 6 Lanes	Tech. Rep. 3 page 6	7,938	500 500	<u>0</u> 0	<u>0</u> 0	<u>0</u> 0	<u>0</u> 0	I-Drive CRA Total	CST	0	8,438	Orange Co.
75060	International Dr.	Destination Pkwy.	Sand Lake Rd.	2.80	Add Transit Lanes	Tech. Rep. 3 page 31	939	9,000 9,000	9,000 9,000	1,000 1,000	<u>532</u> 532	<u>0</u> 0	I-Drive CRA Total	PE/ROW/CST	0	20,471	Orange Co.
75069	International Dr.	at Orange County Convention Center		0.06	Add Pedestrian Bridge	Overview page 7	7,994	100 100	<u>0</u> 0	<u>0</u> 0	<u>0</u> 0	<u>0</u> 0	I-Drive CRA Total	CST	0	8,094	Orange Co.
75044	John Young Pkwy.	at Sand Lake Rd.		2.00	New 6-Lane Interchange with Ramps	Tech. Rep. 3 page 5	12,743	400 400	293 293	<u>0</u> 0	<u>0</u> 0	<u>0</u> 0	I-Drive CRA Total	CST	0	13,436	Orange Co.

The funding amounts are not included in Orange County's Capital Improvement Program.

MetroPlan Orlando Transportation Improvement Program <u>Locally Funded Highway Projects</u> Orange County

			Project Description				Historic Cost				Project Stat		t		Estimated Future	Total	
Project Number	Project Name or Designation	From	То	Length (Miles)	Work Description	2040 LRTP Reference	Prior to 2017/18 (\$000's)	2017/18	2018/19	2019/20	2020/21		Funding Sources	Project Phases	Cost After 2021/22 (\$000's)	Project Cost (\$000's)	Responsible Agency
75016	Kennedy Blvd.	Forest City Rd.	Wymore Rd.	1.80	Widen to 4 Lanes	Tech. Rep. 3 page 34	927	4,799 <u>0</u> 4,799	<u>0</u>	3,100 3,100	6,400	0 <u>1,500</u> 1,500	Invest <u>Invest</u> Total	ROW CST	20,514	39,640	Orange Co.
75090	Lake Underhill Rd.	Econlockhatchee Tr.	Rouse Rd.	1.50	Widen to 4 Lanes	Tech. Rep. 3 page 31	278	2,200 <u>0</u> 2,200	<u>0</u>	600 3,960 4,560	8,000	0 <u>0</u> 0	Invest Invest Total	ROW CST	0	17,838	Orange Co.
75100	Orange Ave.	Osceola Pkwy.	Florida's Turnpike	2.70	Widen to 4 Lanes	Tech. Rep. 3 page 34	Φ	<u>0</u>	<u>0</u>	<u>0</u>	<u>0</u>	<u>0</u>	Private Total	PE/ROW/CST	Φ	Φ	Orange Co.
75091	Reams Rd.	Summerlake Park Blvd.	Taborfield Ave.	3.10	Widen to 4 Lanes	Tech. Rep. 3 page 32	840	1,380 <u>0</u> 1,380	<u>O</u>	0 <u>1,000</u> 1,000	3,500	0 <u>3,500</u> 3,500	Invest <u>Invest</u> Total	PE ROW	27,650	39,370	Orange Co.
75092	Reams Rd.	Delmar Ave.	Taborfield Ave.	0.30	Widen to 4 Lanes	Tech. Rep. 3 page 32	857	900 900		<u>0</u> 0		<u>0</u> 0	<u>TIF</u> Total	CST	0	1,807	Orange Co.
75071	Richard T. Crotty Pkwy. (formerly East-West Rd.)	SR 436	Dean Rd.	5.07	New 4-Lane Road	Tech. Rep. 3 page 34	16,994	3,303 <u>500</u> 3,803	<u>565</u>	6,020 6,020	6,000	0 <u>0</u> 0	Invest/TIF Invest/TIF Total	ROW CST	43,350	78,432	Orange Co.
75101	Siedel Rd.	E.of SR 429	Summerlake Park Blvd.	3.00	Widen to 4 Lanes	2040 LRTP to be amended	Φ	<u>0</u> 0	<u>0</u>	<u>0</u>	<u>0</u>	<u>0</u>	Private Total	PE/ROW/CST	Φ	Φ	Orange Co.
75102	Sunbridge Pkwy. (North-South Rd.)	Osceola Pkwy.	Aerospace Pkwy.	6.20	New 4-Lane Road	Tech. Rep. 3 page 34	Φ	<u>0</u>	<u>0</u>	<u>0</u>	<u>0</u>	<u>0</u>	Private Total	PE/ROW/CST	Φ	Φ	Orange Co.
75024	Taft-Vineland Rd.	Orange Blossom Tr.	Orange Ave.	2.00	Widen to 4 Lanes	Tech. Rep. 3 page 32	5,624	2,500 <u>0</u> 2,500	1,900 2,100 4,000	1,025 4,200 1,025	2,353	0 <u>0</u> 0	TIF <u>TIF</u> Total	PE/ROW CST	27,600	43,102	Orange Co.
75093	Texas Ave.	Oakridge Rd.	Holden Ave.	0.50	Widen to 4 Lanes	Tech. Rep. 3 page 34	328	3,598 <u>0</u> 3,598	1,800	500 <u>4,249</u> 4,749	3,000	0 <u>0</u> 0	Invest <u>TIF</u> Total	ROW CST	10,300	25,869	Orange Co.
75103	Vineland Rd.	E. of SR 535	E. of Little Lake Bryan Rd.	0.64	Widen to 4 Lanes	2040 LRTP to be amended	Φ	<u>0</u> 0	<u>0</u>	<u>0</u>	<u>0</u>	<u>0</u>	Private Total	PE/ROW/CST	Φ	Φ	Orange Co.
75074	Caneel Bay Blvd.	Crosston Cir.	Orange/Osceola Co. Line	0.27	New 2-Lane Road	Tech. Rep. 3 page 6	Φ	<u>0</u> 0	<u>0</u>	<u>0</u>	<u> </u>	<u>0</u>	<u>DRI</u> Total	CST	0	Φ	Orange Co.

The projects are funded by a developer with private funds under a road agreement. The funding amounts are not included in Orange County's Capital Improvement Program.

MetroPlan Orlando Transportation Improvement Program <u>Locally Funded Highway Projects</u> City of Orlando

			Project Description	Ì			Historic				Project Sta	itus and Cost			Estimated		
Project Number	Project Name or Designation	From	То	Length (Miles)	Work Description	2040 LRTP Reference	Cost Prior to 2017/18 (\$000's)	2017/18	2018/19	2019/20		2021/22	Funding Sources	Project Phases	Future Cost After 2021/22 (\$000's)	Total Project Cost (\$000's)	Responsible Agency
75075	Grand National Dr./ Greenbriar Pkwy.	Oak Ridge Rd.	Sand Lake Rd.	1.70	Realign & Widen to 4 lanes Φ	Tech. Rep. 3 page 33	1,200	<u>0</u> 0	<u>0</u> 0	100 100		<u>0</u> 0	<u>IFT</u> Total	PE	10,800	12,200	Orlando
75076	Boggy Creek Rd.	Jetport Dr.	SR 417	6.50	Widen to 4 Lanes	Tech. Rep. 3 page 32	1,300	<u>0</u>	300 300	300 300	300 300	300 300	<u>IFT</u> Total	PE	38,722	41,222	Orlando
75084	Terry Ave. South Extension	South St.	Anderson St.	0.15	New 2 Lane Road Φ	Tech. Rep. 3 page 35	200	652 652	332 332	332 332		332 332	<u>IFT</u> Total	PE/ROW/CST	2,820	5,000	Orlando
75095	Narcoossee Rd.	SR 528	SR 417	3.75	Widen to 6 lanes	Tech. Rep. 3 page 3	0	1,000 1,000	1,000 1,000	<u>0</u> 0	<u>0</u> 0	<u>0</u> 0	<u>IFT</u> Total	PE/CST	12,000	14,000	Orlando
75082	Econlockhatchee Tr.	Lee Vista Blvd.	Orlando City Limits	2.30	Widen to 4 Lanes Φ	Tech. Rep. 3 page 32	1,310	1,000 1,000	1,000 1,000	1,000 1,000		1,000 1,000	IFT Total	PE/CST	19,850	26,160	Orlando

To Project includes bike lanes and sidewalks.

MetroPlan Orlando Transportation Improvement Program <u>Locally Funded Highway Projects</u> Osceola County

						sceola Cou.	y										
			Project Description			-	Historic Cost			F		atus and Cos 000's)	st		Estimated Future	Total	
Project Number	Project Name or Designation	From	То	Length (Miles)	Work Description	2040 LRTP Reference	Prior to 2017/18 (\$000's)	2017/18	2018/19	2019/20			Funding Sources	Project Phases	Cost After 2021/22 (\$000's)	Project Cost (\$000's)	Responsible Agency
92041	Old Pleasant Hill Rd. Extension	Amiens Rd.	Old Pleasant Rd.	0.40	New 2-Lane Road	Tech. Rep. 3 page 36	0	<u>0</u> 0	<u>0</u> 0	<u>0</u> 0	<u>0</u> 0	5,400 5,400	MFWZ Total	PD&E ROW/CST	0	5,400	Osceola Co.
92042	Simpson Rd. Phase I (fka Boggy Creek Rd.)	Osceola Pkwy.	Simpson Rd./ Boggy Creek Rd.	1.00	Widen to 4 Lanes	Tech. Rep. 3 page 35	0	<u>0</u> 0	100 100	8,709 8,709	<u>0</u> 0	<u>0</u> 0	<u>MFEZ</u> Total	ROW/CST	0	8,809	Osceola Co.
92043	Simpson Rd. Phase II (fka Boggy Creek Rd.)	Hilliard Isle Rd.	Myers Rd.	1.30	Widen to 4 Lanes	Tech. Rep. 3 page 35	0	<u>0</u> 0	400 400	681 681	5,629 5,629	7,980 7,980	MFEZ Total	PE/ROW/CST	0	14,690	Osceola Co.
92070	Canoe Creek Rd.	Deer Run Rd.	US 192	4.70	Widen to 4 Lanes	Tech. Rep. 3 page 35	0	<u>0</u> 0	<u>0</u> 0	<u>0</u>	1,500 1,500	47,986 47,986	MFEZ Total	PE/PD&E ROW/CST	0	49,486	Osceola Co.
92079	Carroll St.	John Young Pkwy.	Michigan Ave.	1.51	Widen to 5 Lanes	Tech. Rep. 3 page 35	204	0 <u>0</u> 0	900 900	0 <u>847</u> 847	0 <u>0</u> 0	12,366 12,000 24,366	MFWZ <u>LFS</u> Total	PE/PD&E ROW/CST	1,447	27,764	Osceola Co.
92080	Hoagland Blvd. Phase II ①	500' West of Pleasant Hill Rd.	5th St.	2.20	New 4 Lane Road	Tech. Rep. 3 page 35	0	<u>0</u> 0	2,500 2,500	5,245 5,245	<u>0</u> 0	<u>0</u>	MFWZ Total	PE/ROW/CST	0	7,745	Osceola Co.
92081	Hoagland Blvd. Phase III ①	US 17/92	500' West of Pleasant Hill Rd.	0.80	Widen to 4 Lanes/Realignment	Tech. Rep. 3 page 35	0	<u>0</u> 0	<u>0</u> 0	2,402 2,402	<u>0</u> 0	<u>0</u> 0	MFWZ Total	PE/ROW/CST	0	2,402	Osceola Co.
92096	Thacker Ave. Extension	Flora Ridge Blvd.	Osceola Pkwy.	0.80	New 4 Lane Road	Tech. Rep. 3 page 36	0	0 <u>0</u> 0	0 <u>0</u> 0	0 <u>0</u> 0	0	4,946 5,350 10,296	SPCF <u>MFWZ</u> Total	PE/ROW/CST	0	10,296	Osceola Co.
92071	Neptune Rd. Phase II	Partin Settlement Rd.	Neptune Middle School Eastern Driveway	2.30	Widen to 4 Lanes	Tech. Rep. 3 page 35	0	<u>0</u> 0	<u>1,577</u> 1,577	<u>0</u> 0	<u>0</u> 0	30,461 30,461	MFWZ Total	PE/ROW/CST	0	32,038	Osceola Co.
92072	Neptune Rd. Phase III	Neptune Middle School Eastern Driveway	Old Canoe Creek Rd.	1.20	Widen to 4 Lanes	Tech. Rep. 3 page 35	0	<u>0</u> 0	<u>0</u> 0	<u>0</u>	<u>0</u> 0	14,983 14,983	MFEZ Total	PE/ROW/CST	0	14,983	Osceola Co.
92097	Neptune Rd. Phase IV	Old Canoe Creek Rd.	E US 192	0.50	Widen to 4 Lanes	Tech. Rep. 3 page 35	0	<u>0</u> 0	<u>522</u> 522	<u>0</u> 0	<u>0</u> 0	3,084 3,081	<u>MFEZ</u> Total	PE/ROW/CST	0	3,603	Osceola Co.
92073	Old Canoe Creek Rd.	Kissimmee Park Rd.	Canoe Creek Rd.	2.10	Widen to 4 Lanes	Tech. Rep. 3 page 35	0	<u>0</u> 0	<u>0</u> 0	<u>0</u> 0	<u>750</u> 750		<u>MFEZ</u> Total	PE/ROW/CST	0	29,794	Osceola Co.
92098	Osceola Pkwy. Phase I (east bound)	Thacker Ave	Orange Blossom Tr.	1.40	Add new east bound Lane	Tech. Rep. 3 page 38	0	<u>0</u> 0	<u>0</u> 0	<u>0</u> 0	<u>150</u> 150	2,000 2,000	MFWZ Total	CST	0	2,150	Osceola Co.
92085	Osceola Pkwy. Phase II (east bound)	Toll Plaza	Thacker Ave.	1.00	Add new east bound Lane	Tech. Rep. 3 page 38	1,850	<u>0</u> 0	<u>0</u> 0	<u>0</u>	<u>150</u> 150	1,815 1,815	MFWZ Total	CST	0	3,815	Osceola Co.
92099	Osceola Pkwy. Phase III (west bound)	Toll Plaza	Greenwald Way	1.40	Add new west bound Lane	Tech. Rep. 3 page 38	0	<u>0</u> 0	<u>0</u> 0	<u>0</u> 0	120 120		MFWZ Total	CST	0	1,560	Osceola Co.
92100	Osceola Pkwy. Phase IV (west bound)	John Young Pkwy.	Orange Blossom Tr.	1.20	Add new west bound lane	Tech. Rep. 3 page 38	0	<u>0</u> 0	<u>0</u> 0	<u>0</u> 0	<u>120</u> 120	1,440 1,440	MFWZ Total	CST	0	1,560	Osceola Co.

Note: All projects include sidewalks and non-designated bike lanes with the exception of the Goodman Road project.

¹⁰ The Hoagland Blvd. projects are also shown in the Federal & State Funded Highway Projects section of the TIP on page V-5.

MetroPlan Orlando Transportation Improvement Program <u>Locally Funded Highway Projects</u> Osceola County


			Project Description	1			Historic				Project Sta	atus and Co	st		Estimated		
Project	Project Name or			Length		2040 LRTP	Cost Prior to 2017/18				(\$0	000's)	Funding	Project	Future Cost After 2021/22	Total Project Cost	Responsible
Number	Designation	From	То	(Miles)	Work Description	Reference	(\$000's)	2017/18	2018/19	2019/20	2020/21	2021/22	Sources	Phases	(\$000's)	(\$000's)	Agency
92082	Poinciana Blvd. Phase IVA	Reaves Rd.	Crescent Lakes Way	2.40	Widen to 4 Lanes	Tech. Rep. 3		0	0	0	0	12,506	<u>MFWZ</u>	PE/CST			Osceola Co.
						page 36	0	0	0	0	0	12,506	Total		0	12,506	
92101	Poinciana Blvd. Phase IVB	Pleasant Hill Rd.	Reaves Rd.	3.30	Widen to 4 Lanes	Tech. Rep. 3		0	0	0	0	9,423	MFWZ	PE/CST			Osceola Co.
						page 36	0	0	0	0	0	9,423	Total		0	9,423	
92075	Simpson Rd. Phase III.	US 192/441	Fortune Rd.	0.43	Widen to 4 Lanes	Tech. Rep. 3		0	0	416	0	6,077	MFWZ	PE/ROW/CST			Osceola Co.
						page 38	4 202	0	0	609 1,025	0	12,587	<u>MFEZ</u> Total			20, 902	
							1,203	U	0	-	U	18,664			U	20,892	
92033	Sinclair Rd.	Goodman Rd.	Tradition Blvd.	1.60	New 4 Lane Road	Tech. Rep. 3		0	0	1,000	0	8,953	<u>MFWZ</u> Total	PE/ROW/CST		9.953	Osceola Co.
						page 36		U	U	1,000	U	8,953	Iotai		U	9,953	
92102	Reaves Rd.	Poinciana Blvd.	Pleasant Hill Rd.	1.80	Widen to 4 lanes	Tech. Rep. 3		<u>0</u>	<u>0</u>	0	<u>0</u>	13,512	<u>MFWZ</u>	PE/ROW/CST			Osceola Co.
						page 35	0	0	0	0	0	13,512	Total		0	13,512	
92090	Hickory Tree Rd.	Hunting Lodge Rd.	US 192/441 (West)	4.43	Widen to 4 lanes	Tech. Rep. 3		<u>0</u>	0	1,949		28,458	MFEZ	PE/ROW/CST			Osceola Co.
						page 36	0	0	0	1,949	8,560	28,458	Total		0	38,967	
92103	Old Lake Wilson Rd. Phase 2	N of I-4	Sinclair Rd.	0.40	Widen to 4 Lanes	Tech. Rep. 2		<u>0</u>	0	0	0	6,400	MFWZ	CST			Osceola Co.
						page 36	0	0	0	0	0	6,400	Total		0	6,400	
92095	Old Vineland Rd.	US 192 (west)	US 192 (east)	1.33	New 2 Lane Facility	Tech. Rep. 3		<u>0</u>	0	0	500	<u>15,748</u>	MFWZ	PD&E/PE/CST			Osceola Co.
						page 36	0	0	0	0	500	15,748	Total		0	16,248	

MetroPlan Orlando Transportation Improvement Program <u>Locally Funded Highway Projects</u> Seminole County

			Project Description				Historic			ı	Project Sta	atus and Cos	t		Estimated		
Project	Project Name or			Length		2040 LRTP	Cost Prior to 2017/18					000's)	Funding	Project	Future Cost After 2021/22	Total Project Cost	Responsible
Number	Designation	From	То	(Miles)	Work Description	Reference	(\$000's)	2017/18	2018/19	2019/20	2020/21	2021/22	Sources	Phases	(\$000's)	(\$000's)	Agency
77014	Lake Mary Blvd.	Rinehart Rd.	Country Club Rd.		Intersection Improvements	Overview page 10	200	<u>0</u> 0	<u>0</u> 0	<u>0</u> 0	<u>0</u> 0	4,850 4,850	Sales Tax Total	CST	0	5,050	Seminole Co.
77008	SR 426/CR 419 Φ	Pine Ave.	Lockwood Blvd.		Widen to 4 Lanes ⊘	Tech. Rep. 3 page 48	4,700	1,000 <u>0</u> 1,000	0 <u>4,000</u> 4,000		0 <u>0</u> 0	0 <u>0</u> 0	Sales Tax Sales Tax Total	PE CST	0	15,700	Seminole Co.
77009	Rinehart Rd.	W Lake Mary Blvd.	CR 46A		Widen to 6 Lanes	Tech. Rep. 3 page 39	0	<u>0</u> 0	2,650 2,650	<u>0</u> 0	<u>0</u> 0	<u>0</u> 0	Sales Tax Total	CST	0	2,650	Seminole Co.
77015	CR 46A	Orange Blvd.	Rinehart Rd.		Improve Medians/Traffic Signals/ Add Roundabout	Overview page 10	0	<u>0</u> 0	<u>0</u> 0	<u>0</u> 0	<u>0</u> 0	1,000 1,000	Sales Tax Total	PE	TBD	TBD	Seminole Co.
77012	SR 434	SR 417	E Mitchell Hammock Rd.		Widen to 4 Lanes	Tech. Rep. 3 page 48	0	0 <u>0</u> 0	0 <u>0</u> 0	0 <u>0</u> 0	2,500 <u>0</u> 2,500	0 <u>7,500</u> 7,500	Sales Tax <u>Sales Tax</u> Total	PD&E PE/ROW	TBD	TBD	Seminole Co.
77016	SR 434	at Mitchell Hammock Rd.			Intersection Improvements	Overview page 10	28	<u>0</u> 0	1,600 1,600	<u>0</u> 0	<u>0</u> 0	<u>0</u> 0	Sales Tax Total	CST	0	1,628	Seminole Co.
77017	Slavia Rd.	Red Bug Lake Rd.	W. SR 426		Capacity Improvements	Overview page 10	0	<u>0</u> 0	<u>0</u> 0	<u>0</u> 0	<u>0</u> 0	<u>500</u> 500	Sales Tax Total	CST	TBD	TBD	Seminole Co.
77011	SR 436	at Ronald Reagan Blvd.			Intersection Improvements	Overview page 10	250	<u>500</u> 500	750 750		<u>0</u> 0	<u>0</u> 0	Sales Tax Total	CST	0	1,500	Seminole Co.
77018	CR 427	SR 434	Longwood Hills Rd.		Context Sensitive Improvements	Overview page 7	0	<u>0</u> 0	<u>0</u> 0	1,000 1,000	<u>0</u> 0	<u>0</u> 0	Sales Tax Total	CST	0	1,000	Seminole Co.
77019	Altamonte Springs SunRail Station				Bicycle & Pedestrian Connectivity Improvements	Overview page 7	0	<u>500</u> 500	<u>500</u> 500	500 500	<u>500</u> 500		Sales Tax Total	CST	0	2,000	Seminole Co.
77020	SR 436	Maitland Ave.	Palm Springs Dr.		Intersection Improvements	Overview page 10	250	<u>0</u> 0	<u>750</u> 750		<u>0</u> 0	<u>0</u> 0	Sales Tax Total	CST	0	1,000	Seminole Co.
77010	SR 434	at Ronald Reagan Blvd.			Intersection Improvements	Tech. Rep. 3 page 48	0	0 <u>0</u> 0	3,000 <u>0</u> 3,000	3,000 <u>0</u> 3,000	0 2,000 2,000	0 <u>0</u> 0	Sales Tax Sales Tax Total	ROW CST	0	8,000	Seminole Co.
77021	SR 436	1-4	US 17/92		Multimodal Improvements	Overview page 7	1,000	<u>0</u> 0	<u>0</u> 0	<u>0</u> 0	<u>0</u> 0	4,000 4,000	Sales Tax Total	CST	0	5,000	Seminole Co.
77022	Lake Monroe Loop along Celery Ave. & Mellonville Ave.	Celery Ave. at Lake Monroe	E. Lake Mary Blvd.		Shared Use Path	Overview page 7	400	1,000 1,000	2,800 2,800	<u>o</u> o	<u>0</u> 0	<u>O</u>	Sales Tax Total	CST	0	4,200	Seminole Co.
77023	Sanford Riverwalk Phase 3	Phase 2 Terminus	Monroe Rd.		Shared Use Path	Overview page 7	0	6,000 6,000	<u>0</u> 0	<u>0</u> 0	<u>0</u> 0	<u>0</u> 0	Sales Tax Total	CST	0	6,000	Seminole Co.

The SR 426/CR 419 project is also shown in the Federal & State Funded Highway Projects section of the TIP on page V-8.

Project includes bicycle lanes and sidewalk facilities.



Section XI

MetroPlan Orlando Transportation Improvement Program Aviation Projects

XI-1

June 2017

MetroPlan Orlando Transportation Improvement Program <u>Aviation Projects</u>

Greater Orlando Aviation Authority

FDOT Financial				Historic Cost Prior to		Proj	ect Status	& Cost (\$0	00s)		Estimated Future Cost After	Total Project	Consistent with
Management Number	Airport/Responsible Agency	Project Description	2040 LRTP Reference	2017/18 (\$000's)	2017/18	2018/19	2019/20	2020/21	2021/22	Funding Sources	2021/22 (\$000's)	Cost (\$000's)	Airport Master Plans?
4353111 SIS Project	Orlando International Airport/ Greater Orlando Aviation Authority	Construct South Airport Passenger Terminal Complex	Overview page 8	18,552	6,336 <u>6,336</u> 12,672	5,523 <u>5,523</u> 11,046	6,384 <u>6,384</u> 12,768	6,155 <u>6,155</u> 12,310	7,731 <u>7,731</u> 15,462	DDR <u>LF</u> Total	0	82,810	Yes
4353121 SIS Project	Orlando International Airport/ Greater Orlando Aviation Authority	Construct South Airport Passenger Terminal Complex	Overview page 8	11,648	394 0 1,901 12,295 10,000 24,590	2,400 0 0 2,400 <u>0</u> 4,800	2,400 0 0 2,400 <u>0</u> 4,800	2,400 8,000 0 10,400 <u>0</u> 20,800	0 0 0 0 0	DDR DIS DPTO LF <u>SIWR</u> Total	0	66,638	Yes
4384791	Orlando Executive Airport/ Greater Orlando Aviation Authority	West Ramp Taxilane Rehab	Overview page 8	0	0 0 0	6 115 <u>6</u> 127	76 1,361 <u>76</u> 1,513	0 0 0	0	DPTO FAA <u>LF</u> Total	0	1,640	Yes
4384811	Orlando Executive Airport/ Greater Orlando Aviation Authority	West Ramp Seal Coating	Overview page 8	0	80 <u>20</u> 100	415 <u>104</u> 519	0 <u>0</u> 0	0 0 0	<u>0</u>	DPTO <u>LF</u> Total	0	619	Yes
4384821	Orlando Executive Airport/ Greater Orlando Aviation Authority	Taxiway Rehab	Overview page 8	0	17 299 <u>17</u> 333	195 3,514 <u>195</u> 3,904	0 0 <u>0</u> 0	0 0 0	0 <u>0</u>	DPTO FAA <u>LF</u> Total	0	4,237	Yes
4384851	Orlando Executive Airport/ Greater Orlando Aviation Authority	Taxiway Rehab	Overview page 8	237	402 7,229 <u>402</u> 8,033	0 0 <u>0</u> 0	0 0 <u>0</u> 0	0 0 0	0 0 0 0	DPTO FAA <u>LF</u> Total	0	8,270	Yes
4384861 <i>SIS Project</i>	Orlando International Airport/ Greater Orlando Aviation Authority	Security Improvements/Upgrades	Overview page 8	20	103 397 <u>500</u> 1,000	200 300 <u>500</u> 1,000	446 54 <u>500</u> 1,000	500 0 <u>500</u> 1,000	500 0 <u>500</u> 1,000	DDR DPTO <u>LF</u> Total	0	5,020	Yes
4384871 SIS Project	Orlando International Airport/ Greater Orlando Aviation Authority	Airfield Improvements	Overview page 8	20	3,000 <u>3,000</u> 6,000	2,615 2.615 5,230	3,000 <u>3,000</u> 6,000	3,000 <u>3,000</u> 6,000	3,000 3,000 6,000	DDR <u>LF</u> Total	0	29,250	Yes

MetroPlan Orlando Transportation Improvement Program <u>Aviation Projects</u>

Kissimmee Gateway Airport

FDOT Financial				Historic Cost Prior to		Pro	ject Status	& Cost (\$0	00s)		Estimated Future Cost After	Total Project	Consistent with
Management Number	Airport/Responsible Agency	Project Description	2040 LRTP Reference	2017/18 (\$000's)	2017/18	2018/19	2019/20	2020/21	2021/22	Funding Sources	2021/22 (\$000's)	Cost (\$000's)	Airport Master Plans?
4315561 SIS Project	Kissimmee Gateway Airport/ City of Kissimmee	Taxiway B Rehab	Overview page 8	0	0 0 0 0 0	160 0 0 40 200	0 0 <u>0</u>	0 216 2,430 <u>54</u> 2,700	0 0 0 0	DDR DPTO FAA <u>LF</u> Total	0	2,900	Yes
4384391 SIS Project	Kissimmee Gateway Airport/ City of Kissimmee	Taxiway C Rehab	Overview page 8	0	0 0 0 0 0	0 0 0 0	132 0 <u>33</u>	0 0 0 0 0	160 0 1,800 <u>40</u> 2,000	DDR DPTO FAA <u>LF</u> Total	0	2,165	Yes
4384411 SIS Project	Kissimmee Gateway Airport/ City of Kissimmee	Taxiway E Extension	Overview page 8	270	240 0 <u>60</u> 300	3,510 <u>78</u>	0 <u>0</u>	0 <u>0</u>	0 0 <u>0</u>	DPTO FAA <u>LF</u> Total	0	4,470	Yes
4384421 SIS Project	Kissimmee Gateway Airport/ City of Kissimmee	Security Improvements	Overview page 8	0	10 <u>3</u> 13	<u>36</u>	<u>0</u>	0 <u>0</u> 0	0 <u>0</u> 0	DPTO <u>LF</u> Total	0	193	Yes
4384431 SIS Project	Kissimmee Gateway Airport/ City of Kissimmee	Taxiway D Rehab	Overview page 8	0	0 <u>0</u> 0	0	<u>19</u>	0 <u>0</u> 0	0 <u>0</u> 0	DPTO <u>LF</u> Total	0	93	Yes
4384441 SIS Project	Kissimmee Gateway Airport/ City of Kissimmee	Taxiway A Rehab	Overview page 8	0	0 0 <u>0</u> 0	0 0 0	<u>0</u> 0	14 153 <u>3</u> 170	0 0 0	DPTO FAA <u>LF</u> Total	0	170	Yes
4384451 SIS Project	Kissimmee Gateway Airport/ City of Kissimmee	Airport Master Plan Update	Overview page 8	0	0 0 <u>0</u> 0	0 0 <u>0</u> 0	0 <u>0</u>	20 225 <u>5</u> 250	0 0 0	DPTO FAA <u>LF</u> Total	0	250	Yes
4384461 SIS Project	Kissimmee Gateway Airport/ City of Kissimmee	Extend Runway 6 & Taxiway B	Overview page 8	0	0 0 <u>0</u> 0	0 0 <u>0</u> 0	0 0	89 103 <u>48</u> 240	0 0 0 0	DDR DPTO <u>LF</u> Total	0	240	Yes

MetroPlan Orlando Transportation Improvement Program Aviation Projects

Kissimmee Gateway Airport

FDOT Financial				Historic Cost Prior to		Pro	ject Status	& Cost (\$0)00s)		Estimated Future Cost After	Total Project	Consistent with
Management Number	Airport/Responsible Agency	Project Description	2040 LRTP Reference	2017/18 (\$000's)	2017/18	2018/19	2019/20	2020/21	2021/22	Funding Sources	2021/22 (\$000's)	Cost (\$000's)	Airport Master Plans?
4407531 SIS Project	Kissimmee Gateway Airport/ City of Kissimmee	Extend Runway 6/24	Overview page 8	0	0 <u>0</u> 0	0 <u>0</u> 0	_	0 <u>0</u> 0	1,500 <u>1,500</u> 3,000	GMR <u>LF</u> Total	0	3,000	Yes
4407811 SIS Project	Kissimmee Gateway Airport/ City of Kissimmee	Maintencance Facility	Overview page 8	0	0 <u>0</u> 0	0 <u>0</u> 0	30	0 <u>0</u> 0	<u>200</u>	DDR <u>LF</u> Total	0	1,150	Yes
Candidate © KGA - 1 SIS Project	Kissimmee Gateway Airport/ City of Kissimmee	Entry Road Beautification	Overview page 8	0	10 10		10 10	10 10	<u>0</u> 0	<u>LF</u> Total	0	40	Yes
Candidate KGA - 38 SIS Project	Kissimmee Gateway Airport/ City of Kissimmee	Connector Taxiways D-1, A-5, I & North Ramps - Construction	Overview page 8	0	0 0 <u>0</u> 0	0 <u>0</u>	0 <u>0</u>	0 0 <u>0</u> 0	53 <u>53</u>	FAA FDOT <u>LF</u> Total	0	2,101	Yes
Candidate KGA - 39 SIS Project	Kissimmee Gateway Airport/ City of Kissimmee	Rehab Edge Lighting & Signage for Runway 15-33 - Construction	Overview page 8	0	0 0 <u>0</u> 0	616 16 <u>16</u> 648	0 <u>0</u>	0 0 <u>0</u> 0	0 0 0	FAA FDOT <u>LF</u> Total	0	648	Yes
Candidate KGA - 41 SIS Project	Kissimmee Gateway Airport/ City of Kissimmee	Taxiway D Capacity Enhancements Hold Apron - Construction	Overview page 8	0	0 0 <u>0</u> 0	380 10 <u>10</u> 400	0 <u>0</u>	0 0 <u>0</u> 0	0 0 <u>0</u> 0	FAA FDOT <u>LF</u> Total	0	400	Yes
Candidate KGA - 42 SIS Project	Kissimmee Gateway Airport/ City of Kissimmee	Rehab Runway 6/24 & MIRLS Construction	Overview page 8	0	0 0 <u>0</u> 0	1,995 53 <u>53</u> 2,101	0 <u>0</u>	0 0 <u>0</u> 0	0 0 <u>0</u> 0	FAA FDOT <u>LF</u> Total	0	2,101	Yes
Candidate KGA - 43 SIS Project	Kissimmee Gateway Airport/ City of Kissimmee	Rehab Terminal Building	Overview page 8	0	0 <u>0</u> 0	0 <u>0</u> 0	0	0 <u>0</u> 0	240 <u>60</u> 300	FAA <u>LF</u> Total	0	300	Yes

① Projects shown as "Candidate" are not currently programmed in FDOT's Five Year Work Program, but are included in the Kissimmee Gateway Airport's Joint Automated Capital Improvement Program (JACIP) as candidates for funding.

XI-4

June 2017

MetroPlan Orlando Transportation Improvement Program <u>Aviation Projects</u>

Kissimmee Gateway Airport

FDOT Financial				Historic Cost Prior to		Pro	ject Status	& Cost (\$0)00s)		Estimated Future Cost After	Total Project	Consistent with
Management Number	Airport/Responsible Agency	Project Description	2040 LRTP Reference	2017/18 (\$000's)	2017/18	2018/19	2019/20	2020/21	2021/22	Funding Sources	2021/22 (\$000's)	Cost (\$000's)	Airport Master Plans?
Candidate KGA - 44 SIS Project	Kissimmee Gateway Airport/ City of Kissimmee	Rehab Edge Lighting & Signage for Runway 15/33 - Design	Overview page 8	0	0 <u>0</u> 0	120 <u>30</u> 150	0 <u>0</u> 0	0 <u>0</u> 0	0 <u>0</u> 0	FDOT <u>LF</u> Total	0	150	Yes
Candidate KGA - 18 SIS Project	Kissimmee Gateway Airport/ City of Kissimmee	Rehab Taxiways C and A from Runway 15 - Construction	Overview page 8	0	0 0 <u>0</u> 0	0 0 0	0 0 <u>0</u> 0	0 0 <u>0</u> 0	100	FAA FDOT <u>LF</u> Total	0	4,000	Yes
Candidate KGA - 47 SIS Project	Kissimmee Gateway Airport/ City of Kissimmee	Heliport - Design	Overview page 8	0	0 <u>0</u> 0	0 <u>0</u> 0	17 <u>4</u> 21	0 <u>0</u> 0	0 <u>0</u> 0	FDOT <u>LF</u> Total	0	21	Yes
Candidate KGA - 48 SIS Project	Kissimmee Gateway Airport/ City of Kissimmee	Rehab Edge Lighting & Signage for Runway 15/33 - Construction	Overview page 8	0	0 0 <u>0</u> 0	618 16 <u>16</u> 650	0 0 <u>0</u> 0	0 0 <u>0</u> 0	0 0 <u>0</u> 0	FAA FDOT <u>LF</u> Total	0	650	Yes
Candidate KGA - 50 SIS Project	Kissimmee Gateway Airport/ City of Kissimmee	Airport Master Plan Update (AMP MP2)	Overview page 8	0	0 0 <u>0</u> 0	0 0 0	238 6 <u>6</u> 250	0 0 <u>0</u> 0	0 <u>0</u>	FAA FDOT <u>LF</u> Total	0	250	Yes
Candidate KGA - 51 SIS Project	Kissimmee Gateway Airport/ City of Kissimmee	Heliport - Construction	Overview page 8	0	0 <u>0</u> 0	0 <u>0</u> 0	0 <u>0</u> 0	131 <u>3</u> 134	0 <u>0</u> 0	FAA <u>FDOT</u> Total	0	134	Yes

MetroPlan Orlando Transportation Improvement Program *Aviation Projects*

Orlando Sanford International Airport

FDOT Financial				Historic Cost Prior to		Pro	ject Status	& Cost (\$0)00s)		Estimated Future Cost After	Total Project	Consistent with
Management Number	Airport/Responsible Agency	Project Description	2040 LRTP Reference	2017/18 (\$000's)	2017/18	2018/19	2019/20	2020/21	2021/22	Funding Sources	2021/22 (\$000's)	Cost (\$000's)	Airport Master Plans?
4377131 SIS Project	Orlando Sanford International Airport/ Sanford Airport Authority	Terminal Expansion	Overview page 8	9,722	0 2,200 <u>2,200</u> 4,400	<u>1,500</u>	0 <u>0</u>	0 0 <u>0</u> 0	0 0 0 0	DDR DPTO <u>LF</u> Total	0	17,122	Yes
4384881 SIS Project	Orlando Sanford International Airport/ Sanford Airport Authority	Parking Garage Phase 2	Overview page 8	0	0 0 <u>0</u> 0	500 0 <u>500</u> 1,000	0 <u>2.000</u>	2,300 0 <u>2,300</u> 4,600	125 <u>1.043</u>	DDR DPTO <u>LF</u> Total	0	11,687	Yes
4388441 SIS Project	Orlando Sanford International Airport/ Sanford Airport Authority	Widen Airport Blvd.	Overview page 8	0	0 0 <u>0</u> 0	449 115 <u>564</u> 1,128	158 <u>650</u>	528 106 <u>634</u> 1,268	0 <u>0</u>	DDR DPTO <u>LF</u> Total	0	3,696	Yes
Candidate © OSIA - 30 SIS Project	Orlando Sanford International Airport/ Sanford Airport Authority	Replace Terminal Building Passenger Loading Bridges	Overview page 8	0	1,300 1,300			1,300 1,300		<u>LF</u> Total	0	6,500	Yes
Candidate OSIA - 46 SIS Project	Orlando Sanford International Airport/ Sanford Airport Authority	Replace Airfield Incandescent Lighting with LED Illumination	Overview page 8	0	0 78 <u>0</u> 78	0 78	0 <u>0</u>	0 <u>0</u>	0 <u>0</u>	FAA FDOT <u>LF</u> Total	0	1,556	Yes
Candidate OSIA - 75 SIS Project	Orlando Sanford International Airport/ Sanford Airport Authority	Construct Taxiway Foxtrot	Overview page 8	0	0 0 <u>0</u> 0	5,000 278 <u>278</u> 5,556	0 <u>0</u>	0 0 <u>0</u> 0	0 0 <u>0</u> 0	FAA FDOT <u>LF</u> Total	0	5,556	Yes
Candidate OSIA - 74 SIS Project	Orlando Sanford International Airport/ Sanford Airport Authority	Add 2 TSA Passenger Screening Lanes to Passenger Screening Checkpoints	Overview page 8	0	0 <u>0</u> 0	0 <u>0</u> 0	0	200 200 400	<u>0</u>	FDOT <u>LF</u> Total	0	400	Yes
Candidate OSIA - 63 SIS Project	Orlando Sanford International Airport/ Sanford Airport Authority	Design/Construct Large Commercial Maintenance Hanger/Reservation Center	Overview page 8	0	3,500 <u>3,500</u> 7,000	<u>0</u>	0	0 <u>0</u> 0	0 <u>0</u> 0	FDOT <u>LF</u> Total	0	7,000	Yes

XI-6

June 2017

① Projects shown as "Candidate" are not currently programmed in FDOT's Five Year Work Program, but are included in the Sanford Airport Authority's Joint Automated Capital Improvement Program (JACIP).

MetroPlan Orlando Transportation Improvement Program <u>Aviation Projects</u>

Orlando Sanford International Airport

FDOT Financial				Historic Cost Prior to		Pro	ject Status	& Cost (\$0	00s)		Estimated Future Cost After	Total Project	Consistent with
Management Number	Airport/Responsible Agency	Project Description	2040 LRTP Reference	2017/18 (\$000's)	2017/18	2018/19	2019/20	2020/21	2021/22	Funding Sources	2021/22 (\$000's)	Cost (\$000's)	Airport Master Plans?
Candidate OSIA - 71 SIS Project	Orlando Sanford International Airport/ Sanford Airport Authority	Design & Construct Taxiway Alpha between Taxiways A1 & A2 (Phase 3)	Overview page 8	0	0 0 <u>0</u> 0	0 0 <u>0</u> 0	0	4,950 275 <u>275</u> 5,500	0 0 <u>0</u> 0	FAA FDOT <u>LF</u> Total	0	5,500	Yes
Candidate OSIA - 76 SIS Project	Orlando Sanford International Airport/ Sanford Airport Authority	Acquire Land with 56 DNL Contours from Approved 2004 Noise Exposure Map (Phase 9)	Overview page 8	0	0 0 <u>0</u> 0	0 0 <u>0</u> 0	0 <u>0</u>	0 0 0	6,000 158 <u>158</u> 6,316	FAA FDOT <u>LF</u> Total	0	6,316	Yes
Candidate OSIA - 9 SIS Project	Orlando Sanford International Airport/ Sanford Airport Authority	Improve Airport Entrance near Airport Blvd. & Mellonville Ave.	Overview page 8	0	300 300	<u>0</u> 0		<u>O</u> O	<u>o</u> o	<u>LF</u> Total	0	300	Yes
Candidate OSIA - 44 SIS Project	Orlando Sanford International Airport/ Sanford Airport Authority	Design & Construct "Cell Phone" Parking Lot	Overview page 8	0	0 <u>0</u> 0	150 <u>150</u> 300	<u>0</u>	0 <u>0</u> 0	0 <u>0</u> 0	FDOT <u>LF</u> Total	0	300	Yes
Candidate OSIA - 65 SIS Project	Orlando Sanford International Airport/ Sanford Airport Authority	Extend Runway 18-36 - Acquire Land (Phase 2)	Overview page 8	0	2,250 125 <u>125</u> 2,500	0 0 <u>0</u> 0	0 <u>0</u>	0 0 0	0 0 <u>0</u> 0	FAA FDOT <u>LF</u> Total	0	2,500	Yes
Candidate OSIA - 43 SIS Project	Orlando Sanford International Airport/ Sanford Airport Authority	Install Artificial Turf on SFB Primary Air Carrier Runway to Minimize Wildlife Intrusion	Overview page 8	0	0 0 <u>0</u> 0	3,000 80 <u>80</u> 3,160	80 <u>80</u>	3,000 80 <u>80</u> 3,160	3,000 80 <u>80</u> 3,160	FAA FDOT <u>LF</u> Total	0	12,640	Yes
Candidate OSIA - 36 SIS Project	Orlando Sanford International Airport/ Sanford Airport Authority	Purchase & Install Automated Vehicle Identifier System	Overview page 8	0	0 <u>0</u> 0	150 <u>150</u> 300	<u>0</u>	0 0	o o	FDOT <u>LF</u> Total	0	300	Yes
Candidate OSIA - 77 SIS Project	Orlando Sanford International Airport/ Sanford Airport Authority	Extend Taxiway Charlie to ARFF Station	Overview page 8	0	0 0 <u>0</u> 0	0 0 <u>0</u> 0	0 0	0 0 0	1,500 39 <u>39</u> 1,578	FAA FDOT <u>LF</u> Total	0	1,578	Yes
Candidate OSIA - 61 SIS Project	Orlando Sanford International Airport/ Sanford Airport Authority	Widen Airport Blvd. from Mellonville Ave. to CR 427	Overview page 8	0	0 <u>0</u> 0	0 <u>0</u> 0	818	0 <u>0</u> 0	0 <u>0</u> 0	FDOT <u>LF</u> Total	0	3,271	Yes

MetroPlan Orlando Transportation Improvement Program <u>Aviation Projects</u>

Orlando Sanford International Airport

FDOT Financial				Historic Cost Prior to		Pro	ject Status	& Cost (\$0)00s)		Estimated Future Cost After	Total Project	Consistent with
Management Number	Airport/Responsible Agency	Project Description	2040 LRTP Reference	2017/18 (\$000's)	2017/18	2018/19	2019/20	2020/21	2021/22	Funding Sources	2021/22 (\$000's)	Cost (\$000's)	Airport Master Plans?
Candidate OSIA - 72 SIS Project	Orlando Sanford International Airport/ Sanford Airport Authority	Rewire Multiple Runways & Taxiways to New (2nd) Airfield Electical Vault	Overview page 8	0	0 0 <u>0</u> 0	0 0 <u>0</u> 0	75 <u>75</u>	0 0 <u>0</u> 0	0 0 <u>0</u> 0	FAA FDOT <u>LF</u> Total	0	1,500	Yes
Candidate OSIA - 73 SIS Project	Orlando Sanford International Airport/ Sanford Airport Authority	Reconstruct, Widen & Light Taxiways Romeo & Echo	Overview page 8	0	0 0 <u>0</u> 0	0 0 <u>0</u> 0	325 <u>325</u>	0 0 <u>0</u> 0	0 <u>0</u>	FAA FDOT <u>LF</u> Total	0	6,500	Yes
Candidate OSIA - 78 SIS Project	Orlando Sanford International Airport/ Sanford Airport Authority	Design & Construct Taxiway Alpha between Taxiway A3 & Runway 18-36 (Phase 4)	Overview page 8	0	0 0 <u>0</u> 0	0 0 <u>0</u> 0	0 <u>0</u>	0 0 <u>0</u> 0	5,850 325 <u>325</u> 6,500	FAA FDOT <u>LF</u> Total	0	6,500	Yes
Candidate OSIA - 52 SIS Project	Orlando Sanford International Airport/ Sanford Airport Authority	Relocate Taxiway Bravo west of Funway 18/36 & Taxiway Kilo	Overview page 8	0	0 0 <u>0</u> 0	0 0 <u>0</u> 0	184 <u>184</u>	0 0 <u>0</u> 0	0 0	FAA FDOT <u>LF</u> Total	0	7,368	Yes
Candidate OSIA - 64 SIS Project	Orlando Sanford International Airport/ Sanford Airport Authority	Relocate Taxiway K	Overview page 8	0	0 0 <u>0</u> 0	0 0 <u>0</u> 0	155 <u>155</u>	0 0 <u>0</u> 0	0 <u>0</u>	FAA FDOT <u>LF</u> Total	0	3,100	Yes
Candidate OSIA - 69 SIS Project	Orlando Sanford International Airport/ Sanford Airport Authority	Acquire Land with 65 DNL Contours from Approved 2004 Noise Exposure Map (Phase 8)	Overview page 8	0	0 0 <u>0</u> 0	0 0 <u>0</u> 0	197 <u>197</u>	0 0 <u>0</u> 0	0 <u>0</u>	FAA FDOT <u>LF</u> Total	0	7,863	Yes
Candidate OSIA - 12 SIS Project	Orlando Sanford International Airport/ Sanford Airport Authority	Construct Access Road for Northside Aviation Complex (Phase 1)	Overview page 8	0	0 0 <u>0</u> 0	0 0 <u>0</u> 0	35 <u>35</u>	0 0 <u>0</u> 0	0 <u>0</u>	FAA FDOT <u>LF</u> Total	0	700	Yes

Section XII

MetroPlan Orlando Transportation Improvement Program Transit Projects

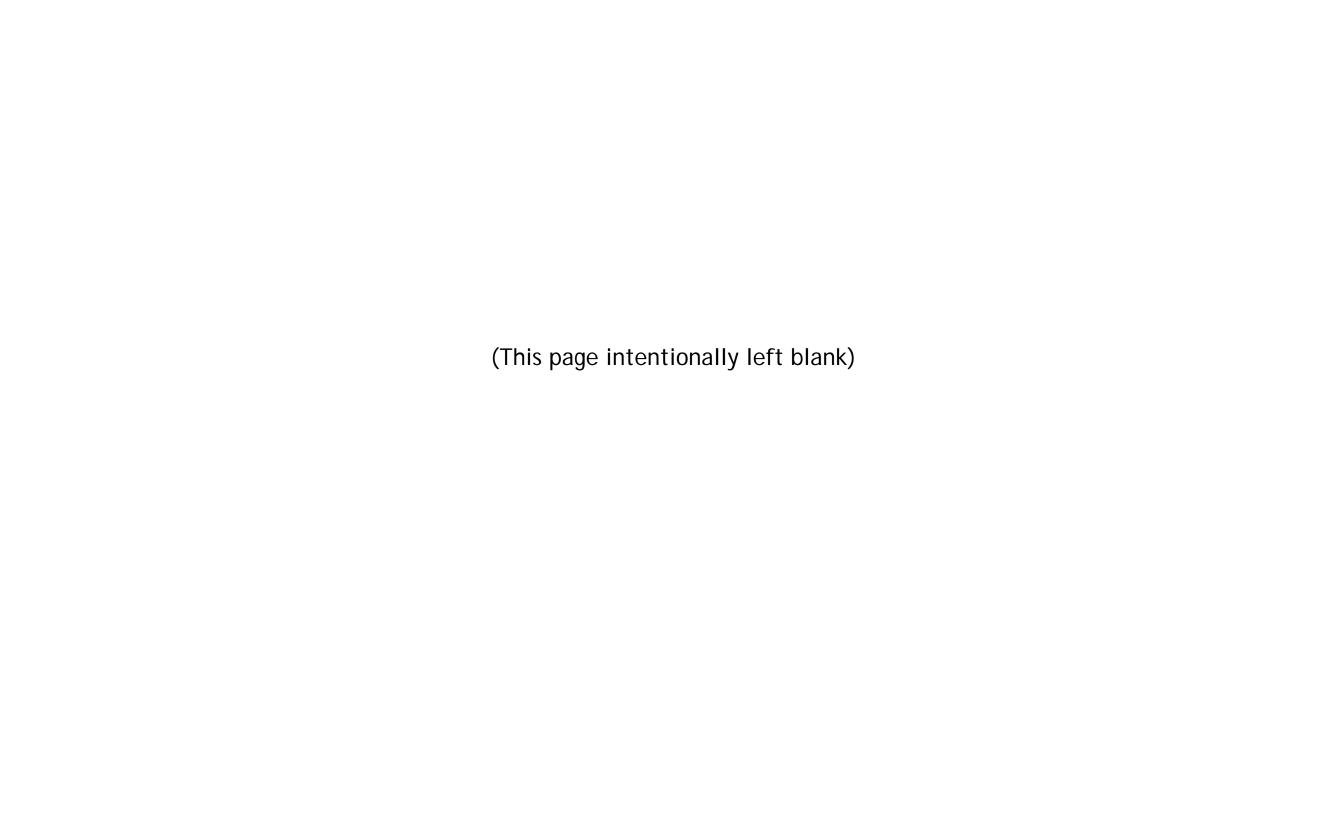
MetroPlan Orlando Transportation Improvement Program Transit Projects

FDOT Financial			Historic Cost Prior to			Project :	Status & Cos	t (\$000s)		Estimated Future Cost After	Total Project		Consistent with Transit
Management Number	Project Description	2040 LRTP Reference	2017/18 (\$000's)	2017/18	2018/19	2019/20	2020/21	2021/22	Funding Sources	2021/22 (\$000's)	Cost (\$000's)	Responsible Agency	Development Plan?
2465561	Fourth Operating Base Northern Facility - Design	Overview		800 200	0	0	0	0	FTA Sec. 5307			CFRTA/LYNX	Yes
		page 7	3,125	1,000	<u>0</u>	0	<u>0</u>	<u>0</u>	<u>LF</u> Total	0	4,125		
2465721	Transit Centers, Super Stops, Passenger	Overview		3,000	3,000		3,000	0	FTA Sec. 5307			CFRTA/LYNX	Yes
	Amenities, Transit Enhancements	page 7	47,977	7 <u>50</u> 3,750	<u>750</u> 3,750		<u>750</u> 3,750	<u>0</u> 0	<u>LF</u> Total	0	62,977		
2465942	Purchase Commuter Vans	Overview		1,500	1,500		2,000	0	FTA Sec. 5307			CFRTA/LYNX	Yes
		page 7	5,085	375 1,875	<u>375</u> 1,875		<u>500</u> 2,500	<u>0</u> 0	<u>LF</u> Total	0	13,210		
2465951	Facility Improvements/Equipment	Overview		1,000	1,000	1,000	2,000	0	FTA Sec. 5307			CFRTA/LYNX	Yes
		page 7	20,829	250 1,250	<u>250</u> 1,250	250 1,250	<u>500</u> 2,500	<u>0</u> 0	<u>LF</u> Total	0	27,079		
4069302	US 192 Corridor Bus Rapid Transit	Overview		1,300	0		0	0	DDR ①		_:,:::	CFRTA/LYNX	Yes
	Project Development	page 7		1,500 <u>1,200</u>	0	ŭ	0	0	LF <u>NSTP</u>				
			2,500		0	_	0	Ö	Total	0	6,500		
4147491	Fixed Route Capital, Maintenance, &	Overview		42,000 10,500	42,000 10,500	42,000 <u>10,500</u>	42,000 10,500	42,000 10,500	FTA Sec. 5307 LF			CFRTA/LYNX	Yes
	Support Equipment	page 7	124,058		52,500		52,500	52,500	<u>∟</u> ⊦ Total	0	386,558		
4147492	Fixed Route Capital, Maintenance, &	Overview		1,000	1,000	1,000	1,000	0	FTA Sec. 5307			CFRTA/LYNX	Yes
	Support Equipment	page 7	13,750	2 <u>50</u> 1,250	<u>250</u> 1,250	250 1,250	<u>250</u> 1,250	<u>0</u> 0	<u>LF</u> Total	0	18,750		
4242541	Dept. of Homeland Security Training	Overview		500	500		0	0	FTA			CFRTA/LYNX	Yes
		page 7	9,891	<u>125</u> 625	<u>125</u> 625		<u>0</u> 0	<u>0</u> 0	<u>LF</u> Total	0	11,766		
4242551	LYMMO Upgrade - Fixed Guideways	Overview		400	400		400	<u>0</u>	FTA Sec. 5309			CFRTA/LYNX	Yes
	Improvements	page 7	2,640		400		400	0	Total	0	4,240		
4242553	LYMMO Upgrade - Fixed Guideways Improvements	Overview page 7		500 <u>125</u>	500 <u>125</u>	<u>125</u>	0 <u>0</u>	0 <u>0</u>	FTA Sec. 5309 <u>LF</u>			CFRTA/LYNX	Yes
	·	. 5	1,875	625	625	625	Ō	Ō	Total	0	3,750		
4251471	Commuter Assistance/Car Share Program/reThink	Overview page 7	7.048	943 943	943 943		1,000 1,000	1,030 1,030	<u>DPTO</u> Total	0	11,935	FDOT	Yes

The \$1.3 million in DDR funds programmed for the US 192 BRT project originated from old federal earmarks and the MetroPlan Orlando Board approved the use of these funds for the US 192 BRT project on November 9, 2016.

MetroPlan Orlando Transportation Improvement Program Transit Projects

FDOT Financial			Historic Cost Prior to			Project S	Status & Cos	t (\$000s)		Estimated Future Cost After	Total Project		Consistent with Transit
Management Number	Project Description	2040 LRTP Reference	2017/18 (\$000's)	2017/18	2018/19	2019/20	2020/21	2021/22	Funding Sources	2021/22 (\$000's)	Cost (\$000's)	Responsible Agency	Development Plan?
4254421	Capital for Buses & Equipment	Overview		7,107	0	0	0	0	FTA Sec. 5307			CFRTA/LYNX	Yes
	(includes SU Set-Aside from MetroPlan Orlando)	page 7		1,777	0	0	0	0	LF				
				7,107	0	<u>0</u>	0	<u>0</u>	<u>SU</u>		27.242		
			69,052	15,991	0	0	0	0	Total	0	85,043		
4314051	MetroPlan Orlando - Public Transportation	Overview		67	67	67	68	0	DPTO			MetroPlan Orlando	Yes
	Planning Studies Support	page 7		533	533	549	555	0	DU				
			4.040	<u>67</u>	<u>67</u>	<u>67</u>	<u>68</u>	<u>0</u>	<u>LF</u>	0	0.707		
			1,019	667	667	683	691	0	Total	U	3,727		
4333061	Operating Assistance for Fixed Route Service	Overview		1,289	1,618	1,566	1,552	1,931	DDR			CFRTA/LYNX	Yes
		page 7		8,903	9,197	9,656	10,140	10,647	DPTO				
				1,000	1,000	1,000	1,000	1,000	FTA Sec. 5307				
			0	103,383 114,575	103,383 115,198	103,383 115,605	103,383 116,075	103,383 116,961	<u>LF</u> Total	0	578,414		
			U			·	-	, ,		0	576,414		
4333091	Rural Transportation	Overview		735	772	810	585	619	DU			CFRTA/LYNX	Yes
		page 7	0	<u>735</u> 1,470	772 1,544	<u>810</u> 1,620	<u>585</u> 1,170	619 1,238	<u>LF</u> Total	0	7,042		
			U	1,470	-	,	•	·		0	7,042		
4352501	Capital for Buses & Equipment	Overview		0	7,334	7,102	7,191	8,911	FTAT Sec. 5307			CFRTA/LYNX	Yes
		page 7		0	1,834	1,776	1,798	2,228	LF				
			0	<u>0</u>	7,334 16,502	7,102 15,980	7,191 16,180	8,911 20,050	<u>SU</u> Total	0	68,712		
			U U	U	-		10,160	20,050		0	00,712		
4357121	Capital Grant for Buses & Bus Facilities	Overview		2,304	2,400	2,400	0	0	FTA Sec. 5339			CFRTA/LYNX	Yes
		page 7	45.074	<u>576</u>	<u>600</u>	<u>600</u>	0	0	<u>LF</u>	0	04.554		
			15,674	2,880	3,000	3,000	0	0	Total	U	24,554		
4407951	Service Devlopment to Increase Ridership	Overview		661	0	0	0	0	DPTO			CFRTA/LYNX	Yes
	Frequency on Link 104	page 7		<u>661</u>	0	<u>0</u>	<u>0</u>	<u>0</u>	<u>LF</u>				
			0	1,322	0	0	0	0	Total	0	1,322		
4407961	Service Devlopment to Increase Ridership	Overview		376	0	0	0	0	DPTO			CFRTA/LYNX	Yes
	Frequency on Link 40	page 7		<u>376</u>	<u>0</u>	<u>0</u>	<u>0</u>	<u>0</u>	<u>_LF</u>				
			0	752	0	0	0	0	Total	0	752		
4408001	MetroPlan Orlando TPO Planning Studies	Overview		0	0	0	0	69	DPTO			MetroPlan Orlando	Yes
		page 7		0	0	0	0	561	DU				
				0	0	<u>0</u>	<u>0</u>	<u>69</u>	<u>LF</u> 				
			0	0	0	0	0	699	Total	0	699		



Section XIII

MetroPlan Orlando Transportation Improvement Program Commuter Rail Projects

MetroPlan Orlando Transportation Improvement Program Commuter Rail Projects

FDOT Financial	Project Description	2040 LRTP Reference	Historic Cost Prior to 2017/18 (\$000's)			Project (Estimated Future Cost After	Total Project					
Management Number				2017/18	2018/19	2019/20	2020/21	2021/22	Funding Sources	Project Phases	2021/22 (\$000's)	Cost (\$000's)	Responsible Agency
4129942 SIS Project	Central Florida Commuter Rail System (SunRail) Public Involvement Meetings/Public Information Outreach/ Legal Consultant/ Expert Witness/Operating Segment from DeBary to Downtown Orlando	Tech. Rep. 3 page 43	124,104	2,000 50 36 <u>796</u> 2,882	1,000 50 0 0 1,050	1,500 0 0 2,200 3,700	3,700 0 0 362 4,062	0 0 <u>468</u>	DPTO DIH DS DPTO Total	PD&E PE PE PE	0	136,266	FDOT
4129948 SIS Project	Central Florida Commuter Rail System (SunRail) Operations & Maintenance	Tech. Rep. 3 page 43	199,387	17,495 7,500 3,859 13,227 0 7,429 7,679 3,000 60,189	8,503 7,500 4,326 15,176 0 9,337 9,587 3,000 57,429	8,760 7,000 1,894 18,229 0 9,697 9,947 3,000 58,527	0 2,315 0 0 4,885 10,478 250 0 17,928	0 0 0 0 0 16,250 0	DFTA DI DPTO DS LF SROM TRIP DPTO Total	OPS OPS OPS OPS OPS OPS CAP	0	409,710	FDOT
4234461 SIS Project	Central Florida Commuter Rail System (SunRail) Phase 2 North - Storage Facility	Tech. Rep. 3 page 43	8,632	0 <u>0</u> 0	9,581 <u>5,903</u> 15,484	0 <u>0</u> 0	0 <u>0</u> 0		LF <u>NSTP</u> Total	CST CST	0	24,116	FDOT
4284561 <i>SIS Project</i>	Central Florida Commuter Rail System (SunRail) In-House Overhead	Tech. Rep. 3 page 43	2,991	<u>540</u> 540	<u>555</u> 555	575 575	<u>590</u> 590		<u>D</u> Total	ADM	0	5,251	FDOT
4292151 SIS Project	OIA Connector Alternatives Analysis	Tech. Rep. 3 page 43	1,693	3,000 <u>1,000</u> 3,000	0 <u>0</u> 0	0 <u>0</u> 0	0 <u>0</u> 0	<u>0</u>	DPTO <u>LF</u> Total	PD&E PD&E	0	4,693	FDOT
4292152	SunRail Phase 3 from SunRail Mainline to Orlando International Airport	Tech. Rep. 3 page 43	9,241	<u>0</u> 0	<u>0</u> 0	20,000 20,000	<u>0</u> 0		TRIP Total	CST	TBD	TBD	FDOT
4331661	SunRail Feeder Bus Service - LYNX Phase 1 & 2	Tech. Rep. 3 page 43	496	526 1,250 0 232 <u>232</u> 2,240	541 1,250 0 254 <u>254</u> 2,299	556 0 353 550 <u>903</u> 2,362	593 0 0 0 1,750 2,343	0 0 0 <u>0</u>	DIS DPTO LF SROM TRIP Total	OPS OPS OPS OPS OPS	0	9,740	LYNX
4355241 SIS Project	Central Florida Commuter Rail System (SunRail) Operations & Maintenance	Tech. Rep. 3 page 43	18,900	6,300 6,300	6,300 6,300	6,300 6,300	6,300 6,300		<u>D</u> Total	MNT	0	44,100	FDOT
4356113 SIS Project	Central Florida Commuter Rail System (SunRail) General Engineering Consultant	Tech. Rep. 3 page 43	1,002	270 270	159 159	259 259	<u>0</u> 0		DPTO Total	PE	0	1,690	FDOT

① Orange County's commitment of \$1 million in local funds for the OIA Connector project is on hold since Orange County is currently reviewing their options for this project.

Section XIV

MetroPlan Orlando Transportation Improvement Program Transportation Disadvantaged Projects

MetroPlan Orlando Transportation Improvement Program Transportation Disadvantaged Projects

FDOT Financial	Project Description	2040 LRTP Reference	Historic Cost Prior to 2017/18 (\$000's)		Р	roject Statu	s & Cost (\$0	Estimated Future Cost After	Total Project			
Management Number				2017/18	2018/19	2019/20	2020/21	2021/22	Funding Sources	2021/22 (\$000's)	Cost (\$000's)	Responsible Agency
2485311	Trip and Equipment Grant	Overview page 3	39,258	411 <u>3.698</u> 4,109	0 <u>0</u> 0	0 <u>0</u> 0	0 <u>0</u> 0	0 <u>0</u> 0	LF <u>TDTF</u> Total	0	43,367	Transportation Disadvantaged Commission
2485312	Local Coordinating Board Planning Grant	Overview page 3	995	97 97	<u>o</u> o	<u>o</u> o	<u>0</u> 0	<u>0</u> 0	<u>TDTF</u> Total	0	1,092	Transportation Disadvantaged Commission

Section XV

MetroPlan Orlando Transportation Improvement Program Transportation Planning Projects

MetroPlan Orlando Transportation Improvement Program Transportation Planning Projects

FDOT Financial		2040 LRTP Reference	Historic Cost Prior to 2017/18 (\$000's)			Project	Est. Funding After	Total					
Management Number	Project Description			2017/18	2018/19	2019/20	2020/21	2021/22	Funding Sources	Project Phases	2021/22 (\$000's)	Funding (\$000's)	Responsible Agency
4393321	MetroPlan Orlando Transportation Planning FY 2016/17-2017/18 UPWP	Overview page 9	3,477	1,592 <u>750</u> 2,342	<u>0</u>	0 <u>0</u> 0	0 0 0	0 <u>0</u> 0	PL <u>SU</u> Total	PLN PLN	0	5,819	MetroPlan Orlando
4393322	MetroPlan Orlando Transportation Planning FY 2018/19-2019/20 UPWP	Overview page 9	0	<u>0</u> 0	1,642 1,642	1,697 1,697		<u>0</u> 0	<u>PL</u> Total	PLN	0	3,339	MetroPlan Orlando
4393323	MetroPlan Orlando Transportation Planning FY 2020/21-2021/22 UPWP	Overview page 9	0	<u>0</u> 0	<u>0</u> 0	<u>0</u> 0	1,697 1,697	1,697 1,697	<u>PL</u> Total	PLN	0	3,394	MetroPlan Orlando

Section XVI

MetroPlan Orlando Transportation Improvement Program Miscellaneous Projects

June 2017 XVI-1

MetroPlan Orlando Transportation Improvement Program <u>Miscellaneous Projects</u> Orange County

FDOT Financial			Project Description				Historic Cost Prior to				Status and (\$000's)	l Cost			Estimated Future Cost After	Total Project	
Management Number	Project Name or Designation	From	То	Length (Miles)	Work Description	2040 LRTP Reference	2017/18 (\$000's)	2017/18	2018/19	2019/20	2020/21	2021/22	Funding Sources	Project Phases	2021/22 (\$000's)	Cost (\$000's)	Responsible Agency
0001051 SIS Project	SR 528/Beachline Expy. (East)			4.96	Toll Plaza Operations	Overview page 7	0,000	105 105	108 108	108 108	108 108	108 108	PKYO Total	OPS	415	4,860	CFX
0001112 SIS Project	SR 408			13.65	Toll Plaza Operations	Overview page 7	95,202	7,350 7,350	7,375 7,375	7,375 7,375	7,375 7,375	7,375 7,375	TO11 Total	OPS	14,750	146,802	CFX
0001118 SIS Project	Orlando Airport Expy.			2.19	Toll Plaza Operations	Overview page 7	27,723	2,750 2,750	2,775 2,775	2,775 2,775	2,775 2,775	2,775 2,775	TO11 Total	OPS	5,550	47,123	CFX
4130195	Orange Co. Traffic Signal Engineering Contract	Countywide			Traffic Signals	Overview page 10	10,942	1,074 662 1,736	1,047 <u>0</u> 1,047	1,047 <u>0</u> 1,047	0 <u>0</u> 0	0 <u>0</u> 0	DDR <u>DITS</u> Total	OPS OPS	0	14,772	Orange Co.
4385982	Fla.'s Turnpike Enterprise Headquarters				Office Renovations	Overview page 7	0	<u>516</u> 516	<u>0</u> 0	<u>0</u> 0	<u>0</u> 0	<u>0</u> 0	<u>PKYI</u> Total	CST	0	516	FTE
					Osceola	County											
4130196	Osceola Co. Traffic Signal Engineering Contract	Countywide			Traffic Signals	Overview page 10	1,761	170 <u>173</u> 343	161 <u>0</u> 161	161 <u>0</u> 161	0 <u>0</u> 0	0 <u>0</u> 0	DDR <u>DITS</u> Total	OPS OPS	0	2,426	Kissimmee/ St. Cloud
					Seminole	County											
4130197	Seminole Co. Traffic Signal Engineering Contract	Countywide			Traffic Signals	Overview page 10	4,384	417 445 862	399 <u>0</u> 399	399 <u>0</u> 399	0 <u>0</u> 0	0 <u>0</u> 0	DDR <u>DITS</u> Total	OPS OPS	0	6,044	Seminole Co.
4371002	Regional Traffic Management Center	International Pkwy. at Wilson Rd.			Landscaping	Overview page 9	0	58 <u>514</u> 572	15 <u>0</u> 15	0 <u>0</u> 0	0 <u>0</u> 0	0 <u>0</u> 0	DIH <u>DS</u> Total	CST CST	0	587	FDOT

June 2017 XVI-2

Section XVII

MetroPlan Orlando Transportation Improvement Program Abbreviations & Acronyms

Abbreviations and Acronyms

Funding Codes - Federal:

CM Federal Congestion Mitigation funds

DFTA FHWA funds transferred to FTA

DU FTA pass-through funds

EB Federal Equity Bonus funds

FAA Federal Aviation Administration funds

FCO Federal Fixed Capital Outlay funds

FTA Federal Transit Administration funds

FTAT FHWA Transfer to FTA

HPP Federal SAFETEA-LU High Priority Project funds

HRRR Federal High Risk Rural Road funds

HSP Federal Highway Safety Program funds

IM Federal Interstate Maintenance funds

NH Federal National Highway System funds for principal arterials

PL Federal planning funds

RED Federal redistribution of funds

RHH/RHP Federal Rail-Highway Crossings funds

SA Federal Surface Transportation Program funds with no population restrictions

SN Federal Surface Transportation Program funds – mandatory non-urban

SP Federal Railroad Protective Device funds

SR Federal Railroad Hazard Elimination funds

SR2E Federal Safe Routes to School funds – either infrastructure or non-infrastructure

SR2S Federal Safe Routes to School Infrastructure funds

SU Federal Surface Transportation Program funds for urban areas with a population of over 200,000 which

may be used for highway, transit or bicycle/pedestrian projects at the discretion of the MPO

TALT/TALU Federal Transportation Alternative Funds

TIMP Federal Transportation Improvement funds

Funding Codes - State:

AC Advanced state construction funds for federally funded projects; combined with federal funding codes

(Examples: ACNH, ACSA, ACSU, etc.)

BNIR Intrastate ROW & Bridge bonds

BRP State Bridge Replacement funds

BRRP State Bridge Repair and Rehabilitation Program funds

CIGP State County Incentive Grant Program funds

D Unrestricted State Primary funds

DDR State District Dedicated Revenue funds

DDRF State District Dedicated Revenue matching funds

DEMW State Environmental Mitigation funds – Wetlands

DI State Inter/Intrastate Highway funds

DIH State Designated In-House funds

DIRS State funds for advanced acquisition of intrastate corridors

DIS State funds for projects on Strategic Intermodal System (SIS) facilities

DPTO State Public Transportation Office funds

DS State Primary funds for highways and public transit

GMR State General Revenue funds for projects on Strategic Intermodal System (SIS) facilities

LF Local funds used for federal/state funded projects

LFF Local funds for matching the federal allocation

LFP Local funds for participating

NSTP New Starts Transit Program

PKBD Turnpike District Master Bond fund

PKLF Local support for Turnpike District projects

PKYI Turnpike District funding for new turnpike facility improvements

PKYR Turnpike District funding for rehabilitation/resurfacing, correcting deficiencies of existing facilities

SIB1 State Infrastructure Bank funds

SIWR Strategic Intermodal System funds

STED Strategic Economic Corridors funds

TDDR State Transportation Disadvantage funds – DDR use

TDTF State Transportation Disadvantage Trust Fund

TO05 Toll Operations – Beachline Expy. (east)

TO11 Toll Operations – OOCEA System

TM11 State maintenance funds for Central Florida Expressway Authority facilities

TRIP/TRWR State Transportation Regional Incentive Program funds which require a 50% funding match from local

governments and operating agencies

Funding Codes - Local:

CF Construction Funds (Central Florida Expressway Authority)

CRA Community Redevelop Agency fund (Orange County)

Gas Tax Local Option Gas Tax funds (Orange County)

IFT Transportation Impact Fees (City of Orlando)

LAP Local Agency Program

LFS Local funding sources (Osceola County)

LOGT Local Option Gas Tax (Seminole County)

LOST Local Option Sales Tax (Osceola County)

MFEZ Mobility Fee East Zone (Osceola County)

MFWZ Mobility Fee West Zone (Osceola County)

NSP Non-System Project funds (Central Florida Expressway Authority)

OCST One-cent Sales Tax (Seminole County)

OF Other Funds (City of Orlando)

RIF Road Impact Fees (Seminole County)

R&R Renewal & Replacement funds (Central Florida Expressway Authority)

SP System Projects funds (Central Florida Expressway Authority)

SPCF Special Purpose Capital Fund (Osceola County)

TIF Transportation Impact Fees (Orange County); Tax Increment Financing (City of Orlando)

Project Phase Abbreviations:

ADM Administration

CST Construction – highway project phase

DSB Design/build

ENV Environmental Mitigation – FDOT highway project phase pertaining to filing permits with the St. Johns Water

Management District and the Florida Department of Environmental Protection regarding the acquisition of

environmentally sensitive land for highway improvements.

INC Incentive funds paid to contractors by FDOT for early project completion

MISC Miscellaneous

XVII-7

MNT Maintenance

OPS Operations

PD&E Project Development and Environment Study -- the project phase scheduled prior to preliminary

engineering for highway projects

PE Preliminary Engineering (design) – highway project phase

PLN Planning

RCA Roadway Conceptual Analysis (Orange County)

ROW Right-of-Way Acquisition

RRU Relocation of Railroad Utilities

Agency Abbreviations:

CFX Central Florida Expressway Authority

CFRTA Central Florida Regional Transportation Authority (operates under the name LYNX)

FAA Federal Aviation Administration

FDOT Florida Department of Transportation

FHWA Federal Highway Administration

FTA Federal Transit Administration

FTE Florida's Turnpike Enterprise

GOAA Greater Orlando Aviation Authority

MPO Metropolitan Planning Organization

OCX Osceola County Expressway Authority

RCID Reedy Creek Improvement District

TDLCB Transportation Disadvantaged Local Coordinating Board

Miscellaneous Abbreviations:

AA Alternatives Analysis

CMS Congestion Management System – projects that improve the traffic flow on existing roadways without

adding lanes to the roadways. May include such projects as intersection improvements, adding turn lanes,

etc.

CR County Road

DEIS Draft Environmental Impact Statement

FAST Fixing America's Surface Transportation Act - Federal transportation bill signed into law in 2015

FEIS Final Environmental Impact Statement

Efficient Transportation Decision Making – a state program designed to initiate the social and environmental

review of major highway and rail projects at an earlier stage than was done previously in order to alleviate

potential conflicts before a project goes into production

HOV High-Occupancy Vehicle – special lanes on a limited access freeway set aside for vehicles with two or more

occupants during morning and afternoon peak travel times

ITS Intelligent Transportation System – a system of safety and congestion management devices being utilized

on I-4. Consists of surveillance cameras used by the Florida Highway Patrol to locate and clear accidents,

etc., as well as electronic signs that notify drivers of traffic conditions.

OUATS Orlando Urban Area Transportation Study – the formal transportation planning process of the Orlando Urban

area MPO

SIS Transportation facilities considered by FDOT to be essential to Florida's economy, such as limited access

freeways, major commercial airports, rail lines and stations, bus terminals, intermodal centers, waterways,

seaports and spaceports

SR State Road

TIP Transportation Improvement Program

TSMO Transportation System's Management & Operations



Board Action Fact Sheet

Meeting Date: July 12, 2017

Agenda Item: IX.B (Tab 3)

Roll Call Vote: No

Action Requested: Board approval is requested for the FY 2022/23 - 2039/40

Prioritized Project List (PPL).

Reason: Approval of the PPL by the Board is required before the PPL can be

submitted to FDOT by the July deadline.

Summary/Key Information: The FY 2022/23 - 2030/40 PPL includes:

Two I-4 Beyond the Ultimate projects and a new project to add

truck rest stops in the I-4 corridor

36 highway project priorities <u>on</u> the state road system – 9 are

capacity projects and 27 and non-capacity projects

 A new separate list of 30 highway project priorities <u>off</u> the state road system – 18 are capacity projects and 12 and non-capacity

projects

 33 ranked Transportation System Management & Operations (TSMO) projects and 21 unranked TSMO projects, 4 of which are

new projects

• 46 ranked bicycle and pedestrian projects, including 5 new

projects, and one unranked bicycle and pedestrian project

13 ranked transit projects, including premium transit projects
that are candidates for the use of up to 30% of MatroPlan

that are candidates for the use of up to 30% of MetroPlan Orlando's DDR funds for operations, and 15 unranked ongoing

federal formula transit projects

MetroPlan Budget Impact: None

Local Funding Impact: None

Committee Action: CAC: to be determined

TSMO: to be determined TAC: to be determined MAC: to be determined

Staff Recommendation: Recommends approval

Supporting Information: These documents are provided at Tab 3:


Draft FY 2022/23 - 2039/40 PPL





Orlando Urban Area FY 2022/23 – 2039/40 Prioritized Project List

To be presented for approval to the MetroPlan Orlando Board on July 12, 2017



FY 2022/23 - 2039/40 Prioritized Project List Executive Summary

Introduction

Each year, MetroPlan Orlando prepares a Transportation Improvement Program (TIP), which contains the highway, bicycle/pedestrian, transit, aviation and other transportation-related projects in the MetroPlan Orlando region (Orange, Osceola and Seminole Counties) that are programmed for funding over the next five years. This process begins in the summer of the previous year with the development of a Prioritized Project List (PPL). This document contains a list of unfunded highway, Transportation Systems Management and Operations, bicycle and pedestrian and transit projects that have been prioritized for funding and are described in more detail in the following section. This list of projects is scheduled to cover the period that follows the final fiscal year of the FY 2017/18 - 2021/22 TIP through the target year of MetroPlan Orlando's currently adopted Long Range Transportation Plan. Therefore, this PPL covers the FY 2022/23 through FY 2039/40 time period.

After this document is approved by the MetroPlan Orlando Board, it will be submitted to the Florida Department of Transportation (FDOT). FDOT will use the PPL to select projects for funding in their FY 2018/19 - 2022/23 Tentative Five Year Work Program based on the projects' priorities in the PPL. This Five Year Work Program will then be used by the MetroPlan Orlando staff in preparing the FY 2018/19 - 2022/23 TIP in the spring of 2018. The process will begin again in the summer of 2018 with the development of the FY 2023/24 - 2039/40 PPL. Once a project in the PPL has been fully funded through construction in the TIP, it is taken off the list. The projects remaining on the PPL can then be advanced to a higher priority, and new projects can eventually be added to the list. In addition, the ranking of a project on the PPL can be advanced more quickly if additional funds from local governments or other sources are applied to that project.

Project Categories

The categories of projects in the PPL are described as follows:

Highway Projects

In preparing the highway section of the FY 2022/23 - 2039/40 PPL, the MetroPlan Orlando Board and its subsidiary committees developed three separate lists of unfunded major highway projects that have been prioritized for funding based on their potential to help relieve traffic congestion in the area. These projects are considered to be cost feasible in MetroPlan Orlando's 2040 Long Range Transportation Plan (LRTP).

The first list, on page 8, includes major capacity improvements to I-4 that involve adding four managed toll lanes along with six general use lanes in the I-4 corridor. The second list includes projects <u>on</u> the state road system (pages 9 - 11) and the third list includes projects <u>off</u> the state road system (pages 12 - 14). The projects on both the second and third lists include traditional road widening projects as well as non-capacity multimodal Context Sensitive projects that utilize a combination of bicycle & pedestrian, transit and intersection improvements to improve traffic flow on constrained roadways without adding lanes.

Transportation Systems Management & Operations Projects

A list of Transportation Systems Management & Operations (TSMO) projects is also included in the PPL on pages 15 - 18. These are relatively low-cost projects that alleviate traffic congestion on existing roadways without adding capacity and utilize such methods as adding turn lanes at intersections, computerized traffic signal systems, dynamic message signs, etc. The TSMO category includes projects pertaining to incident management, Transportation Demand Management, and other related activities.

Bicycle & Pedestrian Projects

The list of bicycle and pedestrian projects in the PPL is shown on pages 19 - 23. These include local and regional trail projects that can be used by cyclists and pedestrians for recreational and/or commuting purposes, on-street bicycle lanes, sidewalk improvements, particularly for safety purposes around elementary schools, and other projects that will improve overall bicycle and pedestrian mobility.

Transit Projects

The list of transit projects shown in the PPL on pages 24 - 26 includes what are known as "premium transit" projects. These projects are defined by the Federal Transit Administration as "transit modes that provide higher comfort, capacity, speed and frequency than typical local bus operations or create a positive perception to users." Projects meeting this definition include commuter rail, light rail, bus rapid transit (BRT), streetcars, etc. The PPL transit section also includes ongoing federal formula transit projects pertaining to the fixed-route bus service operated by LYNX, the local transit provider. Fixed-route bus service is not considered to be premium transit.

MetroPlan Orlando has adopted a policy of using up to 30% of its state DDR funds for the operation of premium transit projects beginning in FY 2020/21. In order to qualify for the DDR funds, the projects must be identified as cost feasible in the 2040 LRTP, and must have gone through either an Alternatives Analysis or similar analysis to evaluate measures of effectiveness, costs and benefits with study results being incorporated in the LRTP. The transit projects in the PPL are divided into four categories and ranked separately based on the types of the projects and the status of the planning/feasibility studies for the projects. The four transit project categories include:

Category A: Projects identified as premium transit in the 2040 LRTP with adopted transit planning/feasibility studies; eligible for DDR operating funds

Category B: Projects requiring planning/feasibility studies; premium transit status and eligibility for DDR operating funds to be determined

Category C: Enhancements to LYNX's fixed route bus system; not premium transit and not eligible for DDR operating funds

Category D: Unranked ongoing federal formula transit projects; not premium transit and not eligible for DDR operating funds

Prioritization Methodology

The process of prioritizing the highway, bicycle and pedestrian and transit projects in the PPL is the responsibility of MetroPlan Orlando's Technical Advisory Committee (TAC). TSMO projects are prioritized by the TSMO Advisory Committee. These committees rank the projects based on such factors as the need for the projects in relieving traffic congestion and/or improving safety, the readiness of the projects for implementation, the cost and availability of funding for the projects, and the balance of funding equity among the three counties.

Once the draft PPL has been compiled, it is reviewed by the TAC and TSMO Advisory Committees as well as by the Community Advisory Committee (CAC) and the Municipal Advisory Committee (MAC). The PPL is then reviewed by the Regional Leadership Council (RLC), comprised of the officers of the four advisory committees and the MetroPlan Orlando Board, which makes its recommendation to the MetroPlan Orlando Board, and the Board gives final approval to the PPL before it is submitted to FDOT.

MetroPlan Orlando has created an online Project Application Tool (PAT) for TAC and TSMO representatives to use to streamline the information-gathering process for new projects being submitted for inclusion in the PPL. Once representatives complete the online application, the PAT creates a Priority Projects Programming Process (4P) application that can be submitted to FDOT. This is helpful in moving projects forward, since a PPL project must have the 4P application submitted to FDOT by the sponsoring jurisdiction in order for the project to be eligible for programming in FDOT's Five Year Work Program and the TIP once funding becomes available.

The PAT also compiles data inputs for each project and produces reports that can be used by TAC and TSMO representatives and by MetroPlan Orlando staff to review and evaluate projects as part of the prioritization process. These data inputs pertain to such factors as:

- Current and future volume/capacity ratios
- Annual average daily traffic (AADT) and truck volume
- Crash data (rate, intensity, density)
- Land use context (population and employment concentrations)
- Planning consistency (LRTP, comprehensive plans, etc.)
- Environmental sensitivity (wetlands and natural lands)
- Environmental justice (neighborhood demographics)
- Local funding contribution

It should be emphasized that the PAT does <u>not</u> automatically prioritize the projects in the PPL or dictate outcomes to decision makers on how projects should be ranked. As previously described, decisions on project prioritization are initially recommended by the TAC and TSMO committees, with input from the CAC, MAC and RLC, and are ultimately approved by the MetroPlan Orlando Board.

Estimated Funding Allocations

There are four categories of funds that the projects in the PPL are candidates for. The main funding category is the federal Surface Transportation Program funds, which are shown by the funding code SU. The SU funds are flexible and can be used for various types of surface transportation projects, including the highway, TSMO, bicycle and pedestrian and transit projects in the PPL.

Due to this flexibility, MetroPlan Orlando has a policy in place to divide the SU funds into percentages for these different types of projects. The policy for the SU funds in the FY 2022/23 - 2039/40 PPL is that these funds be allocated based on a percentage split of 32% for highway projects, 30% for transit projects, 21% for TSMO projects and 17% for bicycle and pedestrian projects. This percentage split is reevaluated each year.

The other three categories of funds include District Dedicated Revenue (DDR) funds, National Highway System (NHS) funds and Transportation Regional Incentive Program (TRIP) funds. DDR funds are state funds, of which up to 30% can be used for the operation of premium transit projects as described on page 3. The remaining DDR funds are combined with the SU funds for the highway projects in the PPL in order to advance these projects more quickly.

The NHS funds are federal funds primarily used for projects on the interstate highway system, so the I-4 projects in the PPL are candidates for these funds. TRIP funds are state funds provided for the purpose of improving growth management planning and increasing available funding for regionally significant transportation facilities in regional transportation areas. Under this program, FDOT will provide up to 50% of the total cost of selected regional transportation projects, with the balance coming from local match funds.

The funding allocations shown in the PPL are only for the first fiscal year of the document. Thus, the estimated SU, DDR, NHS and TRIP funding allocations shown below are for FY 2022/23. (These FY 2022/23 allocations were estimated by averaging the amounts of funding in these categories that were programmed during the previous five fiscal years. The actual allocations will vary from year to year.)

The SU funding percentage split, the funding allocations, and the prioritization methodology described above, will be subject to revision in developing future Prioritized Project Lists.

FY 2022/23 Funding Allocation Estimates

- Surface Transportation Program (SU) funds = Approx. \$30.1 million (Annual average of SU funds programmed from FY 2017/18 through 2021/22)
 - 32% of \$30.1 million for Highway Projects = \$9.6 million
 - 30% of \$30.1 million for Transit Projects = \$9.1 million
 - 21% of \$30.1 million for TSMO Projects = \$6.3 million
 - 17% of \$30.1 million for Bicycle & Pedestrian (Enhancement) Projects = \$5.1 million
- District Dedicated Revenue (DDR) funds = Approx. \$77.8 million (Annual average of DDR highway funds programmed from FY 2017/18 through 2021/22) up to 30% (\$23.3 million) to be used for the operation of premium transit projects beginning in FY 2020/21
- National Highway System (NHS) funds = Approx. \$183.3 million (Annual average of NHS funds programmed from FY 2017/18 through 2021/22)

• Transportation Regional Incentive Program (TRIP) funds = Approx. \$15.9 million (Annual average of TRIP funds programmed from FY 2017/18 through 2021/22)

Abbreviations and Acronyms

Funding Categories

DDR District Dedicated Revenue funds (State)

FTA Federal Transit Administration funds

NHS National Highway System funds (Federal) - used for interstate highway projects

SU Surface Transportation Program funds (Federal) - may be used for highway, transit, or enhancement

(bicycle/pedestrian, beautification, etc.) projects in urban areas of greater than 200,000 population

TALU Transportation Alternative funds (Federal) - used for bicycle and pedestrian projects

TRIP Transportation Regional Incentive Program funds (State) – used for regionally significant projects with a

minimum of 50% in local matching funds required

Project Phases

CST Construction

PD&E Project Development and Environmental Study

PE Preliminary Engineering (Design)

ROW Right-of-Way Acquisition

MetroPlan Orlando FY 2022/23 - 2039/40 Prioritized Project List Interstate Projects

Candidates for National Highway System (NH) Funds

Priority #/ FDOT Work Program #	Project Jurisdiction(s)	Project Name or Designation	From	То	Length (Miles)	Work Description	Latest Project Phase Funded	Project Phase(s) Remaining Unfunded	Estimated Remaining Cost (Present-Day)
1 / 2424848 & 4314561	Orange Co./ Osceola Co.	I-4	W of CR 532 (Polk/Osceola Line)	W of SR 528/Beachline Expy.	16.45	Ultimate Configuration for General Use & Managed Lanes	ROW 2017/18- 2021/22	CST	\$1,731,919,000
2 / 2425924	Seminole Co.	I-4	E of SR 434	Seminole/Volusia Co. Line	10.30	Ultimate Configuration for General Use & Managed Lanes	Partial ROW 2021/2	Remaining ROW/ CST	\$472,061,000
3	FDOT Dist. 5	I-4	Polk/Osceola Co. Line	Seminole/Volusia Co. Line		Construct Truck Rest Stops ⊕		PD&E/PE/ROW/ CST	to be determined
/ 4084642 ②	Volusia Co.	I-4	Seminole/Volusia Co. Line	SR 472 in Volusia Co.		Ultimate Configuration for General Use & Managed Lanes	PE 2016/17	ROW/CST	\$528,000,000
/ 2012103 ②	Polk Co.	I-4	W of US 27 in Polk Co.	W of CR 532 (Polk/Osceola Line)		Ultimate Configuration for General Use & Managed Lanes	PE 2016/17	ROW/CST	\$436,000,000

This project would involve providing truck rest stop areas with adequate capacity in suitable locations, either on I-4 or in close proximity to I-4 with convenient access. FDOT is currently conducting a study to identify potential locations for truck rest stop areas along I-4 throughout FDOT District 5 (Orange, Osceola, Seminole and Volusia Counties), and the study is scheduled to be completed in December 2017.

8

② Although they are outside the MetroPlan Orlando region, the I-4 Beyond the Ultimate projects from the Seminole/Volusia Co. line to SR 472 in Volusia County and from west of US 27 to the Polk/Osceola County Line in Polk County are included in MetroPlan Orlando's PPL for information purposes in order to show the entire length of the I-4 Beyond the Ultimate improvements.

DRAFT

MetroPlan Orlando

FY 2022/23 - 2039/40 Prioritized Project List

State Road System Projects

Candidates for Surface Transportation Program (SU), District Dedicated Revenue (DDR) &

Transportation Regional Incentive Program (TRIP) Funds

Project Priority #/ FDOT Work Program #	Project Jurisdiction(s)	Project Name or Designation	From	То	Length (Miles)	Work Description	Latest Project Phase Funded	Project Phase(s) Remaining Unfunded	Estimated Remaining Cost (Present-Day)
1a / 4379311	Seminole Co.	SR 434	at CR 427			Improve Intersection	Partial CST 2019/20	Remaining CST	\$10,000,000
1b / 4357771	Longwood	SR 434	Range Line Rd.	US 17/92	2.10	Context Sensitive Improvements®	Planning Study completed	PE/ROW/CST	\$14,000,000
2 / 2392038	Orange Co.	SR 50	Chuluota Rd.	SR 520	3.11	Widen to 6 Lanes	PE 2014/15	ROW/CST	\$22,300,000
3 / 4357331	Orange Co. Orange Co. Orlando	SR 527/Orange Ave. SR 527/Orange Ave. SR 527/Orange Ave.	SR 482/Sand Lake Rd. SR 15/Hoffner Ave. Pineloch Ave.	SR 15/Hoffner Ave. Pineloch Ave. Anderson St.	1.80 2.42 1.80	Context Sensitive Improvements Context Sensitive Improvements Context Sensitive Improvements	Planning Study completed Planning Study completed Planning Study completed	PE/CST PE/CST PE/CST	\$27,000,000 \$22,000,000 \$10,000,000
4 / 4357311	Orange Co.	SR 434/Alafaya Tr.	SR 50	McCulloch Rd.	3.00	Context Sensitive Improvements	PE underway	CST	to be determined
5 / 4084291	Winter Park	SR 15/600/US 17/92 &	Norfolk Ave.	Monroe St.	2.00	Construct medians/improve	PD&E re-evaluation	PE/ROW/CST	\$16,000,000
6 / 4407011	Seminole Co.	SR 434	SR 417	Mitchell Hammock Rd.	3.60	Widen to 4 Lanes	PE/Partial ROW 2020/21	Remaining ROW/ CST	to be determined
7 / 4184033	Osceola Co./ Kissimmee	John Young Pkwy.	Pleasant Hill Rd.	Portage St.	2.20	Widen to 6 Lanes & Flyover at Pleasant Hill Rd.	ROW 2020/21	CST	\$39,500,000
8 / 4371741 & 4371751	Orange Co./ Osceola Co.	SR 535 SR 535	US 192 SR 536/World Center Dr.	SR 536/World Center Dr. I-4	3.06 1.50	Widen to 6 Lanes Widen to 8 Lanes	PD&E 2019/20 PD&E 2019/20	PE/ROW/CST PE/ROW/CST	to be determined to be determined
9 / 4407201	Ocoee	SR 438/Silver Star Rd.	SR 429	Bluford Ave.	0.90	Context Sensitive Improvements	Planning Study 2017/18	PE/CST	to be determined
10	Alt. Springs	SR 436	I-4	US 17/92	3.00	Context Sensitive Improvements	PE 2016/17	CST	to be determined
	Alt. Springs	SR 436	Newburyport Ave.	CR 427/Ronald Reagan Blvd.	0.12	Intersection Improvements	Partial ROW 2016/17	Remaining ROW CST	\$2,000,000 \$1,600,000
	Seminole Co./ Casselberry	SR 436	US 17/92	Wilshire Dr.	1.00	Context Sensitive Improvements	Planning Study completed	PE/ROW/CST	to be determined
	Casselberry	SR 436	Orange/Seminole Co. Line	Wilshire Dr.	3.50	Context Sensitive Improvements		PD&E/PE/ ROW/CST	to be determined
	Orange Co./ Orlando	SR 436	Orlando International Airport	Orange/Seminole Co. Line	11.00	Context Sensitive Improvements (to include BRT)		PD&E/PE/ ROW/CST	to be determined

① Context Sensitive improvements are non-capacity projects designed to improve traffic flow on constrained roadways without adding lanes. These projects can include such improvements as bicycle & pedestrian facilities (bike lanes, wider sidewalks, etc.), transit improvements (bus rapid transit/BRT, designated transit lanes, bus bays and shelters, etc.) as well as minor intersection improvements, landscaping and drainage improvements that help improve traffic flow on existing roads without adding capacity.

DRAFI

MetroPlan Orlando

FY 2022/23 - 2039/40 Prioritized Project List

State Road System Projects

Candidates for Surface Transportation Program (SU), District Dedicated Revenue (DDR) &

Transportation Regional Incentive Program (TRIP) Funds

Project Priority #/ FDOT Work Program #	Project Jurisdiction(s)	Project Name or Designation	From	То	Length (Miles)	Work Description	Latest Project Phase Funded	Project Phase(s) Remaining Unfunded	Estimated Remaining Cost (Present-Day)
11	Longwood	US 17/92	Dog Track Rd.	Shepard Rd.	2.50	Context Sensitive Improvements		PE/CST	\$1,500,000 (PE)
12 / 4372001	Osceola Co.	US 17/92	Polk/Osceola Co. Line	1,900' W of Poinciana Blvd.	4.53	Widen to 4 Lanes	PD&E 2019/20	PE/ROW/CST	to be determined
13	Seminole Co.	SR 436	Maitland Ave. (CR 427) Weathersfield Ave.	Palm Springs Dr. Lynchfield Dr.	0.50 0.50	Add 4th Lane - Aux lane		PE/CST	\$3,250,000
14	Sanford	US 17/92	SR 417	SR 46/1st St.	2.80	Context Sensitive Improvements	Planning Study underway	PE/CST	\$1,500,000 (PE)
15	Orlando	SR 527/Orange Ave.	SR 50	Princeton St.	1.30	Context Sensitive Improvements		PE/CST	\$1,000,000 (PE)
16	Orange Co.	SR 15/Conway Rd.	at Gatlin Ave.			Add Turn Lanes		PD&E/PE/ ROW/CST	\$500,000 (PD&E/PE)
17 / 2402168	Seminole Co.	SR 46	SR 415	CR 426	7.50	Widen to 4 Lanes - Phase 2	PE 2021/22	ROW/CST	\$85,740,000
18	Orange Co.	SR 424/Edgewater Dr.	at SR 426/Fairbanks Ave.			Add Turn Lanes		PD&E/PE/ ROW/CST	\$500,000 (PD&E/PE)
19	Orange Co.	SR 500/US 441	at Piedmont Wekiva Rd.			Add Turn Lanes		PD&E/PE/ ROW/CST	\$500,000 (PD&E/PE)
20	Orange Co.	SR 551/Goldenrod Rd.	SR 408	SR 50	2.00	Context Sensitive Improvements		PE/CST	\$1,432,500 (PE)
21	Orange Co.	SR 424/Edgewater Dr.	at SR 423/Lee Rd.			Add Turn Lanes		PD&E/PE/ ROW/CST	\$500,000 (PD&E/PE)
22	Orange Co.	SR 426/Aloma Ave.	SR 436	Orange/Seminole Co. Line	1.50	Context Sensitive Improvements		PE/CST	\$1,185,000 (PE)
23	Orange Co.	SR 482/Sand Lake Rd.	SR 500/US 441	SR 527/Orange Ave.	2.30	Context Sensitive Improvements		PE/CST	\$1,695,000 (PE)
24	Orlando	SR 50	Bumby Ave.	Old Cheney Hwy.	1.90	Context Sensitive Improvements		PE/CST	\$1,500,000 (PE)
25	Orlando	SR 552/Curry Ford Rd.	Crystal Lake Dr.	SR 436	2.03	Context Sensitive Improvements		PE/CST	\$1,000,000 (PE)
26	Orange Co.	SR 423/Lee Rd.	at I-4			Add Turn Lanes		PD&E/PE/ ROW/CST	\$500,000 (PD&E/PE)
27	Orlando	SR 435/Kirkman Rd.	SR 482/Sand Lake Rd.	SR 50	7.00	Context Sensitive Improvements		PE/CST	\$500,000 (PE)
28	Alt. Springs	SR 434	Maitland Blvd.	SR 436	2.00	Context Sensitive Improvements		PE/CST	\$750,000 (PE)

Those projects that are candidates for state funds for only the PD&E and/or design (PE) phases have cost estimates available just for those phases. The full cost estimates for these projects will eventually also include the right-of-way (if applicable) and construction phases, and these full cost estimates will be shown on this list once they have been provided by the local jurisdictions. Once the full cost estimates for these projects have been provided, the projects may eventually be reprioritized in order to maximize funding equity among the three counties.

DRAFT

MetroPlan Orlando

FY 2022/23 - 2039/40 Prioritized Project List

State Road System Projects

Candidates for Surface Transportation Program (SU), District Dedicated Revenue (DDR) &

Transportation Regional Incentive Program (TRIP) Funds

Project Priority #/ FDOT Work Program #	Project Jurisdiction(s)	Project Name or Designation	From	То	Length (Miles)	Work Description	Latest Project Phase Funded	Project Phase(s) Remaining Unfunded	Estimated Remaining Cost (Present-Day)
29	Orange Co.	SR 500/US 441	at Plymouth Sorrento Rd.			Add Turn Lanes		PD&E/PE/ ROW/CST	\$500,000 (PD&E/PE)
30	Orlando	SR 50	N. Tampa Ave.	Hughey Ave.	1.40	Context Sensitive Improvements		PE/CST	\$750,000 (PE only)
31	Orlando	SR 500/US 441	SR 50	Clarcona-Ocoee Rd.	4.80	Convert roadway segment from rural to urban		PE/CST	\$750,000 (PE)
32	Orlando	SR 50	SR 435/Kirkman Rd.	N. Tampa Ave.	3.10	Context Sensitive Improvements		PE/CST	\$500,000 (PE)
33	Seminole Co.	SR 434	SR 436	Montgomery Rd	2.50	Widen to 6 Lanes		PD&E/PE/ ROW/CST	\$1,000,000 (PD&E)
34	Osceola Co.	SR 500/US 441	US 192	Osceola Pkwy.	2.25	Context Sensitive Improvements		PE/CST	\$1,000,000 (PE)
35	Osceola Co.	US 17/92	Poinciana Blvd.	Pleasant Hill Rd.	3.10	Context Sensitive Improvements	Planning Study underway	PE/CST	\$500,000 (PE)
36	Seminole Co.	SR 414/Maitland Blvd.	Bear Lake Rd.	Orange/Seminole Co. Line	2.20	Widen to 6 Lanes		PD&E/PE/ ROW/CST	\$1,300,000 (PD&E

11

MetroPlan Orlando FY 2021/22 - 2039/40 Prioritized Project List

Off-State Road System Projects

Candidates for Surface Transportation Program (SU) & Transportation Regional Incentive Program (TRIP) Funds

Project Priority #/ FDOT Work Program #	Project Jurisdiction(s)	Project Name or Designation	From	То	Length (Miles)	Work Description	Latest Project Phase Funded	Project Phase(s) Remaining Unfunded	Estimated Remaining Cost (Present-Day)
1	Orange Co.	North-South Rd. (Sunbridge Pkwy.)	Orange/Osceola Co. Line	Aeronautical Cir.		New Roadway		PE/ROW/CST	\$114,000,000
2	Oviedo	CR 419	Avenue B	Bishop Dr.	1.20	Widen to 4 Lanes - Phase 3	PD&E completed	PE/ROW/CST	\$16,000,000
3	Orange Co.	Boggy Creek Rd.	CR 530/Simmons Rd.	SR 417	1.50	Widen to 4 Lanes		ROW <u>CST</u> Total	\$5,600,000 \$9,500,000 \$15,100,000
4	Osceola Co.	Neptune Rd.	Partin Settlement Rd.	US 192/441	3.96	Widen to 4 Lanes		CST	\$59,180,000
5	Orange Co.	CR 438A/Kennedy Blvd.	SR 434/Forest City Rd.	Wymore Rd.	1.80	Widen to 4 Lanes		ROW <u>CST</u> Total	\$12,000,000 \$15,000,000 \$27,000,000
6 / 4374721	Kissimmee	Downtown Kissimmee Streetscape Phase 1	Broadway Ave. from Neg Sproule Ave. from Churc		0.42	Streetscape		PE/CST	\$3,708,000
4374721	Kissimmee	Downtown Kissimmee Streetscape - Phase 2	Dakin Ave Church S Monument Ave Churc		0.15	Streetscape		PE/CST	\$2,200,000
4374721	Kissimmee	Downtown Kissimmee Streetscape - Phase 3	Stewart Ave Church Darlington Ave Chur	•	0.20	Streetscape		PE/CST	\$2,200,000
7 / 4412751	Orlando	Edgewater Dr. Streetscape	Lakeview St.	Par St.	1.50	Streetscape & bicycle & pedestrian improvements		PE CST	\$1,000,000 \$4,000,000
8	Winter Springs	Michael Blake Blvd.	SR 434			Intersection Improvements		PE/CST	\$608,000
9	Orlando	President Barack Obama Pkwy. Phase 2	Metrowest Blvd.	Raleigh St.	0.80	New 4-Lane Divided Roadway		PE <u>CST</u> Total	\$1,895,000 <u>\$12,286,000</u> \$14,181,000
10	Osceola Co.	CR 530/Simpson Rd.	US 192	Fortune Rd.	1.25	Widen to 4 Lanes		ROW/CST	\$14,700,000
	Osceola Co.	CR 530/Simpson Rd.	Hilliard Isle Rd.	Osceola Pkwy. (Myers Rd.)	1.40	Widen to 4 Lanes		PD&E/PE/ ROW/CST	\$750,000 (PD&E)
11	Orlando	Econlockhatchee Tr.	Dowden Rd.	Curry Ford Rd.		Widen to 4 Lanes		PE <u>CST</u> Total	\$1,250,000 <u>\$14,600,000</u> \$15,850,000
12	Orlando	Virginia Dr.	SR 527/Orange Ave.	US 17/92/Mills Ave.	0.50	Context Sensitive Improvements	Planning Study completed	PE/CST	to be determined
13	Orlando	Virginia Dr./Forest Ave./Corrine Dr.	US 17/92/Millis Ave.	Bennett Rd.	2.10	Context Sensitive Improvements	Planning Study underway	PE/CST	to be determined

DRAFT MetroPlan Orlando FY 2021/22 - 2039/40 Prioritized Project List

Off-State Road System Projects

Candidates for Surface Transportation Program (SU) & Transportation Regional Incentive Program (TRIP) Funds

Project Priority #/ FDOT Work Program #	Project Jurisdiction(s)	Project Name or Designation	From	То	Length (Miles)	Work Description	Latest Project Phase Funded	Project Phase(s) Remaining Unfunded	Estimated Remaining Cost (Present-Day)
14	Osceola Co.	Shady Lane	Partin Settlement Rd.	US 192	0.55	Widen to 5 Lanes		ROW/CST	\$16,900,000
15	Oviedo	Mitchell Hammock Rd.	SR 426	Lockwood Blvd.	0.50	Intersection improvements		PE/ROW/CST	\$2,500,000
16	Orange Co.	Hamlin Rd. Extension	New Independence Pkwy.	Tiny Rd.		New 4-Lane Road		PE/ROW/CST	\$8,000,000
17	Lake Mary	Rinehart Rd.	W Lake Mary Blvd.	CR 46A	2.08	Widen to 6 Lanes		PE/CST	\$10,000,000
18	Orlando	Boggy Creek Rd.	SR 417	Jetport Dr.	6.90	Widen to 4 Lanes		ROW <u>PE/CST</u> Total	\$20,000,000 <u>\$42,700,000</u> \$62,700,000
19	Seminole Co.	CR 46A	Orange Blvd.	Cherry Laurel Dr.	1.07	Widen to 6 Lanes		PE/CST	\$10,000,000
20	Orlando	Robinson St.	Rosalind Ave.	Maguire Blvd.	1.89	Context Sensitive Improvements		PE/CST	\$1,000,000 (PE)
21	Orlando	President Barack Obama Pkwy. Phase 3	Raleigh St.	Old Winter Garden Rd.	1.10	New 4-Lane Divided Roadway		PE <u>CST</u> Total	\$2,606,000 <u>\$16,895,000</u> \$19,501,000
22	Orlando	Innovation Way North/ Dowden Rd. Extension	SR 417	SR 528 Interchange	3.20	New 4-Lane Roadway		CST	\$34,170,000
23	Seminole Co.	New Oxford Rd.	US 17/92 at Prairie Lake Dr.	SR 436 at Oxford Rd.	0.70	Reconstruction & Extension		PE/ROW/CST	\$11,814,218
24	Osceola Co.	CR 527/Orange Ave.	Osceola Pkwy.	Orange/Osceola Co. Line	0.54	Widen to 4 Lanes		PD&E/PE/ CST	\$500,000 (PD&E)
25	Osceola Co.	CR 534/Hickory Tree Rd.	Hunting Lodge Rd.	US 192	5.10	Widen to 4 Lanes		PD&E/PE/ ROW/CST	\$750,000 (PD&E)
26	Orange Co.	CR 527/Orange Ave.	Orange/Osceola Co. Line	Florida's Turnpike Bridge	0.69	Widen to 4 Lanes		PD&E/PE/ ROW/CST	\$400,000 (PD&E)
27 / 4318072	Seminole Co.	Goldsboro Community Gateway	SR 46	Persimmon Ave./8th St.	0.52	New Access Road into Goldsboro Community		ROW/CST	to be determined
28 / 4411491	Winter Garden	Dillard St.	SR 50	Plant St.	1.00	4 Lanes to 2 Lanes/Bike Lane/ Widen Sidewalks/Landscaping/ Roundabouts		PE/ROW/CST	\$13,100,000
29	Kissimmee	Columbia Ave. Complete Streets	N. Hoagland Blvd.	Dyer Blvd.	0.55	Bicycle & Pedestrian Improvements		PE CST	\$39,572 \$221,603

13

DRAFT

MetroPlan Orlando FY 2021/22 - 2039/40 Prioritized Project List

Off-State Road System Projects

Candidates for Surface Transportation Program (SU) & Transportation Regional Incentive Program (TRIP) Funds

Project Priority #/ FDOT Work Program #	Project Jurisdiction(s)	Project Name or Designation	From	То	Length (Miles)	Work Description	Latest Project Phase Funded	Project Phase(s) Remaining Unfunded	Estimated Remaining Cost (Present-Day)
30	Orlando	W. Gore St. Corridor Study	S. Rio Grande Ave.	Delaney Ave.	1.61	Road Diet/Complete Street Corridor Study		Planning Development	\$300,000

FY 2022/23 - 2039/40 Prioritized Project List

Transportation Systems Management & Operations Projects Candidates for Surface Transportation Program (SU) Funds

Project Priority #/ FDOT Work Program #	Jurisdiction	Project Name or Designation	From	То	Length (Miles)	Work Description	Latest Project Phase Funded	Project Phase(s) Remaining Unfunded	Estimated Remaining Cost (Present-Day)
Φ	Orange Co. Osceola Co. Seminole Co.	Traffic Signal Coordination	Regionwide			Coordinate traffic signal timing on various corridors	PE underway	CST	\$750,000
1	Orlando	CCTV Expansion Phase 1				Instal CCTV at 28 Intersections		CST	\$168,000
2 / 4412281	Seminole Co.	Airport Blvd.	W of US 17/92	E of US 17/92		Operational Improvements		PE ROW CST	\$150,000 \$75,000 \$1,050,000
3	Orlando	SR 50/Colonial Dr.	Primrose Ave.	Old Cheney Hwy.		Video Detection Upgrade - 1		CST	\$210,000
4	Osceola Co.	Osceola County ATMS Phase 4	throughout Osceola County			Expansion of ATMS		PE CST	\$220,000 \$2,263,700
5 / 4412041	Osceola Co.	Poinciana Blvd.	at Siesta Lago Blvd.			Mast Arm Traffic Signal		CST	\$250,000
6	Orange Co.	Orange County ATMS Phase 4	throughout Orange County			Expansion of ATMS		Design/Build	\$3,691,000
7 / 4412211	Seminole Co.	Seminole County ATMS	throughout Seminole County			Expansion of ATMS		Design/Build	\$3,119,000
8	Orlando	CCTV Replacement Phase 1				Replace CCTV at 15 Intersections		CST	\$60,000
9	Orlando	CCTV Expansion Phase 2				Instal CCTV at 31 Intersections		CST	\$194,000
10	Orlando	Kirkman Rd.	Conroy Rd.	Old Winter Garden Rd.		Replace Fiber Optic Cable		CST	\$70,000
11	Orlando	SR 50/Colonial Dr.	Pete Parish Blvd.	Springdale Dr.		Video Detection Upgrade - 3		CST	\$280,000
12	Orlando	CCTV Expansion Phase 3				Instal CCTV at 29 Intersections		CST	\$174,000
13	Orlando	Cyber Lock System				Install Cyber Locks in Traffic Signals & Communication Hub Cabinets		CST	\$122,800
14	Orlando	Hiawassee Rd.	Mardell Ct.	Kirkman Rd. & Metrowest Blvd.		Replace Fiber Optic Cable		CST	\$100,000
15	Orlando	SR 50/Colonial Dr.	Paramore Ave.	Coy Dr.		Video Detection Upgrade - 2		CST	\$280,000
16	Osceola Co.	County Adaptive Travel Time System	Various Corridors			ITS Adaptive System Equipment		PE CST	\$100,000 \$1,000,000
17	Kissimmee	City of Kissimmee ATMS Phase 1				15 ATMS traffic signals		CST	\$2,000,000
18	Orange Co.	Sadler Rd.	at US 441			Improve intersection		CST	\$360,000

The traffic signal coordination project is a high-priority project that will need to be funded in the near future. The TAC recommended including this project at the top of the TSMO list without a priority number since this is an ongoing project from year to year.

FY 2022/23 - 2039/40 Prioritized Project List

Transportation Systems Management & Operations Projects Candidates for Surface Transportation Program (SU) Funds

Project Priority #/ FDOT Work Program #	Project Jurisdiction(s)	Project Name or Designation	From	То	Length (Miles)	Work Description	Latest Project Phase Funded	Project Phase(s) Remaining Unfunded	Estimated Remaining Cost (Present-Day)
19	Orange Co.	Texas Ave.	at Rio Grande Ave.			Improve intersection		CST	\$960,000
20	Orange Co.	Woodbury Rd.	at Waterford Lakes Pkwy.			Improve intersection		PE CST	\$75,000 \$150,000
21	Orange Co.	Woodbury Rd.	at Golfway Blvd.			Improve intersection		PE CST	\$200,000 \$480,000
22	Orange Co.	Woodbury Rd.	at SR 50			Improve intersection		PE CST	\$150,000 \$360,000
23	Orange Co.	Sand Lake Rd.	at Sandpoint Blvd.			Improve intersection		PE	\$150,000
24	Orange Co.	Turkey Lake Rd.	at Vineland Rd.			Improve intersection		PE CST	\$150,000 \$500,000
25	Seminole Co.	SR 436	at Montgomery Rd.			Exten EB dual left turn lanes		PE CST	\$100,000 \$400,000
26	Seminole Co.	Dike Rd.	at Lake Howell HS			Additional turn lanes		PE CST	\$100,000 \$400,000
27	Seminole Co.	SR 419	at US 17/92			Additional turn lanes		PE CST	\$150,000 \$650,000
28	Orange Co.	University Blvd.	at Dean Rd.			Improve intersection		PE ROW CST	\$400,000 \$250,000 \$1,500,000
29	Orange Co.	SR 438/Silver Star Rd.	at Hiawassee Rd.			Improve intersection		PE CST	\$250,000 to be determined
30	Orange Co.	SR 438/Silver Star Rd.	at Pine Hills Rd.			Improve intersection		PE CST	\$250,000 to be determined
31	Orlando	Fiber Optic Extension Dowden Rd.	at Narcoossee Rd.			Extend RCSS to Randal Park, SR 417, Innovation Way		CST	\$250,000
32	Kissimee	ATMS Phase 2				Expansion of ATMS		CST	\$1,800,000
33	Osceola Co.	Osceola Pkwy.	at US 441			Add lanes/Improve intersections		PE CST	\$134,600 \$1,650,000

FY 2022/23 - 2039/40 Prioritized Project List

Transportation Systems Management & Operations Projects

Candidates for Surface	e Transportation Program (SU) Funds

Project Priority #/ FDOT Work Program #	Project Jurisdiction(s)	Project Name or Designation	From	То	Length (Miles)	Work Description	Latest Project Phase Funded	Project Phase(s) Remaining Unfunded	Estimated Remaining Cost (Present-Day)
				Unranked New TSMO I	Projects				
	Orange Co.	Rouse Rd.	at University Blvd.			Improve intersection		PE CST	\$150,000 \$200,000
	Orange Co.	Town Center Blvd.	at Town Loop Blvd.			Improve intersection		PE CST	\$150,000 \$300,000
	Orange Co.	Winter Garden Vineland Rd.	at Lake Sheen Reserve Blvd.			Improve intersection		PE CST	\$180,000 \$320,000
	Orange Co.	Orange Ave.	at Sand Lake Rd.			Improve intersection		PE/CST	to be determined
	Orange Co.	Lakeview Rd.	at US 441			Improve intersection		PE/CST	to be determined
	Winter Park	Fairbanks Ave.	Harper St.	Ward Ave.		Extend Left Turn Lane		PE/CST	to be determined
	Casselberry	Casselton Rd.	at SR 436			Operational Improvements		PE CST	\$30,000 \$220,000
	Orlando	Pedestrian Traffic Signals	throughout City of Orlando			ADA Traffic Signal System		PE/CST	to be determined
	Casselberry	Carmel Cir.	at SR 436			Operational Improvements		PE CST	\$30,000 \$220,000
	Orlando	CCTV Replacement Phase 2				Replace CCTV at 15 Intersections		CST	\$92,100
	Orlando	CCTV Replacement Phase 3				Replace CCTV at 15 Intersections		CST	\$92,100
	Osceola Co.	Pleasant Hill Rd.	Eagle Lake Rd./Oak Point Blvd.			Mast Arm Traffic Signal		CST	\$340,232
	Osceola Co.	Osceola Pkwy.	Coralwood Cir./Plumwood Cir.			Mast Arm Traffic Signal		CST	\$358,567
	Osceola Co.	Thacker Ave.	East-West Loop Driveways			Mast Arm Traffic Signal		CST	\$364,005
	Osceola Co.	Simpson Rd.	Royal Palm Dr.			Improve intersection		PE CST	\$55,155 \$510,000
	Orlando	SR 436	Frontage Rd./TG Lee Blvd.			Replace Fiber Optic Cable		CST	\$100,000
	Orlando	Dowden Rd.	Lake District Ln./ Randal Park Blvd.			Install Fiber Optic Cable		PE CST	\$25,000 \$200,000
	Orange Co.	Curry Ford Rd.	at Econlockhatchee Tr.			Improve intersection		PE CST	to be determined
	Orange Co.	Tiny Rd.	at Tilden Rd.			Additional turn lanes		PE CST	\$375,000 \$1,550,000

FY 2022/23 - 2039/40 Prioritized Project List

Transportation Systems Management & Operations Projects

Candidates for Surface Transportation Program (SU) Funds

Project Priority #/ FDOT Work Program #	Project Jurisdiction(s)	Project Name or Designation	From	То	Length (Miles)	Work Description	Latest Project Phase Funded	Project Phase(s) Remaining Unfunded	Estimated Remaining Cost (Present-Day)		
	Unranked New TSMO Projects										
	Orange Co.	Wyndham Lakes Blvd.	at Atherton Dr.			Improve Roundabout		PE CST	\$50,000 \$110,000		
	Seminole Co.	LaserLux G7 Retroreflectometer				Mobile Devise to Evaluate Pavement Reflectivity		Purchase	\$83,200		

DRAFT MetroPlan Orlando

FY 2022/23 - 2039/40 Prioritized Project List

Bicycle and Pedestrian Projects

Candidates for Surface Transportation Program (SU) & Transportation Alternative (TALU) Funds

Project Priority #/ FDOT Work Program #	Project Type	Project Sponsor	Project Name or Designation	From	То	Length (Miles)	Work Description	Latest Project Phase Funded	Project Phase(s) Remaining Unfunded	Estimated Remaining Cost (Present-Day)
				Projects to clo	se gaps in the Coast-to-Coas	t Trail				
•	RST	Orange Co.	Pine Hills Trail Phase 3	Clarcona-Ocoee Rd.	Orange/Seminole Co. Line	3.00	Shared Use Path		PE/ROW/CST	\$9,948,000
•	RST	Orange Co.	Clarcona-Ocoee Trail	Pine Hills Trail	Hiawassee Rd.	1.50	Shared Use Path	Partial CST 2020/21	PE/ROW/CST	\$4,371,600
				Sc	hool Mobility Projects®					
1	Schl. Mobil.	Osceola Co.	Buenaventura Blvd. Safe Routes to School	Sidewalks along north side of Buenaventura Blvd.			Sidewalk		PE/CST	\$244,448
2	Schl. Mobil.	Maitland	Tuscarora Tr.	Temple Tr.	Brookside Rd.	0.60	Sidewalk		CST	\$197,500
				Regionally Significant T	rail & Pedestrian & Bicycle M	obility Pro	pjects			
1 a	RST	Orange Co.	Shingle Creek Trail Phase 3c	Town Loop Blvd.	Taft-Vineland Rd.		Shared Use Path		PE/CST	\$4,000,000
1b	RST	Osceola Co.	Shingle Creek Trail Phase 2a South	Lancaster Loop			Shared Use Path	PE 2016/17	ROW/CST	\$3,300,000
			Shingle Creek Trail Phase 2b South	Yates Connector			Shared Use Path	PE 2016/17	ROW/CST	\$7,800,000
			Shingle Creek Trail Phase 2c North	Osceola Pkwy.			Shared Use Path	PE 2016/17	ROW/CST	\$8,000,000
			Shingle Creek Trail Phase 2d North	Bridge over Osceola Pkwy.			Shared Use Path	PE 2016/17	ROW/CST	\$10,500,000
1c	RST	Orange Co.	Shingle Creek Trail Phase 3b	Orange/Osceola Co. Line	Town Loop Blvd.	2.00	Shared Use Path	PE completed	ROW/CST	\$4,000,000
2	RST	Sanford	Riverwalk Phase 3	French Ave.	C-15/Monroe Rd.	2.35	Shared Use Path	CST 2017/18 (pending TIP amendmer	 nt after 7/1/17)	
3 / 4379321	P&B Mobil.	Kissimmee	Central Ave. Bike & Ped Project	Martin Luther King Blvd.	Donegan Ave.	1.50	Complete Streets Project	Study 2015/16	PE/CST	\$3,000,000
4	RST	Orange Co.	Little Econ Trail Phase 3	Forsyth Rd.	SR 436	1.07	Shared Use Path with overpass at SR 436		PE/CST	\$5,175,000

The Pine Hills Trail Phase 3 and Clarcona-Ocoee Trail projects will help close the gaps in the Coast-to-Coast Trail system within the MetroPlan Orlando area. As a result, MetroPlan Orlando considers these to be high-priority projects, and has placed these projects at the top of the bicycle & pedestrian section of the PPL without priority numbers, since they are candidates for special funding that could become available and will not be competing for SU funds with the other projects on the list.

② MetroPlan Orlando's policy for School Mobility projects is that 20% of the share of Surface Transportation Program (SU) funds for bicycle & pedestrian projects and Transportation Alternative (TALU) funds be set aside each year for these projects. The TAC has recommended that the School Mobility projects be ranked separately since there is a specific federal funding category for these projects. The statewide and district-wide TALU funds are directed toward regionally significant trail projects.

DRAFT

MetroPlan Orlando

FY 2022/23 - 2039/40 Prioritized Project List

Bicycle and Pedestrian Projects

Candidates for Surface Transportation Program (SU) & Transportation Alternative (TALU) Funds

Project Priority #/ FDOT Work Program #	Project Type	Project Sponsor	Project Name or Designation	From	То	Length (Miles)	Work Description	Latest Project Phase Funded	Project Phase(s) Remaining Unfunded	Estimated Remaining Cost (Present-Day)
5 / 4388281	P&B Mobil.	Oviedo	Pine Ave. Sidewalks			0.60	Sidewalks connecting streets & Cross Seminole Trail		PE/CST	\$308,466
6	P&B Mobil.	Orange Co.	Orange Blossom Trail Pedestrian Enhancement Phase 2b	Church St.	SR 50	0.90	Upgrade sidewalks; remove impediments; correct ADA violations		PE/CST	\$2,500,000
7	P&B Mobil.	Winter Springs	Town Center Sidewalks			0.93	Connector paths & sidewalks along various streets in Winter Springs Town Center		PE/CST	\$292,363
8	P&B Mobil.	Casselberry	US 17/92 to Sunset Connector			0.20	Shared Use Path	PE 2016/17 (local)	CST	\$300,000
9	P&B Mobil.	Winter Springs	North Village Connectivity			1.40	Sidewalks along various streets in Winter Springs		PE/CST	\$296,204
10	P&B Mobil.	Casselberry	Southcot Dr. Sidewalk	Sunset Dr.	Triplet Lake Dr.	0.25	Sidewalk & shared lane markings	PE 2016/17 (local)	CST	\$300,000
11	P&B Mobil.	Oviedo	Lake Jessup Ave. Sidewalks	Mitchell Hammock Rd.	Artesia St.	2.00	Sidewalks		PE/CST	\$193,000
12	P&B Mobil.	Kissimmee	Downtown Kissimmee Path Connector	US 192	Martin Luther King Blvd.	0.45	Shared Use Path		PE/CST	\$147,500
13 / 4411631	P&B Mobil.	Orlando	Downtown Orlando Bicycle Study	Community Redevelopment Area of Downtown Orlando			Planning Study for bicyclist accommodation		Study	\$200,000
14	P&B Mobil.	St. Cloud	St. Cloud Sidewalks	along Delaware Ave., Vermont Ave. & Columbia Ave.		1.45	Sidewalks		PE/CST	\$294,073
15	P&B Mobil.	Longwood	Longwood East Pedestrian Corridors Segments 2, 3 & 4	on Church Ave. & Grant St.		1.20	Widen substandard sidewalks		PE/CST	\$380,000
16	P&B Mobil.	Longwood	Longwood South Pedestrian Corridors Segments 1 & 4	on Church Ave. & Warren Ave.		1.00	Widen substandard sidewalks		PE/CST	\$270,000
17	P&B Mobil.	Orlando	Orlando Southeast Trail	Medical City Area		1.40	Shared Use Path		PE/CST	\$3,000,000

DRAFT MetroPlan Orlando

FY 2022/23 - 2039/40 Prioritized Project List

Bicycle and Pedestrian Projects

Candidates for Surface Transportation Program (SU) & Transportation Alternative (TALU) Funds

Project Priority #/ FDOT Work Program #	Project Type	Project Sponsor	Project Name or Designation	From	То	Length (Miles)	Work Description	Latest Project Phase Funded	Project Phase(s) Remaining Unfunded	Estimated Remaining Cost (Present-Day)		
18	RST	Orange Co.	West Orange Trail Phase 4	Rock Springs Rd./ Welch Rd. Intersection	Kelly Park & Wekiva Springs State Park	6.80	Shared Use Path		PE/CST	\$4,000,000		
19	P&B Mobil.	Casselberry	Sunset Dr. Livable Streets Improvement	Button Rd.	Oxford Rd.	1.10	Widen substandard sidewalk & add shared lane markings		PE/CST	\$1,704,555		
20	RST	Seminole Co.	Lake Monroe Loop	along Mellonville	Ave. & Celery Rd.	3.60	Shared Use Path		PE/CST	\$3,000,000		
21 / 4390761	P&B Mobil.	Orlando	Shingle Creek Trail Connector	along Metrowest E	Blvd. & Kirkman Rd.	0.74	Shared Use Path	CST 2018/19 (pending TIP amendmen	 nt after 7/1/17)	-		
22	P&B Mobil.	Longwood	Cross Seminole Trail Connector	_	imocuan Way to Church rch Ave. to SR 427	1.68	Shared Use Path & Shared Lane Markings		PE/CST	\$300,000		
23	P&B Mobil.	Kissimmee	Emory Canal Trail South	John Young Pkwy.	Shingle Creek Trail	0.40	Shared Use Path		PE/CST	\$200,000		
24	P&B Mobil.	St. Cloud	17th St.	Canoe Creek Rd.	Missouri Ave.	0.20	Sidewalk		PE/CST	\$62,694		
25	P&B Mobil.	Casselberry	Quail Pond Circle Connectivity	- I	petween Sunset Drive & Lake rd Park		Shared Use Path	PE 2016/17 (local)	CST	\$287,000		
26	P&B Mobil.	Kissimmee	Emory Canal Trail North	Mabbette St. US 192	John Young Pkwy. Mabbette St.	1.89	Shared Use Path Bicycle Boulevard		PE/CST	\$580,200		
27	RST	Osceola Co.	Kissimmee-St. Cloud Connector	•	Il from Neptune Rd. e Shore Blvd.	1.39	Shared Use Path		PE/CST	\$703,570		
28 / 4390661	RST	Orlando	Fill Gaps in Orlando Urban Trail	from Magnolia Ave. to Park Lake St. at Orange Ave. & from South St. to Orlando Health SunRail stop		S		1.28	Shared Use Path		PE/CST	\$4,000,000
29	P&B Mobil.	Orlando	Citywide Pedestrian Safety Crossing Improvements	High-Emphasis Crosswalks along S. Orange Ave. & Michigan St.					Crosswalks		PE/CST	\$300,000
30	P&B Mobil.	Kissimmee	Toho-Valencia Trail Phase 2	on US 192 from Mill Slough to Valencia Community College			Shared Use Path		PE/CST	\$295,038		
31	P&B Mobil.	Longwood	Longwood South Pedestrian Corridors Segment 3	on Church Ave. & Rangeline Rd. from Transmission Line to E.E. Williamson Rd.			Widen substandard sidewalks		PE/CST	\$220,000		

June 2017 21

MetroPlan Orlando

FY 2022/23 - 2039/40 Prioritized Project List

Bicycle and Pedestrian Projects

Candidates for Surface Transportation Program (SU) & Transportation Alternative (TALU) Funds

Project Priority #/ FDOT Work Program #	Project Type	Project Sponsor	Project Name or Designation	From	То	Length (Miles)	Work Description	Latest Project Phase Funded	Project Phase(s) Remaining Unfunded	Estimated Remaining Cost (Present-Day)
32	RST	Osceola Co.	Fortune/Lakeshore Trail		eshore Blvd. from US 192 to ia Blvd.		Shared Use Path	PE 2015/16	CST	\$2,808,000
33	RST	Orange Co.	Pine Hills Trail Phase 2	Silver Star Rd.	Clarcona-Ocoee Rd.		Shared Use Path	-	PE/CST	\$1,591,942
34 / 4412301	RST	Orlando	East/West Trail Connector	Bruton Blvd.	Inglewood Elementary		Shared Use Path		PE/CST	\$2,500,000
35	P&B Mobil.	Osceola Co.	Buenaventura Blvd.	S of Osceola Pkwy.	S of Trotter Cir. North/ Florida Pkwy. North	0.72	Bicycle & Pedestrian Improvements	PE underway	CST	\$1,950,000
36	P&B Mobil.	Seminole Co.	Cross Seminole Trail Overpass Pedestrian Connections	at US 17/92			Staircases & Sidewalk		CST	\$200,000
37	P&B Mobil.	Winter Park	Church Trail	Lakemont Ave.	Perth Ln.	0.24	Shared Use Path		CST	\$92,423
38 / 4412741	RST	Orange Co.	Lake Apopka Connector Trail	Lake Apopka Loop Trail	West Orange Trail	4.80	Shared Use Path		PE CST	\$509,666 \$2,548,332
39 / 4412021	P&B Mobil.	Orlando	SW Orlando Bicycle/Pedestrian Study	SR 408	Sand Lake Rd.		Improve Safety & Multimodal Connectivity		Planning Development	\$300,000
40	P&B Mobil.	Casselberry	Central Casselberry Connectivity Improvements	Hibiscus Rd at SR 436	Marigold Rd. at S. Winter Park Dr.	1.02	Shared Use Path		CST	\$1,536,800
41	P&B Mobil.	Kissimmee	Carroll St. Bicycle/Pedestrian Improvement Plan	Donegan Ave.	Thacker Ave.	1.50	Shared Use Path		PE CST	\$76,853 \$384,265
42	P&B Mobil.	Alt. Springs	Altamonte Springs East-West Trail Connector	Seminole Wekiva Trail at Sanlando Park	Altamonte Springs SunRail Station	3.10	Shared Use Path	_	CST	\$4,000,000
43	P&B Mobil.	Kissimmee	Toho Valencia Trail Bridge	US 192	South side of US 192	0.13	Shared Use Path Bridge		PE	\$290,190
44	RST	Orange Co.	Horizons West Trail	Horizons West Regional Park/Tiny Rd.	West Orange Park/ Windermere Rd.	7.44	Shared Use Path		PE	\$1,142,627
45	P&B Mobil.	Orlando	Bike Share	International Dr.	Downtown Orlando		Expand Existing Bike Share System		CST	\$1,500,000
46	P&B Mobil.	Osceola Co.	NeoCity Trail Loop	Neptune Rd.	US 192	3.80	Shared Use Path/Sidewalk		CST	\$1,187,300

June 2017

DRAFT MetroPlan Orlando

FY 2022/23 - 2039/40 Prioritized Project List

Bicycle and Pedestrian Projects

Candidates for Surface Transportation Program (SU) & Transportation Alternative (TALU) Funds

Project Priority #/ FDOT Work Program #	Project Type	Project Sponsor	Project Name or Designation	From	То	Length (Miles)	Work Description	Latest Project Phase Funded	Project Phase(s) Remaining Unfunded	Estimated Remaining Cost (Present-Day)
				Unranked E	Bicycle and Pedestrian Projec	cts				
0	P&B Mobil.	Orlando	I-4 Pedestrian Bridge	New Hampshire St.	Ivanhoe Blvd.	0.30	Pedestrian Bridge across		PE/CST	To be
			& Ivanhoe Gateway				Lake Ivanhoe next to I-4			determined

① The I-4 pedestrian bridge project is unranked since the City of Orlando is requesting funding for the project other than SU funds.

June 2017 23

MetroPlan Orlando

FY 2022/23 - 2039/40 Prioritized Project List

Transit Projects

Candidates for Surface Transportation Program (SU) Funds

Project Priority #/ FDOT Work Program #	Project Description	Estimated Remaining Cost (Present-Day)	Funding Sources	Responsible Agency	Consistent with Transit Development Plan?	DDR Eligible?	Comments
				Premium Transit		ı	
1 / 4292152	SunRail Phase 3 Project Development Design Construction	TBD TBD \$225,000,000	FTA/FDOT/Local	FDOT	Yes	Yes	Rail connection from the SunRail Main Line south of the Sand Lake Road station to OIA. Project development underway. Design funded in FY 20161/7.
2 / 4292151	OIA Bus Rapid Transit ① Project Development Design Construction	\$3,000,000 \$24,000,000 \$200,000,000	FTA/FDOT/Local	LYNX/Orange Co.	Yes	TBD	BRT from Orlando International Airport to the Convention Center. PD&E funded in FY 2017/18.
3 / 4069302	US 192 Bus Rapid Transit Design Construction	\$15,600,000 \$120,000,000	FTA/FDOT/Local	LYNX/Osceola	Yes	Yes	BRT on US 192 from US 27 to US 441. Project development funded in FY 2017/18.
4	SR 50 Bus Rapid Transit Project Development Phase Design Construction	\$540,000 \$4,320,000 \$36,000,000	FTA, FDOT, LF	LYNX	Yes	Yes	BRT on SR 50 from Powers Drive to Goldenrod Rd & Express Bus system from Downtown Orlando to UCF. Alternative Analysis with a selected LPA was adopted in March 2015.
5	Downtown Orlando Bus Rapid Transit Project Development Phase Design Construction	\$480,000 \$3,520,000 \$32,000,000	FTA/FDOT/Local	LYNX	Yes	Yes	North/South expansion of the LYMMO system in downtown Orlando. LPA adopted in 2012.
6	ITS Enhanced Transit [®] Capital & Operations	TBD	FDOT/Local/Private	Altamonte Springs Casselberry Longwood Maitland	Yes	TBD	Capital & operation of expansion of ITS enhanced transit service within the 4-city service area.
		Cat	egory B: Projects Requ	ıiring Transit Plann	ing/Feasibility Studie	es	
1	SR 436 Corridor Premium Transit/Complete Streets Feasibility Study	\$1,250,000	FDOT/Local	LYNX/FDOT	Yes	TBD	Feasibility study of potential forms of mobility (ie. BRT, LRT, etc.) in the SR 436 corridor from SR 434 to Orlando International Airport.
2	Innovation Way Corridor Feasibility Study	TBD	FDOT/FTA/Local/Private	FDOT	Yes	TBD	Corridor Study of the proposed leg of an enhanced transit system from International Drive to the Innovation Way/Lake Nona/Medical City/Osceola Co. NE District corridor.15.

Note: The transit projects in the new PPL have been divided into four categories and ranked separately based on their status. The 13 prioritized transit projects are in Categories A through C, with those projects in Category A being premium transit projects eligible for DDR operating funds. The ongoing federal formula transit projects are in Category D and are unranked.

The Locally Preferred Alternative (LPA) for the OIA Bus Rapid Transit project has not been adopted.

² Planning studies for the ITS Enhanced Transit project were completed in previous years. This project is included under Category A as a premium transit project pending further clarification by the sponsoring municipalities on the specific operational characteristics of the project.

MetroPlan Orlando FY 2022/23 - 2039/40 Prioritized Project List

Transit Projects Candidates for Surface Transportation Program (SU) Funds

Project Priority #/ FDOT Work Program #	Project Description	Estimated Remaining Cost (Present-Day)	Funding Sources	Responsible Agency	Consistent with Transit Development Plan?	DDR Eligible?	Comments
3	I-Drive Area Fixed Transit Circulator System Study	TBD	FTA/Local/ Private	Orange Co.	Yes	TBD	Study to evaluate potential technologies that can be utilized in implementing a circulator transportation system in the vicinity of the Orange Co. Convention Center.
4	International Drive Area Intermodal Station	\$15,000,000	FTA/FDOT/Local	Orange Co.	Yes	No	Design and construction of an intermodal station at International Drive and Canadian Court on property owned by Orange Co.
			Category C: Enhan	cements to Existi	ng LYNX System		
1	Kissimmee Transit Circulator Capital Cost	TBD	FDOT/Local	Kissimmee	Yes	No	Local bus circulator connecting major employment centers to Downtown Kissimmee and SunRail.
2	Bus Expansion Operational COA Enhancements	\$51,500,000	FTA/FDOT/Local	LYNX	Yes	No	Capital funds for additional vehicles to improve fixed route transit services as determined by the LYNX Comprehensive Operational Analysis.
3	Corridor Express Service	\$1,600,000	FTA/FDOT/Local	LYNX	Yes	No	Expanded bus service along major corridors in the region. The corridors to be determined by LYNX Comprehensive Operations Analysis.
			Category D: Unranked Fe	ederal Formula Fu	unded Transit Projects		
	Operating Assistance	\$1,000,000 \$478,000 \$9,038,000 \$127,300,000	FTA Sec.5307 DU Sec. 5311 DS/Local/OSR	LYNX	Yes	No	Fixed Route operating and ADA cost. Includes SunRail feeder service.
	Capital Cost of Contracting	\$2,000,000	FTA Sec. 5307	LYNX	Yes	No	Federal assistance for the capital costs of contracting with private providers for demand-response and PickUpLine service.
	Seniors/Individuals with Disabilities Program	\$1,500,000 \$500,000	FTA Sec. 5310 FDOT/Local	LYNX	Yes	No	Enhanced mobility projects for the special needs of transit dependent populations beyond traditional public transportation and ADA complementary paratransit services.
	Purchase Transit Coaches	\$11,992,000 \$6,538,000 \$4,366,000	FTA Sec. 5307/5339 XU/Local	LYNX	Yes	No	New buses for replacement of retired buses and service expansion. Includes 60-foot buses.
	Purchase Commuter Vans	\$1,068,000 \$267,000	FTA Sec. 5307/5339 Local	LYNX	Yes	No	New vans for replacement of retired vans and service expansion.
	Facility Improvements/Equipment	\$2,000,000 \$500,000	FTA/Local	LYNX	Yes	No	Capital expenditures for upgrades to operating and administrative facilities. This includes the cost of depreciation of vehicles and maintenance facilities provided by private contractors for public transportation service during the contract period.

June 2017

DRAFT MetroPlan Orlando FY 2022/23 - 2039/40 Prioritized Project List

Transit Projects Candidates for Surface Transportation Program (SU) Funds

Project Priority #/ FDOT Work Program #	Project Description	Estimated Remaining Cost (Present-Day)	Funding Sources	Responsible Agency	Consistent with Transit Development Plan?	DDR Eligible?	Comments
	Associated Capital Maintenance	\$13,000,000	FTA, FDOT, Local	LYNX	Yes	No	Associated support equipment needed to service and maintain the bus
	and Support Equipment	\$3,250,000					fleet.
	Passenger Amenities	\$2,000,000	FTA/Local/Private	LYNX	Yes	No	Shelters, signs, benches, trash receptacles and kiosks throughout the region.
	SunRail Essential Buses (27)	\$11,039,000	FTA/FDOT/Local	LYNX	Yes	No	Commuter buses essential to support access to SunRail (within 3 miles of SunRail stations). These are replacement buses needed beyond what will be funded by SunRail.
	Marketing & Consumer Information	\$500,000	FTA Sec. 5307 Local/Private	LYNX	Yes	No	Expanded customer information and marketing of transit services.
	Intelligent Transportation Systems/Customer Information Systems/Travel Planning	\$3,250,000	FTA/FDOT/Local/Private	LYNX	Yes	No	Continued implementation of capital equipment and software to support and implement new ITS initiatives.
	Transit Centers/Super Stops	\$1,650,000 \$413,000	FTA 5307/5339 FDOT, LF	LYNX	Yes	No	Facilities to accommodate cross town bus routes and connection points for local and regional service.
	Third Operating Base Design, Construction, & Equipment Phases	\$12,000,000 \$3,000,000	FTA Sec. 5339 Local	LYNX	Yes	No	Costs related to construction of satellite operating and maintenance base in the southern part of LYNX's service area.
	Fourth Operating Base Design, Construction, & Equipment Phases	\$12,000,000 \$3,000,000	FTA Sec. 5339 Local	LYNX	Yes	No	Costs related to construction of satellite operating and maintenance base in the northern part of LYNX's service area.
	Livable/Sustainable Development Support	\$500,000	FTA Sec. 5309	LYNX	Yes	No	Facility and customer enhancements and innovative services customized to address activity center needs. Projects to be determined.

June 2017



Board Action Fact Sheet

Meeting Date: July 12, 2017

Agenda Item: TBD

Roll Call Vote: No

Action Requested: Approval of revisions to the Community Advisory Committee bylaws,

which will then be ratified by the MetroPlan Orlando Board on July 12

Reason: The committee bylaws are reviewed every other year

Summary/Key Information: On May 24, 2017, the CAC Bylaws Review Subcommittee met to

discuss revisions to the CAC bylaws. Some changes are minor, including formatting adjustments or wording changes for clarity. There are several recommendations that are more substantive, including:

Page 4, Section 4-D Removal From Office:

 Section 4-D-2a: The Bylaws Subcommittee is recommending a stricter attendance policy. Currently, a member receives a letter after three consecutive absences to encourage better attendance. The new subcommittee recommendation is for members to be removed after three consecutive absences. They would receive an attendance notification from MetroPlan Orlando staff after two consecutive absences.

- Section 4-D-2b: New wording has been added to bylaws for all MetroPlan Orlando advisory committees to outline a process for removing members for cause. This type of process previously was not detailed in the bylaws.
- Page 7, Section 10-A: The subcommittee recommends that bylaws be reviewed every five years instead of every other year as currently stated. In either case, the bylaws can always be reviewed at any time if the committee deems necessary.

MetroPlan Budget Impact: None

Local Funding Impact: None

Committee Action: CAC: to be determined

Staff Recommendation: Recommends approval

Supporting Information: CAC bylaws with recommended revisions noted



COMMUNITY ADVISORY COMMITTEE BYLAWS

Section 1. Authority, Creation

In accordance with Federal and State law requiring that transportation planning must be comprehensive, cooperative and continuing in nature and provide for private citizen input, an advisory committee known as the "MetroPlan Orlando Community Advisory Committee (CAC)" is hereby created.

Section 2. Definition

For the purpose of these Bylaws, the term "the committee" shall mean the MetroPlan Orlando Community Advisory Committee.

For the purposes of these bylaws, the term "stakeholders" shall mean the residents, eitizensvisitors, bicycle and pedestrian community, transportation system, transit users. This includes representation from user advocacy groups and those representing the underserved and disadvantaged (see section 4-A-2).

For the purposes of these bylaws, the term "multimodal" shall mean various transportation options such as bicycle, pedestrian, roadway, and transit (including buses and passenger rail).

Section 3. Purpose

The purpose of the committee shall be to involve the stakeholders of the <u>Central Florida</u> area in the transportation planning process by (1) assessing reaction to planning proposals (2) providing comment to MetroPlan Orlando with respect to the concerns of various segments of the population in regard to various transportation needs, as well as (3) recommend and advise on roadway, bicycle, pedestrian, <u>freight</u>, and transit issues.

It is the mission of the committee to:

- A. Advise MetroPlan Orlando on public opinion related to transportation issues from a diverse range of perspectives.
- B. Address stakeholder interests related to all modes of transportation (including, but not limited to private motor vehicles, bicycling, walking, freight, and transit) so that proper study and evaluation of transportation needs shall result in a safe, balanced and multimodal transportation system plan.
- C. Provide an effective, stakeholders' review of the preliminary findings and recommendations of MetroPlan Orlando's plans, studies and issues.

- D. Participate in the amendment process to the Long Range Transportation Plan by providing commentingut.
- E. Assist in other missions/functions as deemed desirable by MetroPlan Orlando, including member appointments to ad hoc subcommittees that may be formed from time to time for the purpose of specifically addressing roadways, bicycle, pedestrian, and/or transitrelated issues.
- F. Committee meetings shall be publicly noticed in accordance with guidelines in the organization's Public Involvement Plan.

Section 4. Membership, Appointments, Terms of Office, Vacancies, Removal from Office

A. Membership

The 31 member committee shall consist of representatives from Orange, Seminole, and Osceola counties. Fifteen (15) shall be geographic seats appointed at-large from the jurisdictions as indicated below, and sixteen (16) shall be appointed by the MetroPlan Orlando Board:

1. Geographic Appointees

Orange County	3 seats
Osceola County	3 seats
Seminole County	3 seats
Orange County municipalities	2 seats
Osceola County municipalities	2 seats
Seminole County municipalities	2 seats

Municipal appointments shall be from the two largest municipalities in each county as determined by the most recent University of Florida or U.S. Census population figures, whichever is most recent.

All geographic appointees shall reside in and be appointed by their respective county or municipality. In selecting new members for appointment, the appointing jurisdiction should consider the personal qualifications of the individuals as lay people in the community, outside the transportation industry, and should strive to include ethnic, social, and economic diversity. MetroPlan Orlando supports diversity and encourages jurisdictions to consider the makeup of their communities when appointing representatives.

2. MetroPlan Orlando Board Appointees

Multimodal Advocates 10 seats Underserved 3 seats

Transportation Disadvantaged 2 seats (disabled or elderly)

Business Community 1 seat

MetroPlan Orlando Board appointees must apply for membership through a process established by MetroPlan Orlando. The Community Advisory Committee shall review

the applications and make recommendations to the MetroPlan Orlando Board for approval.

3. In addition, a representative from LYNX, and Florida Department of Transportation District Five, shall serve as a non-voting advisors.

Alternate members may be appointed by the appointing authority as necessary. These alternates will serve in the absence of the primary member and have the same right to vote and comment on agenda items. Designated alternates shall not be elected officials and must also be lay persons outside of the transportation industry. Each alternate designated by a county or municipality shall also reside within the geographic boundaries of that city or county so as to be familiar with the general citizenry's needs and desires of that city or county.

Neither voting members of the committee nor their alternate members shall be elected officials.

All members (designated or alternate) shall avoid any professional conflict of interest. and prevent the appearance of undue influence. Any committee member who becomes aware of any type of conflict or attempt to influence shall make it known to the staff liaison and either excuse himself/herself from the proceedings, or file a conflict of interest form into the record.

From time to time, committee meetings may be held at various locations throughout the region to encourage wider public involvement.

B. Appointments, Terms of Office

- 1. Representatives shall assume their responsibilities as of the next committee meeting after their appointment.
- 2. The term of office for a committee member in good standing will be for a period of four (4) years. At the discretion of the appointing authority, a member in good standing can be reappointed to a succeeding term(s).
- 3. Should a member resign or cease to be a member for any reason before the expiration of his/her term, a successor will be appointed by the designating authority.

C. Membership Vacancies, Replacement Process

- The committee should maintain its <u>continuity-continuing nature</u> by reporting the vacancies on the membership roster to the appointing authority as soon as possible after the vacancy occurs. The supporting MetroPlan Orlando staff person will maintain a continuing oral and written dialog with the appointing authority until the vacancy is filled.
- 2. Each nominee suggested for a vacant geographic position shall reside within the jurisdictional boundaries of that city or county so as to be familiar with the general citizenry's needs and desires of that city or county.
- 3. The Chairperson shall, in coordination with the supporting MetroPlan Orlando staffperson, be responsible for the proper management of the committee. Problems

arising out of filling vacancies will be resolved between the appointing authority and MetroPlan Orlando.

3.4. The Chairperson shall, in coordination with the supporting MetroPlan Orlando staff person, be responsible for the proper management of the committee.

D. Removal From Office

- 1. Each member is expected to demonstrate interest in the committee's activities through the member's or a designated alternate's participation in the scheduled meetings.
- 2. If a member has three (3) consecutive absences from the meetings or has missed a majority of meetings during the year, the supporting MetroPlan Orlando staff person shall notify the appointing authority and said member in writing in an effort to ensure full participation in the committee.
- 3. Staff may recommend removal of members with excessive absences to the MetroPlan Orlando Board or appointing authority.
- 1. Members serve in an advisory capacity, as volunteers, without compensation, and at the pleasure of the MetroPlan Orlando Board and the applicable appointing authority.

2. Grounds for Removal

- a. Removal for excessive absenteeism
 - i. Each member is expected to demonstrate interest in the committee's activities through the member's or a designated alternate's participation in the scheduled meetings.
 - ii. If a member has two (2) consecutive absences from the meetings.

 MetroPlan Orlando staff shall notify the appointing authority and said member in writing in an effort to ensure full participation in the committee.
 - iii. Members with three (3) consecutive absences will be recommended for removal to the MetroPlan Orlando Board and appointing authority.

b. Removal for cause

- i. A member may be removed for cause for:
 - a) Any conduct by a member, which in the opinion of MetroPlan
 Orlando, is inappropriate or unsuitable and which adversely
 affects, lowers, or destroys the respect or confidence of
 MetroPlan Orlando in the ability of the member to perform his
 or her duties as a member of the committee, or conduct which
 brings disrepute or discredit to the committee or to MetroPlan
 Orlando:
 - b) Violation of any provision of an applicable statute, county, or city code of ethics governing the conduct of officials;
 - c) Malfeasance, misfeasance, neglect of duty, or inability to perform his or her official duties; or
 - d) Conviction of a felony.

- ii. Staff may recommend the removal of a member for cause to the MetroPlan Orlando Board and applicable appointing authority.
- 3. Procedure for Removal. Removal of a member may be effected by majority vote of the MetroPlan Orlando Board.

Section 5. Officers, Terms of Office

A. The last regular monthly meeting of the year shall be known as the Annual Meeting of the committee, and shall be for the purpose of electing new officers and conducting such other business as may come before the members. The Community Advisory Committee shall elect from its membership the following officers, with the following responsibilities:

1. Chairperson

- a. Preside at all Committee meetings.
- b. Sign any documents authorized by the Committee.
- c. Serve as ex-officio member of all subcommittees that may be formed for specific purpose and/or appoint another committee member to do so.
- d. Form and appoint subcommittees and subcommittee chairpersons according to the needs of the committee.
- e. Represent the committee on the MetroPlan Orlando Board, Regional Leadership Council, and at community functions.

2. Vice-Chairperson

- a. Preside at all Committee meetings in the absence of the Chairperson.
- b. Represent the committee on the Regional Leadership Council.
- c. Exercise all other duties and responsibilities of the Chairperson in his/her absence. These functions shall be performed not longer than the next annual election of the Chairperson.
- B. Each officer so elected shall serve for one (1) year or until said officer is re-elected or a successor is elected, except that the Chairperson's term of office shall be limited to two (2) consecutive one (1) year terms and said officer shall not be eligible again until two (2) additional years have elapsed, nor shall said officer be succeeded by an officer from the same county or jurisdiction within.
- C. Newly elected officers shall be declared installed following their election, and shall assume the duties of the office at the conclusion of the Annual Meeting.
- D. Should the Chairperson resign from committee service, the Vice-Chairperson will assume the position of Chairperson. A new Vice-Chairperson will be elected at the next regularly scheduled meeting.
- E. The successors will fill the unexpired terms and be eligible for reelection to full terms as stated in Section 5, Paragraph B above.

Section 6. Rules of Procedure

- A. The committee shall meet according to the approved annual schedule, and at such other times as the Chairperson or the Committee may determine necessary. A monthly meeting may be waived by the Chairperson but two consecutive meetings may not be waived. Business to have been conducted at the waived meeting shall be considered at the next successive monthly meeting. Special meetings may be called by the Chairperson as necessary to deal with immediate issues.
- B. Committee members or their designated alternates must be present to cast a vote. A quorum shall consist of the majority of those members entitled to vote. Any business transacted by the Committee must be approved by not less than a majority of votes cast. Business shall be transacted only at regular or called meetings and shall be duly recorded in the minutes thereof. The minutes of the Committee's proceedings and official actions shall be public record.
- C. Voting shall be by voice, but a member shall have an individual vote recorded in the minutes if said member so desires. A roll call vote shall be held upon request or as required. All questions or procedures shall be governed by the most current edition of "Robert's Rules of Order," unless superseded by law.
- D. Meeting agendas shall include two public comment periods, one at the beginning of the meeting for action items and again at the end of the meeting for general comments. Public requests for committee action or recommendation shall be placed on the agenda as a scheduled business item.

Section 7. General Policy

- A. MetroPlan Orlando consists of five (5) committees, including the Board;
 - 1. MetroPlan Orlando Board
 - 2. Community Advisory Committee
 - 3. Municipal Advisory Committee
 - 4. Technical Advisory Committee
 - 5. Transportation Systems Management & Operations Committee
- B. All Committees and studies shall follow the intent and further the Mission Statement adopted by the MetroPlan Orlando Board, which is as follows:

To provide leadership in transportation planning by engaging the public and fostering effective partnerships.

C. All committees shall maintain a broad perspective covering the range of all modes of transportation and associated facilities (including, but not limited to, roadways, bicycle and pedestrian facilities, safety, and transit) in all recommended planning work programs so that proper study and evaluation of transportation needs shall result in a multimodal transportation system plan, balanced with respect to areawide needs and properly related to areawide comprehensive plans, goals and objectives.

- D. Reports, studies, plans, programs and databases shall be approved or endorsed by the MetroPlan Orlando Board after review and recommendation by the Community AdvisoryStakeholders Committee and such other committees as may be interested or affected.
- D.E. A recommendation may be noted as officially adopted by the committee and placed into effect <u>immediately</u> without waiting for the minutes of the previous meeting to be officially approved at the next committee meeting.

Section 8. Procedures for Amending Adopted Studies, Plan, or Programs

- A. The procedures for amending the Orlando Urban Area Long Range Transportation Plan, the Transportation Improvement Program, and the Urban Boundary are established in the MetroPlan Orlando Board Rule 35I-1.009 which is incorporated by reference herein.
- B. The Community Advisory Committee shall review the proposed change and shall recommend approval or disapproval to the MetroPlan Orlando Board.
- C. The MetroPlan Orlando Board shall have final approval or disapproval disposition action of the requested change or changes.

Section 9. Ad hoc Subcommittees or Task Force

- A. Ad hoc subcommittees or task forces may be appointed by the Chairman to address specific issues or investigate and report on specific subject areas of interest to the Community Advisory Committee including, but not limited to the following:
 - 1. Nominating Subcommittee
 - 2. Bylaws Review Subcommittee
 - 3. Membership Application Review Subcommittee
- B. Each ad hoc subcommittee may appoint a chairman who will report the subcommittee's findings to the Community Advisory Committee. In the absence of a chairman, a temporary chairman shall be appointed by the subcommittee in accordance with Robert's Rules of Order.
- C. Each meeting shall be recorded and if requested, minutes of a meeting shall be provided.

Section 10. Bylaws Review and Amendment

A. A bylaws review subcommittee shall review these bylaws <u>every five years</u> at least every other year on odd numbered years or as may be deemed necessary. These bylaws can be amended at any regular meeting of the CAC by voting members or appointed alternates (provided there is a quorum) if the proposed amendment has been submitted in writing to the members with proper notification of the meeting.

- B. These Bylaws may be altered, amended, or added to by vote of the committee provided that:
 - 1. Notice of the proposed changes shall normally contain a full statement of the proposed amendments.
 - 2. The proposed amendment(s) is/are placed on the agenda for the next scheduled meeting following such presentation.
 - 3. The proposed written changes shall be forwarded to all CAC members at least five (5) business days prior to the meeting at which a vote will be held.
 - 4. CAC members may propose relevant changes from the floor to any proposed amendment under consideration on the agenda.
 - 5. The CAC adopts the proposed amendment(s) by a majority vote of the members present at the CAC meeting.

Approved by the MetroPlan Orlando Board on July 8, 2015

Effective January 1, 2016

Reviewed May 24, 2017 (bylaws amendments to be considered for action by CAC on June 28, 2017)

Current PD&E Projects in MetroPlan Orlando Area

FM#	Project Name	County	Agency PM	Consultant	Class of Action	LDCA Anticipated	Design Funded FY	Design Funded Amount	Design Status	ROW Funded FY	ROW Funded Amount	Construction Funded FY	Construction Funded Amount
433693-1	Poinciana Parkway Southport Connector	Osceola	Amy Sirmans	Inwood	TBD	Sep-20	Not funded	NA		Not funded	NA	Not funded	NA
433693-2	Poinciana Parkway (I-4 Connector)	Osceola	Amy Sirmans	CH2MHill	TBD	Sep-20	Not funded	NA		Not funded	NA	Not funded	NA
432100-1	I-4 Beyond the Ultimate	Osceola/ Orange	Beata Stys- Palasz	НМТВ	EA / FONSI Reeval & EIS	Jul-17							
_	Part of PD&E Segment 1 - West of CR 532 to East of SR 522 (Osceola Pkwy)		Beata Stys- Palasz	AECOM	EA / FONSI Reeval	Jul-17	FY 2015 FY 2016 FY 2017	\$2.8M \$8.7M \$3.9M	Working toward 60%		FY 18-22	Not funded	NA
_	Part of PD&E Segment 1 - E of SR 522 (Osceola Pkwy) to West of SR 528	_	Beata Stys- Palasz	AECOM	EA / FONSI Reeval	Jul-17	FY 2015 FY 2016	\$2.1M \$10.7M	Working toward 60%		FY 18-22	Not funded	NA
	PD&E Segment 2 - West of SR 528 to West of SR 435 (Kirkman Rd)	Orange	Beata Stys- Palasz	SCH2	EIS	Jul-17	FY 2015 FY 2016	\$1.0M \$5.1M	Working toward 60%		FY 17-21	FY 20	Construction Phase Candidate
	PD&E Segment 3 - East of SR 434 to east of US 17-92	Seminole	Beata Stys- Palasz	WSP	EIS	Jul-17	FY 2015 FY 2016	\$1.4M \$8.1M	Working toward 60%	ROW Phase Candidate	FY 22-25	Not funded	NA
240216-4	SR 46 from SR 415 to CR 426 (LAP - Oversight)	Seminole	Mary McGehee	URS	Type II CE	May-22	Not funded	Design Phase Not Funded		Not funded	NA	Not funded	NA
433204-1	Carroll Street (JPA - Oversight) from John Young Parkway to Michigan Avenue	Osceola	Colleen Jarrell (in house	Kimley Horn	Type II CE	Nov-16	FY 2016	\$2,250,000	Working toward 30%	FY 2018	\$6.7M	Not funded	NA
408429-2	US 17-92 (Orange Avenue)	Orange	Amir Asgaranik/ Collen Jarrell	VHB/HNTB	Type II CE	TBD	TBD	TBD		TBD	TBD	TBD	TBD
438030-1	PD&E - Widen Beachline East (SR 528) from SR 520 to East of Industry Road	Orange & Brevard	Rax Jung	CH2M Hill	SEIR	Jul-18	Not funded	Not funded		Not funded	NA	Not funded	NA
438547-1	PD&E - Orlando South Ultimate Interchange @ SR 528 (MP 4) and SR 91 (MP 254)	Orange	Rax Jung	Hardesty and Hanover	SEIR	Mar-19	Not funded	NA		Not funded	NA	Not funded	NA
	PD&E for Eastern Extension of SR 408 to SR 520	Orange	Glenn Pressimone	Metric Engineering	SEIR	Dec-17	FY 2017 (15% Line & Grade) Full Design not funded	\$3.2M (15% Line & Grade); Full Design Not Funded		Not funded	NA	Not funded	NA

Upcoming PD&E Projects in MetroPlan Orlando Area

FM#	Project Name	County	PD&E Funded FY	PD&E Funded Amount	Anticipated Class of Action
437200-1	US 17/92 from Polk County Line to 1,900' West of Poinciana Blvd	Osceola	2020	\$1,000,000	SEIR
437174-1 & 437175-1	SR 535 from US 192 to I-4	Osceola & Orange	2020	\$550,000 \$1,400,000	
440314-1	Colonial Parkway from Woodbury Rd. to SR 520 (New Facility)	Orange	2018	\$4,000,000	SEIR
440315-1	Colonial Parkway from SR 520 to SR 528 (New Facility)	Orange	2022	\$2,000,000	SEIR



RICK SCOTT GOVERNOR 719 South Woodland Boulevard DeLand, Florida 32720 MIKE DEW SECRETARY

June 14, 2017

Mr. Harold W. Barley Executive Director MetroPlan Orlando MPO 250 South Orange Avenue Suite 200 Orlando, Florida 32801

RE: Fourth Quarter Variance Report (April 2017 – June 2017)

Dear Mr. Barley:

This letter is in reference to a request made by MetroPlan Orlando Metropolitan Planning Organization (MPO) regarding the fourth quarter variance report for the period of April 2017 through June 2017. This quarter's variance report compares the July 1, 2016 adopted work program with changes made to the adopted work program in the fourth quarter of Fiscal Year 2016/2017. The project listed below includes a cost increase that is equal to or greater than the minimum parameters set by MetroPlan Orlando.

SEMINOLE COUNTY

FM# 240200-2 — State Road 429/State Road 46 (Wekiva Parkway) from East of Wekiva River Road to Orange Boulevard — New Road Construction Project

7/1/16 Adopted Phase Cost: Construction Utility Phase = \$8,325,000 (FY 2016/17)

Revised Phase Cost: Construction Utility Phase = \$18,902,568 (FY 2016/17)

Phase Cost Increase: Construction Utility Phase = (127%)

Reason for Cost Increase

Florida Power & Light cost updates. Original estimates were done in July 2015.

Impact of Phase Cost Increase

The cost increase has no impact on the work program.

As always, we appreciate all the opportunities that we get to work with MetroPlan Orlando staff and if you should have any additional questions or concerns please do not hesitate to contact me at 386-943-5427.

Sincerely,

Kellie Smith

Government Liaison Administrator

cc: Gary Huttmann, Deputy Executive Director, MetroPlan Orlando Keith Caskey, Manager of Planning Services, MetroPlan Orlando

	5	5.14%	43739	17.38%	238,54 %	57.5%		\	16.65	3,76				000	15.96		10 m	Result
PAGE 1 VARPHASE 1-X	DIFFERENCE	444,505	298,371	35,624	1,560	75,000			6,154,111	000	4	99	13,660,916	2,267,542		564,774	4,328,144 37,745,849 1,105,534	4442,93
H V	21 06/14/2017 TENTATIVE PHASE AMOUNT	9,007,657	980,618	915,964	5,154,000		13,840	389,686	43,118,3946,683,351	64,584	(8)	3,673	33,318,624	3,295,840	51,79	10,317,634	,678,14 ,430,07	1,259,934
	2017 THROUGH 202 07/01/2016 TENTATIVE PH PHASE AMOUNT ST YR YR PI	8,563,152 2A 20 20 E	682,247 4A 17 17 C	780,340 4A 17 17 E	,785,9	1,000,000 4A 17 17 E	125 4A 12 2	16,791 47 12 17 E	36,964,283 2A 21 21 E 4,589,549 2G 21 21 E	0,0	7,652-48 13-17	683, 836 2A 12 27	19,657,548 2A 17 17 E	24,138,780 2G 21 21 E 3,017,348 2G 21 21 E	17,124 2A 20 20	1,196,571 4A 17 17 E	350,000 2A 17 17 E 63,684,229 2G 18 18 E 7,960,527 2G 18 18 E	2.56 3.000 4h 17 17 B
A R I A N C E	E PH C T T S T T T T T T T T T T T T T T T T	24 EDGEWATER 52 2A 20 20 E	LINE TO BEAC 56 2A 17 17 E LINE TO BEAC 62 2A 17 17 E	E 52 2A 17 17 E	(I-4) 4 (I-4) 5	ARK	12	1	00 00	OF B 62 4A 1	18	AIRE 94 23 17 17	RECER TABSEN 94 25 IN 17 E	LAKE 52 2A 21 21 LAKE 62 2A 21 21	ARCON 52 2	/ 60 00 1	REC 32 2A 1 REC 52 2A 1 REC 62 2A 1	ORANGE AVE 32 2A 17 17 B ORANGE AVE 52 2A 19 19 B
.32.26 (CALCULATED) 6	C IS PROJE	1 03 SR 434 FOREST CITY FROM SR 424 EDGE	7 02 WIDEN TPK FROM OSCEOLA CNTY LINE TO 7 02 WIDEN TPK FROM OSCEOLA CNTY LINE TO	03 SR 535 AT INTE	1 03 SR 414 (MAITLAND BLVD) FROM SR 400 1 03 SR 414 (MAITLAND BLVD) FROM SR 400	SHINGLE CREEK TRAIL - DESTI	4324022 05 090 I C3 8R500/US411 FROM CR437 (ORANGE FVR)	1 03 GR 527 LORANGE AVEL FROM 8 OF LAKE	100	1 03 US 441 FROM S OF TAFT 1 03 US 441 FROM S OF TAFT	05 090 1 03 SR 438 FROM W OF SR 50 TO N OF OLD	1 1	6	7 02	1 13 ORANGE COUNTY	7 02 ORLANDO	030 9 02 TURNPIKE MAINLINE AT 1-4 (M) 030 9 02 TURNPIKE MAINLINE AT 1-4 (M) 030 9 02 TURNPIKE MAINLINE AT 1-4 (M)	010 1 03 SR 527/SR 426/ORANGE AVENUE 010 1 03 SR 527/SR 426/ORANGE AVENUE
06/14/2017 07.3 BUDGETED 1,3,6	COST INCR	2394221 05 014	TP K 4114061 08 090	NUM 4230291 05 090 7	210 4242171 05 010	4302256 05 070 5 16		- /		MUR 4344241 05 090	4344251	4353770 DE	02	TPK 4357841 08 014	DUUR 4364351 05 010	4371562 08 090 080	4371662 08 030 4371662 08 030	DUMP 4373701 05 010

720 - Reported 2nd Quarter 730 - Reported 3rd Quarter 730 - Reported 3rd Quarter 730 - Reported 3rd Quarter 100 - 100 Dat West Requirements

	<u> </u>	Kesu r	0	-	i	0 28.57%	1	231.44 %	37:490	mah	1 1	h	9 8			m				
PAGE 2 VARPHASE 1-X	DIFFERENCE	672,307	129,701	530,574	500	110	97,08	1,159,940 29,000 88,526 108,000 8,374	69,200	13,203	26-923	96,77	261,32	NI I	1,133,70	305 87				
	1 2021 06/14/2017 TENTATIVE PHASE AMOUNT	3,850,874	939,701	1,920,574	67,32	00,00		1,659,940 270,000 148,526 650,000	254,200	4.6	200	中山	423,443	21,81	1,871,423	Lette-146-1				
TRANSPORTATION ====================================	2017 THROUGE /2016 PH ATIVE PH AMOUNT ST YR YR	3,178,567 2A 19 19 E	\$,362,044 2A 18 18 E 362,550 2A 18 18 E	1,390,000 4A 17 E	3,820 4A 17 17	0,000 4A 17 1	355,000 4A 17 17 E 553,858 2A 19 19 E	500,000 4A 17 17 B 241,000 2A 19 19 B 60,000 2A 19 19 B 542,000 2A 19 19 B 137,500 2A 19 19 B	185,000 4A 17 17 B	101 48 17 17 E	55,077 28 19 19 E	2	152 423 48717 17 E	2,000,000 2A 17 77 B	787,723 2A 20 20 E	5,073 2A 17 112				
IDA DEPARTMENT OF TRANS V A R I A N C E R E P CONTY	PH PH ST YR YR	TRI-N OF JO 32	TRAIL-E OF 32 2A 17 17 TRAIL-E OF 52 2A 18 18 TRAIL-E OF 62 2A 18 18	OF SR 482 TO 32 2A 17 17 E	IT 38 2A 17 17	H 54 2A 17 17	S OF SR48 32 2A 17 17 8 OF SR48 52 2A 19 29	OM SR 408 TO S 32 2A 17 17 E OM SR 408 TO S 4B 2A 19 19 E OM SR 408 TO S 41 2A 19 19 E OM SR 408 TO S 43 2A 19 19 E OM SR 408 TO S 45 2A 19 19 E	MAINLINE IN ORAN 22 2A 17 17 E	COUNTWIDE BURRI DI 4A 17 17 E	WE TAXILLANE R 94 2	REHABILITATE 94	TREMASTICINATION 28 28 77 17	AT SR 22 24 (7 17	T SR91/SR429 INT 62 2A 20 20 E	SERVI			ureneuts	
06/14/2017 07.32.26 (CALCULATED) BUDGETED 1,3,6	INCREASES INO ED STA C TS PROJECT DESCRIPTION	1000	1 05 010 7 03 SR 500/U 08 010 7 03 SR 500/U 05 010 7 03 SR 500/U	11 DE 010 1 03 SR 435/KIRKMAN ROAD FROM N OF 010 1 03 SR 435/KIRKMAN ROAD FROM N OF	05 010 5 16	05 005 2 01 I-4 DOWNTOWN IMPROVEMENTS	05 040 1 03 SR600/SR500/US441/US17-92	5341 05 010 1 03 SR 551 (GOLDENROD ROAD) FROM 05 010 1 03 SR 551 (GOLDENROD ROAD) FROM 05 010 1 03 SR 551 (GOLDENROD ROAD) FROM 05 010 1 03 SR 551 (GOLDENROD ROAD) FROM 05 010 1 03 SR 551 (GOLDENROD ROAD) FROM 05 010 1 03 SR 551 (GOLDENROD ROAD) FROM	3 08 010 7 02 SAFETY IMPROVEMENTS TPK	010 13 NAPURAL DISASTER ORANGE 010 4 13 NATURAL DISASTER DEPARTE	791 05 005 2 09 ORANGE-ORAGN	OUS 2 09 DRANGE-ORFRANDO EXEC	CT OF OF ORANGE ORLANDO EXEC	010 7 82 ORLEANDO SOUTH ULTIMA	81 08-005 7-02 PAINT BRIDGES ON RAMPS AT	SI 05 016 2 08 ORANGE-SVAN CENTER FEET TO	position	The Poper	= Tops not theet Key	
06/1 BUDG	COST	DULR 4373311		JUMP 4373411		4375551	18 437	4376341	TPK 4375	JUNG 4383	DUWE 4884	DUMC 4384	DUMIL 43848	DULK 4385	DOLIR 43854	MMR 4387	X 200	Ky S	JUNE STAN	

			Trausch	LPNT L			
PAGE 3	VARPHASE 1-X	DIFFERENCE	259,731	4,440,603	94,592,121	94,592,121	
(d)	Λ	2021 06/14/2017 TENTATIVE PHASE AMOUNT	718,462	5,818,740	371,768,733	371,768,733	
PORTATION		2017 THROUGH 2021 07/01/2016 TENTATIVE PHASE AMOUNT ST YR YR PH	E 457, 531 28 17 12 B	1378,337,28 17.37 E	277,176,612	NGE COUNTY TOTALS 277,176,612 371,768,733 94,592,121	
I OF TRANS	E R E P O R	PH ST YR YR			TOTALS	TOTALS	
FLORIDA DEPARTMENT OF TRANSPORTATION	VARIANCE REPORT ORANGE COUNTY		RENSP NUTH BERNI 84 2A 17 17 E	SOLT (2018 OPNP 14 4A	COST INCREASES	ORANGE COUNTY	Quarter Quarter Quarter Quarter Peet Regainements
	(CALCULATED)	ROJECT DESCRIPTION	RANGE LIVEX GEN PL REG	METROPLAN FR 2016/2017-2017		PHASE COUNT 54	Econted list Counted list Counted Sin Think he for
06/14/2017 07.32.26	BUDGETED 1,3,6	COST INCREASES ITEM NO BD STA C TS PROJECT DESCRIPTION	UM 4387462 05 010-2 08 ORZINGE TIME GEN FL REG TRANSP	NUM /4395921 85 010 2-43 METROPIAN FT. 2016/7017-2017 (2018 OPNP -14 4A 12 17 E	PHASE COUNT 54	PHASE COUNT 54	250 = 250 250 = 250 250 250 = 250 250 = 250 250 = 250 250 = 250 250 = 250 250 = 250 250 250 = 250 250 = 250 250 = 250 250 = 250 250 = 250 250 = 250 250 250 = 250 250 = 250 250 = 250 250 = 250 250 = 250 250 = 250 250 250 = 250 250 = 250 250 = 250 250 = 250 250 = 250 250 = 250 250 250 = 250 250 = 250 250 = 250 250 = 250 250 = 250 250 = 250 250 250 = 250 250 = 250 250 = 250 250 = 250 250 = 250 250 = 250 250 250 = 250 250 = 250 250 = 250 250 250 = 250 250 250 250 = 250 250 250 250 = 250 250 250 250 250 250 250 250 250 250

THROUGH 2021 TH	
ENUCH 2021 106/14/2017 TENTATIVE TENTATIVE 17 E 18,902,568 17 E 18,902,568 17 E 1,946,870 17 E 1,946,870 17 E 1,946,870 17 E 1,946,870 17 E 1,513,365 17 E 2,296,104 17 E 1,7604,000 17 E 1,775,669 17 E 1,175,669 17 E 2,6435 17 E 3,445 20 E 36,486,430 36,486,430	
ROUGH	
TRANSPORTATION R E P O R T TENTATION TENTATION TENTATION R PHASE AMOUNT ST YR R 8,325,000 4A 17 TE 1,403,249 4A 17 TE 1,403,249 4A 17 TE 2,500,000 4A 17 TE 1,403,249 4A 17 TE 1,073,864 4A 17 TE	V
PH ST WR YR RI 56 2A 17 17 E AS 61 2A 17 17 E AS 68 2A 17 17 E	+ Requirencent
CCALCULATED 13.6 CCALCULATED V A R BUDGETED 13.6 CCALCULATED V A R BUDGETED 13.6 CCALCULATED V A R BUDGETED 13.6 CCALCULATED CCST INCREASES ITEM NO BD STA C TS PROJECT DESCRIPTION 2402002 05 014 1 03 SR429/46 (WEXTVA PENY) FROM W OF CENTER R WALL 2402002 05 014 1 03 SR429/46 (WEXTVA PENY) FROM W OF CENTER R WALL 2402003 05 010 1 03 SR 46 KR 415 TO CR 426 SEMINOLE COUNTY CLASS CONTOUR COUNTY CLASS CONTOUR CALCULATED C	JULY - TOPES NOT WEET

₽ ₫	ODO TRADSIT	870 4 236	422 086 120 086	960 5%	446 3%	the Result	to theready	030 8/0	379 Rosurt	see plant	175 17490 855 990 040 896	229 3276	IN I OF	340	11 44	273 273
PAGE 5 VARPHASE 1	DIFFERENCE	0.00	00	0	mil		12723	8,426,	1346	98	521 1,821 8,100		33		13,41	126,481,
1 2021 06/14/2017	PHASE AMOUNT	9,780	1,898,543	401,700	~ I	E80,941	1,679,438	103,528,640	483,552	F	821,175 21,855 1,150,899	21,620	41 0	100	32,929,47	541,184,633
2017 THROUGH	TENTATIVE PH PHASE AMOUNT ST YR YR 1 000,000 2A 17 17 E	6,910 2A 17 17 E 672,686 4A 17 17 E	1,799,121 4A 17 17 E	381,100 2A 17 17 E	398 2A 18 18	1/11	400,000 4A 17 17 E	95,102,610 ZA 19 19 E 11,887,826 2G 19 19 E	339,173 2G 19 19 E	2,050 42 27 17 (E		26,341.48.17.17.E	247900 42 1717 E	9,519,13	19,519,13	414,703,360
F TRANSPOR	ITEM NO BD STA C IS PROJECT DESCRIPTION NAME ASSESSED TO BE STATED THE PROJECT OF THE STATE OF	4114064 08 090 7 02 WIDEN TPK FROM S OF OSCEOLA 08 090 7 02 WIDEN TPK FROM S OF OSCEOLA	090 7 03 SR 500 (US 1	4184033	4283285 05 005 2 06 HOAGLAND BLVD FROM N OF SHINGLE CREEK TO 54 2A 18 18	NOTIFIED ASSOCIATION OF THE STORY OF DESIDER OVER TURNESSEE TO SEE TO SE	4349161 05 070 5 06 WEST OAK STREET INTERSECTION IMPROVEMENT	4361941 08 014 7 02 WIDEN TPK, US192/441 TO OSCEOLA PKWY (MP 52 2A 19 19 E 08 014 7 02 WIDEN TPK, US192/441 TO OSCEOLA PKWY (MP 62 2A 19 19 E	NW PASSIFI OF DEC RESURFACE TURNPIKE MAINETHE IN OSCEOLAR 32 RR 29 18 E	DS 096 7 03 USA41, US192 & I-4, OSCHOLA BRIDGES 9200	1 03 US 192 AT HOAGLAND BLVD 1 03 US 192 AT HOAGLAND BLVD 1 03 US 192 AT HOAGLAND BLVD 1 03 US 192 AT HOAGLAND BLVD 52 2A 21 21	NIN (4374781 OF 010 5-13 EAST JAKE ELEMENTARY SIDEWALK E OF THRINB 38 28 17-17 E	122/1/1 09 010 5 13 INTERNATIONAL DRIVE SIDEMALK ER 4%7 OVE 38 2A 17 17	COUNT 20 TOTALS 1	OSCEOLA COUNTY TOTALS	RID = Reported By Quarter RED = Reported and Augiter RED = Reported and Augiter RED = Reported 3rd Augiter RED = Reported 3rd Augiter TOKE Lumpike Popert TOKE Lumpike Popert

```
06/14/17 07.32.21
```

Contract Number	Service Ending Date	Financial Number	PA	CSS	Contractor	Description	Percent Days	Percent Money	Adjusted Estimated Completion
E5U00	5/29/2017	425638-2-72-05	Navarro, Kim	Thorn, Jennifer	ALTAIR ENVIRONMENTAL GROUP, L.L.C.	Desilting and Pipe Liner on Various State Roads in Orange County	49.02%	84.61%	3/29/2017
E5U01	8/27/2018	412326-5-72-09	Eric Plantier	Thom, Jennifer	ALTAIR ENVIRONMENTAL GROUP, L.L.C.	Desilting on Various State Roads in Orange and Seminole Counties	35.52%	26.02%	1/30/2018
E5U02	1/0/1900	427956-1-72-14	0	0	Citywide Paving	Various Concrete Driveway Repairs	0.00%	-	1/0/1900
E5U03	1/0/1900	429142-1-72-06	Crespi, Peter	0	Lane	Mill and Resurface	0.00%	-	1/0/1900
E5U12	2/18/2017	412326-4-72-04	Baker, Blake	Baker, Blake	YD WEST COAST HOME, INC	RTMC Clearing and Grubbing	104.55%	78.00%	2/14/2017
E5W31	Paid by EED	433607-1-52-01 & 433607-2-G2-01	Wilson, Joe	Brush, Toni	HUBBARD CONSTRUCTION COMPANY	SR 50 ECONLOCKHATCHEE RIVER BRIDGES 750013&750169	109.89%	90.94%	10/16/2016
E5W91	8/3/2018	404418-2-52-01 & 404418-3-G2-01	Navarro, Kim	Thom, Jennifer	LAFLEUR NURSERIES AND GARDEN CENTER LLC	Landscaping - SR 15/600 (US 17/92) Interchange at SR 436	47.20%	86.29%	8/4/2018
E5Y23	9/7/2018	436858-1-52-01	Navarro, Kim	Thom, Jennifer	DYNAMICS GROUP, INC.	Landscaping - SR 46 From Upsala Rd to Airport Blvd	41.41%	83.46%	8/8/2017
E5Y31	5/31/2019	435435-2-52-01	Duazo, Jonathan	Duazo, Jonathan	LAFLEUR NURSERIES AND GARDEN CENTER LLC	Landscaping - SR 500 (US 441) From Lee Road to Beggs Road	12.03%	78.12%	3/31/2019
E5Y71	NA NA	437100-1-52-01	Sawaya, George	Savage, Dustin	COLLAGE DESIGN & CONSTRUCTION GROUP, INC.	RTMC Building	3.79%	-	1/0/1900
E5Y80	1/0/1900	439905-1-52-01	Navarro, Kim	Thom, Jennifer	ATLANTIC CIVIL CONSTRUCTORS CORP	DISTRICTWIDE PUSHBUTTON TRAFFIC IMPROVEMENTS ORANGE/SEMINOLE	47.20%	86.29%	1/0/1900
T5469	NA NA	239203-4-52-01 & 239203-4-56-01	Charles Crossman	Shaw, Nimishia	PRINCE CONTRACTING, LLC.	SR 50 FROM E OF CR425 (DEAN RD) TO E OF OLD CHENEY HWY	99.91%	95.66%	3/4/2017
T5548	NA NA	240216-2-52-01	0	0	SOUTHLAND CONSTRUCTION, INC.	SR 46 FROM MELLONVILLE AVE TO SR 415	42.45%	45.71%	11/21/2018
T5549	NA NA	432402-1-52-01 & 432402-4-G2-01	Crespi, Peter	Carpenter, Sandy	HUBBARD CONSTRUCTION COMPANY	Mill and Resurface - SR 500/US441 FROM S OF SPRINT BLVD TO CENTRAL AVE	91.33%	96.61%	5/10/2017
T5557	NA NA	240196-1-52-01 & 240196-1-56-01, 02, 03	Womick, Todd	Oakes, Jeff	BERGERON LAND DEVELOPMENT, INC	SR 15/600 (US 17/92) FROM SHEPARD RD TO LAKE MARY BLVD	36.28%	30.34%	3/19/2019
T5568	NA NA	434425-1-52-01 & 434425-1-52-02	Plantier, Eric	Carpenter, Sandy	ATLANTIC CIVIL CONSTRUCTORS CORP	SR 436 SR 436 FROM N OF SR 50 TO N OF OLD CHENEY HWY	88.24%	78.31%	6/5/2017
T5576	NA NA	415030-5-52-01 & 415030-5-52-02 & 415030-5-56-01	Simpson, Terry	Carpenter, Sandy	MASCI GENERAL CONTRACTORS, INC	SR 434 FROM SMITH STREET TO FRANKLIN STREET	49.09%	28.30%	11/18/2017
T5579	NA NA	432402-2-52-01	Plantier, Eric	Thom, Jennifer	GOSALIA CONCRETE CONSTRUCTORS, INC.	Slab Replacement - SR 500 and SR 441	23.75%	49.78%	1/13/2018
T5581	NA NA	433040-1-52-01 & 433040-1-52-02 & 433040-1-52-03	Eric Plantier	Carpenter, Sandy	ATLANTIC CIVIL CONSTRUCTORS CORP	Traffic Signals - SR 434 (Alafaya Trail) from Alexandria Blvd. to Mitchell Hammock Rd.	14.59%	3.67%	9/23/2017
T5582	NA NA	238275-8-52-01	Navarro, Kim	White, Patrick	HALIFAX PAVING, INC	Roadway Realignment - CR 46A from North of Arundel Way to SR 46	0.15%	-	1/0/1900
#REF!	#REF!	WREF!	#REF!	WREF!	#REF!	#REF!	#REF!	#REF!	#REF!
#REF!	#REF!	#REF!	#REF!	#REF!	WREF!	#REF!	#REF!	#REF!	#REF!

Time and Money Updated	l: 4/21/2017			PA/PO Notes UPDATED:	5/5/2017
Finproj Number	425638-2-72-05			SA 01 executed for 60 days / 40 addit	ional bands
Contract Number	E5U00	Federal Aid Number	N/A		
Contract Location		Liner on Various State Roads in Orange County		Service Ending Date: 5/29/17	
Contractor Name	ALTAIR ENVIRON	MENTAL GROUP, L.L.C.			
Letting	9/7/2016	Work Begin	11/7/2016		
Awarded	9/26/2016	Time Begin	11/7/2016		
Execution	10/17/2016	Original Estimated Completion	3/15/2017		
Notice to Proceed	11/6/2016	Adjusted Estimated Completion	3/29/2017		
Service Ending Date	5/29/2017				
Contract Days Prog	<u>ress</u>	Contract De	ollars Progress		
Original Days	130	Original Amount	\$371,988.50		
Days Used as of Today	100	Estimate Paid to Date	\$314,711.85		
Present Days	204	Present Amount	\$371,968.50		
Contract Day	204 of 204	% Amount Used to Present	84.61%		
% Used	49.02%	Remaining Overrun Funds	\$0.00		
		Contact Information		Table Below UPDATED:	5/5/2017
	Name	Phone	Email	CPPR/CFPR GRADE:	98
Resident Engineer (FDOT)	Womick, Tod	ld 407-482-7833	todd.womick@dot.state.fl.us	DBE % (Com%/Pmt%):	
Construction Project Manager	Navarro, Kin	n 407-482-7829	kim.navarro@dot.state.fl.us	ACTUAL CONTRACT TIME:	152/204
Project Adminsitrator	Navarro, Kin	n 407-482-7829	kim.navarro@dot.state.fl.us	CURRENT CEI EFFICIENCY (%):	n/a
Contract Support Specialist (CSS)	Thorn, Jennif	er -	-	NEGOTIATED CEI (%):	n/a
				CEI GRADE:	n/a

Time and Money Update	d: 4/21/2017			PA/PO Notes UPDATI	ED: 5/12/2017
Finproj Number	412326-5-72-09			Work started 2/15/17. still poundi	ing on Site 6, out in front of the WalMa
Contract Number	E5U01	Federal Aid Number	N/A	on SR436. CFPR at 114 Day 82 of 3	365
Contract Location	Desilting on Various State	Roads in Orange and Seminole Counties			
Contractor Name	ALTAIR ENVIRONMENTAL	GROUP, L.L.C.			
Letting	12/6/2016	Work Begin	-		
Awarded	12/27/2016	Time Begin	2/14/2017		
Execution	1/11/2017	Original Estimated Completion	1/30/2018		
Notice to Proceed	1/31/2017	Adjusted Estimated Completion	1/30/2018		
Service Ending Date	8/27/2018				
Contract Days Prog	<u>ress</u>	Contract D	ollars Progress		
Original Days	365	Original Amount	\$244,551.00		
Days Used as of Today	130	Estimate Paid to Date	\$63,621.05		
Present Days	366	Present Amount	\$244,551.00		
Contract Day	121 of 366	% Amount Used to Present	26.02%		
% Used	35.52%	Remaining Overrun Funds	\$0.00		
		Contact Information		Table Below UPDATED:	5/5/2017
	Name	Phone	Email	CPPR/CFPR GRADE:	97
Resident Engineer (FDOT)	Womick, Todd	407-482-7833	todd.womick@dot.state.fl.us	DBE % (Com%/Pmt%):	9.91%/0
Construction Project Manager	-	-	<u> </u>	ACTUAL CONTRACT TIME:	82 of 365
Project Adminsitrator	Eric Plantier	407-482-7847	eric.plantier@dot.state.fl.us	CURRENT CEI EFFICIENCY (%):	N/A
Project Administrator					
Contract Support Specialist (CSS)	Thorn, Jennifer	-	-	NEGOTIATED CEI (%):	N/A

	: 4/21/2017			PA/PO Notes	UPDATED: 5/5/2	017
Finproj Number	427956-1-72-14					
Contract Number	E5U02	Federal Aid Number	N/A			
Contract Location	Various Concrete Dri	iveway Repairs				
Contractor Name	Citywide Paving					
Letting	3/13/2017	Work Begin				
Awarded		Time Begin				
Execution		Original Estimated Completion				
Notice to Proceed		Adjusted Estimated Completion				
Service Ending Date						
Contract Days Progre	ess	Contract E	Oollars Progress			
Original Days	110	Original Amount	\$249,167.00			
Days Used as of Today	0	Estimate Paid to Date	-			
Present Days	110	Present Amount	\$249,167.00			
Contract Day	- of 110	% Amount Used to Present	-			
% Used	0.00%	Remaining Overrun Funds	\$0.00			
		Performance Measure % (Dollars)	0.00	%		
		Contact Information		Table Below U	IPDATED:	X/XX/XXXX
	Name	Phone	Email	CPPR/CFPR GRADE:		
Resident Engineer (FDOT)	Womick, Todd	407-482-7833	todd.womick@dot.state.fl.us	DBE % (Com%/Pmt%):	
Construction Project Manager	Oakes, Jeff	407-482-7835	jeff.oakes@dot.state.fl.us	ACTUAL CONTRACT T	TME:	
Project Adminsitrator				CURRENT CEI EFFICIE	NCY (%):	
0 - 1 - 1 0 - 1 0 - 1 0 - 1 0 0 0 0 0 0				NEGOTIATED CEI (%):	:	
Contract Support Specialist (CSS)				CEI GRADE:		

Original Amount Estimate Paid to Date			
Work Begin Time Begin Original Estimated Completic Adjusted Estimated Completi Contra Original Amount Estimate Paid to Date	on ion act Dollars Progress		
Work Begin Time Begin Original Estimated Completic Adjusted Estimated Completi <u>Contra</u> Original Amount Estimate Paid to Date	on act Dollars Progress		
Time Begin Original Estimated Completic Adjusted Estimated Completi Contra Original Amount Estimate Paid to Date	on act Dollars Progress		
Time Begin Original Estimated Completic Adjusted Estimated Completi Contra Original Amount Estimate Paid to Date	on act Dollars Progress		
Original Estimated Completic Adjusted Estimated Completi <u>Contra</u> Original Amount Estimate Paid to Date	on act Dollars Progress		
Adjusted Estimated Completi <u>Contra</u> Original Amount Estimate Paid to Date	on act Dollars Progress		
<u>Contra</u> Original Amount Estimate Paid to Date	act Dollars Progress		
Original Amount Estimate Paid to Date			
Original Amount Estimate Paid to Date			
Estimate Paid to Date	\$352,461.68 -		
	-		
Present Amount	\$352,461.68		
% Amount Used to Present	t -		
Remaining Overrun Funds	\$0.00		
Contact Information		Table Below UPDATED:	XX/XX/XXXX
e Phone	Email	CPPR/CFPR GRADE:	
Todd 407-482-7833	todd.womick@dot.state.fl.us	DBE % (Com%/Pmt%):	
-	=	ACTUAL CONTRACT TIME:	
Peter 407-482-7823	peter.crespi@dot.state.fl.us	CURRENT CEI EFFICIENCY (%):	
-	<u>-</u>	NEGOTIATED CEI (%):	
		CEI GRADE:	
	Contact Information e Phone Todd 407-482-7833	Contact Information e Phone Email Todd 407-482-7833 todd.womick@dot.state.fl.us - - - eter 407-482-7823 peter.crespi@dot.state.fl.us	Contact Information e Phone Email Todd 407-482-7833 todd.womick@dot.state.fl.us - Eveter 407-482-7823 peter.crespi@dot.state.fl.us - CURRENT CEI EFFICIENCY (%): NEGOTIATED CEI (%):

Time and Money Updated	d: 4/21/2017			PA/PO Notes UPDATED:	XX/XX/2017
4 Finproj Number	412326-4-72-04			Pond 90% Complete.	
Contract Number	E5U12	Federal Aid Number	N/A	Stump/Root Removal 90% Complete.	
Contract Location	RTMC Clearing and Grubbing			Needs final 'small' root removal, emba	ankment delivered and spread to
Contractor Name	YD WEST COAST HOME, INC			finished grade elevations, sod placed a	around perimeter and pond.
				3 – 4 weeks before finished.	
Letting	9/7/2016	Work Begin	11/11/2016		
Awarded	9/26/2016	Time Begin	11/11/2016	Service Ending Date: 2/18/17	
Execution	10/17/2016	Original Estimated Completion	2/4/2017		
Notice to Proceed	11/7/2016	Adjusted Estimated Completion	2/14/2017		
Service Ending Date	2/18/2017				
Contract Days Prog	ress	Contract I	Dollars Progress		
Original Days	90	Original Amount	\$398,000.00		
Days Used as of Today	115	Estimate Paid to Date	\$310,440.00		
Present Days	110	Present Amount	\$398,000.00		
Contract Day	110 of 110	% Amount Used to Present	78.00%		
% Used	104.55%	Remaining Overrun Funds	\$0.00		
	Cont	act Information		Table Below UPDATED:	XX/XX/XXXX
	Name	Phone	Email	CPPR/CFPR GRADE:	81
Resident Engineer (FDOT)	Womick, Todd	407-482-7833	todd.womick@dot.state.fl.us	DBE % (Com%/Pmt%):	70.00%
Construction Project Manager	Navarro, Kim	407-482-7829	kim.navarro@dot.state.fl.us	ACTUAL CONTRACT TIME:	104/100
Project Adminsitrator	Baker, Blake	407-496-5705	Blake.Baker@dot.state.fl.us	CURRENT CEI EFFICIENCY (%):	
Contract Support Specialist (CSS)	Baker, Blake	-	-	NEGOTIATED CEI (%):	
Go to CIM				CEI GRADE:	
TES .					
	<u> </u>	<u> </u>		·	·

Time and Money Updated	l: 4/21/2017			PA/PO Notes UPDATED:	4/6/2017
Finproj Number	433607-1-52-01 & 433607-	-2-G2-01		This week - Finish installing hand rail	on east and west bound bridges
Contract Number	E5W31	Federal Aid Number	N/A	Continue with F/C-5 east of the bridge	e then move to the west of the
Contract Location	SR 50 ECONLOCKHATCHEE	RIVER BRIDGES 750013&750169		bridge. Contractor is working on punc	h items throughout the project.
Contractor Name	HUBBARD CONSTRUCTION	I COMPANY		Poured concrete aprons around the re	emaining structures. Continue w
				maintaining erosion control items thro	oughout the project until areas a
Letting	8/4/2014	Work Begin	10/31/2014	stabilized.	
Awarded	9/17/2014	Time Begin	10/31/2014	Next Week - Finish F/C 5. Continue v	• •
Execution	10/3/2014	Original Estimated Completion	7/20/2016	bridge joint sealant after F/C-5 is com	pleted. Install loops for TMS
Notice to Proceed	10/31/2014	Adjusted Estimated Completion	10/16/2016	stations just east of the bridges.	
Service Ending Date	Paid by EED				
Contract Days Prog	<u>ress</u>	Contract D	ollars Progress		
Original Days	629	Original Amount	\$11,820,000.00		
Days Used as of Today	911	Estimate Paid to Date	\$10,396,542.70		
Present Days	829	Present Amount	\$11,432,846.44		
Contract Day	829 of 829	% Amount Used to Present	90.94%		
% Used	109.89%	Remaining Overrun Funds	\$0.00		
		Contact Information		Table Below UPDATED:	3/14/2017
	Name	Phone	Email	CPPR/CFPR GRADE:	98
Resident Engineer (FDOT)	Womick, Todd	407-482-7833	todd.womick@dot.state.fl.us	DBE % (Com%/Pmt%):	3.82%/0.55%
Construction Project Manager	Oakes, Jeff	407-482-7835	jeff.oakes@dot.state.fl.us	ACTUAL CONTRACT TIME:	859 of 717
Project Adminsitrator	Wilson, Joe	407-488-0864	wilsonj@etminc.com	CURRENT CEI EFFICIENCY (%):	15.0%
Contract Support Specialist (CSS)	Brush, Toni	-	-	NEGOTIATED CEI (%):	15.0%
Go to CIM				CEI GRADE:	3.2%
<u>TES</u>					

	: 4/21/2017			PA/PO Notes UPDATED:	: 5/5/2017
Finproj Number	404418-2-52-01 & 404418	-3-G2-01		Establishment Period Start June 16, 2	2016
Contract Number	E5W91		/A		
Contract Location	Landscaping - SR 15/600 (U	JS 17/92) Interchange at SR 436		Service Ending Date: 8/3/18	
Contractor Name	LAFLEUR NURSERIES AND	GARDEN CENTER LLC			
Letting	8/4/2015	Work Begin	11/9/2015		
Awarded	8/24/2015	Time Begin	11/9/2015		
Execution	9/16/2015	Original Estimated Completion	7/15/2018		
Notice to Proceed	10/14/2015	Adjusted Estimated Completion	8/4/2018		
Service Ending Date	8/3/2018				
Contract Days Progr	ress	Contract Do	lars Progress		
Original Days	980	Original Amount	\$648,777.10		
Days Used as of Today	472	Estimate Paid to Date	\$563,616.09		
Present Days	1,000	Present Amount	\$653,177.10		
Contract Day	584 of 1,000	% Amount Used to Present	86.29%		
% Used	47.20%	Remaining Overrun Funds	\$0.00		
		Contact Information		Table Below UPDATED:	5/5/2017
	Name	Phone	Email	CPPR/CFPR GRADE:	93
Resident Engineer (FDOT)	Womick, Todd	407-482-7833	todd.womick@dot.state.fl.us	DBE % (Com%/Pmt%):	0.78%/0.34%
Construction Project Manager	Navarro, Kim	407-482-7829	kim.navarro@dot.state.fl.us	ACTUAL CONTRACT TIME:	516/1000
Project Adminsitrator	Navarro, Kim	407-482-7829	kim.navarro@dot.state.fl.us	CURRENT CEI EFFICIENCY (%):	N/A
	Thorn, Jennifer	-	-	NEGOTIATED CEI (%):	N/A
Contract Support Specialist (CSS)				CEI GRADE:	N/A

Time and Money Updat	ted: 4/21/2017			PA/PO Notes UPDATED: 5/	5/2017
Finproj Number	436858-1-52-01			Establishment Period	
Contract Number	E5Y23	Federal Aid Number	N/A		
Contract Location	Landscaping - SR	46 From Upsala Rd to Airport Blvd		Service Ending Date: 9/7/18	
Contractor Name	DYNAMICS GROU	JP, INC.			
Letting	4/5/2016	Work Begin	7/19/2016		
Awarded	4/25/2016	Time Begin	7/18/2016		
Execution	5/5/2016	Original Estimated Completion	8/1/2017		
Notice to Proceed	6/3/2016	Adjusted Estimated Completion	8/8/2017		
Service Ending Date	9/7/2018				
Contract Days Pro	ogress	Contract I	Dollars Progress		
Original Days	790	Original Amount	\$399,500.00		
Days Used as of Today	330	Estimate Paid to Date	\$343,756.86		
Present Days	797	Present Amount	\$411,876.86		
Contract Day	332 of 797	% Amount Used to Present	83.46%		
% Used	41.41%	Remaining Overrun Funds	\$0.00		
		Contact Information		Table Below UPDATED:	5/5/2017
	Name	Phone	Email	CPPR/CFPR GRADE:	98
Resident Engineer (FDOT)	Womick, Too	dd 407-482-7833	todd.womick@dot.state.fl.us	DBE % (Com%/Pmt%):	
Construction Project Manage	r -	-	=	ACTUAL CONTRACT TIME:	264/790
Project Adminsitrator	Navarro, Kir	m 407-482-7829	kim.navarro@dot.state.fl.us	CURRENT CEI EFFICIENCY (%):	N/A
Contract Support Specialist (CSS	Thorn, Jennif	fer -	-	NEGOTIATED CEI (%):	N/A
Go to CIM				CEI GRADE:	N/a
				•	

Time and Money Updated	: 4/21/2017			PA/PO Notes UPDA	ATED: 4/7/2017
Finproj Number	435435-2-52-01			Installation complete, Establishe	ement Period started April 5, 2017
Contract Number	E5Y31	Federal Aid Number	N/A		
Contract Location	Landscaping - SR 5	00 (US 441) From Lee Road to Beggs Road		Service Ending Date: 5/31/19	
Contractor Name	LAFLEUR NURSERI	ES AND GARDEN CENTER LLC			
				Working with DOCO on finishing	g SA No. 001
Letting	12/6/2016	Work Begin	3/9/2017		
Awarded	12/27/2016	Time Begin	3/9/2017		
Execution	1/11/2017	Original Estimated Completion	3/31/2019		
Notice to Proceed	1/31/2017	Adjusted Estimated Completion	3/31/2019		
Service Ending Date	5/31/2019				
Contract Days Progr	<u>ess</u>	Contract D	Oollars Progress		
Original Days	790	Original Amount	\$288,500.00		
Days Used as of Today	95	Estimate Paid to Date	\$264,445.00		
Present Days	790	Present Amount	\$338,500.00		
Contract Day	98 of 790	% Amount Used to Present	78.12%		
% Used	12.03%	Remaining Overrun Funds	\$0.00		
		Contact Information		Table Below UPDATED:	XX/XX/XXXX
	Name	Phone	Email	CPPR/CFPR GRADE:	ragragrada
Resident Engineer (FDOT)	Womick, Tod		todd.womick@dot.state.fl.us	DBE % (Com%/Pmt%):	
Construction Project Manager	-	-	-	ACTUAL CONTRACT TIME:	
Project Adminsitrator	Duazo, Jonath	an 407-482-7821	jonathan.duazo@dot.state.fl.us	CURRENT CEI EFFICIENCY (%):	
Contract Support Specialist (CSS)	Duazo, Jonath	an -	-	NEGOTIATED CEI (%):	
				CEI GRADE:	

Time and Money Update	d: XX/XX/XXXX			PA/PO Notes UPDATED:	4/7/2017
Finproj Number	437100-1-52-01			Pre-Construction Conference held 5/4	1/17
Contract Number	E5Y71	Federal Aid Number			
Contract Location	RTMC Building			NTP 5/22/17 Time Begin 5/22/17	
Contractor Name	COLLAGE DESIGN &	CONSTRUCTION GROUP, INC.			
Letting	2/10/2017	Work Begin			
Awarded	3/9/2017	Time Begin	5/22/2017		
Execution	4/10/2017	Original Estimated Completion	12/23/2018		
Notice to Proceed	5/22/2017	Adjusted Estimated Completion			
Service Ending Date	NA				
Contract Days Progress		Contract Dollars Progress			
Original Days	580	Original Amount	\$13,137,000.00		
Days Used as of Today	22	Estimate Paid to Date	-		
Present Days	580	Present Amount	\$13,137,000.00		
Contract Day	24 of 580	% Amount Used to Present	-		
% Used	3.79%	Remaining Overrun Funds	<u>\$0.00</u>		
		Contact Information		Table Below UPDATED:	XX/XX/XXXX
	Name	Phone	Email	CPPR/CFPR GRADE:	
Resident Engineer (FDOT)	Womick, Todd			DBE % (Com%/Pmt%):	
Construction Project Manager	Duazo, Jonathar	1		ACTUAL CONTRACT TIME:	
Project Adminsitrator	Sawaya, George			CURRENT CEI EFFICIENCY (%):	
Contract Support Specialist (CSS)	Savage, Dustin	-	-	NEGOTIATED CEI (%):	
				CEI GRADE:	
<u>TES</u>					

	Time and Money Updated	: 4/21/2017			PA/PO Notes	UPDATED: x/xx/xxxx	
19	Finproj Number	439905-1-52-01			Should be starting week	of 5-15-2017	
	Contract Number	E5Y80	Federal Aid Number	N/A			
	Contract Location	DISTRICTWIDE PU	JSHBUTTON TRAFFIC IMPROVEMENTS ORANGE/S	SEMINOLE			
	Contractor Name	ATLANTIC CIVIL CO	ONSTRUCTORS CORP				
	Project Location						
	 SR 436 and Roger Williams (Patrick 	x)					
	2. Sr 434 and Calibria (Peter)						
	3. Tangerine Dr and SR 426 (Patrick)						
	1. SR 551 and Gorgeann St (Peter)						
	Contract Days Progre	255	Contra	act Dollars Progress			
	Original Days	980	Original Amount	\$648,777.10			
	Days Used as of Today	472	Estimate Paid to Date	\$563,616.09			
	Present Days	1,000	Present Amount	\$653,177.10			
	Contract Day	584 of 1,000	% Amount Used to Present	86.29%			
	% Used	47.20%	Remaining Overrun Funds	\$0.00			
			• • • • • • • • • • • • • • • • • • • •	,			
			Contact Information		Table Below UPD	ATED:	х/хх/хххх
		Name	Phone	Email	CPPR/CFPR GRADE:		
	Resident Engineer (FDOT)	Womick, Too	dd 407-482-7833	todd.womick@dot.state.fl.us	DBE % (Com%/Pmt%):		
	Construction Project Manager	Navarro, Kin	m 407-482-7829	kim.navarro@dot.state.fl.us	ACTUAL CONTRACT TIME	E:	
	Project Adminsitrator	Navarro, Kin	m 407-482-7829	kim.navarro@dot.state.fl.us	CURRENT CEI EFFICIENCY	/ (%):	
	Contract Support Specialist (CSS)	Thorn, Jennif	fer -	-	NEGOTIATED CEI (%):		
9	Go to CIM				CEI GRADE:		
NOTE	<u>s_</u>				-		

Time and Money Updated	l: 4/21/2017			PA/PO Notes UPDATE	D: XX/XX/2017	
Finproj Number	239203-4-52-01 & 239203-4	-56-01	_	1) WO for additional ITS work at Ala	afaya, Rouse	
Contract Number	T5469	Federal Aid Number	N/A	2) SA 26 for Plan Rev 18, 19		
Contract Location	SR 50 FROM E OF CR425 (DE	AN RD) TO E OF OLD CHENEY HWY		3) SA for AT&T extra work NOIs (1 EA 52-01, 1 EA 56-01)		
Contractor Name	PRINCE CONTRACTING, LLC.			4) SA - credit for damaged FOC)		
				NOI #4 for ATT delay, remains ope	en, and under discussion at State lev	
Letting	10/30/2013	Work Begin	1/21/2014	Prince says they will go to DRB	NOI #	
Awarded	11/19/2013	Time Begin	1/21/2014	NOI 43 and NOI #44 - SAs written, #	#20 rescinded NOI #48 filed	
Execution	12/9/2013	Original Estimated Completion	8/27/2016	alleging demo milling qty discrepar	ncies - Summarily denied Prince says	
Notice to Proceed	1/7/2014	Adjusted Estimated Completion	3/4/2017	will go to DRB		
Service Ending Date	NA			NOI 50 for ITS repair at Alafaya		
				NOI 51 for valve repair work		
Contract Days Progress		Contract D	ollars Progress	Misc other open NOIs not expected to proceed.		
Original Days	950	Original Amount	\$67,881,735.00	PIC Issues -		
Days Used as of Today	1,138	Estimate Paid to Date	\$66,079,757.47			
Present Days	1,139	Present Amount	\$69,079,976.55			
Contract Day	1,139 of 1,139	% Amount Used to Present	95.66%			
% Used	99.91%	Remaining Overrun Funds	\$434,394.83			
	Co	ntact Information		Table Below UPDATED:	XX/XX/XXXX	
	Name	Phone	Email	CPPR/CFPR GRADE:	79 of 104	
Resident Engineer (FDOT)	Womick, Todd	407-482-7833	todd.womick@dot.state.fl.us	DBE % (Com%/Pmt%):	19.34%/14.07%	
Construction Project Manager	Coleman, Christopher	407-482-7839	christopher.coleman@dot.state.fl.us	ACTUAL CONTRACT TIME:	823 of 717	
	Charles Crossman	407-427-8027	Charles.Crossman@cardno.com	CURRENT CEI EFFICIENCY (%):	7.0%	
Project Adminsitrator	Charles Crossinan					
	Shaw, Nimishia	-	-	NEGOTIATED CEI (%):	7.5%	

Time and Money Updated	l: 4/21/2017			PA/PO Notes UPDATED: 5	5/12/2017
Finproj Number	240216-2-52-01			Surcharge filling ongoing east of Conne	ector Road, geotextile fabric being
Contract Number	T5548	Federal Aid Number	3141040P	placed on west side with sod to follow	. Curb and gutter being placed wes
Contract Location	SR 46 FROM MELL	ONVILLE AVE TO SR 415		Beardall. Limerock base being placed e	east of Beardall to SR 415. CSA WC
Contractor Name	SOUTHLAND CONS	STRUCTION, INC.		for pole cutoff written, negotiating a p	rice with Southland. Awaiting revi
				012 from EOR for temporary signal at S	SR 415.
Letting	2/24/2016	Work Begin	5/9/2016		
Awarded	3/15/2016	Time Begin	5/9/2016		
Execution	3/23/2016	Original Estimated Completion	9/15/2018		
Notice to Proceed	4/20/2016	Adjusted Estimated Completion	11/21/2018		
Service Ending Date	NA				
Contract Days Progr	<u>ress</u>	Contract D	ollars Progress		
Original Days	860	Original Amount	\$26,475,089.42		
Days Used as of Today	399	Estimate Paid to Date	\$12,183,321.19		
Present Days	940	Present Amount	\$26,653,625.50		
Contract Day	402 of 940	% Amount Used to Present	45.71%		
% Used	42.45%	Remaining Overrun Funds	\$0.00		
		Contact Information		Table Below UPDATED:	5/12/2017
	Name	Phone	Email	CPPR/CFPR GRADE:	100
Resident Engineer (FDOT)	Womick, Tod	d 407-482-7833	todd.womick@dot.state.fl.us	DBE % (Com%/Pmt%):	7.97/%/48.82%
Construction Project Manager	-	-	=	ACTUAL CONTRACT TIME:	369 of 932
Project Adminsitrator	Long, Charles	s 407-482-7830	charles.long@dot.state.fl.us	CURRENT CEI EFFICIENCY (%):	N/A
Contract Support Specialist (CSS)	Colon, Nicole	-	-	NEGOTIATED CEI (%):	N/A
Go to CIM				CEI GRADE:	N/A
do to chivi					

Finproj Number	432402-1-52-01 & 432402-4	I-G2-01		• FC-5 - Completed, working on a few co	orrections
Contract Number	T5549	Federal Aid Number 8	886725A	• SA #02 – New Cabinet work - (Cost is \$93,327.30 at Contrac	
Contract Location	Mill and Resurface - SR 500/	US441 FROM S OF SPRINT BLVD TO CENTRA	AL AVE	• SA #03 - Thermoplastic - (Cost is \$99,510.03 in our Office)	
Contractor Name	HUBBARD CONSTRUCTION	COMPANY		• SA #04 - Credit for Deletion of Work -	(Was WO will change to SA
				\$16,000 added back in TL Mill & Resurfa	ace)
Letting	4/27/2016	Work Begin	7/29/2016		
Awarded	5/17/2016	Time Begin	7/28/2016		
Execution	5/31/2016	Original Estimated Completion	4/3/2017		
Notice to Proceed	6/28/2016	Adjusted Estimated Completion	5/10/2017		
Service Ending Date	NA				
Contract Days Prog	ress	Contract Do	llars Progress		
Original Days	250	Original Amount	\$4,288,764.00		
Days Used as of Today	316	Estimate Paid to Date	\$4,334,628.80		
Present Days	346	Present Amount	\$4,486,585.02		
Contract Day	322 of 346	% Amount Used to Present	96.61%		
% Used	91.33%	Remaining Overrun Funds	\$0.00		
	C	ontact Information		Table Below UPDATED:	5/12/2017
	Name	Phone	Email	CPPR/CFPR GRADE:	98
Resident Engineer (FDOT)	Womick, Todd	407-482-7833	todd.womick@dot.state.fl.us	DBE % (Com%/Pmt%):	1.87%/63.47%
Construction Project Manager	-	-	Ξ	ACTUAL CONTRACT TIME:	
Project Adminsitrator	Crespi, Peter	407-482-7823	peter.crespi@dot.state.fl.us	CURRENT CEI EFFICIENCY (%):	N/A
ontract Support Specialist (CSS)	Carpenter, Sandy	-	-	NEGOTIATED CEI (%):	N/A
to CIM				CEI GRADE:	N/A
•					
					·

	Time and Money Updated	: 4/21/2017			PA/PO Notes UPDATED	D: 5/5/2017
13	Finproj Number	240196-1-52-01 8	& 240196-1-56-01, 02, 03		●CSI No. 2 - Shoring Slide rail System	n. Waiting on responses from Bergeron to
	Contract Number	T5557	Federal Aid Number	N/A	FDOT review comments. It hasn't be	een confirmed but the contractor has
	Contract Location	SR 15/600 (US 17	/92) FROM SHEPARD RD TO LAKE MARY BLVD		hinted they will no longer be pursui	ng this CSI.
	Contractor Name	BERGERON LAND	DEVELOPMENT, INC		●CSI No. 3 - Sheet Pile with concrete	e capping in lieu of Soldier Pile System.
					Waiting on final plans submission from	om Contractor.
	Letting	12/9/2015	Work Begin	5/31/2016	 City of Sanford has requested extra 	
	Awarded	12/22/2015	Time Begin	5/31/2016		ed in Plan Revision No. 4 & Plan Revision
	Execution	1/11/2016	Original Estimated Completion	2/14/2019		Revision No. 4 but Plan Revision No. 7
	Notice to Proceed	2/9/2016	Adjusted Estimated Completion	3/19/2019	•	sponse from Contractor on cost impacts
	Service Ending Date	NA	Adjusted Estimated completion	3/13/2013	of extra work.	sponse from contractor on cost impacts
	Service Lifting Date	IVA				or for not being able to install 18" storm
	Contract Days Progr	220	Contract	Dollars Progress	drainage due to conflict with an exis	•
	Original Days	990	Original Amount	\$53,326,000.00	_	n S-202 to S-203 when they encountered
	Days Used as of Today	377	Estimate Paid to Date	\$16,419,959.04		ned this will be paid as extra unforseen
	Present Days	1,039	Present Amount	\$16,419,939.04	work. We agree there's merit to this	•
	•	380 of 1,039	% Amount Used to Present	30.34%	Bergeron.	sissue. Still Waiting Oil Costs Ironi
	Contract Day				•	ur for having to modify front slone along
	% Used	36.28%	Remaining Overrun Funds	\$0.00	•	or for having to modify front slope along General Hutchison and US 17/92. Still
					waiting on costs to be submitted fro	
					waiting off costs to be submitted fro	ill Bergeron.
					•SA 3 - Seminole County has reques	
					Revision No. 4 for UWHC. Costs ass	
						ension request of 9 days is expected to
					be requested. CSA sent to District O	ffice for review and submission to the
					Contractor for execution. The amou	nt of SA is \$373,434.47 with 9 days of
					granted time. Sent to D5 for review	and submission to Contractor for final
					execution.	
					 SA 4 - Costs associated with Deep 	Injection pressure grouting at Sta.
					773+50 SB US 17/92 under existing	outside lane and shoulder. Costs
					estimated arounded \$117,000.00. C	ontractor returned SA back to D5 but do
					to TSP issues, D5 to resend to Contra	actor for execution.
					●SA 5 - Costs associated with temporal	orary asphalt on existing 4' shoulder and
					overrun of overbuild asphalt for US	17/92 diversion. Costs associated with
			Contact Information		Table Below UPDATED:	3/24/2017
1		Neces	Contact Information	FII		
1		Name	Phone	Email	CPPR/CFPR GRADE:	98%
1	Resident Engineer (FDOT)	Womick, To		todd.womick@dot.state.fl.us	DBE % (Com%/Pmt%):	pending
	Construction Project Manager	Oakes, Jef		jeff.oakes@dot.state.fl.us	ACTUAL CONTRACT TIME:	298 of 1026
1	Project Adminsitrator	Davis, Chri		cdavis@metriceng.com	CURRENT CEI EFFICIENCY (%):	8.0%
	ontract Support Specialist (CSS)	Branly, Dan		-	NEGOTIATED CEI (%):	6.9%
	o to CIM					
Notes:						
-						
-						
-						
-						

Time and Money Updated	l: 4/21/2017			PA/PO Notes UPDATED:	5/12/2017
Finproj Number	434425-1-52-01 & 434425-	1-52-02		just have striping, a CCTV camera and	l loops to go in - inspection of signa
Contract Number	T5568	Federal Aid Number	5504007P	slated for next week with Orange cou	inty. Have a straightedge correction
Contract Location	SR 436 SR 436 FROM N OF S	SR 50 TO N OF OLD CHENEY HWY		would like to try to pick up some of d	eep marring/surface issues at
Contractor Name	ATLANTIC CIVIL CONSTRUCT	TORS CORP		intersection with correction, as they	could deteriorate down the road (
				pun intended, Ralph may have addition	onal input). Cross slope issues to l
Letting	7/27/2016	Work Begin	1/24/2017	discussed, opinion from EOR back. W	/e'll be fine
Awarded	8/16/2016	Time Begin	1/24/2017		
Execution	8/30/2016	Original Estimated Completion	6/2/2017		
Notice to Proceed	9/28/2016	Adjusted Estimated Completion	6/5/2017		
Service Ending Date	NA				
Contract Days Prog	ress	Contract I	Dollars Progress		
Original Days	130	Original Amount	\$1,275,035.44		
Days Used as of Today	135	Estimate Paid to Date	\$998,420.44		
Present Days	153	Present Amount	\$1,275,035.44		
Contract Day	142 of 153	% Amount Used to Present	78.31%		
% Used	88.24%	Remaining Overrun Funds	\$28,672.10		
	С	ontact Information		Table Below UPDATED:	5/5/2017
	Name	Phone	Email	CPPR/CFPR GRADE:	86-to go up
Resident Engineer (FDOT)	Womick, Todd	407-482-7833	todd.womick@dot.state.fl.us	DBE % (Com%/Pmt%):	2.71/10%/0% (was sup be upo
Construction Project Manager	-	-		ACTUAL CONTRACT TIME:	102 of 130 (+7 W)
Project Adminsitrator	Plantier, Eric	407-482-7847	eric.plantier@dot.state.fl.us	CURRENT CEI EFFICIENCY (%):	N/A
Contract Support Specialist (CSS)	Carpenter, Sandy	-	-	NEGOTIATED CEI (%):	N/A
Go to CIM				CEI GRADE:	N/A
<u>ES</u>					
	•				

-52-01 & 415030-5-52-02 & 415030-5-56-01 Federal Aid Number OM SMITH STREET TO FRANKLIN STREET ENERAL CONTRACTORS, INC Work Begin	N/A 1/3/2017	 Additional depth pipe installation f Received T&M pricing of \$351k. Engir Sanitary sewer near Oviedo Motor connected. Drilled shafts installed, as-built info Masci's fabricator regarding repositio 	neer's estimate \$24k Lodge in place and service preceived. Awaiting info from
OM SMITH STREET TO FRANKLIN STREET ENERAL CONTRACTORS, INC 2016 Work Begin	·	 Sanitary sewer near Oviedo Motor connected. Drilled shafts installed, as-built info 	Lodge in place and service preceived. Awaiting info from
2016 Work Begin	1/3/2017	connected. 3. Drilled shafts installed, as-built info	o received. Awaiting info from
2016 Work Begin	1/3/2017	3. Drilled shafts installed, as-built info	
	1/3/2017	•	
	1/3/2017	Masci's fabricator regarding reposition	
316		Maser's rabilitator regarding reposition	ning of signal heads.
016 Time Begin	1/2/2017	4. Installing 12" water main along rig	nt roadway. Storm installation o
2016 Original Estimated Com	npletion 11/17/2017	hold because Masci did not order 18"	RCP.
.016 Adjusted Estimated Com	mpletion 11/18/2017	5. Time at 36.53%, dollars at 23.2%.	
<u>(</u>	Contract Dollars Progress		
Original Amount	t \$5,373,132.25		
Estimate Paid to Da	Pate \$1,520,454.02		
Present Amount	t \$5,373,132.25		
328 % Amount Used to Pr	resent 28.30%		
3% Remaining Overrun F	Funds \$0.00		
Contact Information		Table Below UPDATED:	4/5/2017
Name Phone	Email	CPPR/CFPR GRADE:	96
nick, Todd 407-482-7833	todd.womick@dot.state.fl.us	DBE % (Com%/Pmt%):	
kes, Jeff 407-482-7835	jeff.oakes@dot.state.fl.us	ACTUAL CONTRACT TIME:	92 of 323
son, Terry 407-622-9476	simpsont@cdmsmith.com	CURRENT CEI EFFICIENCY (%):	N/A (areawide)
nter, Sandy -	-	NEGOTIATED CEI (%):	N/A (areawide)
		CEI GRADE:	N/A (areawide)
	Adjusted Estimated Cor Adjusted Estimated Cor Corporation Corporation Contact Information Contact Information Name Phone nick, Todd kes, Jeff Adjusted Estimated Cor Corporation Present Amount Estimate Paid to D Present Amount Sea Amount Used to Present Amount Remaining Overrun I Contact Information Adjusted Estimated Cor Present Amount Amount Present Amount Amount Present Amount Amount Phone Adjusted Estimated Cor Present Amount Amo	Contract Dollars Progress	Contract Dollars Progress Original Amount \$5,373,132.25 Estimate Paid to Date \$1,520,454.02 Present Amount \$5,373,132.25 328 % Amount Used to Present 28.30% Permaining Overrun Funds \$0.00 Contact Information Contact Information Email Dick, Todd 407-482-7833 todd.womick@dot.state.fl.us kes, Jeff 407-482-7835 jeff.oakes@dot.state.fl.us son, Terry 407-622-9476 simpsont@cdmsmith.com Contract Dollars Progress 5. Time at 36.53%, dollars at 23.2%. 5. Time at 36.53%, dollars at 23.2%.

Time and Money Updated:	4/21/2017			PA/PO Notes UPDATED:	5/12/2017
Finproj Number	432402-2-52-01			underground electric work for intersec	tions done. ITS work next week.
Contract Number	T5579	Federal Aid Number	8886935A	~50% of concrete slab work done. Sid	ewalk grading work about compl
Contract Location	Slab Replacement -	- SR 500 and SR 441		~50% sidewalk in, some MES in. Envir	onmental review was stellar! CP
Contractor Name	GOSALIA CONCRET	TE CONSTRUCTORS, INC.		100.	
Letting	10/26/2016	Work Begin			
Awarded	11/16/2016	Time Begin	2/8/2017		
Execution	12/8/2016	Original Estimated Completion	1/13/2018		
Notice to Proceed	1/9/2017	Adjusted Estimated Completion	1/13/2018		
Service Ending Date	NA				
Contract Days Progre	<u>ss</u>	Contract D	Oollars Progress		
Original Days	340	Original Amount	\$4,191,438.70		
Days Used as of Today	81	Estimate Paid to Date	\$2,086,296.75		
Present Days	341	Present Amount	\$4,191,438.70		
Contract Day	127 of 341	% Amount Used to Present	49.78%		
% Used	23.75%	Remaining Overrun Funds	\$0.00		
		Contact Information		Table Below UPDATED:	5/5/2017
	Name	Phone	Email	CPPR/CFPR GRADE:	pending
Resident Engineer (FDOT)	Womick, Todo	d 407-482-7833	todd.womick@dot.state.fl.us	DBE % (Com%/Pmt%):	10%/72.84+%
Construction Project Manager	-	-		ACTUAL CONTRACT TIME:	86 of 340
Project Adminsitrator	Plantier, Eric	407-482-7847	eric.plantier@dot.state.fl.us	CURRENT CEI EFFICIENCY (%):	N/A
ontract Support Specialist (CSS)	Thorn, Jennife	er -	-	NEGOTIATED CEI (%):	N/A
to CIM				CEI GRADE:	N/A
Construction Project Manager Project Adminsitrator ontract Support Specialist (CSS)	Womick, Todo - Plantier, Eric	d 407-482-7833 - 407-482-7847	todd.womick@dot.state.fl.us	DBE % (Com%/Pmt%): ACTUAL CONTRACT TIME: CURRENT CEI EFFICIENCY (%): NEGOTIATED CEI (%):	1

Time and Money Update	d: 4/21/2017			PA/PO Notes UPDATED:	5/12/2017
17 Finproj Number	433040-1-52-01 8	k 433040-1-52-02 & 433040-1-52-03		paving for separator to start on Tueso	day night. Drilled shaft about 5 weeks
Contract Number	T5581	Federal Aid Number	8791013U	out.	
Contract Location	Traffic Signals - SR	R 434 (Alafaya Trail) from Alexandria Blvd. to Mitchell	Hammock Rd.		
Contractor Name	ATLANTIC CIVIL CO	ONSTRUCTORS CORP			
Letting	12/7/2016	Work Begin			
Awarded	12/28/2016	Time Begin			
Execution	1/6/2017	Original Estimated Completion	9/23/2017		
Notice to Proceed	2/6/2017	Adjusted Estimated Completion	9/23/2017		
Service Ending Date	NA				
Contract Days Prog	ress	Contract D	ollars Progress		
Original Days	230	Original Amount	\$1,118,456.37		
Days Used as of Today	34	Estimate Paid to Date	\$41,035.06		
Present Days	233	Present Amount	\$1,118,456.37		
Contract Day	39 of 233	% Amount Used to Present	3.67%		
% Used	14.59%	Remaining Overrun Funds	\$0.00		
		Contact Information		Table Below UPDATED:	5/5/2017
	Name	Phone	Email	CPPR/CFPR GRADE:	pending
Resident Engineer (FDOT)	Womick, Tod		todd.womick@dot.state.fl.us	DBE % (Com%/Pmt%):	10.00%
Construction Project Manager	-	-	-	ACTUAL CONTRACT TIME:	N/A
Project Adminsitrator	Eric Plantier	r 407-482-7847	eric.plantier@dot.state.fl.us	CURRENT CEI EFFICIENCY (%):	N/A
Contract Support Specialist (CSS)	Carpenter, Sar		<u>-</u>	NEGOTIATED CEI (%):	N/A
Go to CIM		•		CEI GRADE:	N/A
NOTES					
	·				

Time and Money Updated	I: XX-XX-XXXX			PA/PO Notes	UPDATED: 6/1/2017
Finproj Number	238275-8-52-01			Public Meeting May 23,	2017 June 8 Time Begins
Contract Number	T5582	Federal Aid Number	Yes	Precon May 15, 2017 in	OVIEDO !!!
Contract Location	Roadway Realignmen	t - CR 46A from North of Arundel Way to SR 46			
Contractor Name	HALIFAX PAVING, INC				
Letting		Work Begin			
Awarded	3/28/2017	Time Begin			
Execution	4/11/2017	Original Estimated Completion			
Notice to Proceed		Adjusted Estimated Completion			
Service Ending Date	NA				
Contract Days Progr	ress	Contract I	Dollars Progress		
Original Days	650	Original Amount	\$9,883,549.93		
Days Used as of Today	1	Estimate Paid to Date	-		
Present Days	650	Present Amount	\$9,883,549.93		
Contract Day	7 of 650	% Amount Used to Present	-		
% Used	0.15%	Remaining Overrun Funds	\$0.00		
		Contact Information		Table Below UPD	OATED: 6/1/2017
	Name	Phone	Email	CPPR/CFPR GRADE:	
Resident Engineer (FDOT)	Womick, Todd	407-482-7833	todd.womick@dot.state.fl.us	DBE % (Com%/Pmt%):	
Construction Project Manager	-	-	<u>z</u>	ACTUAL CONTRACT TIM	E:
Project Adminsitrator	Navarro, Kim	407-482-7829	kim.navarro@dot.state.fl.us	CURRENT CEI EFFICIENC	Y (%):
Contract Support Specialist (CSS)	White, Patrick	-	-	NEGOTIATED CEI (%):	
,				CEI GRADE:	

Time and Money Updated	d: XX-XX-XXXX			PA/PO Notes	UPDATED: 5/5/2017	
Finproj Number	240216-7-52-01					
Contract Number	E5Y53	Federal Aid Number	N/A			
Contract Location	SR 46 from SR 415	to CR 426 - Safety Project - Bike lanes, turn lanes, lig	hting, etc			
Contractor Name	Halifax					
Letting	5/2/2017	Work Begin				
Awarded	5/22/2017	Time Begin				
Execution	6/7/2017	Original Estimated Completion				
Notice to Proceed		Adjusted Estimated Completion				
Service Ending Date						
Contract Days Prog	ress	Contract Do	ollars Progress			
Original Days	150	Original Amount	\$1,488,299.25			
Days Used as of Today	0	Estimate Paid to Date	-			
Present Days	150	Present Amount	\$1,488,299.25			
Contract Day	- of 150	% Amount Used to Present	-			
% Used	0.00%	Remaining Overrun Funds	\$0.00			
		Contact Information		Table Below UF	PDATED:	
	Name	Phone	Email	CPPR/CFPR GRADE:		
Resident Engineer (FDOT)	Womick, Tode	d 407-482-7833	todd.womick@dot.state.fl.us	DBE % (Com%/Pmt%):	:	
Construction Project Manager	-	-	Ξ.	ACTUAL CONTRACT TI	IME:	
Project Adminsitrator	Long, Charles	407-482-7830	charles.long@dot.state.fl.us	CURRENT CEI EFFICIEN	NCY (%):	
Contract Support Specialist (CSS)	Colon, Nicole	-	-	NEGOTIATED CEI (%):		
Go to CIM				CEI GRADE:		
<u>:s</u>						



Board Meeting Highlights - June 14, 2017

• <u>Chairman's Announcements:</u> Commissioner Bob Dallari opened the meeting at 9:00 a.m. and welcomed everyone. He requested a moment of silence for the 49 Pulse victims before Mayor Gary Bruhn led the Pledge of Allegiance. Commissioner Dallari reported that the TDLCB met May 11, 2017 and Commissioner Clarke would give a report on the meeting.

Commissioner Clarke reported that at the May TDLCB meeting committee members welcomed new member, Dr. Linda Levine Silverman. TDLCB members approved the revised bylaws, the Transportation Disadvantaged Service Plan annual update, the 2017-2018 Rate Calculation Worksheet, and the revised TDLCB Membership Certification. He added that they also endorsed a Mobility Enhancement Grant submission and received a 2017 Legislative Session wrap up.

Commissioner Dallari told Board members that Commissioner VanderLey and Commissioner Bonilla attended the MPOAC Institute in April and asked if Commissioner VanderLey would like to comment on the Institute. Commissioner VanderLey commented that she learned a great deal at the MPOAC Institute and would highly recommend it to other Board members. Commissioner Dallari congratulated Mayor Bruhn on his recent election as President of the Florida League of Mayors. He noted that the Mayor Bruhn would be retiring as the MAC representative on the Board and newly elected MAC Chairman, Council President John Dowless, would be the MAC representative, as of July. Mayor Bruhn received a token of appreciation from the Board.

- MetroPlan Orlando Executive Director's Announcements: Mr. Harry Barley welcomed guests Commissioner Jim Fisher, City of Kissimmee, and Mr. T.J. Fish, Lake-Sumter MPO. He called attention to Commissioner Dallari's election as President of the National Association of Regional Councils (NARC) at the Conference held June 4-7. Mr. Barley noted that Commissioner Constantine also attended the NARC Conference representing the East Central Florida Regional Planning Council. He recognized Mr. Steve Bechtel for his forty years of service as the legal counsel. Mr. Bechtel received a token of appreciation from the MetroPlan Orlando Board and spoke briefly. Mr. Barley reported that air quality information had been included in the supplemental folders. He provided an update on the Orlando International Airport Refresh Study and requested guidance from the Board regarding the uncertain future of the Lake-Sumter MPO.
- Agenda Review: Mr. Barley reported that they were ready to move forward with the agenda.
- Public Comments: None.
- Unanimously Approved Consent Items: A-F.
- Unanimously Approved (Roll Call Conducted), the Proposed Amendments to MetroPlan Orlando's Year 2040 Long Range Transportation Plan.
- Other Business: Preview of the FY 2017/2018-2021/2022 Transportation Improvement Program (TIP) and Preview of the FY 2022/2023-2039-2040 Prioritized Project List.
- Public Comments:
 - Mr. David Bottomley commented on the widening of SR 50 and the condition of the bus stops along that corridor. He suggested that it was a good time to assess the stops and make them ADA compliant, while construction was going on and Metro Bench benches were being updated.
- Next Board Meeting July 12, 2017 at MetroPlan Orlando