

COMMUNITY ADVISORY COMMITTEE AGENDA

November 28, 2018 • 9:30 A.M.



COMMUNITY ADVISORY COMMITTEE MEETING NOTICE

DATE: Wednesday, November 28, 2018

LOCATION: MetroPlan Orlando

David L. Grovdahl Board Room 250 S. Orange Avenue, Suite 200

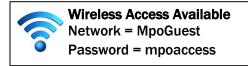
Orlando, FL 32801

**Click here for Directions to Our Office **

TIME: 9:30 a.m.

AGENDA

Thank you for silencing your cell phones during the meeting.



- I. CALL TO ORDER
- II. PLEDGE OF ALLEGIANCE
- III. CHAIRMAN'S COMMENTS Chairman Atlee Mercer
- IV. AGENDA REVIEW Ms. Cynthia Lambert
- V. CONFIRMATION OF QUORUM Ms. Cathy Goldfarb
- VI. PUBLIC COMMENTS ON ACTION ITEMS

Comments from the public will be heard pertaining to <u>Action Items</u> on the agenda for this meeting. People wishing to speak must complete a "Speakers Introduction Card" at the reception desk. Each speaker is limited to two minutes. People wishing to speak on other items will be acknowledged under Agenda Item XI.

VII. ACTION ITEMS

A. Approval of October 24, 2018 Meeting Minutes (Tab 1)

Approval is requested of the October 24, 2018 meeting minutes, provided at Tab 1.

B. FDOT Amendment to Fiscal Year 2018/19 - 2022/23 Transportation Improvement Program: LYNX Roll-Forward and Intersection Projects (Tab 2)

Mr. Keith Caskey, MetroPlan Orlando staff, is requesting the CAC to recommend that the FY 2018/19 - 2022/23 Transportation Improvement Program (TIP) be amended to include five LYNX projects with funds rolling forward from FY 2017/18 to FY 2018/19 and two intersection improvement projects with right-of-way phases added. A letter from FDOT explaining the amendment request is provided in **Tab 2**.

C. Amendment to 2040 Long Range Transportation Plan to Include TIP in Cost Feasible Plan (Tab 3)

Mr. Nick Lepp, MetroPlan Orlando staff, is requesting the CAC to recommend that the 2040 Long Range Transportation Plan (LRTP) be amended to include the TIP in the Cost Feasible Plan. An attachment is provided in **Tab 3**.

D. Election of Officers

Action is requested to approve the Officer Selection Subcommittee's nominations for the CAC Chairman and Vice-Chairman for 2019. Nominations can also be taken from the floor.

VIII. PRESENTATIONS AND STATUS REPORTS

A. Presentation on SunRail Southern Expansion

Ms. Nicola Liquori, SunRail Chief Executive Officer, will present an update on the SunRail southern expansion (Phase 2 South) and the latest ridership information.

B. Presentation on FDOT's FY 2019/20 - 2023/24 Tentative Five Year Work Program (Tab 4)

Ms. Kellie Smith, FDOT, and Mr. Jim Martin, FTE, will present an overview of the new FY 2019/20 - 2023/24 Tentative Five Year Work Program. More information is found at **Tab 4**.

C. Update on Safety & Technology Project

Mr. David Williams, VHB (consultant for FDOT), will present on the latest status of the Advanced Transportation Congestion Management Technology Deployment project in east Orange County.

IX. GENERAL INFORMATION (Tab 5)

A. Comparison of 2017 & 2018 Population Estimates

A spreadsheet and cover memo comparing the 2017 and 2018 population estimates provided by the University of Florida Bureau of Economic and Business Research (BEBR) for the Central Florida region is enclosed.

B. FDOT Monthly Construction Status Report

The latest FDOT monthly construction status report for the Orlando area is enclosed.

C. FY 2017/18 Federally Funded Projects

A list of the highway, transit and aviation projects in the Orlando Urban Area for which federal funding was obligated during FY 2017/18 has been prepared in order to meet the federal requirement for MPOs. This document can be accessed on the MetroPlan Orlando website at the following link: https://metroplanorlando.org/wp-content/uploads/Fed-Projects-1718.pdf

D. MetroPlan Orlando Board Highlights

Highlights from the November 2018 MetroPlan Orlando Board meeting are enclosed.

E. LYNX Press Releases

The latest press releases from LYNX are enclosed for information.

F. Approved 2019 Board/Committee Meeting Schedule

The approved 2019 MetroPlan Orlando Board and Committee Meeting Schedule is enclosed. Please remember to add the 2019 CAC meetings to your calendar!

G. 2019 Calendar

A memo from Mr. Huttmann dated November 2018 along with a copy of MetroPlan Orlando's 2019 appreciation calendar will be provided at the meeting.

X. UPCOMING MEETINGS OF INTEREST

A. Next Community Advisory Committee meeting

The next CAC meeting will be on **January 23, 2019** at 9:30 a.m. As a reminder, the dates of the remaining CAC meetings for 2019 are: 2/27/19, 4/24/19, 5/22/19, 6/26/19, 8/28/19, 10/23/19, 12/4/19.

B. Volunteer Appreciation Reception & Toy Drive

MetroPlan Orlando is holding its Volunteer Appreciation Reception and toy drive for board and committee members, aides, and staff assistants in the MetroPlan Orlando Board Room on Friday, **December 14, 2018** from 2 p.m. to 4 p.m. More information is included in **Tab 5**.

XI. MEMBER COMMENTS

XII. PUBLIC COMMENTS (GENERAL)

XIII. ADJOURNMENT

Public participation is conducted without regard to race, color, national origin, sex, age, disability, religion, or family status. Persons wishing to express concerns, who require special assistance under the Americans with Disabilities Act, or who require language services (free of charge) should contact MetroPlan Orlando by phone at (407) 481-5672 or by email at info@metroplanorlando.org at least three business days prior to the event.

La participación pública se lleva a cabo sin distinción de raza, color, origen nacional, sexo, edad, discapacidad, religión o estado familiar. Las personas que deseen expresar inquietudes, que requieran asistencia especial bajo la Ley de Americanos con Discapacidad (ADA) o que requieran servicios de traducción (sin cargo) deben ponerse en contacto con MetroPlan Orlando por teléfono (407) 481-5672 (marcar 0) o por correo electrónico info@metroplanorlando.org por lo menos tres días antes del evento.



COMMUNITY ADVISORY COMMITTEE MEETING MINUTES

DATE: Wednesday, October 24, 2018

LOCATION: MetroPlan Orlando

250 S. Orange Avenue, Suite 200

Orlando, Florida 32801

TIME: 9:30 a.m.

Chairman Atlee Mercer presided

Members in attendance were:

Ms. Asima Azam, Orange County

Ms. Karolyn Campbell, MetroPlan Appointee

Mr. Jeffrey Campbell, Seminole County

Ms. Sarah Elbadri, City of Orlando

Mr. Russ Hauck, City of Altamonte Springs

Mr. Brady Lessard, City of Sanford

Mr. Hector Lizasuain, Osceola County

Mr. C.J. Maier, MetroPlan Appointee

Mr. Atlee Mercer, Osceola County

Ms. Theresa Mott, City of Apopka

Mr. R.J. Mueller, MetroPlan Appointee

Mr. Thomas O'Hanlon, Seminole County

Mr. Brindley Pieters, Seminole County

Ms. Lisa Portelli, MetroPlan Appointee

Ms. Marissa Salas, MetroPlan Appointee

Mr. Tony Tizzio, Seminole County

Mr. Keith Trace, City of St. Cloud

Mr. Jeff Piggrem for Ms. Venise White,

MetroPlan Appointee

Others in attendance were:

Mr. Jim Martin, Florida's Turnpike Enterprise

Members not in attendance were:

Fr. Jabriel Ballentine, Orange County

Mr. Edmund Cid, City of Kissimmee

Mr. Bill Dehlinger, MetroPlan Appointee

Mr. Gregory Eisenberg, MetroPlan Appointee

Mr. Tyghe (T.J.) Legacy-Cole,

MetroPlan Appointee

Mr. Robert McKey, MetroPlan Appointee

Ms. Kayla Mitchell, MetroPlan Appointee

Ms. Carmen Rasnick, Alternate

Mr. Casmore Shaw, Osceola County

Mr. Dan Stephens, MetroPlan Appointee

Mr. Adam Valencic, MetroPlan Appointee

Mr. Wade Vose, Orange County

Mr. Scott Zubarik, MetroPlan Appointee

Vacant, MetroPlan Appointee

Ms. Kellie Smith, FDOT

Mr. Bruce Detweiler, LYNX

Ms. Julia Holtzhausen, FDOT

Ms. Tara McCue, ECFRPC

Mr. Nick Lepp, MetroPlanOrlando

Mr. Gary Huttmann, MetroPlan Orlando

Mr. Keith Caskey, MetroPlan Orlando

Ms. Elizabeth Whitton, MetroPlan Orlando

Ms. Virginia Whittington, MetroPlan Orlando

Mr. Jason Loschiavo, MetroPlan Orlando

Ms. Cynthia Lambert, MetroPlan Orlando

Ms. Cathy Goldfarb, MetroPlan Orlando

A complete listing of other attendees may be obtained upon request.

I. CALL TO ORDER

Chairman Atlee Mercer called the Community Advisory Committee meeting to order at 9:35 a.m.

II. PLEDGE OF ALLEGIANCE

Mr. Jeffrey Campbell led the Committee in the Pledge of Allegiance.

III. CHAIRMAN'S COMMENTS

Chairman Mercer welcomed everyone. He gave the floor to Mr. Tom O'Hanlon who spoke about his driving experience in his new Tesla.

IV. AGENDA REVIEW

Ms. Cynthia Lambert informed CAC members that Mr. Bruce Detweiler was in attendance representing LYNX. She called attention to supplemental items, which included the most recent MetroPlan Orlando Annual Report, an ITE 2019 calendar and a Seminole County Health Department Bike to Work Day flyer. Ms. Lambert noted that the WiFi network name had changed to MPOGuest.

V. CONFIRMATION OF QUORUM

Ms. Cathy Goldfarb confirmed that a quorum was present.

VI. PUBLIC COMMENTS ON ACTION ITEMS

None.

VII. ACTION ITEMS

A. Approval of August 22, 2018 Meeting Minutes

Approval was requested of the August 22, 2018 meeting minutes, which were provided.

MOTION: Ms. Karolyn Campbell moved for approval of the August 22, 2018 meeting minutes. Mr. Jeffrey Campbell seconded the motion, which passed unanimously.

B. FDOT Amendment to Fiscal Year 2018/19 - 2022/23 Transportation Improvement Program: Sand Lake Road Sidewalk Project

Mr. Keith Caskey, MetroPlan Orlando staff, requested the CAC recommend that the FY 2018/19 - 2022/23 Transportation Improvement Program (TIP) be amended to include a new railroad crossing construction phase for a sidewalk project on Sand Lake Road in Orange County. A letter from FDOT explaining the amendment request was provided.

MOTION: Mr. Tom O'Hanlon moved for approval of the FDOT amendment to the FY 2018/19 - 2022/23 Transportation Improvement Program. Ms. Sarah Elbadri seconded the motion, which passed unanimously.

C. FTE Amendment to FY 2018/19 - 2022/23 23 Transportation Improvement Program: Florida's Turnpike in Osceola County

Mr. Keith Caskey, MetroPlan Orlando staff, requested the CAC to recommend that the FY 2018/19 - 2022/23 TIP be amended to include a project to widen the northbound shoulder of a section of Florida's Turnpike in Osceola County. A letter from Florida's Turnpike Enterprise (FTE) explaining the amendment request was provided. Mr. Atlee Mercer asked what the completion date was for the section referred to in the amendment. Mr. Jim Martin, FTE, responded that he didn't have that information and would research it and let him know.

MOTION: Mr. Tom O'Hanlon moved for approval of the FTE amendment to the FY 2018/19 - 2022/23 Transportation Improvement Program. Ms. Theresa Mott seconded the motion, which passed unanimously.

D. FDOT National Highway System Performance Measures & Targets

Mr. Nick Lepp, MetroPlan Orlando staff, requested the CAC recommend that the MetroPlan Orlando Board support FDOT's National Highway System performance measures and targets. An attachment was provided. Mr. Lepp reviewed the five National Highway System performance measures and targets Safety, Travel Time Reliability, Bridge Condition, Pavement Condition and Transit Asset Management. He noted that a target zero approach is what is used for safety. Mr. Lepp told CAC members that a question was raised at the MetroPlan Orlando Board meeting as to why any percent of "poor" bridge condition was considered acceptable. After researching that question, Mr. Lepp reported that a "0" target would cause all funding to shift to fix that project, so an allowance was made to allow a small percentage above "0" or "poor" to be acceptable. Chairman Mercer asked what the 1.75 and 2.00 figures associated with freight reliability signified. Mr. Lepp responded that those numbers represented the ratio of freight travel time versus actual travel time. Mr. Tom O'Hanlon asked how autonomous vehicles fit in the

performance measures. Mr. Lepp responded that those vehicles fit in under travel time reliability and safety. Ms. Karolyn Campbell asked if autonomous vehicle data was reported directly. Mr. Lepp responded that this was an issue that needed to be addressed.

MOTION: Mr. Tom O'Hanlon moved for approval of recommending that the MetroPlan Orlando Board support FDOT's National Highway System performance measures and targets. Mr. Brindley Pieters seconded the motion, which passed unanimously.

E. Title VI Program: Nondiscrimination & Language Plan

Ms. Cynthia Lambert, MetroPlan Orlando staff, requested the CAC to recommend that MetroPlan Orlando's Title VI Program: Nondiscrimination & Language Plan be approved. An attachment was provided. Ms. Lambert told CAC members that the Title VI Program prohibits discrimination and MetroPlan Orlando is required to adhere to the policy. She reviewed who the protected classes include, how MetroPlan Orlando, which is a majority-minority region, complies and limited English proficiency statistics. Ms. Lambert noted that there is a process for complaints regarding violations of Title VI and originally there had been two separate parts to the Title VI program but that they now have been combined. She provided a maps detailing the environmental justice areas and where the underserved population resided. Chairman Mercer asked for a definition of "underserved" and how MetroPlan Orlando addresses the limited English proficiency issue. Ms. Lambert responded that page 13 of the Title VI document provides a comprehensive definition of "underserved". She added that Spanish is the language of a majority of the limited-English speakers and MetroPlan Orlando prints a number of documents in Spanish.

MOTION: Mr. Tom O'Hanlon moved for approval of MetroPlan Orlando's Title VI Program. Mr. Jeffrey Campbell seconded the motion, which passed unanimously.

F. Appointment of Officer Selection Subcommittee

Action was requested to approve the establishment of a subcommittee to select candidates to serve as the CAC Chairman and Vice-Chairman from January through December 2019. Chairman Mercer requested volunteers, representing all three counties, to serve on the Officer Selection Subcommittee. Mr. Tony Tizzio, Mr. Hector Lizasuain, Ms. Theresa Mott and Ms. Karolyn Campbell volunteered to serve. The Officer Selection Subcommittee will meet immediately preceding the November 28th CAC meeting.

MOTION: Mr. Tom O'Hanlon moved for approval of Officer Selection Subcommittee. Mr. Tony Tizzio seconded the motion, which passed unanimously.

G. Approval of the Proposed 2019 Board/Committee Meeting Schedule

Approval was requested of the 2019 MetroPlan Orlando Advisory Board/Committee Meeting Schedule, a copy of which was provided.

MOTION: Mr. Tom O'Hanlon moved for approval of the 2019 MetroPlan Orlando Advisory Board/Committee Meeting Schedule. Ms. Sarah Elbadri seconded the motion, which passed unanimously.

H. Appointment of Connected and Autonomous Vehicle Readiness Study Steering Committee

Staff requested a volunteer to serve as CAC representative on Connected and Autonomous Vehicle Readiness Study Steering Committee. The Steering Committee will assist staff in selecting a consultant and managing the study. A similar request was made to the Transportation Advisory Committee, Transportation Systems Management and Operations, and Transportation Disadvantaged Local Coordinating Board. The FDOT D5 was also asked to appoint a staff member. Mr. Tom O'Hanlon volunteered to serve as the CAC representative on the Connected and Autonomous Vehicle Readiness Study Steering Committee.

MOTION: Ms. Theresa Mott moved approval of Mr. Tom O'Hanlon serving as the CAC representative on the Connected and Autonomous Vehicle Readiness Study Steering Committee. Ms. Sarah Elbadri seconded the motion, which passed unanimously.

VIII. PRESENTATIONS AND STATUS REPORTS

A. Florida's Coast to Coast Trail & Stakeholder Activities

Ms. Julia Holtzhausen, in-house consultant for FDOT, & Ms. Tara McCue, East Central Florida Regional Planning Council, gave updates on efforts to close the gaps in Florida's Coast to Coast Trail. Highlights included stakeholder activities such as trail branding and wayfinding, economic development activities, and marketing. Ms. Holtzhausen told CAC members that 22 miles of the trail had been completed since the last update last year and of the 13 projects, ongoing SunTrail funding is being used on 6. She reviewed a map of the Coast to Coast Trail that indicated what sections were complete, along with the gaps that still need to be completed and the status of those gaps. Discussion ensued regarding a time frame for completion and the total mileage for the gaps. Ms. Holtzhausen reviewed the remaining gaps and their length, adding that as funding became available, the gaps would be completed. Funding, she noted, was currently programmed through 2025. Ms. Kellie Smith, FDOT, told committee members that there are three tiers for SunTrail funding and the first two are in District V. She added that SunTrail funds cannot be used for purchasing right-of-way.

Ms. Tara McCue provided and update on stakeholder activities. She reported that a stakeholder meeting was held which included presentations from FDOT on the trail progress, the City of Titusville on their redevelopment plans involving the trail and their "Bike/Boat Friendly Business" program and the City of Clermont on their "Meet in the Middle" trail head program and the \$33 million in redevelopment projects downtown. She noted that both Titusville and Clermont are designated DEP Trail Towns. Ms. McCue told CAC members that Visit Florida spoke about how to market the trail and funding opportunities for branding and marketing including a Regional Coop Grant that would involve multi-counties. Other discussions took place, she added, including next steps, a consistent data set, mile/pavement markers, trail safety, grant submission and a trail events calendar. Ms. McCue reported that the next stakeholder meeting is scheduled for the spring of 2019. Chairman Mercer asked what trail safety encompassed. Ms. McCue responded that trail safety involved all aspects of safety including trail crossings, injuries, etc.

B. Health and Sustainability White Paper Series

Ms. Elizabeth Whitton, MetroPlan Orlando staff, provided an overview of the agency's FHWA-

funded INVEST project. Her presentation focused on 3 recently released white papers: Framing the Future, Tran\$formation, and Housing: A Primer for Transportation Professionals. Ms. Whitton told CAC members that MetroPlan Orlando received the INVEST Grant in early 2017 and a three phase project was proposed which included an evaluation, a Summit and a white paper series. She added a Transportation Think-In was held earlier in the year as part of the Summit phase and input on transportation issues was gathered from a diverse group of local stakeholders. Ms. Whitton reported that all that MetroPlan Orlando does was evaluated based on 17 criteria and it was determined that the agency does well in terms of Transportation Systems Management and Operations and Transportation Demand Management; however it does poorly in Access/Affordability, Resiliency and Multimodal/Public Health Issues. Ms. Whitton noted that housing and transportation were the biggest expenses for the population and housing affordability and job/housing imbalance were big issues. She reported that 5 goals transportation influences were identified along with tactics to address each goal and possible sources for future funding. Discussion ensued regarding funding through managed lanes, affordable housing and impact fees, looking at housing unit density, looking at the impact of tourism and increasing car rental fees as a possible funding source.

C. Transit-Oriented Development & Potential SunRail Riders

Ms. Elizabeth Whitton, MetroPlan Orlando staff, shared forthcoming research on the relationship between recent transit-oriented developments and SunRail riders. This research was a collaboration between MetroPlan Orlando and Florida State University. Ms. Whitton reviewed data from the study, the major takeaways, what is needed to increase ridership, recommendations on what can be done as a region to encourage ridership and additional research needed. Discussion ensued regarding when updated data would be available, affordability, the impact of jobs around stations such as Orlando Health and a value capture for SunRail. Ms. Whitton told committee members that new data would be available from the 2020 census and schedule tweaks and employee ridership benefit reductions impacted ridership at Orlando Health. She added that state approval was required to do a value capture.

D. Request for Input on 2019 Legislative Priorities

Ms. Virginia Whittington, MetroPlan Orlando staff, requested input on MetroPlan Orlando's potential legislative priorities for the 2019 legislative session. Ms. Whittington reported that nothing is happening legislatively at this time due to the upcoming elections. She noted that the lobbying team in Tallahassee will work with MetroPlan Orlando on legislative priorities and the Executive Committee had met to discuss priorities for 2019. Ms. Whittington told CAC members that the top priorities remained the same as last year (increase funding for bike/ped safety, advocate for texting while driving legislation, funding for Phase II south quiet zones and flexibility for local option taxes), as well as the items to support and oppose. She added that the rental car surcharge remains on the radar and CAC members could provide additional suggestions either at the meeting or via email to her. Mr. Lizasuain asked if the rental car surcharge could be looked into now in case there was a change in the legislative climate for that item.

IX. GENERAL INFORMATION

A. FDOT Quarterly Variance Report

The latest FDOT Quarterly Variance Report for the Orlando area was provided.

B. FDOT Monthly Construction Status Report

The latest FDOT monthly construction status report for the Orlando area was provided.

C. League of Women Voters Transportation Report Card

A report card from the League of Women Voters on transportation in the MetroPlan Orlando region was provided.

D. MetroPlan Orlando Board Highlights

Highlights from the September 2018 MetroPlan Orlando Board meeting were provided.

E. LYNX Press Releases

The latest press releases from LYNX were provided.

F. Bicycle and Pedestrian Activities Update

The latest update on bicycle and pedestrian activities in the Central Florida region was provided.

G. 2018 Annual Report: Powered by People

The latest MetroPlan Orlando report to the community was provided at the meeting.

X. UPCOMING MEETINGS OF INTEREST

A. Next Community Advisory Committee meeting

The next CAC meeting will be on **November 28, 2018.** Please note that this will be the last meeting of the year.

B. Volunteer Appreciation Reception & Toy Drive

MetroPlan Orlando is holding its volunteer appreciation reception and toy drive for board and committee members, aides and staff assistants in the MetroPlan Orlando Board Room on Friday, December 14, 2018. More details will be provided at a later date.

XI. MEMBER COMMENTS

Mr. Russ Houck commented that he received a response regarding driving record checks for train operators and employers can't go back more than 3 years.

Mr. Tony Tizzio apologized for arriving late to the CAC meeting.

XII. PUBLIC COMMENTS (GENERAL)

Mr. David Bottomley, Orange County resident, commented that Forbes lists Florida as the number two worst place for pedestrians.

XIII. ADJOURNMENT

There being no further business, the meeting adjourned at 11:31 a.m.

Respectfully transcribed and submitted by Ms. Cathy Goldfarb, MetroPlan Orlando.

Approved this 28th day of November 2018.

Mr	Atlee Mercer	Chairman		

Ms. Cathy Goldfarb,

Ms. Cathy Goldfarb, Senior Board Services Coordinator

As required by Section 286.0105, Florida Statutes, MetroPlan Orlando hereby notifies all interested parties that if a person decides to appeal any decision made by MetroPlan Orlando with respect to any matter considered at such meeting or hearing, he or she may need to ensure that a verbatim record is made to include the testimony and evidence upon which the appeal is to be based.



Board Action Fact Sheet

Meeting Date: December 12, 2018

Agenda Item: IX.A (Tab 2)

Roll Call Vote: Yes

Action Requested: FDOT requests approval of an amendment to the FY 2018/19 -

2022/23 Transportation Improvement Program.

Reason: Funding is being rolled forward for five transit projects and being

added for two intersection projects.

Summary/Key Information: Items of particular significance for our Committees and the Board are as follows:

• \$6 million in FTA funds and \$1.5 in LF funds roll forward from FY 2017/18 to FY 2018/19 for a LYNX Capital Assistance/Transit Enhancement project which includes several super stops

- \$5 million in FTA funds and \$1.2 million in LF funds roll forward from FY 2017/18 to FY 2018/19 for a LYNX project to improve State of Good Repair facilities
- \$350,000 in FTA funds and \$937,500 in LF funds roll forward from FY 2017/18 to FY 2018/19 for a LYNX ITS Enhancement project
- \$5.2 million in FTA funds and \$1.3 million in LF funds roll forward from FY 2017/18 to FY 2018/19 for LYNX buses and bus facilities
- \$2.1 million in FTA funds and \$532,781 in LF funds roll forward from FY 2017/18 to FY 2018/19 for LYNX transportation disadvantaged services
- Adds \$288,025 in SU funds for ROW for the intersection improvement project at Alafaya Trail and Corporate Blvd. in Orange County in FY 2018/19
- Adds \$201,000 in SU funds for ROW for the intersection improvement project at Powers Drive and North Lane in Orange County in FY 2018/19

MetroPlan Budget Impact: No

None

Local Funding Impact:

None

Committee Action:

CAC: To be taken up on November 28, 2018 TSMO: To be taken up on November 30, 2018 TAC: To be taken up on November 30, 2018 MAC: To be taken up on December 6, 2018

Staff Recommendation:

Recommends approval

Supporting Information:

These documents are provided at Tab 2:

FDOT letter dated November 14, 2018

Proposed Board Resolution No. 18-18



RICK SCOTT **GOVERNOR**

719 S. Woodland Boulevard DeLand, Florida 32720-6834

MIKE DEW SECRETARY

November 14, 2018

Mr. Gary Huttmann **Executive Director** MetroPlan Orlando 250 South Orange Ave., Suite 200 Orlando, FL 32801

Dear Mr. Huttmann:

Subject:

REQUEST FOR TRANSPORTATION IMPROVEMENT PROGRAM

CHANGES

The Florida Department of Transportation requests the following changes to be made to MetroPlan Orlando's Transportation Planning Organization's Adopted Fiscal Years 2018/2019 – 2022/2023 Transportation Improvement Program (TIP) in coordination with the corresponding changes to the Department's Adopted Work Program. Please make sure that you put the amendment date on your cover page of the amended TIP and the page of the TIP that the project is listed on.

ORANGE COUNTY

FM#246572-1

Orange-CFRTA/LYNX Capital Assist/Transit Enhancement/Section

5307 - Transit Project - Project Sponsor: LYNX

Current TIP Status:

Project is currently in the TIP for Fiscal Years 2018/2019 – 2022/2023.

Current TIP:

Phase	Original Funding	Original Amount	Fiscal Year
	Type		
Transit Capital Grant	FTA (Federal)	\$3,000,000.00	2019
Transit Capital Grant	LF (Local Funds)	\$750,000.00	2019
	TOTAL	\$3,750,000.00	

Proposed Amendment:

Phase	Amended	Amended	Fiscal Year
	Funding Type	Amount =	
Transit Capital Grant	FTA (Federal)	\$9,000,000.00	2019
Transit Capital Grant	LF (Local Funds)	\$2,250,000.00	2019
	TOTAL	\$11,250,000.00	

Difference: \$7,500,000.00

Explanation: These funds rolled forward from Fiscal Year 2017/2018 to Fiscal Year 2018/2019 and will be used for super stops at Rosemont, Florida Mall, Apopka and Pine Hills together with the Fiscal Year 2018/2019 amenities program.

FM#246595-1

Orange-CFRTA/LYNX Facility Improve Equipment FTA – Section 5307 – Transit Project - Project Sponsor: LYNX

Current TIP Status:

Project is currently in the TIP for Fiscal Years 2018/2019 – 2022/2023.

Current TIP:

Phase	Original Funding	Original Amount	Fiscal Year
	Type		
Transit Capital Grant	FTA (Federal)	\$1,000,000.00	2019
Transit Capital Grant	LF (Local Funds)	\$250,000.00	2019
	TOTAL	\$1,250,000.00	

Proposed Amendment:

Phase	Amended	Amended	Fiscal Year
	Funding Type	Amount	
Transit Capital Grant	FTA (Federal)	\$6,000,000.00	2019
Transit Capital Grant	LF (Local Funds)	\$1,450,000.00	2019
	TOTAL	\$7,450,000.00	

Difference: \$6,200,000.00

Explanation: These funds rolled forward from Fiscal Year 2017/2018 to Fiscal Year 2018/2019 and will be used for State of Good Repair facilities.

FM#424253-1

CFRTA/LYNX Section 5309 Capital Improvements – Intelligent Transportation Systems (ITS) Enhancements – Transit Project -Project Sponsor: LYNX

Current TIP Status:

Project is not currently in the TIP for Fiscal Years 2018/2019 – 2022/2023.

Current TIP:

Phase	Original Funding Type	Original Amount	Fiscal Year
Transit Capital Grant	FTA (Federal)	\$0.00	2019
Transit Capital Grant	LF (Local Funds)	\$0.00	2019
	TOTAL	\$0.00	

Proposed Amendment:

Phase	Amended Funding Type	Amended Amount	Fiscal Year
Transit Capital Grant	FTA (Federal)	\$350,000.00	2019
Transit Capital Grant	LF (Local Funds)	\$937,500.00	2019
	TOTAL	\$1,287,500.00	

Difference: \$1,287,500.00

Explanation: These funds rolled forward from Fiscal Year 2017/2018 to Fiscal Year 2018/2019

and will be used for LYNX's ITS projects.

FM#435712-1

Central Florida Regional Transportation Authority/LYNX – Section 5339 - Transit Project - Project Sponsor: LYNX

Current TIP Status:

Project is currently in the TIP for Fiscal Years 2018/2019 – 2022/2023.

Current TIP:

Phase	Original Funding	Original Amount	Fiscal Year
	Type		
Transit Capital Grant	FTA (Federal)	\$2,400,000.00	2019
Transit Capital Grant	LF (Local Funds)	\$600,000.00	2019
	TOTAL	\$3,000,000.00	

Proposed Amendment:

Phase	Amended	Amended	Fiscal Year
	Funding Type	Amount	
Transit Capital Grant	FTA (Federal)	\$7,628,338.00	2019
Transit Capital Grant	LF (Local Funds)	\$1,907,085.00	2019
	TOTAL	\$9,535,423.00	

Difference: \$6,535,423.00

Explanation: These funds rolled forward from Fiscal Year 2017/2018 to Fiscal Year 2018/2019

and will be used for buses and bus facilities.

FM#436029-1

Orange-CFRTA/LYNX Central Florida Regional Transportation Authority FTA Section 5310 - Transit Project - Project Sponsor:

LYNX

Current TIP Status:

Project is not currently in the TIP for Fiscal Years 2018/2019 - 2022/2023.

Current TIP:

Phase	Original Funding Type	Original Amount	Fiscal Year
Transit Capital Grant	FTA (Federal)	\$0.00	2019
Transit Capital Grant	LF (Local Funds)	\$0.00	2019
	TOTAL	\$0.00	

Proposed Amendment:

Phase	Amended	Amended	Fiscal Year
	Funding Type	Amount	
Transit Capital Grant	FTA (Federal)	\$2,108,716.00	2019
Transit Capital Grant	LF (Local Funds)	\$532,781.00	2019
	TOTAL	\$2,641,497.00	

Difference: \$2,641,497.00

Explanation: These funds rolled forward from Fiscal Year 2017/2018 to Fiscal Year 2018/2019

and will be used for transportation disadvantaged services.

FM#435526-1 State Road 434 (Alafaya Trail) at Corporate Boulevard – Intersection Improvement Project - Project Sponsor: Orange County

Current TIP Status:

Project is currently in the TIP for Fiscal Years 2018/2019 - 2022/2023 but a Right of Way Phase needed to be added for Fiscal Year 2018/2019.

Current TIP:

Phase	Original Funding Type	Original Amount	Fiscal Year
Right of Way (In-House)	SU (Federal)	\$0.00	2019
Right of Way	SU (Federal)	\$0.00	2019
	TOTAL	\$0.00	

Proposed Amendment:

Phase	Amended Funding Type	Amended Amount	Fiscal Year
Right of Way (In-House)	SU (Federal)	\$1,000.00	2019
Right of Way	SU (Federal)	\$287,025.00	2019
	TOTAL	\$288,025.00	-

Difference: \$288,025.00

Explanation: Upon this project going through the Priority Projects Programming Process it was discovered that a right of way phase would need to be added for this project. Orange County has requested the funding from MetroPlan Orlando for the Quadrangle Corporation parcel and it was approved.

FM#435527-1 Powers Drive at North Lane – Intersection Improvement Project - Project Sponsor: Orange County

Current TIP Status:

Project is currently in the TIP for Fiscal Years 2018/2019 – 2022/2023 but a Right of Way Phase needed to be added for Fiscal Year 2018/2019.

Current TIP:

Phase	Original Funding Type	Original Amount	Fiscal Year
Right of Way (In-House)	SU (Federal)	\$0.00	2019
Right of Way	SU (Federal)	\$0.00	2019
	TOTAL	\$0.00	

Proposed Amendment:

Phase	Amended Funding Type	Amended Amount	Fiscal Year
Right of Way (In-House)	SU (Federal)	\$1,000.00	2019
Right of Way	SU (Federal)	\$200,000.00	2019
	TOTAL	\$201,000.00	

Difference: \$201,000.00

Explanation: Upon this project going through the Priority Projects Programming Process it was discovered that a right of way phase would need to be added for this project. Orange County has requested the funding from MetroPlan Orlando for two corner clip parcels and it was approved.

Sincerely,

Rakinya Hinson, MPO Liaison

Planning & Environmental Management Administrator

District Five

cc: Keith Caskey, Managing of Planning Services, MetroPlan Orlando

Kellie Smith, Government Liaison Administrator



RESOLUTION NO. 18-18

SUBJECT:

Amendment to the FY 2018/19 - 2022/23 Transportation Improvement Program

WHEREAS, the Orlando Urbanized Area Metropolitan Planning Organization (MPO), d.b.a. MetroPlan Orlando, is the duly designated and constituted body responsible for carrying out the urban transportation planning and programming process for the Orlando Urbanized Area, including the Transportation Improvement Program; and

WHEREAS, the Florida Department of Transportation (FDOT) is requesting to amend the FY 2018/19 - 2022/23 Transportation Improvement Program (TIP) in accordance with the MetroPlan Orlando Internal Operating Procedures; and

WHEREAS, the requested amendment is described as follows:

Orange County

- FM #2465721 LYNX Section 5307 Capital Assist/Transit Enhancement Super Stops Funding consists of \$6,000,000 in FTA funds and \$1,500,000 in LF funds rolling forward from FY 2017/18 to FY 2018/19;
- FM #2465951 LYNX Section 5307 Improve Facilities/Equipment State of Good Repair Funding consists of \$5,000,000 in FTA funds and \$1,200,000 in LF funds rolling forward from FY 2017/18 to FY 2018/19;
- FM #4242531 LYNX Section 5309 Capital Improvements Intelligent Transportation Systems Enhancements Funding consists of \$350,000 in FTA funds and \$937,500 in LF funds rolling forward from FY 2017/18 to FY 2018/19;
- FM #4357121- LYNX Section 5339 Buses & Bus Facilities Funding consists of \$5,228,338 in FTA funds and \$1,307,085 in LF funds rolling forward from FY 2017/18 to FY 2018/19;
- FM #4360291- LYNX Section 5310 Transportation Disadvantaged Services Funding consists of \$2,108,716 in FTA funds and \$532,781 in LF funds rolling forward from FY 2017/18 to FY 2018/19;
- FM #4355261 SR 434 (Alafaya Trail) at Corporate Boulevard Intersection Improvement Project Funding consists of \$288,025 in SU funds for right-of-way in FY 2018/19;
- FM #4355271 Powers Drive at North Lane Intersection Improvement Project Funding consists of \$201,000 in SU funds for right-of-way in FY 2018/19; and

WHEREAS, the requested amendment described above is consistent with MetroPlan Orlando's project priorities and currently adopted Long Range Transportation Plan.

Resolution No. 18-18 Page 2 of 2

NOW, THEREFORE, BE IT RESOLVED by the MetroPlan Orlando Board that the Florida Department of Transportation's amendments to the FY 2018/19 - 2022/23 Transportation Improvement Program be approved as requested.

Passed and duly adopted at a regular meeting of the MetroPlan Orlando Board on the 12^{th} day of December, 2018.

Certificate

The undersigned duly qualified as Chairman of the MetroPlan Orlando Board certifies that the foregoing is a true and correct copy of a Resolution adopted at a legally convened meeting of the MetroPlan Orlando Board.

	Honorable Cheryl L. Grieb, Chairwoman
Attest:	
Pathy Goldfarh, Sr. Roard Services Coordinator	

Cathy Goldfarb, Sr. Board Services Coordinator and Recording Secretary



Board Action Fact Sheet

Meeting Date: December 14, 2018

Agenda Item: IX.A (Tab 3)

Roll Call Vote: Yes

Action Requested: MetroPlan Orlando Staff requests approval of an amendment to the

2040 Long Range Transportation Plan to include the 2016 – 2020 Transportation Improvement Program (TIP) into the budget allocation

table located in the LRTP appendix.

Reason: In accordance with 23 CFR 450 .322(a), and discussed in the

November 2012 FHWA/FTA LRTP expectations letter, the LRTP must show projects and funding for the entire time period covered by the

LRTP, from the base year to the horizon year

Summary/Key Information: Items of particular significance for our Committees and the Board are

as follows:

 The Adopted LRTP Document includes all programed and committed projects, this amendment just adds cost details by

phase that wasn't included previously

The following amendments do not remove any projects assumed to be Cost Feasible by 2040, this is an administrative amendment.

MetroPlan Budget Impact: None

Local Funding Impact: None

Committee Action: CAC: to be determined

TSMO: to be determined TAC: to be determined MAC: to be determined

Staff Recommendation: Recommends approval

Supporting Information: These documents are provided at Tab 3:

2040 Cost Feasible Table with TIP – 8.5 x 11 (attached) 2040 Cost Feasible Table with TIP – 11 x 17 (see web link)

MetroPlan Orlando YEAR 2040 LONG RANGE TRANSPORTATION PLAN Priority Project Costs (\$000's) by Phase Year of Expenditure (YOE)

												Budg	get Alloc	ation by	Year (\$0	00's)					
Priority	Roadway		То	Improvement	Distance / Units:	2015 LRE	Phase	2015 Total	2016 - 2020 TIP	Phase	2020 Total	2021 - 2025 Pha	2025 P	roject 2026 - Cost 2030	Ph	2030 I	Project Cost	2031 - 2040	Phase	2040 Project Cost	Unfunded Phase Project Cost
1	SR 50	E. of SR 417	E. Old Cheney Hwy.	Widen to 6 Lanes	5.95	\$ 9,787 \$ 19,574 \$ 68,508 \$ 97,868	PD&E PE ROW CST	195,736	s - s - s - s 111,570	PD&E PE ROW CST	111,570		s			s	-			s -	s -
2	SR 50	SR 429	E. of West Oaks mall	Widen to 6 Lanes	2.56	\$ 3,136 \$ 6,271 \$ 21,950 \$ 31,357	PD&E PE ROW CST	62,714	\$ - \$ - \$ - \$ 35,747	PD&E PE ROW CST	35,747		s			s	-			s -	s -
3	SR 482/Sand Lake Rd	Turkey Lake Rd.	W. of John Young Pkwy	Widen to 6 Lanes	6.50	\$ 4,460 \$ 8,921 \$ 31,222 \$ 44,603	PD&E PE ROW CST	89,205	\$ - \$ - \$ - \$ 50,847	PD&E PE ROW CST	50,847		s			s				s -	s .
4	SR 500/ US 192	Aeronoutical Blvd.	CR 532 / Nova Rd	Widen to 6 Lanes	7.20	\$ 3,980 \$ 7,961 \$ 27,863 \$ 39,804	PD&E PE ROW CST	79,608	\$ - \$ - \$ - \$ 45,377	PD&E PE ROW CST	45,377		s			s	-			s -	s -
5	SR 46	Mellonville Ave	SR 415	Widen to 4 Lanes	2.64	\$ 1,865 \$ 2,798 \$ 3,730 \$ 13,322	PD&E PE ROW CST	21,715	\$ - \$ - \$ - \$ 15,187	PD&E PE ROW CST	15,187		s			s	-			s -	s -
6	SR 434/Forest City Rd	Edgewater Dr	Orange/Seminole Co. Line	Widen to 6 Lanes	2.09	\$ 1,340 \$ 2,009 \$ 2,679 \$ 9,569	PD&E PE ROW CST	15,597	\$ - \$ - \$ - \$ 10,909	PD&E PE ROW CST	10,909		s			s	-			s -	s -
7	SR 423/John Young Pkwy	SR 50	Shader Rd	Widen to 6 Lanes	2.20	\$ 1,412 \$ 2,118 \$ 2,824 \$ 10,087	PD&E PE ROW CST	16,442	\$ - \$ - \$ - \$ 11,499	PD&E PE ROW CST PD&E	11,499		s			s	-			s -	s -
8	SR 434	at CR 427		Improve Intersection	1.00	\$ 42 \$ 63 \$ 84 \$ 300	PD&E PE ROW CST	489	\$ 48 \$ 72 \$ 96 \$ 342	PE ROW CST	557		s			s	-			s -	s -
9	SR 434	Range Line Rd	US 17/92	Multimodal Context/Sensitive Improvements	2.10	\$ 588 \$ 882 \$ - \$ 4,200	PD&E PE ROW CST	5,670	\$ 670 \$ 1,005 \$ - \$ 4,788	PD&E PE ROW CST	6,464		s			s	-			s -	s -
10	Hoagland Blvd Phase 2	US 17/92	5th St	Widen to 4 Lanes/Realign	2.57	\$ 1,817 \$ 2,725 \$ 3,634 \$ 12,979	PD&E PE ROW CST	21,155	\$ - \$ - \$ - \$ 14,795	PD&E PE ROW CST	14,795		s			s	-			s -	s -
11	SR 414/Maitland Blvd	1-4	Maitland Ave	Widen to 6 Lanes	1.39	\$ 892 \$ 1,338 \$ 1,784 \$ 6,373	PD&E PE ROW CST	10,388	\$ - \$ - \$ 2,034 \$ 7,265	PD&E PE ROW CST	9,300		s			s	-			s -	s -
12	SR 434	Smith St	Franklin St	Widen to 4 Lanes - Phase 1	0.40	\$ 283 \$ 424 \$ 566 \$ 2,020	PD&E PE ROW CST	3,293	\$ - \$ - \$ - \$ 2,303	PD&E PE ROW CST	2,303		s			s	-			s -	s -
13	SR 426/CR 419	Pine Ave	Avenue B	Widen to 4 Lanes - Phase 2	1.30	\$ 919 \$ 1,379 \$ 1,838 \$ 6,565	PD&E PE ROW CST	10,701	\$ 1,048 \$ 1,572 \$ - \$ -	PD&E PE ROW CST	2,619	\$ - \$ - \$ 2,335 R \$ 8,338	ROW \$	10,672		s	-			s -	s -
14	CR 419	Avenue B	W of Lockwood Blvd	Widen to 4 Lanes - Phase 3	1.70	\$ 1,202 \$ 1,803 \$ 2,404 \$ 8,585	PD&E PE ROW CST	13,994	\$ 1,370 \$ 2,055 \$ - \$ -	PD&E PE ROW CST	3,425	\$ - \$ - \$ 3,053 R \$ 10,903	ROW \$	13,956		s	-			s -	s -
15	SR 50	E Old Cheney Hwy	SR 520	Widen to 6 Lanes	5.50	\$ 3,530 \$ 5,296 \$ 7,061 \$ 25,218	PD&E PE ROW CST	41,105	\$ 4,025 \$ 6,037 \$ - \$ -	PD&E PE ROW CST	10,062	\$ - \$ - \$ 8,967 R \$ 32,026	ROW \$ 4	10,994		s	-			s -	s .

MetroPlan Orlando YEAR 2040 LONG RANGE TRANSPORTATION PLAN Priority Project Costs (\$000's) by Phase Year of Expenditure (YOE)

													Budget Al	llocation by \	ear (\$000	's)				
Priority	Roadway	From	То	Improvement	Distance / Units:	2015 LRE	Phase	2015 Total	2016 - 2020 TIP	Phase	2020 Total	2021 - 2025	20 Phase	25 Project 2026 - Cost 2030	Phase	2030 Projec Cos	t 2031 - t 2040	2040 Project Phase Cost		Unfunded Project Cost
16	Innovation Way North / Dowden Rd Ext	SR 417	SR 528 / Beachline Exwy	New 4 Lane Roadway	3.20	\$ 3,087 \$ 4,630 \$ 6,173 \$ 22,048	PD&E PE ROW CST	35,938	\$ 3,519 \$ 5,278 \$ 7,038 \$ -	PD&E PE ROW CST	15,835	\$ - \$ - \$ - \$ 28,001	\$ CST	28,001		s -		s -	s	
17	SR 46	SR 415	CR 426	Safety Improvements - Phase 1	7.50	\$ 126 \$ 189 \$ 252 \$ 900	PD&E PE ROW CST	1,467	\$ - \$ - \$ - \$ -	PD&E PE ROW CST	-	\$ 152 \$ 229 \$ 320 \$ 1,143	PD&E PE ROW CST	1,844		s -		s -	s	
18	SR 436	Newburyport Ave	CR 427/Ronald Reagan Blvd	Intersection Improvements	1.00	\$ 49 \$ 74 \$ 98 \$ 350	PD&E PE ROW CST	571	\$ - \$ - \$ -	PD&E PE ROW CST	-	\$ 59 \$ 89 \$ 124 \$ 445	PD&E PE ROW CST	717				s -	s	
19	SR 15/Conway Rd	at Gatlin Ave		Add Turn Lanes	1.00	\$ 42 \$ 63 \$ 84 \$ 300	PD&E PE ROW CST	489	\$ - \$ - \$ -	PD&E PE ROW CST	-	\$ 51 \$ 76 \$ 107 \$ 381	PD&E PE ROW CST	615				s -	s	
20	SR 500/US 441	at Piedmont Wekiva Rd	0	Add Turn Lanes	1.00	\$ 49 \$ 74 \$ 98 \$ 350	PD&E PE ROW CST	571	\$ - \$ - \$ -	PD&E PE ROW CST	-	\$ 59 \$ 89 \$ 124 \$ 445	PD&E PE ROW CST	717				s -	s	
21	SR 424/Edgewater Dr	at SR 423/Lee Rd	0	Add Turn Lanes	1.00	\$ 42 \$ 63 \$ 84 \$ 300	PD&E PE ROW CST	489	\$ - \$ - \$ -	PD&E PE ROW CST	-	\$ 51 \$ 76 \$ 107 \$ 381	PD&E PE ROW CST	615				s -	s	
22	SR 500/US 441	at Plymouth Sorrento Rd	0	Add Turn Lanes	1.00	\$ 42 \$ 63 \$ 84 \$ 300	PD&E PE ROW CST	489	\$ - \$ - \$ -	PD&E PE ROW CST	-	\$ 51 \$ 76 \$ 107 \$ 381	PD&E PE ROW CST	615				s -	s	
23	SR 527/Orange Ave	SR 482/Sand Lake Rd	SR 15/Hoffner Ave	Multimodal Context/Sensitive Improvements	1.80	\$ 504 \$ 756 \$ - \$ 3,600	PD&E PE ROW CST	4,860	\$ - \$ - \$ -	PD&E PE ROW CST	-	\$ 610 \$ 915 \$ - \$ 4,572	PD&E PE \$	6,097				s -	s	
24	SR 434/Alafaya Tr	SR 50	McCulloch Rd	Multimodal Context/Sensitive Improvements	3.00	\$ 840 \$ 1,260 \$ - \$ 6,000	PD&E PE ROW CST	8,100	\$ - \$ - \$ -	PD&E PE ROW CST	-	\$ 1,016 \$ 1,525 \$ - \$ 7,620	PD&E PE \$ CST	10,161				s -	s	
25	SR 424/Edgewater Dr	at SR 426/Fairbanks Ave	0	Add Turn Lanes	1.00	\$ 42 \$ 63 \$ 84 \$ 300	PD&E PE ROW CST	489	\$ - \$ - \$ -	PD&E PE ROW CST	-	\$ 51 \$ 76 \$ 107 \$ 381	PD&E PE ROW CST	615				s -	s	
26	SR 426/Aloma Ave	SR 436	Orange/Seminole Co. Line	Multimodal Context/Sensitive Improvements	1.50	\$ 420 \$ 630 \$ - \$ 3,000	PD&E PE ROW CST	4,050	\$ - \$ - \$ -	PD&E PE ROW CST	-	\$ 508 \$ 762 \$ - \$ 3,810	PD&E PE \$	5,081				s -	s	
27	SR 423/Lee Rd	at I-4	0	Add Turn Lanes	1.00	\$ 42 \$ 63 \$ 84 \$ 300	PD&E PE ROW CST	489	\$ - \$ - \$ -	PD&E PE ROW CST	-	\$ 51 \$ 76 \$ 107 \$ 381	PD&E PE ROW CST	615		s -		s -	s	
28	SR 50	N Tampa Ave	Hughey Ave	Multimodal Context/Sensitive Improvements	1.40	\$ 392 \$ 588 \$ - \$ 2,800	PD&E PE ROW CST	3,780	S - S - S -	PD&E PE ROW CST	-	\$ 474 \$ 711 \$ - \$ 3,556	PD&E PE \$ CST	4,742		· .		s -	s	
29	SR 500/US 441	US 192	Osceola Pkwy	Multimodal Context/Sensitive Improvements	2.25	\$ 630 \$ 945 \$ - \$ 4,500	PD&E PE ROW CST	6,075	s - s - s -	PD&E PE ROW CST	-	\$ 762 \$ 1,143 \$ - \$ 5,715	PD&E PE \$ CST	7,621		s -		s -	s	
30	SR 527/Orange Ave	Pineloch Ave	Anderson St	Multimodal Context/Sensitive Improvements	1.80	\$ 504 \$ 756 \$ - \$ 3,600	PD&E PE ROW CST	4,860	\$ - \$ - \$ - \$ -	PD&E PE ROW CST	-	\$ 610 \$ 915 \$ - \$ 4,572	PD&E PE \$ CST	6,097		s -		s -	s	

MetroPlan Orlando

YEAR 2040 LONG RANGE TRANSPORTATION PLAN Priority Project Costs (\$000's) by Phase Year of Expenditure (YOE)

													Budget I	Allocation	by Yea	r (\$000's)				
Priority	Roadway	From	То	Improvement	Distance / Units:	2015 LRE	Phase	2015 Tota	2016 - 2020 TIP	Phase	2020 Total	2021 - 2025	Phase	2025 Project 2 Cost 2	2026 - 2030	2 Phase	030 Project Cost	2031 - 2040	Phase	2040 Project Cost	Unfunde Phase Project Cos
31	SR 527/Orange Ave	SR 50	Princeton St	Multimodal Context/Sensitive Improvements	1.30	\$ 364 \$ 546 \$ - \$ 2,600	PD&E PE ROW CST	3,510	s - s - s -	PD&E PE ROW CST	-	\$ 440 \$ 661 \$ - \$ 3,302	PD&E PE S	4,403		s	-		s		s -
32	US 17/92	SR 50	Princeton St	Multimodal Context/Sensitive Improvements	1.20	\$ 336 \$ 504 \$ - \$ 2,400	PD&E PE ROW CST	3,240	s - s - s -	PD&E PE ROW CST	-	\$ 407 \$ 610 \$ - \$ 3,048	PD&E PE \$	4,064		\$	-		s		s -
33	SR 15/600/US 17/92 &Lee Rd Ext	Norfolk Ave SR15/600/US 17/92	Monroe St/Denning Dr	Constr medians/improve Intersection/Extend Road	2.25	\$ 2,170 \$ 3,256 \$ 4,341 \$ 15,503	PD&E PE ROW CST	\$ 25,269	S - S - S -	PD&E PE ROW CST	-	\$ 2,626 \$ 3,939 \$ - \$ -	PD&E PE \$	6,565	\$ - \$ - \$ 6,511 \$ 23,254	ROW S	29,765		s		s -
34	SR 46	SR 415	CR 426	Widen to 4 Lanes - Phase 2	7.50	\$ 5,303 \$ 7,954 \$ 10,605 \$ 37,875	PD&E PE ROW CST	61,736	S - S - S -	PD&E PE ROW CST	-	\$ 6,416 \$ 9,624 \$ - \$ -	PD&E PE \$	16,040	\$ - \$ - \$ 15,908 \$ 56,813	ROW S	72,720		s		s .
35	John Young Pkwy	Pleasant Hill Rd	Portage St	Widen to 6 Lanes	2.20	\$ 1,412 \$ 2,118 \$ 2,824 \$ 10,087	PD&E PE ROW CST	16,442	s - s - s -	PD&E PE ROW CST	-	\$ 1,709 \$ 2,563 \$ - \$ -	PD&E PE \$	4,272	\$ - \$ - \$ 4,237 \$ 15,131	ROW S	19,367		s	-	s .
36	SR 535	US 192	Orange/Osceola Co. Line	Widen to 6 Lanes (2 miles)	2.00	\$ 1,284 \$ 1,926 \$ 2,568 \$ 9,170	CST	\$ 14,947	S - S - S -	PD&E PE ROW CST	-	\$ 1,553 \$ 2,330 \$ - \$ -	PD&E PE \$	3,883	\$ - \$ - \$ 3,851 \$ 13,755	ROW S	17,606		s		s .
37	SR 535	Orange/Osceola Co. Line	1-4	Widen to 8 Lanes (1.5 miles)	1.50	\$ 1,110 \$ 1,665 \$ 2,220 \$ 7,928	CST	12,922	S - S - S -	PD&E PE ROW CST	-	\$ 1,343 \$ 2,014 \$ - \$ -	PD&E PE \$	3,357	\$ - \$ - \$ 3,330 \$ 11,891	ROW S	15,221		s		s .
38	SR 438/Silver Star Rd	SR 429	Bluford Ave	Widen to 4 Lanes	0.90	\$ 636 \$ 954 \$ 1,273 \$ 4,545	PD&E PE ROW CST	7,408	S - S - S -	PD&E PE ROW CST	-	\$ 770 \$ 1,155 \$ - \$ -	PD&E PE \$	1,925	\$ - \$ - \$ 1,909 \$ 6,818	ROW S	8,726		s		s .
39	SR 436	US 17/92	Wilshire Dr	Widen to 8 Lanes/Multimodal Context/Sensitive Imp	1.00	\$ 740 \$ 1,110 \$ 1,480 \$ 5,285	PD&E PE ROW CST	8,615	\$ - \$ - \$ -	PD&E PE ROW CST	-	\$ 895 \$ 1,343 \$ - \$ -	PD&E PE \$	2,238	\$ - \$ - \$ 2,220 \$ 7,928	ROW S	10,147		s		s .
40	SR 434	SR 417	Mitchell Hammock Rd	Widen to 4 Lanes	3.60	\$ 2,545 \$ 3,818 \$ 5,090 \$ 18,180	CST	\$ 29,633	\$ - \$ - \$ -	PD&E PE ROW CST	-	\$ 3,080 \$ 4,620 \$ - \$ -	PD&E PE \$	7,699	\$ - \$ - \$ 7,636 \$ 27,270	ROW S	34,906		s		s .
41	US 17/92	SR 417	SR 46/1st St	Multimodal Context/Sensitive Improvements	2.80	\$ 784 \$ 1,176 \$ - \$ 5,600	PD&E PE ROW CST	7,560	\$ - \$ - \$ - \$ -	PD&E PE ROW CST	-	\$ 949 \$ 1,423 \$ - \$ -	PD&E PE \$	2,372	s - s - s - \$ 8,400	\$ CST	8,400		s		s .
42	SR 436	Orlando International Airport	Orange/Seminole Co. Line	Multimodal/Context/Sensitive Improvements to incl BRT	11.00	\$ 3,080 \$ 4,620 \$ - \$ 22,000	PD&E PE ROW CST	\$ 29,700	S - S - S -	PD&E PE ROW CST	-	\$ 3,727 \$ 5,590 \$ - \$ -	PD&E PE \$	9,317	s - s - s - s 33,000	\$ CST	33,000		s		s .
43	SR 436	1-4	US 17/92	Multimodal Context/Sensitive Improvements	3.00	\$ 840 \$ 1,260 \$ - \$ 6,000	PD&E PE ROW CST	8,100	\$ - \$ - \$ -	PD&E PE ROW CST	-	\$ 1,016 \$ 1,525 \$ - \$ -	PD&E PE \$	2,541	s - s - s - \$ 9,000	\$ CST	9,000		s		s .
44	SR 551/Goldenrod Rd	SR 408	SR 50	Multimodal Context/Sensitive Improvements	2.00	\$ 560 \$ 840 \$ - \$ 4,000	PD&E PE ROW CST	5,400	\$ - \$ - \$ -	PD&E PE ROW CST	-	\$ 678 \$ 1,016 \$ - \$ -	PD&E PE \$	1,694	s - s - s - \$ 6,000	\$ CST	6,000		s		s .
45	SR 50	Orange Ave	Bumby Ave	Multimodal Context/Sensitive Improvements	1.50	\$ 420 \$ 630 \$ - \$ 3,000	PD&E PE ROW CST	4,050	\$ - \$ - \$ -	PD&E PE ROW CST	-	\$ 508 \$ 762 \$ - \$ -	PD&E PE \$	1,271	s - s - s - \$ 4,500	\$ CST	4,500		s	-	s .

MetroPlan Orlando YEAR 2040 LONG RANGE TRANSPORTATION PLAN Priority Project Costs (\$000's) by Phase Year of Expenditure (YOE)

												Budget	Allocation	n by Yea	r (\$000	's)				
Priority	Roadway	From	То	Improvement	Distance / Units:	2015 LRE Pha	ase 2015 Tota	2016 - I 2020 TIP	Phase 2020		21 - 25	Phase	2025 Project : Cost :	2026 - 2030	Phase	2030 Projec Cos	t 2031 - t 2040	Phase	2040 Project Cost	Unfunded Phase Project Cost
46	US 17/92	Shepard Rd	Dog Track Rd	Multimodal Context/Sensitive Improvements	2.50	\$ - R	PE \$ 6,750	s - s - s -	PD&E PE ROW CST	- s - s	847 1,271 -	PD&E PE	\$ 2,118	\$ - \$ - \$ - \$ 7,500	CST	\$ 7,500			s -	s -
47	SR 436	Orlando International Airport	Orange/Seminole Co. Line	Multimodal Context/Sensitive Improvements	11.00	\$ 4,620 \$ - R	PE \$ 29,700	s - s - s -	PD&E PE ROW CST	- - - - - -	3,727 5,590 -	PD&E PE	\$ 9,317	S - S - S - S 33,000	CST	\$ 33,000			s -	s -
48	SR 436	Wilshire Dr	Orange/Seminole Co. Line	Multimodal Context/Sensitive Improvements	3.50	\$ 1,470 \$ - R	PE \$ 9,450	s - s - s -	PD&E PE ROW CST	- - - - - - -	1,186 1,779	PD&E PE	\$ 2,965	S - S - S - S 10,500	CST	\$ 10,500			s -	s -
49	SR 482/Sand Lake Rd	SR 500/US 441	SR 527/Orange Ave	Multimodal Context/Sensitive Improvements	2.30	\$ 966 \$ - R	PE \$ 6,210	s - s - s -	PD&E PE ROW CST	- s s	779 1,169 -	PD&E PE	\$ 1,948	s - s - s - \$ 6,900	CST	\$ 6,900			s -	s -
50	SR 50	Bumby Ave	Old Cheney Hwy	Multimodal Context/Sensitive Improvements	1.90	\$ 798 \$ - R	PE \$ 5,130	s - s - s -	PD&E PE ROW CST	- - s	644 966 -	PD&E PE	\$ 1,609	s - s - s - \$ 5,700	CST	\$ 5,700			s -	s -
51	SR 500/US 441	1-4	SR 50	Multimodal Context/Sensitive Improvements	3.00	\$ 1,260 \$ - R	PE \$ 8,100	s - s - s -	PD&E PE ROW CST	- - - - - -	1,016 1,525 -	PD&E PE	\$ 2,541	s - s - s - s 9,000	CST	\$ 9,000			s -	s -
52	SR 435/Kirkman Rd	SR 482/Sand Lake Rd	SR 50	Multimodal Context/Sensitive Improvements	7.00	\$ 2,940 \$ - Ri \$ 14,000	PE \$ 18,900	s - s - s -	PD&E PE ROW CST	s s s	2,372 3,557 -	PD&E PE	\$ 5,929	s - ! s - s - s 21,000	CST CST	\$ 21,000			s -	s -
53	SR 434	Maitland Blvd	SR 436	Multimodal Context/Sensitive Improvements	2.00	\$ 840 \$ - R \$ 4,000	PE \$ 5,400	s - s - s -	PD&E PE ROW CST	- s s	678 1,016 -	PD&E PE	\$ 1,694	s - s - s - \$ 6,000	CST	\$ 6,000			s -	s -
54	US 17/92	Lake Mary Blvd	Airport Rd	Widen to 6 Lanes	1.00	\$ 963 \$ 1,284 R	PE \$ 7,474	s - s - s -	PD&E PE ROW CST	- s s	777 1,165 -	PD&E PE	\$ 1,942	\$ - \$ - \$ 1,926 \$ 6,878	ROW	\$ 8,803			s -	s -
55	SR 500/US 441	SR 50	Clarcona-Ocoee Rd	Convert roadway segment from rural to urban	4.80	\$ 1,084 \$ - R	PE \$ 6,966	s - s - s -	PD&E PE ROW CST	- - s	874 1,311 -	PD&E PE	\$ 2,185	s - s - s - \$ 7,740	CST	\$ 7,740			s -	s -
56	SR 50	SR 435/Kirkman Rd	N Tampa Ave	Multimodal Context/Sensitive Improvements	3.10	\$ 1,302 \$ - R	PE \$ 8,370	s - s - s -	PD&E PE ROW CST	- - - - - -	1,050 1,575 -	PD&E PE	\$ 2,626	s - s - s - \$ 9,300	CST	\$ 9,300			s -	s -
57	SR 434	SR 436	Montgomery Rd	Widen to 6 Lanes	2.50	\$ 2,407 \$ 3,210 R	PE \$ 18,684	s - s - s -	PD&E PE ROW CST	- - - - - -	1,942 2,913 -	PD&E PE	\$ 4,854	\$ - \$ - \$ 4,814 \$ 17,194	ROW	\$ 22,008			s -	s -
58	US 17/92	at Pleasant Hill Rd	0	Inters Improv -Potent Flyover/Crossover Diverted Left turn lanes	1.00	\$ 6,300 \$ 8,400 R	PE \$ 48,900	S - S - S -	PD&E PE ROW CST	s s s	5,082 7,623 -	PD&E PE	\$ 12,705	\$ - \$ - \$ 12,600 \$ 45,000	ROW CST	\$ 57,600			s -	s -
59	SR 414	Orange Co. Line	SR 434/Forest City Rd Ramps	Widen to 6 Lanes	1.13	\$ 1,088 \$ 1,451 R	PE \$ 8,445	S - S - S -	PD&E PE ROW CST				s -	\$ 994 \$ 1,491 \$ - \$ -	PD&E PE	\$ 2,484	\$ - \$ - \$ 2,771 \$ 9,896		\$ 12,667	s -
60	North-South Rd	Osceola County Line	Wewahootee Rd	New 4 Lane	5.30	\$ 7,669 \$ 10,225 R	PE \$ 59,523	s - s - s -	PD&E PE ROW CST	-			s -	\$ 7,004 \$ 10,506 \$ - \$ -	PD&E PE	\$ 17,510	\$ - \$ - \$ 19,529 \$ 69,747	KUW	\$ 89,277	s -

MetroPlan Orlando

YEAR 2040 LONG RANGE TRANSPORTATION PLAN Priority Project Costs (\$000's) by Phase Year of Expenditure (YOE)

													Budget	Allocation	n by Year	- (\$000's	s)				
Priority	Roadway	From T		Improvement	Distance / Units:	2015 LRE	Phase		2016 - I 2020 TIP	Phase		2021 - 2025	Phase	2025 Project Cost	2026 - 2030	Phase 2	030 Project 2 Cost 2	2031 - 2040	Phase 20	040 Project Cost	Unfunded Phase Project Cost
61	Orange Ave	Osceola County Line	Town Center Blvd	Widen to 4 Lanes	1.22	\$ 863 \$ 1,294 \$ 1,725 \$ 6,161	CST	\$ 10,042	s - s - s -	CST	\$ -			-	\$ 1,182 \$ 1,773 \$ • \$ •	PD&E PE \$	2,954	\$ - \$ - \$ 3,295 \$ 11,768	ROW \$	15,062	s -
62	Goldsboro Community Gateway	SR 46	Persimmon Ave. / 8th St.	New 2 Lane Access Road	0.52	\$ 349 \$ 524 \$ 699 \$ 2,496	PD&E PE ROW CST	\$ 4,068	S - S - S -	PE ROW CST	\$ -		5	-	\$ 479 \$ 718 \$ - \$ -	PD&E PE \$	1,197	\$ - \$ - \$ 1,335 \$ 4,767	ROW \$	6,102	s -
63	Dillard St.	SR 50	Plant St.	4 Lanes to 2 Lanes Multimodal Context Sensitive Project	1.00	\$ 280 \$ 420 \$ - \$ 2,000	PD&E PE ROW CST	\$ 2,700	s - s - s -	PD&E PE ROW CST	\$ -				\$ 384 \$ 575 \$ - \$ -	PD&E PE \$	959	\$ - \$ - \$ - \$ 3,820	\$ CST	3,820	s -
64	SR 419	Edgemon Ave	US 17-92	Widen to 4 Lanes	1.63	\$ 1,152 \$ 1,729 \$ 2,305 \$ 8,232	CST	\$ 13,417	s - s - s -	PD&E PE ROW CST	\$ -		5		\$ 1,579 \$ 2,368 \$ - \$ -	PD&E PE \$	3,947	\$ - \$ - \$ 4,402 \$ 15,722	ROW \$	20,124	\$.
65	SR 434	CR 427/Ronald Reagan Blvd	Rangeline Rd	Widen to 6 Lanes	0.96	\$ 616 \$ 924 \$ 1,232 \$ 4,402	PD&E PE ROW CST	\$ 7,175	s - s - s -	PD&E PE ROW CST	\$ -				\$ 844 \$ 1,266 \$ - \$ -	PD&E PE \$	2,111	\$ - \$ - \$ 2,354 \$ 8,407	ROW \$	10,761	s -
66	SR 434	SR 417	Mitchell Hammock Rd	Widen to 4 Lanes	3.60	\$ 2,545 \$ 3,818 \$ 5,090 \$ 18,180	PD&E PE ROW CST	\$ 29,633	s - s - s -	PD&E PE ROW CST	\$ -					s		\$ 3,971 \$ 7,292 \$ 9,723 \$ 34,724	PD&E PE ROW CST	55,709	s -
67	SR 436	US 17-92	Wilshire Dr	Widen to 8 Lanes	1.02	\$ 755 \$ 1,132 \$ 1,509 \$ 5,391	CST	\$ 8,787	s - s - s -	ROW	\$ -		2			s		\$ 1,177 \$ 2,162 \$ 2,883 \$ 10,296	PD&E PE ROW \$	16,519	\$.
68	SR 426	Orange Co. Line/Old Howell Branch Rd	Tuskawilla Rd	Widen to 6 Lanes	1.15	\$ 738 \$ 1,107 \$ 1,476 \$ 5,273	PD&E PE ROW CST	\$ 8,595	\$ - \$ - \$ -		\$ -		2			\$		\$ 1,152 \$ 2,115 \$ 2,820 \$ 10,071	PD&E PE ROW CST	16,157	s ·
69	US 17-92	Lake Mary Blvd S	SR 417 (Greeneway)	Widen to 6 Lanes	1.06	\$ 680 \$ 1,021 \$ 1,361 \$ 4,860	CST	\$ 7,922	\$ - \$ - \$ -	ROW	\$ -		2			\$		\$ 1,061 \$ 1,949 \$ 2,599 \$ 9,283	PD&E PE ROW \$	14,893	s .
70	US 441 (Orange Blossom Tr)	SR 50 (Colonial Dr)	John Young Pkwy	Widen to 6 Lanes	3.63	\$ 2,330 \$ 3,495 \$ 4,660 \$ 16,644	CST	\$ 27,129	s - s - s -	ROW	\$ -		\$			\$		\$ 3,635 \$ 6,676 \$ 8,901 \$ 31,789	PD&E PE ROW \$	51,001	s ·
71	SR 434	Wekiva Springs Rd/Montgomery Rd	SR 436	Widen to 6 Lanes	2.50	\$ 1,605 \$ 2,407 \$ 3,210 \$ 11,463	PD&E PE ROW CST	\$ 18,684	\$ - \$ - \$ -		\$ -		2			\$		\$ 2,503 \$ 4,598 \$ 6,130 \$ 21,893	PD&E PE ROW CST	35,125	s .
72	Conway Rd	Judge Rd	Hoffner Rd	Widen to 6 Lanes	1.00	\$ 642 \$ 963 \$ 1,284 \$ 4,585	PD&E PE ROW CST	\$ 7,474	s - s - s -	PE	\$ -		2			s		\$ 1,001 \$ 1,839 \$ 2,452 \$ 8,757	PD&E PE ROW \$	14,050	\$.
73	SR 434	Edgemon Ave	US 17-92	Widen to 6 Lanes	1.06	\$ 680 \$ 1,021 \$ 1,361 \$ 4,860	PD&E PE ROW CST	\$ 7,922	s - s - s -	PD&E PE ROW CST	\$ -		5			s	-	\$ 1,061 \$ 1,949 \$ 2,599 \$ 9,283	PD&E PE ROW \$	14,893	\$.
74	SR 46	Monroe Rd	Airport Blvd	Widen to 6 Lanes	1.50	\$ 963 \$ 1,444 \$ 1,926 \$ 6,878	CST	\$ 11,210	s - s - s -	PD&E PE ROW CST	\$ -		\$			s		\$ 1,502 \$ 2,759 \$ 3,678 \$ 13,136	PD&E PE ROW \$	21,075	\$ -
75	SR 46	SR 415	CR 426	Widen to 4 Lanes	7.50	\$ 5,303 \$ 7,954 \$ 10,605 \$ 37,875	PD&E PE ROW CST	\$ 61,736	\$ - \$ - \$ - \$ -	PD&E PE ROW CST	\$ -		\$			s		\$ 8,272 \$ 15,192 \$ 20,256 \$ 72,341	PD&E PE ROW CST	116,060	ş .

MetroPlan Orlando

YEAR 2040 LONG RANGE TRANSPORTATION PLAN Priority Project Costs (\$000's) by Phase Year of Expenditure (YOE)

													Budget Allocatio	on by Y	ear (\$000's)				
Priority	Roadway	From	То	Improvement	Distance / Units:	2015 LRE	Phase		2016 - 1 2020 TIP	Phase		2021 - 2025	2025 Projec Phase Cos	t 2026 - t 2030	Phase 2	030 Project Cost	2031 - 2040	20 Phase	40 Project Cost	Unfunded Phase Project Cost
76	SR 436	Orange Co. Line	East of Lake Harriet Dr	Widen to 8 Lanes	2.40	\$ 1,776 \$ 2,664 \$ 3,552 \$ 12,684	CST	\$ 20,675	s -	ROW	\$ -		s .		s		\$ 2,770 \$ 5,088 \$ 6,783 \$ 24,226	PD&E PE ROW CST	38,868	\$ ·
77	SR 436	Weathersfield Ave	Lynchfield Ave	Add EB Lane	0.50	\$ 14 \$ 21 \$ 28 \$ 100	PD&E PE ROW CST	\$ 163	\$ - \$ - \$ -	PE ROW CST	\$ -		s -		s		\$ 22 \$ 40 \$ 53 \$ 191	PD&E PE ROW \$	306	\$.
78	Conway Rd	McCoy Rd	Judge Rd	Widen to 6 Lanes	0.82	\$ 526 \$ 790 \$ 1,053 \$ 3,760	PD&E PE ROW CST	\$ 6,128	\$ - \$ - \$ -	PD&E PE ROW CST	\$ -		s -		s		\$ 821 \$ 1,508 \$ 2,011 \$ 7,181	PD&E PE ROW CST	11,521	\$ ·
79	Plant St (SR 438)	9th St	West Crown Point Ro	Widen to 4 Lanes	1.95	\$ 1,379 \$ 2,068 \$ 2,757 \$ 9,848	PD&E PE ROW CST	\$ 16,051	\$ - \$ - \$ -	PD&E PE ROW CST	\$ -		s -		s		\$ 2,151 \$ 3,950 \$ 5,266 \$ 18,809	PD&E PE ROW ST	30,176	\$ -
80	Vineland Rd (SR 535)	US 192	Orange County Line	Widen to 6 Lanes	1.06	\$ 680 \$ 1,021 \$ 1,361 \$ 4,860	PD&E PE ROW CST	\$ 7,922	\$ - \$ - \$ -	PD&E PE ROW CST	\$ -		s -		s		\$ 1,061 \$ 1,949 \$ 2,599 \$ 9,283	PD&E PE ROW CST	14,893	\$ -
81	SR 60	US 441	SR 91 (Florida's Turnpike)	Widen to 6 Lanes	0.40	\$ 257 \$ 385 \$ 514 \$ 1,834	PD&E PE ROW CST	\$ 2,989	S - S - S -		\$ -		s -		s		\$ 401 \$ 736 \$ 981 \$ 3,503	PD&E PE ROW CST	5,620	s -
82	US 17-92	Polk County Line	CR 532 (Osceola- Polk Line Rd)	Widen to 4 Lanes	0.94	\$ 665 \$ 997 \$ 1,329 \$ 4,747	PD&E PE ROW CST	\$ 7,738	\$ - \$ - \$ -	ROW	\$ -		s -		s		\$ 1,037 \$ 1,904 \$ 2,539 \$ 9,067	PD&E PE ROW \$	14,546	\$ -
83	US 17-92	CR 532 (Osceola- Polk Line Rd)	Old Tampa Hwy	Widen to 4 Lanes	0.67	\$ 474 \$ 711 \$ 947 \$ 3,384	PD&E PE ROW CST	\$ 5,515	\$ - \$ - \$ -	ROW	\$ -		s -		s		\$ 739 \$ 1,357 \$ 1,809 \$ 6,462	PD&E PE ROW CST	10,368	\$ -
84	US 17-92	Old Tampa Hwy	Poinciana Blvd	Widen to 4 Lanes	2.86	\$ 2,022 \$ 3,033 \$ 4,044 \$ 14,443	PD&E PE ROW CST	\$ 23,542	\$ - \$ - \$ -	ROW	\$ -		s -		s		\$ 3,154 \$ 5,793 \$ 7,724 \$ 27,586	PD&E PE ROW ST	44,258	\$.
85	US 17-92	Poinciana Blvd	Ham Brown Rd	Widen to 4 Lanes	1.47	\$ 1,039 \$ 1,559 \$ 2,079 \$ 7,424	PD&E PE ROW CST	\$ 12,100	\$ - \$ - \$ -	ROW	\$ -		s -		s		\$ 1,621 \$ 2,978 \$ 3,970 \$ 14,179	PD&E PE ROW ST	22,748	s ·
86	US 17-92	Ham Brown Rd	Pleasant Hill Rd	Widen to 6 Lanes	1.65	\$ 1,059 \$ 1,589 \$ 2,118 \$ 7,565	PD&E PE ROW CST	\$ 12,331	\$ - \$ - \$ -	PE	\$ -		s -		s		\$ 1,652 \$ 3,034 \$ 4,046 \$ 14,450	PD&E PE ROW CST	23,182	s ·
87	US 17/92 John Young Pkwy	Portage St	US 192/Vine St	Widen to 6 Lanes	1.11	\$ 713 \$ 1,069 \$ 1,425 \$ 5,089	PD&E PE ROW CST	\$ 8,296	\$ - \$ - \$ -	PE	\$ -		s -		s		\$ 1,112 \$ 2,041 \$ 2,722 \$ 9,721	PD&E PE ROW \$	15,595	\$ -
88	US 192	Nova Rd (CR 532)	Pine Grove Rd	Widen to 6 Lanes	1.29	\$ 828 \$ 1,242 \$ 1,656 \$ 5,915	PD&E PE ROW CST	\$ 9,641	\$ - \$ - \$ -	PD&E PE ROW CST	\$ -		s .		s		\$ 1,292 \$ 2,372 \$ 3,163 \$ 11,297	PD&E PE ROW CST	18,124	\$ -
89	US 441	W Columbia Ave	Carroll St	Multimodal Context/Sensitive Improvements	1.20	\$ 336 \$ 504 \$ - \$ 2,400	PD&E PE ROW CST	\$ 3,240	\$ - \$ - \$ -	PD&E PE ROW CST	\$ -		s -		s		\$ 524 \$ 963 \$ - \$ 4,584	PD&E PE \$ CST	6,071	\$ -
90	US 441	US 192	W Columbia Ave	Multimodal Context/Sensitive Improvements	0.29	\$ 81 \$ 122 \$ - \$ 580	PD&E PE ROW CST	\$ 783	\$ - \$ - \$ -	PD&E PE ROW CST	\$ -		s -		s		\$ 127 \$ 233 \$ - \$ 1,108	PD&E PE \$ CST	1,467	\$ -

MetroPian Orlando YEAR 2040 LONG RANGE TRANSPORTATION PLAN Priority Project Costs (\$000's) by Phase Year of Expenditure (YOE)

91 US 441 Carroll St Osceola Pkwy Multimodal Context/Sensitive Improvements 0.76										Budget Allocation	n by Year (\$000's)			
1	Priority	Roadway	From	То	Improvement		20 2015 LRE Phase 2015 Total 20:	116 - 120 TIP Phase	2021 - 2020 Total 2025	2025 Project	2026 - 2030 Project 2		Unfunded	Unfunded Phase Project Cost
Q2	91	US 441	Carroll St	Osceola Pkwy		0.76	\$ 319 PE \$ - ROW \$ 2,052 S	- PE ROW \$	-	s -	s .	\$ 610 PE \$. 3,845		s -
SR 60 Polk Co. Line U5 411 Widen to 4 Lanes 19.68 \$ 2.207 \$ 16.996 \$	92	US 441	Osceola Pkwy	Orange Co. Line		0.71	\$ 298 PE \$ - ROW \$ 1,917 S	- PE . ROW \$	-	s -	s .	\$ 570 PE \$. \$ 3,592		ş .
### Capacity Program Estimates (Table 1) Capacity Program Estimates (Table 2) That Funds - Road Ranging Coll Funds THA Funds - Road Ranging Coll Funds THA Funds - Road Ranging Coll Funds That Funds (Tranit - 13%) That Funds (Tranit - 13%) That Funds (Road - 13%) That Funds (Road - 13%) That Funds (Tranit - 13%) The Funds (Tranit -	93	SR 60	Polk Co. Line	US 441	Widen to 4 Lanes	19.68	\$ 20,871 PE \$ 27,828 ROW \$ 161,996 S	- PE . ROW \$	-	s -	s .		\$ 63,168	ROW \$ 291,603
Transit Crable 1) Capacity Program Estimates (Table 1) Capacity Program Estimates (Table 2) That Aurida - Assa Ranger (S. Marinda Program) That Funds (Transit 1738)							•			1.21	1.37	1.56		1.85
Budget \$ \$ \$ \$ \$ \$ \$ \$ \$ \$ \$ \$ \$ \$ \$ \$ \$ \$ \$						Inflation Rates								2.27
Budget + Carry Forward Romaining Budget \$ \$. \$ \$. \$ 977.600 \$ \$. \$. \$. \$. \$. \$. \$. \$. \$.					Year of Expenditure	(YOE) Total Cost	\$ 1,249,372 \$		346,495 \$	263,846	\$ 505,571	\$ 800,179		\$ 291,603
Project Cost \$ \$. \$. \$. \$. \$. \$. \$. \$. \$.									- s				←	
Remaining Budget S					Budget + Carry Forward F									
Capacity Program Estimates (Table 1) Other Arterial Construction/ROW \$ 2021-2025 2026-2030 2031-2040 Other Arterial Construction/ROW \$ 305,800 \$ 337,400 \$ 738,100 Transit \$ 200,500 \$ 201,000 \$ 442,000 TMA Estimates (Table 2) Total TMA Funds Total TMA Funds \$ 123,200 \$ 123,200 \$ 246,400 TMA Funds-Road Rampers (0.5 Million per Year) \$ 3,175 \$ 3,750 \$ 4,775 TMA Funds-Capacity \$ 120,000 \$ 119,600 \$ 241,655 TMA Funds (Highway - 348) \$ 40,808.50 \$ 40,613 \$ 82,152.50 TMA Funds (Transit - 318) \$ 126,004 \$ 128,004 \$ 128,000 \$ 246,600 TMA Funds (Transit - 318) \$ 126,004 \$ 128,004 \$ 128,000 \$ 241,055 TMA Funds (Transit - 318) \$ 126,004 \$ 128,004 \$ 128,000 \$ 241,055 TMA Funds (Transit - 318) \$ 126,004 \$ 128,004 \$ 128,000 \$ 248,0							5							
S 356,800 \$ 337,400 \$ 738,100 \$ 738,100 \$ 738,100 \$ 738,100 \$ 738,100 \$ 738,100 \$ 742,000														
Transit \$ 200,500 \$ 210,800 \$ 442,000 TMA Estimates (Table 2) Total TIMA Funds \$ 123,200 \$ 123,200 \$ 246,400 TIMA Funds - Road Rangers (0.5 Million per Year) \$ 3,175 \$ 3,750 \$ 4,775 TMA Funds - Capacity \$ 120,005 \$ 119,450 \$ 241,655 TMA Funds (Hymbays - 348) \$ 40,808,50 \$ 40,011 \$ 82,152,50 TMA Funds (Transit - 31%) \$ 1,869 \$ 1,889 \$ 3,820,07					Capacity Program Est	imates (Table 1)				2021-2025	2026-2030	2031-2040		
TMA Estimates (Table 2) Total TMA Funds \$ 123,200 \$ 123,200 \$ 246,400 TMA Funds - Road Rangers (0.5 Million per Year) \$ 3,175 \$ 3,750 \$ 4,775 TMA Funds - Capacity \$ 120,025 \$ 119,450 \$ 241,625 TMA Funds (Highway - 34%) \$ 40,808,50 \$ 40,613 \$ 82,152,50 TMA Funds (Highway - 34%) \$ 12,650,64 \$ 12,950,05 \$ 25,467 TMA Funds (Bike/Ped - 15%) \$ 1,898 \$ 1,899 \$ 3,820,09					Other Arterial C				\$					
Total TMA Funds (D.5 Million per Year) \$ 123,200 \$ 123,200 \$ 246,400 \$ 17MA Funds - Road Rangers (D.5 Million per Year) \$ 3,175 \$ 3,750 \$ 4,775 \$ 4,775 \$ 17MA Funds - Capacity \$ 120,025 \$ 119,450 \$ 241,625 \$ 148,605 \$ 440,808.50 \$ 440,808.50 \$ 440,808.50 \$ 440,808.50 \$ 440,808.50 \$ 440,808.50 \$ 12,550.00 \$ 12,550.00 \$ 12,550.00 \$ 12,550.00 \$ 12,550.00 \$ 1,899 \$ 1,899 \$ 1,899 \$ 1,899 \$ 3,820.09						Transit			\$	200,500	\$ 210,800	\$ 442,000		
TMA Funds - Road Rangers (0.5 Million per Year) \$ 3,175 \$ 3,750 \$ 4,775 TMA Funds - Capacity \$ 120,025 \$ 119,450 \$ 241,625 TMA Funds (Highway - 345) \$ 40,808.50 \$ 40,611 \$ 82,152.50 TMA Funds (Transit - 31%) \$ 12,650.64 \$ 12,590.03 \$ 25,467 TMA Funds (Bike/Ped - 15%) \$ 1,898 \$ 1,899 \$ 3,820.09					TMA Est	imates (Table 2)								
TMA Funds - Capacity \$ 120,025 \$ 119,450 \$ 241,625 TMA Funds (Highway - 34%) \$ 40,808,50 \$ 40,613 \$ 82,152,50 TMA Funds (Transit - 31%) \$ 12,650,44 \$ 112,900,03 \$ 25,467 TMA Funds (Bike/Ped - 15%) \$ 1,898 \$ 1,899 \$ 3,820,09									\$					
TMA Funds (Highway - 34%) \$ 40,808.50 \$ 40,613 \$ 82,152.50 TMA Funds (Transit - 31%) \$ 12,650.64 \$ 12,590.03 \$ 25,467 TMA Funds (Bites/Ped - 15%) \$ 1,899 \$ 1,899 \$ 3,220.09									\$					
TMA Funds (Transit - 31%) \$ 12,650.64 \$ 12,590.03 \$ 25,467 TMA Funds (Bike/Ped - 15%) \$ 1,898 \$ 1,899 \$ 3,820.09									\$					
TMA Funds (Bike/Ped - 15%) \$ 1,896 \$ 1,896 \$ 3,820.09									\$					
									s					
									s					

397,609 \$

378,013 \$

820,253

Total State/Federal Funds for Priority Highway Projects



Florida's Turnpike Enterprise Tentative Five-Year Work Program - FY 2019/20 through FY 2023/24 Summary of Projects FDOT District Five



DISTRICT FIVE PROJECT OVERVIEW

Florida's Turnpike Enterprise continues to make significant project investments in District Five. In FY 2018 and FY 2019, Turnpike projects total over \$396 million within Brevard, Osceola, Orange, Lake, Seminole, and Sumter Counties.

The following summarizes project phase information that is referenced in subsequent project tables.

Phase		Funding Code
ENV	Environmental	C2, C8
PDE	Project Development and Environment	21, 22
PE	Preliminary Engineering	31, 32
ROW	Right of Way	41, 43, 45, 4B
RRU	Railroad and Utilities	56, 57
CST	Construction	52, 53, 54, 58, 61, 62

Summary of Major Project Funding by Project Type

The table below summarizes the funding programmed for the major Turnpike projects in the Tentative Five-Year Work Program (FY 2019/20 through FY 2023/24) that are located in District Five.

Droject Type		5 Year Total					
Project Type	FY 2020	FY 2021	FY 2022	FY 2023	FY 2024	J Teal Total	
New Interchange	\$2,956,000	\$7,110,000	\$56,524,000	\$1,550,000	\$0	\$68,140,000	
Add Lanes & Reconstruction	\$1,243,000	\$176,961,000	\$510,097,000	\$6,900,000	\$0	\$695,201,000	
Interchange Improvements	\$5,191,000	\$4,100,000	\$101,497,000	\$0	\$180,987,000	\$291,775,000	
Resurfacing	\$84,986,000	\$102,544,000	\$69,187,000	\$0	\$0	\$256,717,000	
Other	\$10,643,000	\$0	\$13,905,000	\$0	\$0	\$24,548,000	
All-Electronic Tolling	\$15,700,000	\$0	\$0	\$0	\$0	\$15,700,000	
Total	\$120,719,000	\$290,715,000	\$751,210,000	\$8,450,000	\$180,987,000	\$1,352,081,000	



Florida's Turnpike Enterprise Tentative Five-Year Work Program - FY 2019/20 through FY 2023/24 Summary of Projects FDOT District Five



Summary of Major Projects by County

The major Turnpike project expenditures by county in the Tentative Five-Year Work Program are shown in the following table. The five-year funding amount for All-Electronic Tolling (AET) Phase 8 (\$15,700,000), a major regional project spanning Palm Beach, Martin, St. Lucie, and Indian River Counties in District Four, Okeechobee County in District One, and Osceola County in District Five, is included in the "Regional" row.

County		5 Year Total				
County	FY 2020	FY 2021	FY 2022	FY 2023	FY 2024	5 Teal Total
Lake	\$1,364,000	\$130,161,000	\$264,975,000	\$0	\$0	\$396,500,000
Orange	\$35,103,000	\$87,855,000	\$70,988,000	\$1,550,000	\$180,987,000	\$376,483,000
Osceola	\$40,558,000	\$18,098,000	\$415,247,000	\$6,900,000	\$0	\$480,803,000
Seminole	\$25,185,000	\$15,178,000	\$0	\$0	\$0	\$40,363,000
Sumter	\$2,809,000	\$39,423,000	\$0	\$0	\$0	\$42,232,000
Regional	\$15,700,000	\$0	\$0	\$0	\$0	\$15,700,000
Total	\$120,719,000	\$290,715,000	\$751,210,000	\$8,450,000	\$180,987,000	\$1,352,081,000

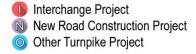
Lake County Projects



Widen the Turnpike / SR 91 between Orange / Lake County Line (MP 274.2) and Minneola (MP 279) FPN: 435785-1

The project widens a segment of the Turnpike / SR 91 between the Orange / Lake County Line and the Minneola interchange. The project will increase the number of travel lanes from four to eight. The widening includes infrastructure improvements to accommodate the future implementation of express lanes. Work includes pavement widening, and milling and resurfacing. Project Length: 4.8 miles

Phase		5 Year Total				
Filase	FY 2020	FY 2021	FY 2022	FY 2023	FY 2024	5 Teal Total
RRU	\$20,000	\$0	\$0	\$0	\$0	\$20,000
CST	\$0	\$126,697,000	\$900,000	\$0	\$0	\$127,597,000
Total	\$20,000	\$126,697,000	\$900,000	\$0	\$0	\$127,617,000









Florida's Turnpike Enterprise Tentative Five-Year Work Program - FY 2019/20 through FY 2023/24 Summary of Projects FDOT District Five





Widen the Turnpike / SR 91 between Minneola (MP 279) and US 27 (MP 289.3) FPN: 435786-1

The project widens a segment of the Turnpike / SR 91 between the Minneola interchange and US 27. The widening will increase the number of travel lanes from four to eight. The project will increase the number of travel lanes from four to eight. The widening includes infrastructure improvements to accommodate the future implementation of express lanes. Work includes pavement widening, milling and resurfacing, and interchange improvements at Leesburg / Tavares / US 27 / SR 19 (MP 285). Project Length: 10.3 miles

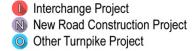
Dhaca		5 Voor Total				
Phase FY	FY 2020	FY 2021	FY 2022	FY 2023	FY 2024	5 Year Total
ROW	\$0	\$3,464,000	\$0	\$0	\$0	\$3,464,000
RRU	\$0	\$0	\$2,450,000	\$0	\$0	\$2,450,000
CST	\$0	\$0	\$248,061,000	\$0	\$0	\$248,061,000
Total	\$0	\$3,464,000	\$250,511,000	\$0	\$0	\$253,975,000



Resurface the Turnpike / SR 91 from MP 288.7 to MP 297.9 FPN: 440295-1,-2

The project resurfaces a segment of the Turnpike / SR 91 from MP 288.7 to MP 297.9. Work includes milling and resurfacing, guardrail installation, signing, and pavement marking improvements. Project Length: 9.2 miles

Dhaca		5 Veer Tetal				
Phase	FY 2020	FY 2021	FY 2022	FY 2023	FY 2024	5 Year Total
PE	\$1,344,000	\$0	\$0	\$0	\$0	\$1,344,000
CST	\$0	\$0	\$13,564,000	\$0	\$0	\$13,564,000
Total	\$1,344,000	\$0	\$13,564,000	\$0	\$0	\$14,908,000









Orange County Projects



Widen the Turnpike / SR 91 between Clermont / SR 50 (MP 273) and Orange / Lake County Line (MP 274.2)

FPN: 435784-1

The project widens a segment of the Turnpike / SR 91 between south of Clermont / SR 50 and the Orange / Lake County Line. The project will increase the number of travel lanes from four to eight. The widening includes infrastructure improvements to accommodate the future implementation of express lanes. The project will be combined with Lake County project (FPN: 435785-1) and will extend north to Minneola (MP 278). Project Length: 1.2 miles

Dhaca		5 Voor Total				
Phase	FY 2020	FY 2021	FY 2022	FY 2023	FY 2024	5 Year Total
CST	\$0	\$46,800,000	\$2,700,000	\$0	\$0	\$49,500,000
Total	\$0	\$46,800,000	\$2,700,000	\$0	\$0	\$49,500,000



New Interchange on the Turnpike / SR 91 at Sand Lake Road / SR 482 (MP 257)

FPN: 433663-1

The project constructs a new interchange on the Turnpike / SR 91 at Sand Lake Road / SR 482. This will be a full interchange, with access to/from the Turnpike / SR 91 in both the northbound and southbound directions.

Phase			Fiscal Year			5 Year Total
	FY 2020	FY 2021	FY 2022	FY 2023	FY 2024	5 Teal Total
ENV	\$0	\$110,000	\$0	\$0	\$0	\$110,000
ROW	\$2,956,000	\$0	\$0	\$0	\$0	\$2,956,000
RRU	\$0	\$7,000,000	\$0	\$0	\$0	\$7,000,000
CST	\$0	\$0	\$56,524,000	\$1,550,000	\$0	\$58,074,000
Total	\$2,956,000	\$7,110,000	\$56,524,000	\$1,550,000	\$0	\$68,140,000



Resurface the Turnpike / SR 91 from MP 259.9 to MP 265.3

FPN: 440293-1,-2

The project resurfaces a segment of the Turnpike / SR 91 from MP 259.9 to MP 265.3. Work includes milling and resurfacing, guardrail installation, signing, and pavement marking improvements. Project Length: 5.4 miles

Phase		5 Year Total				
Filase	FY 2020	FY 2021	FY 2022	FY 2023	FY 2024	5 Teal Total
CST	\$20,329,000	\$0	\$0	\$0	\$0	\$20,329,000
Total	\$20,329,000	\$0	\$0	\$0	\$0	\$20,329,000

Interchange Project
 New Road Construction Project
 Other Turnpike Project

P Partnership Project
R Resurfacing Project
All-Electronic Tolling (AET)

M Add Lanes Project







Resurface the Turnpike / SR 91 from MP 265.3 to MP 269.4 FPN: 439457-5

The project resurfaces a segment of the Turnpike / SR 91 from MP 265.3 to MP 269.4. Work includes milling and resurfacing, guardrail installation, signing, and pavement marking improvements. Project Length: 4.1 miles

Dhaoa		5 Voor Total				
Phase	FY 2020	FY 2021	FY 2022	FY 2023	FY 2024	5 Year Total
PE	\$2,541,000	\$0	\$0	\$0	\$0	\$2,541,000
CST	\$0	\$12,462,000	\$0	\$0	\$0	\$12,462,000
Total	\$2,541,000	\$12,462,000	\$0	\$0	\$0	\$15,003,000



Resurface Western Beltway / SR 429 from MP 5.3 to MP 11

FPN: 440290-1,-2

The project resurfaces the Western Beltway / SR 429 from MP 5.3 to MP 11. Work includes milling and resurfacing, guardrail installation, signing, and pavement marking improvements. Project Length: 5.7 miles

Dhaca			Fiscal Year			5 Voor Total
Phase	FY 2020	FY 2021	FY 2022	FY 2023	FY 2024	5 Year Total
PE	\$0	\$1,242,000	\$0	\$0	\$0	\$1,242,000
CST	\$0	\$16,141,000	\$0	\$0	\$0	\$16,141,000
Total	\$0	\$17,383,000	\$0	\$0	\$0	\$17,383,000



Tandem Truck Staging Lot at Turkey Lake Service Plaza (MP 263) FPN: 441309-1

The project relocates the existing Tandem Truck Staging Lot at I-4 to the Turkey Lake Service Plaza. Work includes concrete pavement design, potential Turnpike / SR 91 northbound off-ramp widening, pond reconstruction near the Hiawassee Road overpass and within the Turkey Lake Service Plaza, roadside ditch reconstruction, and lighting improvements at the plaza.

Phase		5 Year Total				
Filase	FY 2020	FY 2021	FY 2022	FY 2023	FY 2024	5 Teal Total
CST	\$9,277,000	\$0	\$0	\$0	\$0	\$9,277,000
Total	\$9,277,000	\$0	\$0	\$0	\$0	\$9,277,000











Osceola County Projects





Widen the Turnpike / SR 91 between US 192/441 (MP 242) and Osceola Parkway (MP 248.9) FPN: 436194-1

The project widens a segment of the Turnpike / SR 91 between US 192/441 and Osceola Parkway. The project will increase the number of travel lanes from four to eight. The widening includes infrastructure improvements to accommodate the future implementation of express lanes. Work includes pavement widening, milling and resurfacing, bridge reconstruction, roadside safety enhancements, and interchange improvements at Kissimmee / St Cloud / US 192/441 (South) (MP 242) and Osceola Parkway (MP 249). Project Length: 6.9 miles

Phase		5 Year Total				
Filase	FY 2020	FY 2021	FY 2022	FY 2023	FY 2024	5 Teal Total
ROW	\$1,223,000	\$0	\$0	\$0	\$0	\$1,223,000
RRU	\$0	\$0	\$10,000,000	\$0	\$0	\$10,000,000
CST	\$0	\$0	\$245,986,000	\$6,900,000	\$0	\$252,886,000
Total	\$1,223,000	\$0	\$255,986,000	\$6,900,000	\$0	\$264,109,000



Interchange Improvements on the Turnpike / SR 91 at Kissimmee Park Road (MP 240) FPN: 441224-2

The project improves the interchange on the Turnpike / SR 91 at Kissimmee Park Road. The project will complete the interchange, providing full access for traffic to and from the north, as well as to and from the south. The PD&E and design for the interchange modification are being conducted concurrently.

Phase		5 Year Total				
Filase	FY 2020	FY 2021	FY 2022	FY 2023	FY 2024	5 Teal Total
ROW	\$4,912,000	\$0	\$0	\$0	\$0	\$4,912,000
CST	\$0	\$0	\$67,185,000	\$0	\$0	\$67,185,000
Total	\$4,912,000	\$0	\$67,185,000	\$0	\$0	\$72,097,000



Interchange Improvements on the Western Beltway / SR 429 at I-4 (MP 0) FPN: 444329-1

The project adds lanes to the existing ramps at the interchange of the Western Beltway / SR 429 at I-4. The project also adds auxiliary lanes along I-4 between CR 532 and the Western Beltway / SR 429. Project Length: 2.7 miles

Dhaga		5 Voor Total				
Phase	FY 2020	FY 2021	FY 2022	FY 2023	FY 2024	5 Year Total
PE	\$279,000	\$0	\$0	\$0	\$0	\$279,000
CST	\$0	\$0	\$22,548,000	\$0	\$0	\$22,548,000
Total	\$279,000	\$0	\$22,548,000	\$0	\$0	\$22,827,000

Interchange Project

New Road Construction Project

Other Turnpike Project

Partnership ProjectResurfacing Project

All-Electronic Tolling (AET)

M Add Lanes Project







Truck Parking at the Canoe Creek Service Plaza (MP 229) FPN: 443879-1

The project expands truck parking at the Canoe Creek Service Plaza. Work includes concrete pavement design, potential Turnpike / SR 91 off-ramp widening, pond reconstruction, roadside ditch reconstruction, and lighting improvements at the plaza.

Dhaca		F Voor Total				
Phase	FY 2020	FY 2021	FY 2022	FY 2023	FY 2024	5 Year Total
PE	\$1,366,000	\$0	\$0	\$0	\$0	\$1,366,000
CST	\$0	\$0	\$13,905,000	\$0	\$0	\$13,905,000
Total	\$1,366,000	\$0	\$13,905,000	\$0	\$0	\$15,271,000



Resurface the Turnpike / SR 91 from MP 190.5 to MP 198.5

FPN: 440700-1,-2

The project resurfaces the Turnpike / SR 91 from MP 190.5 to MP 198.5. Work includes milling and resurfacing, guardrail installation, signing, and pavement marking improvements. Project Length: 8.0 miles

Phase		5 Veer Tetal				
Phase	FY 2020	FY 2021	FY 2022	FY 2023	FY 2024	5 Year Total
CST	\$21,512,000	\$0	\$0	\$0	\$0	\$21,512,000
Total	\$21,512,000	\$0	\$0	\$0	\$0	\$21,512,000



Resurface the Turnpike / SR 91 from MP 198.5 to MP 207.0

FPN: 441719-1,-2

The project resurfaces the Turnpike / SR 91 from MP 198.5 to MP 207.0. Work includes milling and resurfacing, guardrail installation, signing, and pavement marking improvements. Project Length: 8.5 miles

Dhasa		Fiscal Year					
Phase	FY 2020	FY 2021	FY 2022	FY 2023	FY 2024	5 Year Total	
PDE	\$500,000	\$0	\$0	\$0	\$0	\$500,000	
PE	\$0	\$2,131,000	\$0	\$0	\$0	\$2,131,000	
CST	\$0	\$0	\$27,976,000	\$0	\$0	\$27,976,000	
Total	\$500,000	\$2,131,000	\$27,976,000	\$0	\$0	\$30,607,000	













Resurface the Turnpike / SR 91 from MP 227.0 to MP 235.0 FPN: 441718-1,-2

The project resurfaces the Turnpike / SR 91 from MP 227.0 to MP 235.0. Work includes milling and resurfacing, guardrail installation, signing, and pavement marking improvements. Project Length: 8.0 miles

Phase Fiscal Year						5 Year Total
Phase	FY 2020	FY 2020 FY 2021 FY 2022 FY 2023 FY 2024				
PE	\$2,733,000	\$0	\$0	\$0	\$0	\$2,733,000
CST	\$0	\$0	\$27,647,000	\$0	\$0	\$27,647,000
Total	\$2,733,000	\$0	\$27,647,000	\$0	\$0	\$30,380,000



Resurface the Turnpike / SR 91 from MP 234.95 to MP 238.76

FPN: 436516-1,-3

The project resurfaces a segment of the Turnpike / SR 91 from MP 234.95 to MP 238.76. Work includes milling and resurfacing, guardrail installation, signing, and pavement marking improvements. Project Length: 3.8 miles

Phone Fiscal Year						5 Year Total
Phase	FY 2020	FY 2020 FY 2021 FY 2022 FY 2023 FY 2024				
CST	\$6,784,000	\$0	\$0	\$0	\$0	\$6,784,000
Total	\$6,784,000	\$0	\$0	\$0	\$0	\$6,784,000

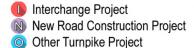


Resurface Western Beltway from MP 0 to MP 5.3

FPN: 440289-1.-2

The project resurfaces the Western Beltway / SR 429 from MP 0 to MP 5.3. Work includes milling and resurfacing, guardrail installation, signing, and pavement marking improvements. Project Length: 5.3 miles

Dhaca	Phase Fiscal Year					
Phase	FY 2020 FY 2021 FY 2022 FY 2023 FY 2024					5 Year Total
PE	\$1,249,000	\$0	\$0	\$0	\$0	\$1,249,000
CST	\$0	\$15,967,000	\$0	\$0	\$0	\$15,967,000
Total	\$1,249,000	\$15,967,000	\$0	\$0	\$0	\$17,216,000











Seminole County Projects



Resurface Seminole Expressway / SR 417 from MP 38 to MP 44.5 FPN: 440291-1,-2

The project resurfaces a segment of Seminole Expressway / SR 417 from MP 38 to MP 44.5. Work includes milling and resurfacing, guardrail installation, signing, and pavement marking improvements. Project Length: 6.5 miles

Dhace			Fiscal Year			5 Veer Tetal
Phase	FY 2020 FY 2021 FY 2022 FY 2023 FY 2024					5 Year Total
CST	\$23,641,000	\$0	\$0	\$0	\$0	\$23,641,000
Total	\$23,641,000	\$0	\$0	\$0	\$0	\$23,641,000



Resurface Seminole Expressway / SR 417 from MP 44.5 to MP 49.9

FPN: 440292-1,-2

The project resurfaces a segment of the Seminole Expressway / SR 417 from MP 44.5 to MP 49.9. Work includes milling and resurfacing, guardrail installation, signing, and pavement marking improvements. Project Length: 5.4 miles

Dhaca		E Voor Total				
Phase	Phase FY 2020 FY 2021 FY 2022 FY 2023					5 Year Total
PE	\$1,544,000	\$0	\$0	\$0	\$0	\$1,544,000
CST	\$0	\$15,178,000	\$0	\$0	\$0	\$15,178,000
Total	\$1,544,000	\$15,178,000	\$0	\$0	\$0	\$16,722,000

Sumter County Projects



Resurface the Turnpike / SR 91 from MP 297.9 to MP 308.9 FPN: 441717-1.-2

The project resurfaces a segment of the Turnpike / SR 91 from MP 297.9 to MP 308.9. Work includes milling and resurfacing, guardrail installation, signing, and pavement marking improvements. Project Length: 11.0 miles

Dhana	Phase Fiscal Year					5 Year Total
Pilase	FY 2020	FY 2020 FY 2021 FY 2022 FY 2023 FY 2024				
PE	\$2,809,000	\$0	\$0	\$0	\$0	\$2,809,000
CST	\$0	\$39,423,000	\$0	\$0	\$0	\$39,423,000
Total	\$2,809,000	\$39,423,000	\$0	\$0	\$0	\$42,232,000

Interchange Project
 New Road Construction Project
 Other Turnpike Project

P Partnership Project
R Resurfacing Project
All-Electronic Tolling (AET)

W Add Lanes Project





Regional Projects



Implement All-Electronic Tolling (AET) Phase 8 on the Turnpike / SR 91 FPN: 431737-1

The project implements Phase 8 of an overall program to convert portions of the Turnpike System to a cashless, all-electronic toll collection system. The limits of AET Phase 8 conversion project begin at Lantana Toll Plaza (MP 88) on the Turnpike / SR 91 in Palm Beach County, and extend north through Martin, St Lucie, Indian River, and Okeechobee Counties, to Three Lakes Toll Plaza (MP 236) on the Turnpike / SR 91 in Osceola County. The AET Phase 8 conversion project includes the removal and replacement of 30 ramp toll plazas and two mainline toll plazas. Project Length: 148.0 miles

Dhaoa		Fiscal Year					
Phase	FY 2020 FY 2021 FY 2022 FY 2023 FY 2024					5 Year Total	
CST	\$15,700,000	\$0	\$0	\$0	\$0	\$15,700,000	
Total	\$15,700,000	\$0	\$0	\$0	\$0	\$15,700,000	

Summary of Minor Project Funding by Project Type

Minor projects may include bridge paintings, signing/pavement markings, communications, guardrail/safety improvements, landscaping, canal revetment, and other miscellaneous types. The table below summarizes the funding programmed for minor projects for Turnpike System roadways throughout the District.

Droinet Type		Fiscal Year						
Project Type	FY 2020	FY 2021	FY 2022	FY 2023	FY 2024	5 Year Total		
Bridge Painting	\$17,540,000	\$0	\$0	\$0	\$0	\$17,540,000		
Signing / Pavement Markings	\$580,000	\$2,838,000	\$0	\$0	\$0	\$3,418,000		
Guardrail	\$0	\$0	\$2,700,000	\$0	\$0	\$2,700,000		
Miscellaneous	\$4,551,000	\$0	\$0	\$0	\$0	\$4,551,000		
Total	\$22,671,000	\$2,838,000	\$2,700,000	\$0	\$0	\$28,209,000		

Summary of All Project Funding

Drojecto		5 Voor Total				
Projects	FY 2020	FY 2021	FY 2022	FY 2023	FY 2024	5 Year Total
Minor Projects Total	\$22,671,000	\$2,838,000	\$2,700,000	\$0	\$0	\$28,209,000
Major Projects Total	\$120,719,000	\$290,715,000	\$751,210,000	\$8,450,000	\$180,987,000	\$1,352,081,000
Total	\$143,390,000	\$293,553,000	\$753,910,000	\$8,450,000	\$180,987,000	\$1,380,290,000

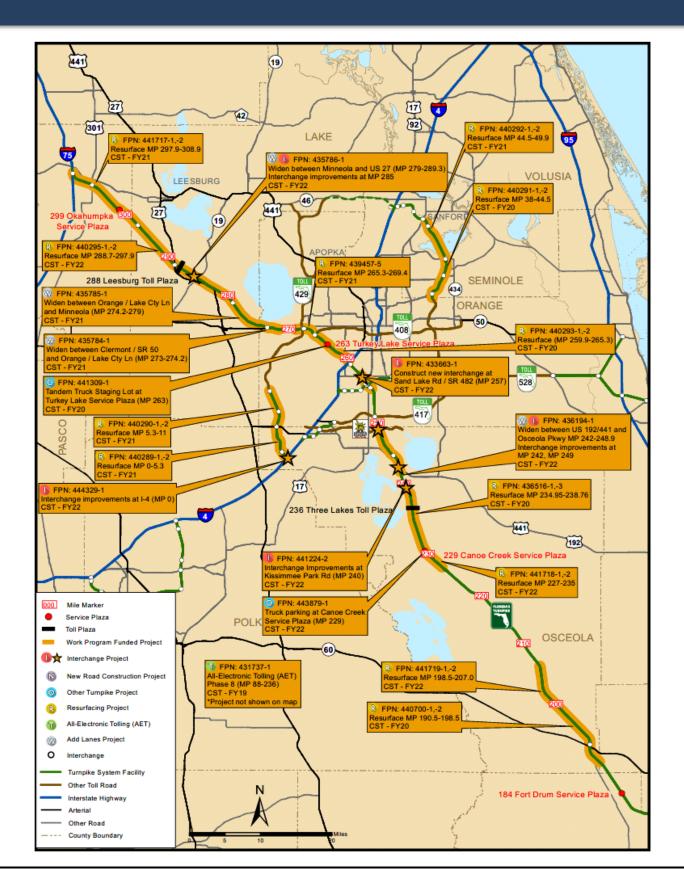


Partnership ProjectResurfacing ProjectAll-Electronic Tolling (AET)

W Add Lanes Project









November 14, 2018

TO: Board Members

FROM: Gary Huttmann AICP, Executive Director

SUBJECT: 2018 Population Estimates

The official 2018 population estimates have been released by the University of Florida's Bureau of Economic and Business Research (BEBR). The attached table compares 2017 and 2018 figures for our 3-county area. You can find the statistics for our neighboring counties and the State of Florida at https://metroplanorlando.org/wp-content/uploads/2018-Statewide-Pop.-Estimates.xlsx

Highlights are as follows:

- From 2017 to 2018, there was a 2.82% increase in the population of our 3-county area a slight increase from 2016-2017. This is an increase of over 59,000 new residents which is equivalent to the population of the City of Sanford.
- In our 3-county area, Osceola County continues to have the highest rate of growth (+4.41%).
- The Orange County municipality with the largest increase was the City of Maitland (+6.96%); the Seminole County Municipality with the largest increase was the City of Oviedo (+5.41%); and the Osceola County Municipality with the largest increase was the City of Kissimmee (+3.44%).
- Other major cities in the region with a growth rate of more than 3% included Apopka, Ocoee, Winter Garden, Winter Park, St. Cloud, and Casselberry.

These population figures will be used to develop our Unified Planning Work Program and our budget for next year.

Attachment



Comparison of 2017 & 2018 Population Estimates for MetroPlan Orlando Region

	2017 Pop.Estimates	2018 Pop.Estimates	# Change	<u>% Change</u>
Orange Co. Total	1,313,880	1,349,597	+35,717	+2.72%
Apopka	49,750	51,676	+1,926	+3.87%
Bay Lake	23	22	-1	-4.35%
Belle Isle	6,701	6,944	+243	+3.63%
Eatonville	2,305	2,323	+18	+0.78%
Edgewood	2,643	2,712	+69	+2.61%
Lake Buena Vista	22	24	+2	+9.09%
Maitland	17,401	18,612	+1,211	+6.96%
Oakland	2,658	3,119	+461	+17.34%
Ocoee	43,072	45,694	+2,622	+6.09%
Orlando	279,789	285,099	+5,310	+1.90%
Windermere	2,887	2,918	+31	+1.07%
Winter Garden	42,959	44,935	+1,976%	+4.60%
Winter Park	29,317	30,212	+895	+3.05%
Unincorporated	834,353	855,307	+20,954	+2.51%
Osceola Co. Total	337,614	352,496	+14,882	+4.41%
Kissimmee	69,962	72,369	+2,407	+3.44%
St. Cloud	45,094	46,519	+1,425	+3.16%
Unincorporated	222,558	233,608	+11,050	+4.96%
Seminole Co. Total	454,757	463,560	+8,803	+1.94%
Altamonte Springs	44,482	44,947	+465	+1.05%
Casselberry	28,548	29,778	+1,230	+4.31%
Lake Mary	16,538	16,746	+208	+1.26%
Longwood	15,156	15,279	+123	+0.81%
Oviedo	37,701	39,739	+2,038	+5.41%
Sanford	57,839	59,033	+1,194	+2.06%
Winter Springs	36,654	37,639	+985	+2.69%
Unincorporated	217,839	220,399	+2,560	+1.18%
Grand Total	2,106,251	2,165,653	+59,402	+2.82%

Comparison of 2017 & 2018 Population Estimates for Other Counties in Central Florida Region

	2017 Pop.Estimates	2018 Pop.Estimates	# Change	<u>% Change</u>
Brevard Co. Total	575,211	583,563	+8,352	+1.45%
Flagler Co. Total	105,157	107,511	+2,354	+2.24%
Lake Co. Total	331,724	342,917	+11,193	+3.37%
Marion Co. Total	349,267	353,898	+4,631	+1.33%
Polk Co. Total	661,645	673,028	+11,383	+1.72%
Sumter Co. Total	120,700	124,935	+4,235	+3.51%
Volusia Co. Total	523,405	531,062	+7,657	+1.46%
MetroPlan Orlando Region Total	2,106,251	2,165,653	+59,402	+2.82%
10-County Total	4,773,360	4,882,567	+109,207	+2.29%
State of Florida	20,484,142	20,840,568	+356,426	+1.74%

Source: University of Florida, Bureau of Economic and Business Research

November 2018



FDOT District Five - Orlando and Oviedo Operations 420 West Landstreet Road, Orlando, 32824 2400 Camp Road, Oviedo, 32765

Orlando: 321-319-8100 Oviedo: 407-278-2800

Outside Consultant
In-House Construction
Maintenance

Project Status Report as of November 16, 2018

		ORANGI	E			
	SR 15 (Hoffner Av	enue) from North of Lee	e Vista Boulevar	rd to Conway Road		
FIN#	239266-3-52-01, 239266-4-52-01					
CONTRACT#	T5521					
		Conventio	nal			
PROJECT DESC	RIPTION: Widen Hoffner Avenue from two to	four lanes, with bike lanes	s and sidewalk			
					TIME	COST
CONTRACTOR:	Prince Contracting LLC	LET DATE:	3/25/2015	ORIGINAL:	1,300	\$37,089,690.00
FED. AID #:	N/A	NTP:	6/10/2015	CURRENT:	1,433	\$37,800,264.15
FUND TYPE	Construction	TIME BEGAN:	8/10/2015	ELAPSED:	1,190	\$37,946,918.98
		WORK BEGAN:	8/10/2015	% ORIGINAL:	91.54%	102.31%
		EST. COMPLETION:	Summer 2019	% TO DATE:	83.04%	100.39%
	CONTACT			PHONE		EMAIL
PROJECT ADMIN	NISTRATOR	Dan Barbato	O: 561-578-45	00 C: 561-719-9885	dbarbato@ta	argetengineering.com
FDOT PROJECT	FDOT PROJECT MANAGER Trevor Williams 0: 407-482-7820 trevor.williams@dot.state.fl.us					
CONTRACTOR'S PROJECT MANAGER: Thomas F. Hill O: 407-374 2931 C: 407-702-8579 thill@princecontracting.com						

		ORANGE						
	SR 423 (Jo	hn Young Parkway) fro	m SR 50 to Sh	ader Road				
FIN#	239496-3-52-01							
CONTRACT#	T5538							
		Convention						
PROJECT DESCRIPTION: Widen SR 423 (John Young Parkway) from four to six lanes from SR 50 to Shader Road.								
TIME COST								
CONTRACTOR:	Southland Construction Inc.	LET DATE:	8/30/2017	ORIGINAL:	765	\$27,752,000.00		
FED. AID #:	8785019U	NTP:	11/07/2017	CURRENT:	804	\$27,752,000.00		
FUND TYPE	Conventional	TIME BEGAN:	1/7/2017	ELAPSED:	308	\$7,944,086.07		
		WORK BEGAN:	1/7/2017	% ORIGINAL:	40.26%	28.63%		
		EST. COMPLETION:	Spring 2020	% TO DATE:	38.31%	28.63%		
	CONTACT			PHONE		EMAIL		
PROJECT ADMIN	IISTRATOR	John Bailey	C: 407-466-43	387	john.bailey@kisingercampo.com			
FDOT PROJECT	MANAGER	Carlton Daley	O: 321-319-8129 C: 407-832-1694 carl		carlton.daley@	arlton.daley@dot.state.fl.us		
CONTRACTOR'S	PROJECT MANAGER:	Jomo K. Forbes	O: 407-889-98	844 C: 407-496-4274	JomoF@southl	andconstruction.com		

		ORANGE	Ē			
	SR 482 (Sand Lake Road) f	from West of Internat	ional Drive to I	East of Florida's Turn	oike	
FIN#	407143-4-52-01, 407143-5-52-01, 407143-6-6	62-01				
CONTRACT#	T5552					
		Conventio	nal			
PROJECT DESC	RIPTION: Widen and reconstruct Sand Lake Bo	oulevard from west of In	ternational Drive	to east of Florida's Turn	pike, including	International Drive from
Jamaican Court to	North of Sand Lake Road					
					TIME	COST
CONTRACTOR:	Prince Contracting LLC	LET DATE:	6/08/2016	ORIGINAL:	1,050	\$75,824,482.00
FED. AID #:	MULT009R	NTP:	8/18/2016	CURRENT:	1,145	\$76,905,189.40
FUND TYPE	Conventional Pay Item	TIME BEGAN:	10/14/2016	ELAPSED:	759	\$44,628,739.19
	l l	WORK BEGAN:	10/14/2016	% ORIGINAL:	72.29%	58.86%
		EST. COMPLETION:	Spring 2020	% TO DATE:	66.29%	58.03%
 [·					
	CONTACT			PHONE	EMAIL	
PROJECT ADMIN	IISTRATOR	Robert Murphy	O: 407-875-89	900 C: 813-918-6390	rpmurphy@transystems.com	
FDOT PROJECT	MANAGER	Trevor Williams	O: 321-319-81	38 C: 407-625-4360	trevor.william	s@dot.state.fl.us
CONTRACTOR'S	PROJECT MANAGER:	Neil Parekh	O: 407-737-67	741 C: 305-753-8621	nparekh@pr	incecontracting.com

Project Status Report as of November 16, 2018

OSCEOLA SR 500 (US 192) from Aeronautical Drive to Budinger Avenue FIN# 239682-1-52-01 CONTRACT# T5530 Conventional PROJECT DESCRIPTION: Widening U.S. 192 from four to six lanes. Additional improvements include milling and resurfacing, drainage improvements, removal and replacement of an existing bridge on S.R. 500 over the St. Cloud canal. TIME COST CONTRACTOR: JR Davis Construction LET DATE: 6/24/2015 ORIGINAL: 1,100 \$37,673,820.99 FED. AID #: 8/31/2015 CURRENT: 1,324 \$38,579,417.74 N/A NTP: FUND TYPE 957 \$29,794,217.84 Conventional Pay Item TIME BEGAN: 3/31/2016 ELAPSED: WORK BEGAN: 3/31/2016 % ORIGINAL: 87.00% 79.08% EST. COMPLETION: Fall 2019 % TO DATE: 72.28% 77.23% CONTACT **PHONE EMAIL** PROJECT ADMINISTRATOR Jignesh Vyas C: 407-406-0300 ivvas@saiengr.com FDOT PROJECT MANAGER Ray Gopal O: 321-319-8133 C: 321-229-8213 uvendra.gopal@dot.state.fl.us bruce.baker@jr-davis.com CONTRACTOR'S PROJECT MANAGER: Bruce Baker C: 407-572-3881

		OSCEOL	A			
	SR 423/SR 600 (J	ohn Young Parkway) fr	om Portage Str	eet to Vine Street		
FIN#	418403-2-52-01	-				
CONTRACT#	T5506					
		Conventio	nal			
PROJECT DESC	RIPTION: Pavement widening, median access	s changes, drainage impro	ovements, curb a	nd gutter, sidewalk, millir	ng and resurfac	cing, pavement markings
and signing, signa	lization, and water and sanitary sewer construc	tion.		-		
					TIME	COST
CONTRACTOR:	Masci Construction	LET DATE:	6/17/2015	ORIGINAL:	800	\$12,348,616.43
FED. AID #:	N/A	NTP:	8/17/2015	CURRENT:	1,083	\$13,570,396.33
FUND TYPE	Conventional Pay Item	TIME BEGAN:	11/16/2015	ELAPSED:	1,093	\$13,009,613.58
		WORK BEGAN:	11/16/2015	% ORIGINAL:	136.63%	105.35%
		EST. COMPLETION:	Summer 2018	% TO DATE:	100.92%	95.87%
	CONTACT			PHONE		EMAIL
PROJECT ADMII	NISTRATOR	Kris Morgan	C: 813-614-37	76	kris.morgan@	<u>gjacobs.com</u>
FDOT PROJECT	MANAGER	Ryan Flipse	O: 321-319-81	34 C: 407-625-0342	ryan.flipse@d	dot.state.fl.us
CONTRACTOR'S PROJECT MANAGER: Michael Anderson O: 386-322-4500 mich		michaelande	michaelanderson@mascigc.com			

		OUOLOL	^			
	SR 15 (US 441) from East of t	the Bridge over Florida	's Turnpike to	North of Tyson Cree	k Bridge	
FIN#	434406-1-52-01					
CONTRACT#	E5Y74					
		Construction Lu	ımp Sum			
PROJECT DESCI	RIPTION: Mill and resurfacing 16.9 miles of US	6 441 from east of the brid	lge over Florida	's Turnpike to north of t	he Tyson Creek	Bridge. Other
improvements inclu	ude widening to create a turn lane for Canoe Cr	eek Road.	•	·	•	•
					TIME	COST
CONTRACTOR:	Hubbard Construction Co.	LET DATE:	2/06/2018	ORIGINAL:	330	\$8,870,872.73
FED. AID #:	N/A	NTP:	4/04/2018	CURRENT:	347	\$8,896,059.63
FUND TYPE	Lump Sum	TIME BEGAN:	4/9/2018	ELAPSED:	194	\$8,779,872.73
		WORK BEGAN:	4/9/2018	% ORIGINAL:	58.79%	98.97%
		EST. COMPLETION:	Early 2019	% TO DATE:	55.91%	98.69%
					Update p	ending final acceptance
	CONTACT			PHONE	EMAIL	
PROJECT ADMIN	IISTRATOR	Herb Potter	C: 863-258-6	540	hpotter@ada	aptiveCE.com
FDOT PROJECT	MANAGER	Ryan Flipse	O: 321-319-8	O: 321-319-8134		dot.state.fl.us
CONTRACTOR'S	PROJECT MANAGER:	Javier Saldana	C: 407-280-5	357	javier.saldar	na@hubbard.com

OSCEOLA

Project Status Report as of November 16, 2018

SEMINOLE Widening US 17/92 from Shepard Road to Lake Mary Boulevard FIN# 240196-1-52-01 CONTRACT# T5557 Conventional PROJECT DESCRIPTION: Reconstruct US 17/92 from Shepard Road to Lake Mary Boulevard from a rural four-lane roadway to an urban six-lane roadway. This contract includes construction of a new bridge to replace the existing box culvert at Soldiers Creek. TIME COST CONTRACTOR: LET DATE: Bergeron Land Development 12/09/2015 ORIGINAL: 990 \$53,326,000.00 FED. AID #: N/A NTP: 2/09/2016 CURRENT: 1,132 \$54,454,262.75 **FUND TYPE** Conventional Pay Item TIME BEGAN: 5/31/2016 ELAPSED: 895 \$37,162,151.15 5/31/2016 90.40% WORK BEGAN: % ORIGINAL: 69.69% EST. COMPLETION: Summer 2019 % TO DATE: 79.06% 68.24% CONTACT PHONE **EMAIL** PROJECT ADMINISTRATOR Chris Davis O: 321-972-8616 C: 407-466-4151 cdavis@metriceng.com FDOT PROJECT MANAGER O: 407-482-7835 C: 407-832-1354 jeff.oakes@dot.state.fl.us Jeff Oakes CONTRACTOR'S PROJECT MANAGER: Michael Heim C: 954-295-2045

	SEMINO	LE			
SR 46 (East 25th Stree	et) from Mellonville Avenu	e to SR 415 (E	ast Lake Mary Bouleva	ard)	
240216-2-52-01					
T5548					
	Conventio	nal			
RIPTION: Widen SR 46 (East 25th Street) t	o a four-lane roadway, inclu	ding the addition	of bike lanes and sidew	alk.	
				TIME	COST
Southland Construction, Inc	LET DATE:	2/24/2016	ORIGINAL:	860	\$26,475,089.42
3141040P	NTP:	4/20/2016	CURRENT:	1,022	\$26,075,596.26
Conventional Pay Item	TIME BEGAN:	5/9/2016	ELAPSED:	917	\$21,536,221.43
	WORK BEGAN:	5/9/2016	% ORIGINAL:	106.63%	81.35%
	EST. COMPLETION:	Spring 2019	% TO DATE:	89.73%	82.59%
	•				
CONTACT			PHONE		EMAIL
ISTRATOR	Charles Long	O: 407-482-78	330 C: 407-625-7591	charles.long@dot.state.fl.us	
PROJECT MANAGER:	George Jaoude	C: 407-889-98	344	georgej@soi	uthlandconstruction.com
	240216-2-52-01 T5548 RIPTION: Widen SR 46 (East 25th Street) I Southland Construction, Inc 3141040P Conventional Pay Item CONTACT	240216-2-52-01 T5548 Convention RIPTION: Widen SR 46 (East 25th Street) to a four-lane roadway, inclusion Southland Construction, Inc 3141040P NTP: Conventional Pay Item TIME BEGAN: WORK BEGAN: EST. COMPLETION: CONTACT ISTRATOR Charles Long	Conventional	Conventional	Conventional RIPTION: Widen SR 46 (East 25th Street) to a four-lane roadway, including the addition of bike lanes and sidewalk. TIME

	LAKE AND SEMINOLE COUNTIES								
SR 429/46 from west of Old McDonald Road to east of Wekiva Park Road (Wekiva Parkway Section 6)									
FIN#	238275-7-52-01								
CONTRACT#	E5Y47								
	Design Build								

PROJECT DESCRIPTION: Design 5.5 miles of limited access toll road largely along the existing State Road 46 corridor from west of Old MacDonald Road to east of Wekiva Park Road. The project will include designing: an additional non-tolled, service road for local travel; a new, higher-profile bridge that is aesthetically pleasing over the Wekiva River; and, three wildlife bridges to allow animals to pass safely between the Seminole State Forest, Rock Springs Run State Reserve and Lower Wekiva River Preserve.

					TIME	COST
CONTRACTOR:	Superior Construction Co. Southeast	LET DATE:	3/22/2017	ORIGINAL:	1,270	\$234,544,468.00
FED. AID #:	3141036P	NTP:	6/27/2017	CURRENT:	1,333	\$232,375,345.09
FUND TYPE	Design Build	TIME BEGAN:	10/18/2017	ELAPSED:	503	\$103,170,533.21
		WORK BEGAN:	10/18/2017	% ORIGINAL:	39.61%	43.99%
		EST. COMPLETION:	Early 2021	% TO DATE:	37.73%	44.40%
	CONTACT		PHONE		EMAIL	
CEI PROJECT AI	DMINISTRATOR	Arnaldo Larrazabal	C: 786-205-2	699	arnaldo.larra	azabal@rsandh.com
FDOT PROJECT	MANAGER:	Rick Vallier	O: 386-943-5	283 C: 386-846-4149	rick.vallier@dot.state.fl.us	
CONTRACTOR'S	PROJECT MANAGER:	Jeremy Andrews	C: 904-509-0	868	jandrews@s	superiorfla.com

Project Status Report as of November 16, 2018

	SEMINOLE								
	SR 43	6 from Boston Avenue t	o east of Anch	or Road					
FIN#	134412-1-52-01								
CONTRACT#	T5609								
		Construction L	ımp Sum						
PROJECT DESCRI	IPTION: Mill and resurface, provide a conf	inuous turn lane on westbo	ound SR 436 at t	he hospital entrance, per	destrian and dr	ainage improvements, and			
intersection improve	ments at Maitland Avenue								
					TIME	COST			
CONTRACTOR: /	Atlantic Civil Constructors Corp.	LET DATE:	3/28/2018	ORIGINAL:	240	\$2,876,724.92			
FED. AID #:	D517111B	NTP:	6/01/2018	CURRENT:	256	\$2,876,724.92			
FUND TYPE	Lump Sum	TIME BEGAN:	6/24/2018	ELAPSED:	141	\$1,752,569.45			
		WORK BEGAN:	6/24/2018	% ORIGINAL:	58.75%	60.92%			
		EST. COMPLETION:	Spring 2019	% TO DATE:	55.08%	60.92%			
	CONTACT			PHONE		EMAIL			
CEI PROJECT ADM	MINISTRATOR	Scott Stagg	O: 407-319-74	160 C: 407-362-1309	sstagg@drm	ıp.com			
FDOT PROJECT M	ANAGER	Charles Long	O: 407-482-78	330 C: 407-625-7591	charles.long	@dot.state.fl.us			
CONTRACTOR'S F	PROJECT MANAGER:	Chris Sousa	C: 407-277-84	110	chris.sousa(@atlantic-civil.com			

		SEMINO	LE				
	Pedestrian Safety Improvement			34 to north of Palmetto	Avenue		
FIN#	437931-1-52-01						
CONTRACT#	T5615						
		Conventional Co	nstruction				
PROJECT DESC	RIPTION: Pedestrian safety improvements a	long Ronald Reagan Blvd	., including cons	struction of buffered bike la	nes, on-street	parallel parking, brick	
pavers and signal	modifications.						
_					TIME	COST	
CONTRACTOR:	American Lighting and Signalization LLC	LET DATE:	3/28/2018	ORIGINAL:	200	\$1,435,272.80	
FED. AID #:	D517088B	NTP:	5/23/2018	CURRENT:	205	\$1,435,272.80	
FUND TYPE	Conventional	TIME BEGAN:	6/27/2018	ELAPSED:	134	\$336,621.00	
		WORK BEGAN:	6/27/2018	% ORIGINAL:	67.00%	23.45%	
		EST. COMPLETION:	Early 2019	% TO DATE:	65.37%	23.45%	
	CONTACT			PHONE		EMAIL	
PROJECT ADMIN	NISTRATOR	Eric Plantier	O: 407-482-7	O: 407-482-7847		eric.plantier@dot.state.fl.us	
CONTRACTOR'S	PROJECT MANAGER:	Travis Church	O: 904-886-4	300 C: 904-334-7083	tchurch1@a	splundh.com	

		LAKE AND SEMINOL	E COUNTIES			
	SR 429/46 from \	Wekiva Park Road to Orange E	Boulevard (Weki	iva Parkway Section	7A)	
FIN#	240200-2					
CONTRACT#	T5626					
		Design Bu	ıild			
PROJECT DESC	RIPTION: This project includes 3.53 mi	iles of limited access toll road large	ely along the exist	ing State Road 46 corri	dor from a half	mile east of Wekiva Park
	Boulevard. The project also includes de	=	-	•		
	. ,				TIME	COST
CONTRACTOR:	Astaldi Construction Corp.	LET DATE:	12/06/2017	ORIGINAL:	1,454	\$108,299,973.17
FED. AID #:	3141042P	NTP:	3/02/2017	CURRENT:	1,493	\$108,299,973.17
FUND TYPE	Design Build	TIME BEGAN:	4/2/2018	ELAPSED:	227	\$21,119,451.28
		WORK BEGAN:	4/2/2018	% ORIGINAL:	15.61%	19.50%
		EST. COMPLETION:	Summer 2022	% TO DATE:	15.20%	19.50%
			•			
	CONTACT			PHONE	EMAIL	
CEI PROJECT A	DMINISTRATOR	David Bowden	O: 386-333-95	37 C: 407-873-1905	dbowden@go-IEI.com	
FDOT PROJECT	MANAGER:	Jeff Oakes	O: 407-482-78	35 C: 407-832-1354	jeff.oakes@c	dot.state.fl.us
CONTRACTOR'S	PROJECT MANAGER:	Allan Fadullon	C: 954-594-58	48	a.fadullon@	astaldi.com



Board Meeting Highlights - November 14, 2018

- Chairman's Announcements: Commissioner Pete Clarke opened the meeting at 9:00 a.m. and welcomed everyone. Commissioner Jennifer Thompson led the Pledge of Allegiance. Commissioner Clarke congratulated those who won their elections on November 6, Commissioner Grieb, Commissioner Janer and Mayor Triplett. Commissioner Constantine provided a report on the October 12th CFMPOA meeting. Mr. Huttmann provided a report on the October 25th Executive Committee meeting and the November 1st MPOAC meeting. Commissioner Dallari conducted the recognition of outgoing Board members.
- MetroPlan Orlando Executive Director's Announcements: Mr. Gary Huttmann noted that Commissioner Choudhry was in attendance for Commissioner Grieb and that Council President Dowless was unable to attend today's meeting. He called attention to Hillsborough and Broward County's approval of an additional sales tax. He noted that population estimates, comparing the 2017 and 2018 numbers are published and that the information is included in the supplemental folders. Mr. Huttmann announced that the 2019 MPOAC Weekend Institute would be held March 29-31 in Orlando and May 31-June 2 in Tampa. He stated that he would make the new Board members aware of the MPOAC Institute. He recognized Mr. Jason Loschiavo for his 15 year anniversary at MetroPlan Orlando in September and Mr. Mighk Wilson for his 25 year anniversary at MetroPlan Orlando in November. Mr. Huttmann reported that the Executive Committee will meet December 12th and that the Holiday Open House is scheduled for December 14th He also mentioned that the annual Toy Drive recipient will be Great Oaks Village in Orange County.
- Agenda Review: Mr. Huttmann stated that they were ready to move forward with the agenda.
- Public Comments: None
- Unanimously Approved Consent Items: A-H.
- Unanimously Approved the FDOT Transportation Improvement Program (TIP) amendment to the Fiscal Year 2018/19 - 2022/23 Transportation Improvement Program: Sand Lake Road Sidewalk Project (ROLL CALL VOTE CONDUCTED).
- Unanimously **Approved** the FTE Amendment to FY 2018/19-2022/23 Transportation Improvement Program: Florida's Turnpike in Osceola County (ROLL CALL VOTE CONDUCTED).
- Unanimously Approved supporting the FDOT National Highway System Performance Measures & Targets.
- Unanimously Approved the Title VI Program: Nondiscrimination & Language Plan.
- Other Business: Presentations included: Health and Sustainability White Papers (Ms. Elizabeth Whitton, MetroPlan Orlando); Transit Oriented Development & Potential SunRail Riders (Ms. Elizabeth Whitton, MetroPlan Orlando); SunRail Southern Expansion Update (Ms. Nicola Liquori, Sun Rail); Lynx Autonomous Vehicle Initiative (Mr. Doug Jamison, LYNX); Florida's Coast to Coast Trail & Stakeholder Activities (Ms. Julia Holtzhausen, FDOT & Ms. Tara McCue, ECFRPC)
- **Public Comments:** Mr. Joe Dunn representing Friends of Lake Apopka, commented on the value of the Lake Apopka Loop Trail project and requested Board members support for the project.
 - Ms. Joanne Counelis commented on the need for 24 hour bus and train service, 7 days a week and on holidays. In addition, she commented on the need for an ADA compliant bus stop at Douglas Avenue and Wymore Road.
- Board Member Comments: None.
- Next Board Meeting December 12, 2018 at MetroPlan Orlando



Home (/) | News and Events (/news-events/)

LYNX TO HOLD PUBLIC HEARINGS AND WORKSHOPS FOR JANUARY 2019 SERVICE PROPOSAL

Posted: November 1, 2018

The Central Florida Regional Transportation Authority (LYNX) has proposed making system-wide efficiencies effective Jan.27, 2019.

The LYNX Board of Directors (BOD) will vote on the service proposal at their Dec. 6 meeting in the LYNX Central Station 2nd Floor Board Room.

New service will include Link 709 serving Downtown Kissimmee, Kissimmee City Hall, Osceola Regional Medical Center and Florida Hospital Kissimmee.

Route changes will include Link 21, 37, 301 and 303.

Schedule adjustments will include time changes on Links 8, 11, 18, 38, 50, 57, 108, 111, FastLinks 407, 416, 441, NeighborLink 622 and the LYMMO Orange and Grapefruit Lines.

The public comment period is now open. Comments also will be accepted at public workshops and hearings.

Public Workshops/Hearings

DATE/TIME:

Tuesday, Nov. 13

5-6 p.m. (Workshop), 6-7 p.m. (Hearing)

LOCATION:

Altamonte City Hall

225 Newburyport Ave.

Altamonte Springs, FL 32701

Passengers should use Link 436N or SunRail.

DATE/TIME: Wednesday, Nov. 14

3-4 p.m. (Workshop), 4-5 p.m. (Hearing)

LOCATION: LYI

LYNX Central Station

Main Terminal (Workshop)

2nd Floor Open Space (Hearing)

455 North Garland Ave.

Orlando, FL 32801

Passengers should use any of the 32 Links serving LYNX Central Station and LYMMO Orange Downtown, North Quarter, and Lime Lines or SunRail.

DATE/TIME: Thursday, Nov.15

4:45-5:45 p.m. (Workshop), 5:45-6:45 p.m. (Hearing)

LOCATION:

Kissimmee City Hall

101 Church St.

Kissimmee, FL 34741

Passengers should use Links 10, 18, 26, 55, 56, 57, 108, 407, 441 or SunRail.

Public comments also will be accepted through 5 p.m. on Nov. 29 at **golynx.com** (https://www.golynx.com/contact-us.stml) on the "contact us" page, by mail or delivered to:

LYNX Central Station

455 N. Garland Ave.

Orlando, FL 32801

Attention: Service Change

Interested parties may view the proposed service change information at the LYNX Central Station 1st Floor Security Guard Post 8 a.m.-5 p.m. Monday-Friday. For additional information contact Bruce Detweiler, Manager of Service Planning, at (407) 254-6136.

Maps and schedules are being drafted and once complete will be posted on **golynx.com**. (http://www.golynx.com/)

January 2019 Service Proposal*

NEW ROUTE

Link 709 – Kissimmee Connector (Osceola County) – Will operate a one-way loop through downtown Kissimmee from the LYNX Kissimmee Intermodal Station via Dakin Street, Lakeview Drive, Patrick Street, Emmett Street, Church Street, Martin Luther King Junior Boulevard, Rose Avenue, Oak Street, Central Avenue, Hilda Avenue and Main Street. Route will operate every 30 minutes weekdays 6:30 a.m.-8:09 p.m.

ROUTE ADJUSTMENTS

Link 21 – Universal Studios (Orange County) – The current bus stop on Valencia College Drive will be eliminated. Buses will serve a new stop near the Valencia College Nursing and Fitness Center via Kirkman Road, Valencia College Drive and Receiving Road.

Link 37 – Pine Hills/Florida Mall (Orange County) – The current bus stop on Valencia College Drive will be eliminated. Buses will serve a new stop near the Valencia College Nursing and Fitness Center via Kirkman Road, Valencia College Drive and Receiving Road.

Link 301 – Pine Hills/Animal Kingdom (Orange County) – Afternoon trip from Pine Hills to Animal Kingdom Lodge will serve All-Star Resort. Minor schedule changes.

Link 303 – Washington Shores/Disney Hollywood Studios (Orange County) – Routing to/from Hollywood Studios will change. Bus stop will change from current location to a new stop located at the new Cast Services building. Service to All-Star Resort will be eliminated. Minor schedule adjustments.

SCHEDULE ADJUSTMENTS

- **Link 8** W. Oak Ridge Road/International Drive (Orange County) 4:51 a.m. weekday trip from Orlando Vineland Premium Outlets to downtown Orlando will change to 4:43 a.m.
- Link 11 S. Orange Avenue/Orlando International Airport (Orange County) Minor schedule adjustments.
- Link 18 S. Orange Avenue/Kissimmee (Orange County/Osceola County) Minor schedule adjustments.
- **Link 38** Downtown Orlando/SeaWorld (Orange County) Minor schedule adjustments.
- Link 50 Downtown Orlando/Magic Kingdom (Orange County) Minor schedule adjustments.
- Link 57 John Young Parkway (Orange County/Osceola County) Minor schedule adjustments.
- **Link 60** LYMMO Orange Line (Orange County) On Friday and Saturday, the last trip will leave CentroPlex Garage at 10:45 p.m.
- **Link 62** LYMMO Grapefruit Line (Orange County) On Friday and Saturday, the last trip will leave Church Street and Magnolia Avenue at 10:45 p.m.
- Link 108 South U.S. 441/Kissimmee (Orange County/Osceola County) Minor schedule adjustments.

Link 111 - SeaWorld/Orlando International Airport (Orange County) - Minor schedule adjustments.

FastLink 407 – Kissimmee/Orlando International Airport/Medical City (Orange County/Osceola County) – Minor schedule adjustments.

Link 416 – Poinciana/Haines City (Osceola County/Polk County) – Will extend the 5:40 a.m. trip from Walmart and the 1:55 p.m. trip from Haines City Plaza to serve Haines City High School.

FastLink 441 – Downtown Orlando/Kissimmee (Orange County/Osceola County) – Minor schedule adjustments.

NeighborLink 622 – Oviedo (Seminole County) – Minor schedule adjustments.

-LYNX-

For more information please contact Matt Friedman, Director of Marketing Communications, at 407-254-6206 or mfriedman@golynx.com (mailto:mfriedman@golynx.com).

« back to press releases (/news-events/press-releases.stml)

^{*} Subject to change,



CH 11-14-2018

MetroPlan Orlando 2019 Board & Committee Meeting Schedule

250 S. Orange Avenue, Suite 200 Orlando, FL 32801

	MetroPlan	Community	Technical	TSMO***	TDLCB***	Municipal Advisory
	Orlando Board	Advisory	Advisory			Committee (MAC)
		Committee (CAC)	Committee (TAC)			
	2 nd Wednesday @	4 th Wednesday @	4 th Friday @ 10:00	4 th Friday @	2 nd Thursday	Thursday prior to the
	9:00 a.m.	9:30 am.	a.m.	8:30 a.m.	Quarterly @ 10:00	Board meeting @
					a.m.	9:30 a.m.
January		January 23	January 25	January 25		
February	February 13	February 27	February 22	February 22	February 14	February 7
March	March 13					March 7
April		April 24	April 26	April 26		
May	May 8	May 22	May 24	May 24	May 9	May 2
June	June 12	June 26	June 28	June 28		June 6
July	July 10					*
August		August 28	August 23	August 23	August 8	
September	September 11					September 5
October		October 23	October 25	October 25		
November	November 13			N N. B	November 14	November 7
December	December 11	December 4*	December 6*	December 6*		December 5

No meeting

* Holiday Adjustment ** Adjustment Due to Conflict

*** TSMO - Transportation Systems Management & Operations TDLCB - Transportation Disadvantaged Local Coordinating Board