



# DISTRICT FIVE Work Program Public Hearing

FY 24/25 to FY 28/29

October 27, 2023 TAC Meeting



### FDOT Work Program (FY 2024/25 - FY 2028/29)

### **Important Dates:**

- District 5 Public Comment Deadline: November 3, 2023
- Central Office Submits Final Tentative Work Program to Executive Office of the Governor: December 26, 2023
- Florida Transportation Commission Public Hearing: January 8, 2024
- Florida State Legislation 2024 Session: January 9 to March 15
- Adoption: July 1, 2024



### **Work Program Key Influence Factors**








	2021	2022	2023	
Contract Price Adjustments	n/a	n/a	\$363.16M	
Cost of Materials: New Construction Index	\$5M per Mile	\$6.5M per Mile	\$7.6M per Mile	17
Cost of Materials: Resurfacing Index	\$751K per Mile	\$869K per Mile	\$1.1M per Mile	26

### **Tentative Work Program (FY 2024/25 - FY 2028/29)**



Conservative Allocation and Revenue growth

Resurfacing Program Adjustments



Conservative Contingency Levels





### **DELETIONS**

#### FM# 451255-1 (Orange County):

- SR 482 (Sand Lake Road) at President's Drive
- Safety Project
- Construction and Construction Support deleted from FY 25/26, based on coordination with local agency as included in programmed FM# 433663-1.

#### FM# 451709-1 (Osceola County):

- Osceola County Culvert Rehabs (Preventive Maintenance)
- Bridge Repair/Rehabilitation
- Construction and Construction Support deleted from FY 24/25 due to the culverts being replaced within construction projects programmed.

#### FM# 438488-1 (Seminole County):

- Seminole-Orlando Sanford Airport Airport Parking
- Aviation Revenue / Operational
- Capital Grant deleted from FY 24/25, based on coordination with aviation authority.

### FM# 438844-1 (Seminole County):

- Seminole-Orlando Sanford Airport Widen Airport Boulevard
- Aviation Capacity Project
- Capital Grant deleted from FY 24/25, based on coordination with aviation authority.

### **DEFERRALS**

#### **FM# 239422-1 (Orange County):**

- SR 434 (Forest City) from SR 424 (Edgewater Drive) to the Seminole County Line
- Add Lanes and Reconstruct
- Construction and Construction Support deferred from FY 26/27 to FY 27/28, based on work program balancing.

### FM# 437131-1 (Orange County):

- SR 50 (U.S. 17/92/Colonial Drive), from Irvington Avenue to Maguire Boulevard
- Drainage Improvements
- Construction and Construction Support deferred from FY 25/26 to FY 26/27, based on work program balancing.

### FM# 449214-1 (Orange County):

- SR 423, from Kingswood Drive to Adanson Street
- Intersection Improvement
- Construction and Construction Support deferred from FY 24/25 to FY 25/26, based on work program balancing.

### FM# 418403-7 (Osceola County):

- John Young Parkway (U.S. 17/92) at Pleasant Hill Road
- Intersection Improvement
- Right of Way deferred from FY 24/25 to FY 25/26 and Construction and Construction Support deferred from FY 26/27 to FY 27/28, based on work program balancing.

### **DEFERRALS**

#### FM# 437200-2 (Osceola County):

- U.S. 17/92, from Ivy Mist Lane to Avenue A
- Add Lanes and Reconstruct
- Design deferred from FY 25/26 to FY 26/27, based on work program balancing.

### FM# 437932-2 (Osceola County):

- Central Avenue, from Dankin Avenue at Church Street to W. Donegan Avenue
- Urban Corridor Improvements
- Design deferred from FY 24/25 to FY 25/26 and Right of Way deferred from FY 26/27 to FY 27/28, based on local agency coordination.

#### FM# 444900-2 (Seminole County):

- Town Center Sidewalks, various streets
- Sidewalk
- Construction and Construction Support deferred from FY 25/26 to FY 27/28, based on local agency coordination.

#### FM# 444994-1 (Seminole County):

- North Village Connectivity, various sidewalks
- Sidewalk
- Construction and Construction Support deferred from FY 25/26 to FY 27/28, based on local agency coordination.

### The Five-Year Outlook

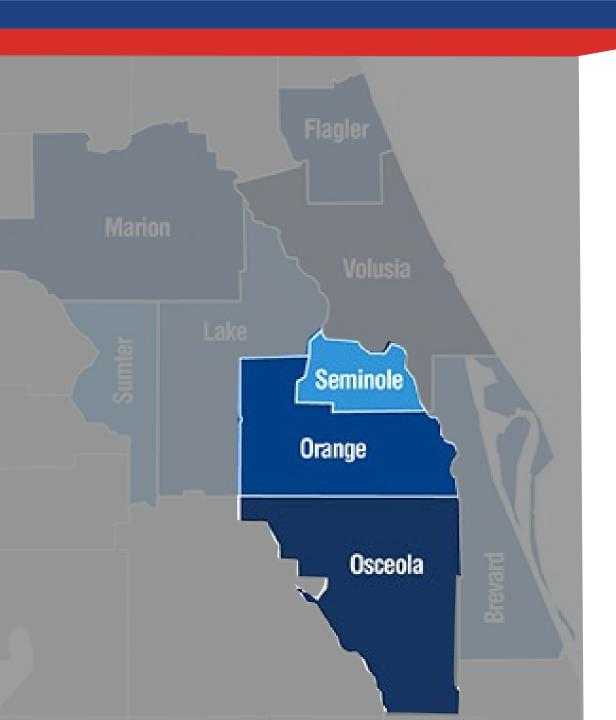
County	FY 2024/25	FY 2025/26	FY 2026/27	FY 2027/28	FY 2028/29	TOTAL
Orange	\$344,186,004	\$245,482,045	\$278,164,892	\$182,262,334	\$192,337,460	\$1,242,432,735
Osceola	\$154,520,432	\$1,303,807,304	\$33,560,434	\$114,426,820	\$8,516,092	\$1,614,831,082
Seminole	\$70,811,706	\$100,721,675	\$46,755,137	\$15,934,180	\$7,270,661	\$241,493,359
TOTAL	\$569,518,142	\$1,650,011,024	\$358,480,463	\$312,623,334	\$208,124,213	\$3,098,757,176



### MetroPlan Orlando Region – Funding Breakdown

Project Type	Five-Year Estimated (Orange)	Five-Year Estimated (Osceola)	Five-Year Estimated (Seminole)	Total
Safety	\$47,034,507	\$163,046,631	\$10,632,305	\$220,713,443
Capacity	\$242,560,530	\$1,261,189,235	\$16,200,925	\$1,519,950,690
Preservation	\$113,343,453	\$106,846,408	\$52,410,642	\$272,600,503
Multi-modal	\$628,809,596	\$13,200,000	\$50,229,539	\$692,239,135
Operations	\$40,876,764	\$30,243,127	\$12,262,179	\$83,382,070
Bike/Ped	\$51,212,317	\$20,864,819	\$40,205,149	\$112,282,285
Misc.	\$118,595,568	\$19,440,862	\$59,552,620	\$197,589,050






### **Key Projects**





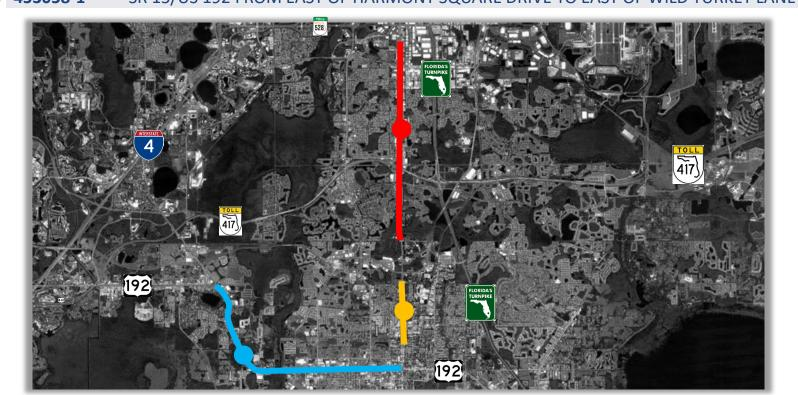
### **Key Projects - Resurfacing Projects**

Seminole Co	<u>ounty</u>			
FPID	Project Description	<b>Total Cost</b>	Phase	Fiscal Year
452880-1	SR 436 FROM EAST OF LAKE HARRIET DRIVE TO WEST OF WYMORE ROAD/DOUGLAS AVENUE	\$9,752,715	PE/CST	FY 25/27
452912-1	SR 434 FROM MCCULLOCH ROAD (ORANGE COUNTY LINE) TO NORTH OF CLONTS STREET	\$11,862,769	PE/CST	FY 25/27
.01011		Ψ==)σσ=), σσ	/	,
	· · · · · · · · · · · · · · · · · · ·	<b>¥12/002/100</b>	, , ,	
Orange Coul	· · · · · · · · · · · · · · · · · · ·	Total Cost	Phase	Fiscal Year
Orange Cou	nt <u>y</u>	. , ,		



### **Key Projects - Resurfacing Projects**

<b>Orange Cou</b>	nt <u>y</u>			
FPID	Project Description	<b>Total Cost</b>	Phase	Fiscal Year
452882-1	SR 500 / US 441 / 17/92 FROM OSCEOLA COUNTY LINE TO NORTH OF CARONI DRIVE	\$17,973,717	PE/CST	FY 25/27
Osceola Co	<u>inty</u>			
FPID	Project Description	Total Cost	Phase	Fiscal Year
FPID 448783-1	Project Description  US-192/VINE STREET FROM BAMBOO LANE TO MAIN STREET	<b>Total Cost</b> \$32,986,353	<b>Phase</b> CST	Fiscal Year FY 25
	•			

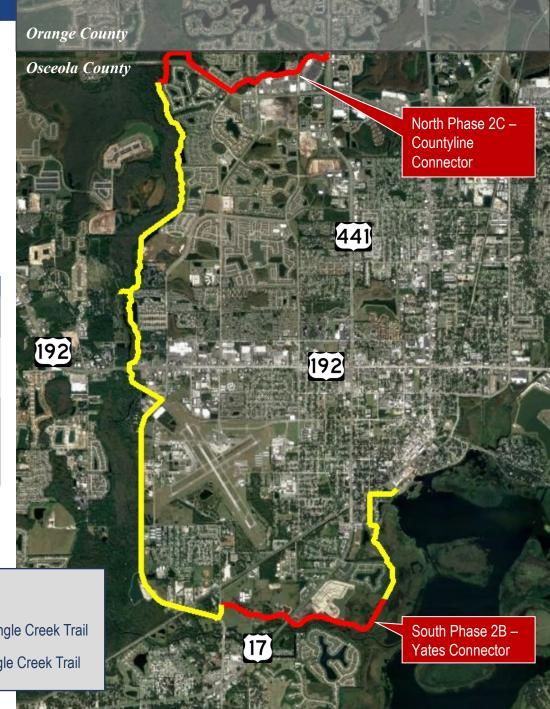






### Key Projects – Bike Path/Trail Projects

Osceola County							
FPID	Project Description	Total Cost	Phase	Fiscal Year			
442334-3	SHINGLE CREEK TRAIL SOUTH PHASE 2B YATES CONNECTOR	\$9,226,072	CST	FY 25			
442870-2	SHINGLE CREEK TRAIL NORTH PHASE 2C COUNTYLINE CONNECTOR	\$9,832,243	CST	FY 26			



Existing Shingle Creek Trail

Future Shingle Creek Trail

### **Key Projects – Orange County**

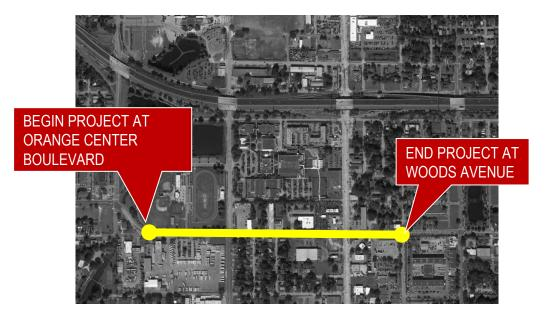
#### FM# 452545-1:

Urban Corridor Improvements, Safety

West Gore Street Urban Corridor Improvements

Preliminary Engineering funded in FY 28/29

Funding in Tentative Work Program: \$2,976,575



#### FM# 453486-1:

Urban Corridor Improvements, Safety

Rock Springs Road from North Publix Entrance to Lester Road Complete Streets

Design funded in FY 24/25 and Construction funded in FY 26/27

Funding in Tentative Work Program: \$5,809,200



### **Key Projects – Bike Path/Trail**

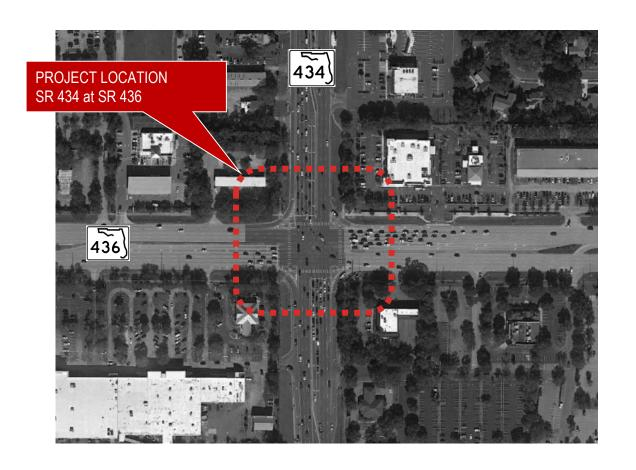
#### FM# 450919-2:

Bike Path/Trail, Seminole County

Seminole Wekiva Trail Pedestrian Tunnels at SR 434 and SR 436

Construction funded in FY 25/26

Funding in Tentative Work Program: \$34,258,711



### **Key Projects – Truck Parking**



#### FM# 446445-1:

- Parking Facility
- Truck Parking Central Florida Corridor: Seminole County Site
- Construction funded in FY 25/26
- Funding in Tentative Work Program: \$22,810,082

#### FM# 446445-5:

- Parking Facility
- Truck Parking Central Florida Corridor: Osceola County Site
- Design funded in FY 24/25 and Right of Way funded in FYs 24/25 and 27/28 to 28/29
- Funding in Tentative Work Program: \$13,813,264



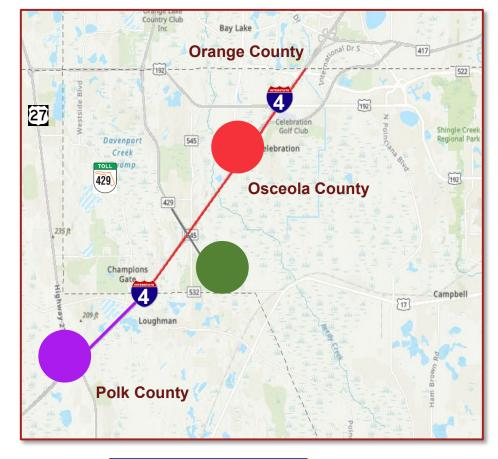


### Central Florida Region I-4 Focus

### Three focus projects:

- I-4 from Champions Gate to S.R. 536 (Osceola)
- Design-Build contract spring 2024
- Construction phases to begin 2025
- Poinciana Parkway Extension Connector (Osceola)
- I-4 from U.S. 27 to Champions Gate (Polk)

Deliver projects over next 10 years.











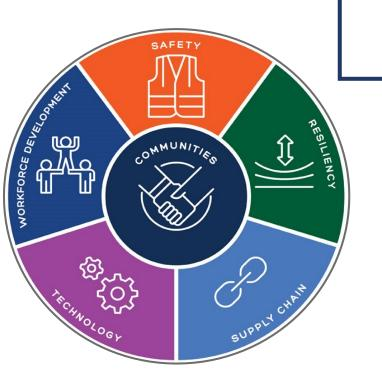


### MPO Summary

52

Priority Projects Funded

\$816,807,290



## Other Funding Opportunities

#### **Grants:**

- Infrastructure Investment and Jobs Act (IIJA); i.e., PROTECT, MEGA, INFRA, SS4A, etc.
- Federal Transit Administration (FTA)
   Grants
- Previous MPO Awards:
   Safe Streets and Roads for All (SS4A);
   Planning Grant
- FDOT Letter of Consistency
- Contact: Alice Guiliani, D5 PLEMO;
   Email: Alice.Guiliani@dot.state.fl.us



### Thank you!

Katherine Alexander-Corbin
Program Management Administrator

### Contact:

Phone: (386) 943-5168

Email: Katherine.Alexander@dot.state.fl.us

Alternate Email: <u>D5-WPPH@dot.state.fl.us</u>

Website: <a href="https://www.fdot.gov/wpph/district5">www.fdot.gov/wpph/district5</a>

