

MUNICIPAL ADVISORY COMMITTEE AGENDA

June 7, 2018 @ 9:30 A.M.



MUNICIPAL ADVISORY COMMITTEE MEETING NOTICE

DATE: Thursday, June 7, 2018

LOCATION: MetroPlan Orlando

David L. Grovdahl Board Room 250 S. Orange Avenue, Suite 200

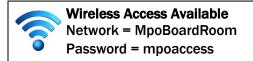
Orlando, FL 32801

**Click here for Directions to Our Office **

TIME: 9:30 a.m.

AGENDA

Thank you for silencing your cell phones during the meeting.



- I. CALL TO ORDER
- II. PLEDGE OF ALLEGIANCE
- III. CHAIRMAN'S COMMENTS Chairman John Dowless
- IV. PARTNER REPORTS
 - LYNX
 - Florida Department of Transportation
 - Florida's Turnpike Enterprise
- V. AGENDA REVIEW Ms. Virginia Whittington
- VI. CONFIRMATION OF QUORUM Ms. Cathy Goldfarb

VII. PUBLIC COMMENTS ON ACTION ITEMS

Comments from the public will be heard pertaining to <u>Action Items</u> on the agenda for this meeting. People wishing to speak must complete a "Speakers Introduction Card" at the reception desk. Each speaker is limited to two minutes. People wishing to speak on other items will be acknowledged under Agenda Item XI.

VIII. ACTION ITEMS

A. Approval of the Meeting Minutes (Tab 1)

Approval is requested of the May 3, 2018 meeting minutes provided in Tab 1.

B. FDOT Amendment to FY 2017/18 - 2021/22 Transportation Improvement Program (Tab 2)

Mr. Keith Caskey, MetroPlan Orlando staff, is requesting the Municipal Advisory Committee to recommend that the FY 2017/18 - 2021/22 Transportation Improvement Program (TIP) be amended to include a project on SR 60 in Osceola County. A letter from FDOT explaining the amendment request is provided in Tab 2, along with a fact sheet prepared by MetroPlan Orlando staff and the draft resolution to be presented at the June 13th Board meeting.

C. 2040 LRTP Addendum: Approval of Transportation Performance Measures (Tab 3)

Mr. Nick Lepp, MetroPlan Orlando staff, is requesting the MAC to recommend approval of MetroPlan Orlando's transportation performance measures. An attachment is provided at Tab 3.

IX. PRESENTATIONS AND STATUS REPORTS

A. Preview of FY 2018/19 - 2022/23 Transportation Improvement Program (Tab 4)

Mr. Keith Caskey, MetroPlan Orlando staff, will present a preview of the new FY 2018/19 – 2022/23 Transportation Improvement Program (TIP). Copies of the FDOT highway, TSMO, bicycle and pedestrian, transit and commuter rail sections of the TIP are provided at Tab 4. A copy of the FY 2022/23 – 2039/40 Prioritized Project List (PPL) that was adopted last year and has been updated to highlight the latest project phases that have been funded based on the new TIP is also provided. The TIP will be presented for approval at the July 5th MAC meeting.

B. SunRail Update: Southern Expansion and Quiet Zones

Mr. George Gault, SunRail Program Manager, will provide an update on SunRail's Southern Expansion into Osceola County. The presentation will also include an update on quiet zones.

IX. GENERAL INFORMATION (Tab 5)

A. FDOT Monthly Construction Status Report

The latest FDOT monthly construction status report for the Orlando area is enclosed.

B. Air Quality Report

The latest air quality report for the MetroPlan Orlando area will be provided at the meeting.

C. MetroPlan Orlando Board Highlights

Highlights from the May 2018 MetroPlan Orlando Board meeting are enclosed.

D. LYNX Press Releases

The latest press releases from LYNX are enclosed for information.

X. UPCOMING MEETINGS OF INTEREST

A. Public Hearing for FY 2018/19 - 2022/23 Transportation Improvement Program (TIP)

A public hearing to review the FY 2018/19 – 2022/23 TIP will be held on **Monday, June 11, 2018** in the MetroPlan Orlando Board Room, 250 South Orange Avenue, Suite 200, Orlando, FL 32801. Maps will be available for review at 5:30 p.m. and the public hearing will begin at 6:00 p.m.

B. MetroPlan Orlando Board Meeting

The next MetroPlan Orlando Board meeting will be held on June 13, 2018, at 9:00 a.m.

C. Next Municipal Advisory Committee meeting – July 5, 2018 at 9:30 a.m.

XI. MEMBER COMMENTS

XII. PUBLIC COMMENTS (GENERAL)

XIII. ADJOURNMENT

In accordance with the Americans with Disabilities Act (ADA), if any person with a disability as defined by the ADA needs special accommodations to participate in this proceeding, he or she should contact Ms. Cathy Goldfarb, MetroPlan Orlando, 250 South Orange Avenue, Suite 200, Orlando, Florida, 32801 or by telephone at (407) 481-5672 x315 at least three business days prior to the event.

Persons who require translation services, which are provided at no cost, should contact MetroPlan Orlando at (407) 481.5672 x315 or by email at cgoldfarb@metroplanorlando.org at least three business days prior to the event.

As required by Section 286.0105, Florida Statutes, MetroPlan Orlando hereby notifies all interested parties that if a person decides to appeal any decision made by MetroPlan Orlando with respect to any matter considered at such meeting or hearing, he or she may need to ensure that a verbatim record is made to include the testimony and evidence upon which the appeal is to be based.



MUNICIPAL ADVISORY COMMITTEE MINUTES

DATE: Thursday, May 3, 2018

LOCATION: MetroPlan Orlando Board Room

250 S. Orange Avenue, Suite 200

Orlando, Florida 32801

TIME: 9:30 a.m.

Council President John Dowless, Chairman, presided

Members in attendance:

Mayor Nathan Blackwell, City of St. Cloud
Mayor Gary Bruhn, Town of Windermere
Mr. Roger Dixon, CAO, for Mayor Eddie Cole, Town of Eatonville
Council President John Dowless, City of Edgewood
Commissioner Richard Firstner, City of Ocoee
Mayor Charlene Glancy, City of Casselberry
Mayor Charles Lacey, City of Winter Springs
Mayor A. Dale McDonald, City of Maitland
Commissioner Joseph McMullen, Town of Oakland

Members not in attendance:

Mayor Steve Leary, City of Winter Park Mayor Lydia Pisano, City of Belle Isle Commissioner Sid Miller, City of Lake Mary Mayor Ben Paris, City of Longwood Mayor Dominic Persampiere, City of Oviedo Vacant, City of Winter Garden

Others in attendance were:

Mr. Doug Robinson, LYNX

Ms. Kellie Smith, FDOT

Mr. David Cooke, Florida's Turnpike Enterprise

Mr. Keith Caskey, MetroPlan Orlando

Mr. Nick Lepp, MetroPlan Orlando

Mr. Eric Hill, MetroPlan Orlando

Ms. Crystal Mercedes, MetroPlan Orlando

Ms. Virginia Whittington, MetroPlan Orlando

Ms. Cathy Goldfarb, MetroPlan Orlando

I. CALL TO ORDER

Chairman John Dowless called the meeting to order at 9:34 a.m.

II. PLEDGE OF ALLEGIANCE

Chairman Dowless led the committee in the Pledge of Allegiance

III. CHAIR'S ANNOUNCEMENTS

Chairman Dowless welcomed new MAC member Commissioner Richard Firstner, City of Ocoee. He reported that Mayor Bruhn would be representing MAC at the MetroPlan Orlando May 9 Board meeting since both he and Mayor Persampiere were scheduled to be out of town. Chairman Dowless noted that Mayor Leary was unable to attend the MAC meeting.

IV. CONFIRMATION OF QUORUM

Ms. Goldfarb confirmed a quorum was present.

V. PARTNER REPORTS

LYNX

Mr. Doug Robinson, LYNX, reported that LYNX is working on the feeder bus service for the SunRail Southern Expansion. LYNX, he noted, is planning to add one new route and additional service hours to some existing routes. Mr. Robinson told MAC members that in terms of the LYNX Forward iniative, ridership forecasting had begun with the next step being developing an interim plan with preliminary restructure scheduled for FY'19. He reported that the SR 436 Study Project Advisory Working Group met recently and a market assessment of stations that were ready for Bus Rapid Transit and station analysis were underway. The Project Advisory Group's findings were scheduled to go to the LYNX Board in July for action and adoption. Mr. Robinson added that he did not have specific numbers for the percentage of riders using the mobile payment app, PawPass. However, pass sales were up to 20,000 a month. He noted that the real-time fixed route app was up to 23,000 downloads and the NeighborLink app had 4,500 downloads. Mr. Robinson told committee members that LYNX had entered into an agreement with LYFT previously for paratransit service and now UBER was back on the table as a potential provider as well.

FDOT

Ms. Kellie Smith, FDOT, told MAC members that a SunRail Poinciana Train Tour was scheduled for May 19th. She added that a flyer with details on the tour would be forwarded to Ms. Whittington to distribute to MAC.

Florida's Turnpike Enterprise

Mr. David Cooke, Florida's Turnpike Enterprise (FTE), reported that a new liaison was being, hired and would be attending the next MAC meeting.

VI. AGENDA REVIEW/FOLLOW-UP

Ms. Virginia Whittington called attention to a change to the minutes adding Mayor Lydia Pisano to the list of non-attendees for the February 8th MAC meeting. She stated that the minutes had been corrected and presented for approval. There were no other changes to the agenda. She welcomed Commissioner Firstner and welcomed back Ms. Kellie Smith. Ms. Whittington noted that the location of the May 9th MetroPlan Orlando Board meeting is Second Harvest Food Bank.

VII. Public Comments on Action Items

None.

VIII. ACTION ITEMS

A. Approval of the Meeting Minutes

Approval was requested of the March 8, 2018 meeting minutes which were provided.

MOTION: Mayor Gary Bruhn moved for approval of the March 8, 2018 meeting minutes. Mayor Nathan Blackwell seconded the motion, which passed unanimously.

B. FDOT Amendment to FY 2017/18 - 2021/22 TIP

Mr. Keith Caskey, MetroPlan Orlando staff, requested MAC recommend that the FY 2017/18 - 2021/22 TIP be amended to provide additional funding for three existing projects in the TIP and add three new projects. The existing projects included:

- the railroad quiet zone project in Maitland
- the Wekiva Parkway project in Seminole County
- the Pomegranate Avenue safety project in Sanford

The new projects included:

- the Orange County Advanced Traffic Management Phase 4
- the UCF Automated Shuttle Service
- the Emory Canal Bike Trail in Kissimmee

A letter from FDOT explaining the amendment request was provided, along with a fact sheet prepared by MetroPlan Orlando staff and the draft resolution to be presented at the May 9^{th} Board meeting.

MOTION: Mayor Gary Bruhn moved for approval of the FDOT Amendment to FY 2017/18 - 2021/22 TIP. Mayor Nathan Blackwell seconded the motion, which passed unanimously.

C. Approval of Final FY 2018/19 - 2019/20 UPWP

Action was requested by Mr. Nick Lepp, MetroPlan Orlando staff, to recommend approval of the final version of the FY 2018/19 - 2019/20 Unified Planning Work Program (UPWP), which included changes based on comments from the reviewing agencies. The UPWP can be reviewed at https://metroplanorlando.org/wp-content/uploads/DRAFT-FY2019-FY2020-UPWP-AS-OF-2018-02-15.pdf. Mr. Lepp told MAC members that the draft UPWP was previewed at the last meeting and since then only minor comments had been received from the reviewing agencies. Chairman Dowless asked what the pass through funds for LYNX targeted for. Mr. Robinson responded that the funds were capital funds and used to purchase vehicles.

IX. PRESENTATIONS AND STATUS REPORTS

A. Preview of Performance Measures

Mr. Nick Lepp, MetroPlan Orlando staff, presented a preview of MetroPlan Orlando's transportation performance measures. This was scheduled to be an action item at the June 7th MAC meeting. Mr. Lepp reviewed the old planning process along with the new planning process for 2045, which will include the performance measures. He noted that the planning factors needed to match the goals and be consistent with the Long Range Plan. In terms of the new process, he reported that corridors will be identified first, ranked next and then projects will be looked at. Mr. Lepp told committee members that project equity issues among the three counties would be taken into consideration. He noted that MetroPlan Orlando board and committees will have the opportunity to view the projects and the projects that have already started will advance. Chairman Dowless asked how the new process was different. Mr. Lepp responded that the new process is based on grouping of projects and it will need to be shown why a project should be next in line. He added that the allocations will still be percentage based and every five years the goals will be either reevaluated or new goals added.

B. Presentation on Connected and Autonomous Vehicles

Mr. Eric Hill, MetroPlan Orlando staff, gave a presentation on connected and autonomous vehicles. Mr. Hill told MAC members that safety is an important factor in connected and autonomous vehicles. He reviewed National Highway Traffic Safety Administration (NHTSA) data on traffic fatalities, a majority of which were caused by human error. Mr. Hill noted that technology was constantly evolving. He reviewed the levels of automation, benefits these vehicles provide and federal and state legislation that has been enacted supporting connected and autonomous vehicles, along with USDOT policy guidance. In addition, Mr. Hill reviewed due diligence efforts on the part of locals; connected and autonomous vehicle efforts underway throughout the state of Florida; and some of the uncertainties associated with the technology. He told committee members that connected and autonomous vehicles have support from both the public and private sectors. Discussion ensued regarding autonomous vehicles possibly reducing infrastructure cost and retrofitting older model vehicles. Mr. Hill reported that possible infrastructure cost savings would be a part of scenario planning and retrofitting vehicles could be possible. He added that some companies had offered retrofitting, but they had to close down due to not meeting safety standards. Ms. Virginia Whittington called attention to the Florida High Tech magazine that had been provided and noted that Mr. Hill had been quoted in an

article in the magazine.

C. Presentation on Bicycle & Pedestrian Crash Data Report

Mr. Mighk Wilson, MetroPlan Orlando staff, gave a presentation on MetroPlan Orlando's latest report on bicycle and pedestrian crash data. Mr. Wilson reviewed data on crashes over the past ten years, crash typing, safety factors when crossing mid-block, bicyclist trends and numbers, data on safety in numbers and a proposed Safety Action Plan. He provided safety countermeasures including targeting behavior. Mayor McDonald asked if it would be possible for Mr. Wilson to conduct a work session with the Maitland City Council on bicycle and pedestrian safety.

D. Presentation on FY 2016/17 Travel Time Delay Study

Ms. Crystal Mercedes, MetroPlan Orlando staff, gave a presentation on MetroPlan Orlando's FY 2016/17 Travel Time Delay Study. Ms. Mercedes told committee members that 2016/17 was the second year that MetroPlan Orlando was responsible for conducting the retiming in-house. She reported that 23 corridors were retimed in 2017 (over 58 miles) and she provided a breakdown of corridors by county. Ms. Mercedes gave a retiming benefit cost analysis, using a section of Curry Ford Road as an example, and provided information on the benefit cost analysis trend data from 2010 to 2017. She also called attention to key observations from the study. It was noted that MAC had originally called attention to the need for traffic signal retiming.

X. GENERAL INFORMATION

A. FDOT Monthly Construction Status Report

The latest FDOT Monthly Construction Status Report for the Orlando area was provided.

B. FDOT Quarterly Variance Report

The latest FDOT Quarterly Variance Report for the Orlando area was provided.

C. Air Quality Report

The latest air quality report for the MetroPlan Orlando area was provided.

D. MetroPlan Orlando Board Highlights

A copy of the March 14, 2018 Board Meeting Highlights were provided.

E. LYNX Press Releases

A set of press releases from LYNX was provided.

XI. UPCOMING MEETINGS OF INTEREST

A. MetroPlan Orlando Board Meeting

The next MetroPlan Orlando Board meeting will be held on May 9, 2018, at 9:00 a.m. at the Second Harvest Food Bank, 411 Mercy Drive, Orlando, FL 32805.

B. Next Municipal Advisory Committee meeting – June 7, 2018 at 9:30 a.m.

XII. MEMBER COMMENTS

None.

XII. PUBLIC COMMENTS (GENERAL)

None.

XIV. ADJOURNMENT

MOTION: Mayor Gary Bruhn moved to adjourn the May 3, 2018 MAC meeting.

Mr. Roger Dixon, CAO, seconded the motion, which passed unanimously.

The Municipal Advisory Committee meeting was adjourned at 10:40 a.m.

The meeting was recorded and transcribed by Ms. Cathy Goldfarb.

Approved this 7th day of June 2018.

Council President John Dowless, Chairman

Ms. Cathy Goldfarb, Senior Board Services Coordinator

As required by Section 286.0105, Florida Statutes, MetroPlan Orlando hereby notifies all interested parties that if a person decides to appeal any decision made by MetroPlan Orlando with respect to any matter considered at such meeting or hearing, he or she may need to ensure that a verbatim record is made to include the testimony and evidence upon which the appeal is to be based.



Board Action Fact Sheet

Meeting Date: June 13, 2018

Agenda Item: IX.A (Tab 2)

Roll Call Vote: Yes

Action Requested: FDOT requests approval of an amendment to the FY 2017/18 -

2021/22 Transportation Improvement Program.

Reason: FDOT is adding funding for a project on SR 60.

Summary/Key Information: Items of particular significance for our Committees and the Board are as follows:

- This amendment adds \$350,000 in ACNP funds for the design of the four-laning of SR 60 from Grape Hammock Road in Polk County to east of the Kissimmee River Bridge in Osceola County in FY 2020/21.
- The PD&E study for this project has been completed but has not received National Environmental Policy Act (NEPA) approval.
- In order for the PD&E study to receive NEPA approval, it is necessary to show the next project phase (design) as programmed in the TIP so the project will be in compliance with planning consistency.
- The funding for this project is coming from FDOT District 1 since the majority of this project is located in Polk County, and this amendment is being included in MetroPlan Orlando's TIP for information purposes since a small portion of the project is in Osceola County.

MetroPlan Budget Impact: None

Local Funding Impact: None

CAC: Recommended for approval on May 23, 2018

TSMO: Recommended for approval on May 25, 2018 TAC: Recommended for approval on May 25, 2018

MAC: To be taken up on June 7, 2018

Staff Recommendation: Recommends approval

Supporting Information: These documents are provided at Tab 2:

FDOT letter dated May 14, 2018

Proposed Board Resolution No. 18-07

RICK SCOTT GOVERNOR 719 S. Woodland Boulevard DeLand, Florida 32720-6834 MIKE DEW SECRETARY

May 14, 2018

Mr. Gary Huttmann Deputy Executive Director MetroPlan Orlando 250 South Orange Ave., Suite 200 Orlando, FL 32801

Dear Mr. Huttmann:

Subject: REQUEST FOR TRANSPORTATION IMPROVEMENT PROGRAM

CHANGES

The Florida Department of Transportation requests the following changes to be made to MetroPlan Orlando's Transportation Planning Organization's Adopted Fiscal Years 2017/2018 – 2021/2022 and Fiscal Years 2018/2019 – 2022/2023 Transportation Improvement Program (TIP) in coordination with the corresponding changes to the Department's Adopted Work Program. Please make sure that you put the amendment date on your cover page of the TIP and the page of the TIP that the project is listed on.

OSCEOLA COUNTY

FM#433856-3 State Road 60 From Grape Hammock Road to East of Kissimmee

River Bridge - Add Lanes and Reconstruct Project - Project

Sponsor: Florida Department of Transportation

Current TIP Status:

Project is currently not in the TIPs for Fiscal Years 2017/2018 - 2021/2022 or Fiscal Years 2018/2019 - 2022/2023.

Current TIP:

Phase	Original Funding Type	Original Amount	Fiscal Year
PE (Design) In-House Charges	None	\$0.00	2021
		\$0.00	2021
	TOTAL	\$0.00	

Proposed Amendment:

Phase	Amended Funding Type	Amended Amount	Fiscal Year
PE (Design) In-House Charges	ACNP (Federal)	\$350,000.00	2021
	TOTAL	\$350,000.00	

Difference: \$350,000.00

Explanation: This request is to add the design phase in Fiscal Year 2020/2021 in order for the Project Development and Environment (PD&E) phase, which has been completed, to be in compliance with planning consistency and receive National Environmental Policy Act (NEPA) approval.

Sincerely,

Kellie Smith

281

Government Liaison Administrator

District Five

cc: Harry Barley, Executive Director, MetroPlan Orlando

Keith Caskey, Managing of Planning Services, MetroPlan Orlando



RESOLUTION NO. 18-07

SUBJECT:

Amendment to the FY 2017/18 - 2021/22 Transportation Improvement Program

WHEREAS, the Orlando Urbanized Area Metropolitan Planning Organization (MPO), d.b.a. MetroPlan Orlando, is the duly designated and constituted body responsible for carrying out the urban transportation planning and programming process for the Orlando Urbanized Area, including the Transportation Improvement Program; and

WHEREAS, the Florida Department of Transportation (FDOT) is requesting to amend the FY 2017/18 - 2021/22 Transportation Improvement Program (TIP) in accordance with the MetroPlan Orlando Internal Operating Procedures; and

WHEREAS, the requested amendment is described as follows:

Osceola County

 FM #4338563 - SR 60 from Grape Hammock Road to East of Kissimmee River Bridge - Add Lanes and Reconstruct Project - Funding consists of \$350,000 in ACNP funds for design in FY 2020/21; and

WHEREAS, the requested amendment described above is consistent with MetroPlan Orlando's project priorities and currently adopted Long Range Transportation Plan.

NOW, THEREFORE, BE IT RESOLVED by the MetroPlan Orlando Board that the Florida Department of Transportation's amendments to the FY 2017/18 - 2021/22 Transportation Improvement Program be approved as requested.

Passed and duly adopted at a regular meeting of the MetroPlan Orlando Board on the 13^{th} day of June, 2018.

Certificate

The undersigned duly qualified as Chairwoman of the MetroPlan Orlando Board certifies that the foregoing is a true and correct copy of a Resolution adopted at a legally convened meeting of the MetroPlan Orlando Board.

	Honorable Cheryl L. Grieb, Chairwoman
Attest:	
Cathy Goldfarb, Sr. Board Services Coordinator and Recording Secretary	

Resolution No. 18-07

Page 2 of 2



Board Action Fact Sheet

Meeting Date: June 13, 2018

Agenda Item: IX.A (Tab 3)

Roll Call Vote: Yes

Action Requested:

MetroPlan Orlando Staff requests approval of an addendum to the 2040 Long Range Transportation Plan to include Performance Measures, Targets, and Planning Requirements set forth in the Fixing Americas Surface Transportation (FAST) Act. The Addendum outlines the new planning process for including a performance driven, outcome based prioritization process for the improvements identified in the LRTP and Project Priority List to be included in the Transportation Improvement Program.

Reason:

Performance Management has been integrated into the transportation planning framework of the Federal Planning Factors, MAP-21 National Goals, and Federal Planning Emphasis Areas. The "Fixing America's Surface Transportation" Act (FAST Act), signed December 4, 2015 (Pub. L. No. 114-94) builds upon the performance requirements enacted under MAP-21 by establishing timelines for State Departments of Transportation (DOTs) and MPOs to comply with the performance requirements.

Summary/Key Information:

Items of particular significance for our Committees and the Board are as follows:

- The Addendum does not change the adopted 2040 Long Range Transportation Plan Goals or Cost Feasible Plan
- Adds new performance measures developed by a committee of Technical Advisory Committee (TAC) and Community Advisory Committee (CAC) members
- Develops a process for using performance measures to evaluate our multimodal system for project prioritization

MetroPlan Budget Impact:

Additional data collection and emphasis on the Tracking the Trends (already incorporated into the UPWP adopted by the Board on May 9, 2018)

Local Funding Impact: None

Committee Action: CAC: Recommended approval May 23, 2018

TSMO: Recommended approval May 25, 2018 TAC: Recommended approval May 25, 2018

MAC: to be determined

Staff Recommendation: Recommends approval

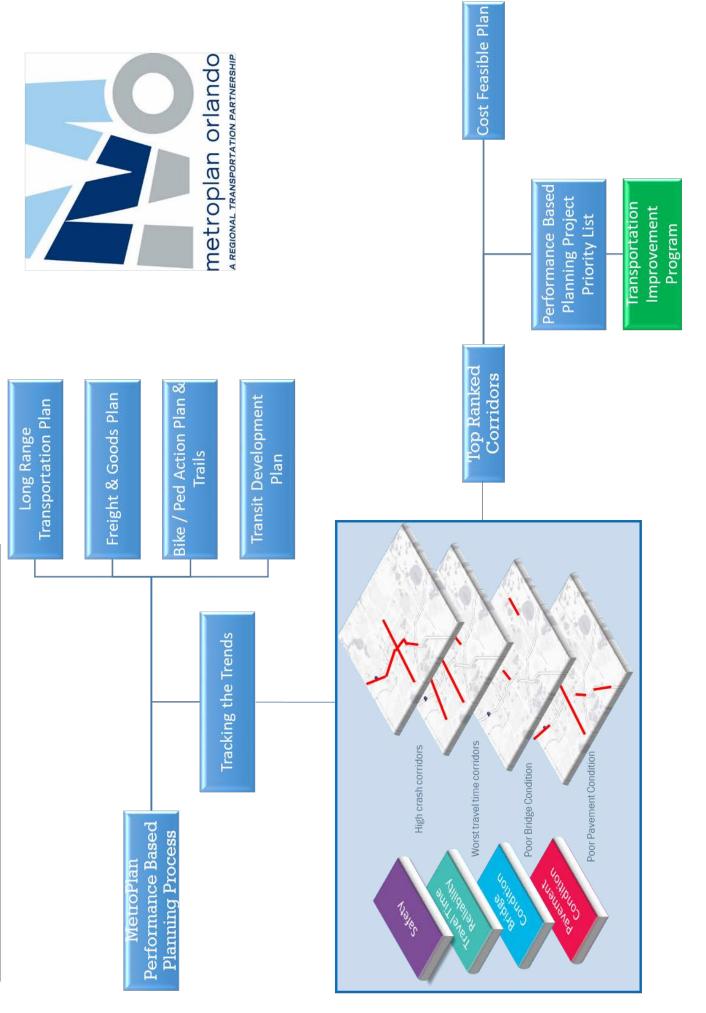
Supporting Information: These documents are provided at Tab 3:

Performance Measures and Targets

<u> MetroPlan Orlando - Performance Measures & Targets</u>

	Federal Performance Measures	Target
	Number of Fatalities (Motorized)	
	Number of Fatalities (Transit)	
	Number of Fatalities (Bicycle)	
Δ	Number of Fatalities (Pedestrian)	
afety	Number of Serious Injury (Motorized)	Vision Zero - Zero (0) fatalities, Zero
Federal Safety	Number of Serious Injury (Transit)	(0) Serious Injuries and Rate of Zero (0) per 100 million VMT
Fede	Number of Serious Injury (Bicycle)	
	Number of Serious Injury (Pedestrian)	
	Rate of Fatalities per 100 million vehicle miles of travel (all modes)	
	Rate of Serious Injuries per 100 million vehicle miles of travel (all modes)	
a £	Travel Time Reliability – Percent of interstate providing reliable travel times	TBD
Travel Time	Travel Time Reliability – Percent of non- interstate providing reliable travel times	TBD
Trav	Truck Travel Time Reliability Index	TBD
Bridg	Percent of National Highway Bridges in Good condition	TDD
Bri	Percent of National Highway Bridges in Poor condition	TBD
Pavemen	Percent of interstate pavement in Good condition	TBD
e +	Percent of interstate pavement in Poor condition	
Pav	Percent of non-interstate pavement in Good condition Percent of non-interstate pavement in Poor condition	TBD
	MetroPlan Orlando Performance Measures	
1	Evacuation route lane miles per 1,000 household	4 Lane miles per 1,000 households
2	Transportation System miles that include more than three (3) of the following	75%
	(auto, transit, designated bike & sidewalk) designed and functioning up to code Federal Aid System Miles within 20 minutes travel time to Attractions	
3	(Auto/Transit) Federal Aid System Miles within 20 minutes travel time to Convention Center	50%
	(Auto/Transit) Federal Aid System Miles within 20 minutes travel time to Regional Airports	
	(Auto/Transit) Percent of Population within 30 minute travel time to Activity Center	
4	(Auto/Transit) Number of Performance Measures or indicators where Environmental Justice	90%
5	Areas fall below the regional measure or indicator	0
6	Percent of Limited Access, Arterials & Freight Corridors with Average Speed / Posted Speed Ratio less than 0.75	100%
	Total Carbon dioxide equivalent Emissions in million metric tons	3% less than 16.7mT (2016)
7	Total Particulate Matter (Highest daily average reading for 2016)	35 µg/m3
	Total Ozone (in 3 year (2016) fourth highest average in Parts per billion)	70 ppb
8	System miles that are actively managed / monitored	50%
9	% of System miles that have documented storm water issues	0%

Performance Based Prioritization Process



Section IV

MetroPlan Orlando Transportation Improvement Program Interstate Highway Projects

May 2018 IV-1

MetroPlan Orlando Transportation Improvement Program <u>Interstate Highway Projects</u> Orange County

FDOT			Project Description				Historic Cost			Project	: Status and (\$000's)	d Cost			Estimated Future	Total	
Financial Management Number	Project Name or Designation	From	То	Length (Miles)	Work Description	2040 LRTP Reference	Prior to 2018/19 (\$000's)	2018/19	2019/20	2020/21	2021/22	2022/23	Funding Sources	Project Phases	Cost After 2022/23 (\$000's)	Project Cost (\$000's)	Responsible Agency
2424847 SIS Project	I-4 Beyond the Ultimate	W of SR 528/Beachline Expy.	W of SR 435/Kirkman Rd.	5.60	Add 4 Managed Lanes	Tech. Rep. 3 page 47	13,030	550 18,375 0 0 0 1,028 257 0 0 0 20,210	5,401 8,470 6,200 0 0 239,094 0 28,852 68,888 162,394 49,820 569,119	30 5,200 0 4,700 300 0 0 0 0 0	30 1,299 0 0 0 0 0 0 0 0 0	30 0 0 0 0 0 0 0 0 0 0	ACNP ACNP ACNP ACNP DSBH ACNP DS DSBH FINC PKYI STED Total	PE ROW RRU INC INC DSB DSB DSB DSB DSB DSB DSB	148	614,096	FDOT
2424848 SIS Project	I-4 Beyond the Ultimate	E of SR 522/Osceola Pkwy.	W of SR 528/Beachline Expy.	5.65	Add 4 Managed Lanes	Tech. Rep. 3 page 47	190,376	<u>0</u> 0	4,500 4,500	37,250 37,250	46,750 46,750	31,785 31,785	ACNP Total	ROW	4,741	315,402	FDOT
4409471 SIS Project	1-4	W of SR 528/Beachline Expy.	W of SR 435/Kirkman Rd.	3.60	Landscaping	Overview page 9	0	0 <u>0</u> 0	0 <u>0</u> 0	100 <u>0</u> 100	0 <u>0</u> 0	0 <u>6,390</u> 6,390	DI <u>DI</u> Total	PE CST	0	6,490	FDOT
4413621 SIS Project	I-4 Beyond the Ultimate	W of Central Florida Pkwy.	SR 528/Beachline Expy.	0.95	Add 4 Managed Lanes	Tech. Rep. 3 page 47	0	0 0 0 0 0	2,915 2,000 1,055 239,995 <u>57,079</u> 303,044	0 0 0 0 0 0	0 0 0 0	0 0 0 0 0	FINC FINC ACNP FINC PKYI Total	PE RRU DSB DSB DSB	50	303,094	
4413623 SIS Project	I-4 Beyond the Ultimate			3.75	Service contract payments for debt service on bonds issued by FDOT financing corportation for I-4 BTU	Tech. Rep. 3 page 47	0	0 0 0 0	0 3,529 515 <u>0</u> 4,044	0 11,328 1,646 <u>0</u> 12,974	0 0 2,391 <u>16,467</u> 18,858	18,019 0 2,624 <u>0</u> 20,643	DDR DI LFB <u>STED</u> Total	ADM ADM ADM ADM	90,080	146,599	

Osceola County

4314561	I-4 Beyond the Ultimate	W of CR 532	E of SR 522/Osceola Pkwy.	7.89	Add 4 Managed Lanes	Tech. Rep. 3		1,375	12,035	12,709	0	5,604	ACNP	ROW			FDOT
SIS Project						page 47		0	0	0	9,325	0	BNIR	ROW			
								2,000	<u>0</u>	<u>0</u>	<u>O</u>	<u>0</u>	<u>ACTA</u>	ENV			
							24,648	3,375	12,035	12,709	9,325	5,604	Total		0	67,696	

May 2018 IV-2

MetroPlan Orlando Transportation Improvement Program <u>Interstate Highway Projects</u> Seminole County

			Project Description				Historic			Projec	t Status an	d Cost			Estimated		
FDOT Financial Management Number	Project Name or Designation	From	То	Length (Miles)	Work Description	2040 LRTP Reference	Cost Prior to 2018/19 (\$000's)	2018/19	2019/20	2020/21	(\$000's) 2021/22	2022/23	Funding Sources	Project Phases	Future Cost After 2022/23 (\$000's)	Total Project Cost (\$000's)	Responsible Agency
2425924 SIS Project	I-4 Beyond the Ultimate	E of SR 434	E of SR 15/600/US 17/92	8.99	Add 4 Managed Lanes	Tech. Rep. 3 page 47		0 0 0	0 0 <u>0</u>	0 0 <u>0</u>	75 8,931 <u>100</u>	11,825 930 <u>100</u>	DDR DI <u>DIH</u>	ROW ROW ROW			FDOT
							12,676	0	0	0	9,106	12,855	Total		865,068	899,705	
4396821 <i>SIS Project</i>	I-4	W of Lake Mary Blvd.	Seminole/Volusia Co. Line	6.77	Resurfacing (westbound only)	Overview page 7		800 0	0	0 <u>8,766</u>	0	0 <u>0</u>	ACNP ACNP	PE CST			FDOT
							17	800	0	8,766	0	0	Total		0	9,583	
4396822 <i>SIS Project</i>	I-4	W of Lake Mary Blvd.	W of CR 46A	2.89	Resurfacing (eastbound only)	Overview page 7	296	<u>0</u> 0	4,573 4,573	<u>0</u> 0	<u>0</u> 0	<u>0</u> 0	ACNP Total	CST	0	4,869	FDOT
4396823 SIS Project	1-4	S of E.E. Williamson Rd.	CR 46A	6.45	Eastbound Hard Shoulder Special Use Lane	Overview page 7	1,020	0	10,312 <u>11</u> 10,323	0 <u>0</u>	0	0 <u>0</u>	DDR <u>DIH</u> Total	CST CST		11,343	FDOT
4396825 SIS Project	1-4	SR 46	E of SR 15/600/US 17/92	1.80	Resurfacing	Overview page 7	,	0 0 0	2,359 <u>796</u>		0 0 0	0 0 0	ACNP DDR	CST CST			FDOT
							407	0	3,155	0	0	0	Total		0	3,562	

Orange & Seminole Counties

4321931	I-4 Ultimate	W of SR 435/Kirkman Rd.	E of SR 434	20.58	Add 4 Managed Lanes	Tech. Rep. 2		0	675	0	0	0	DDR	PE			FD
SIS Project						page 11		150	0	0	0	0	DIS	PE			
								992	450	1,325	200	0	DS	PE			
								0	7,050	0	0	0	DS	INC			
								2,821	0	11,809	3,703	3,779	D	OPS			
								0	0	9,213	18,087	18,800	TOBH	OPS			
								0	0	14,685	14,685	0	ACBR	DSB			
								83,486	7,500	9,500	3,000	22,000	ACNP	DSB			
								11,000	11,000	11,000	0	0	ACSS	DSB			
								0	0	28,439	38,155	36,500	DDR	DSB			
								8,460	0	0	0	0	DI	DSB			
								8,460	0	0	0	0	DS	DSB			
								75,000	80,000	0	0	0	LF	DSB			
								0	0	10,928	0	0	PKYI	DSB			
								0	0	105,000	50,000	0	SIB1	DSB			
								50,000	33,204	8,376	2,660	0	STED	DSB			
								0	4,418	4,806	5,218	5,655	TOBH	OPS			
								<u>524</u>	<u>0</u>	<u>0</u>	<u>0</u>	<u>0</u>	<u>D</u>	MNT			
							1,450,630	240,893	144,297	215,081	135,708	86,734	Total		3,145,892	5,419,235	

Note: The estimated future cost of \$3.146 billion for the I-4 ultimate project from west of Kirkman Road to east of SR 434 is for availability payments to the concessionaire to operate and maintain the facility from FY 2022/23 through FY 2053/54.

May 2018 IV-3



Section V

MetroPlan Orlando Transportation Improvement Program State Highway Projects

May 2018 V-1

MetroPlan Orlando Transportation Improvement Program State Highway Projects Orange County

			Project Description				Historic				: Status an	d Cost			Estimated		
FDOT Financial Management Number	Project Name or Designation	From	То	Length (Miles)	Work Description	2040 LRTP Reference	Cost Prior to 2018/19 (\$000's)	2018/19	2019/20	2020/21	(\$000's) 2021/22	2022/23	Funding Sources	Project Phases	Future Cost After 2022/23 (\$000's)	Total Project Cost (\$000's)	Responsible Agency
2392037	SR 50	E. Old Cheney Hwy. (Avalon Park Blvd.)	Chuluota Rd.	2.15	Widen to 6 Lanes	Tech. Rep. 3 page 48	6,731	0 0 0 0	<u>0</u>	0 0 <u>0</u> 0	0 0 <u>0</u>	13,107 57 <u>17,102</u> 30,266	DDR DIH <u>DS</u> Total	CST CST CST	0	36,997	FDOT
2392663	SR 15/Hoffner Ave.	N of Lee Vista Blvd.	W of SR 436	2.68	Widen to 4 Lanes	Tech. Rep. 3 page 5	36,089	107 107		<u>0</u> 0	<u>0</u> 0	-	<u>DS</u> Total	CST	0	36,196	FDOT
2392664	SR 15/Hoffner Ave.	W of SR 436	Conway Rd.	1.13	Widen to 4 Lanes	Tech. Rep. 3 page 5	14,407	45 45		<u>0</u>	<u>0</u> 0		<u>DS</u> Total	CST	0	14,452	FDOT
2394221	SR 434/Forest City Rd.	SR 424/Edgewater Dr.	Orange/Seminole Co. Line	2.11	Widen to 6 Lanes	Tech. Rep. 3 page 48	5,097	0 <u>0</u> 0	<u>0</u>	10,111 <u>8</u> 10,119	0 <u>0</u> 0	<u>0</u>	DDR <u>DIH</u> Total	CST CST	0	15,216	FDOT
4071434	SR 482/Sand Lake Rd.	W of International Dr.	Universal Blvd.	0.37	Widen to 6 Lanes	Tech. Rep. 3 page 5	14,843	<u>0</u> 0		<u>0</u> 0	<u>0</u> 0		<u>DDR</u> Total	CST	0	14,866	FDOT
4071436	John Young Pkwy.	at SR 482/Sand Lake Rd.		2.07	Flyover	Tech. Rep. 3 page 5	27,915	<u>0</u>		<u>0</u> 0	0	-	<u>DDR</u> Total	CST	0	27,961	FDOT/
4242171	SR 414/Maitland Blvd.	1-4	Maitland Ave.	1.39	Widen to 6 Lanes	Tech. Rep. 3 page 48	8,679	1,883 0 33 8,420 <u>644</u> 10,980	0 0 0 <u>0</u>	0 48 0 0 0 48	0 0 0 0 0	0 0 0 0	CM DDR DIH REPE <u>SA</u> Total	CST CST CST CST CST	0	19,707	FDOT
4371311	SR 50	Irvington Ave.	Maguire Blvd.	0.13	Drainage Improvements	Overview page 7	0	0 0 0 0	0 <u>0</u>	0 132 <u>0</u> 132	0 136 <u>1,198</u> 1,334	0 0	DDR DIH <u>DS</u> Total	PE CST CST	0	2,066	FDOT
4371751	SR 535	Orange/Osceola Co. Line	1-4	2.31	Project Development & Environment Study	Tech. Rep. 3 page 49	514	0 <u>0</u> 0	<u>14</u>	0 <u>0</u> 0	0 <u>0</u> 0	<u>0</u>	DDR <u>DIH</u> Total	PD&E PD&E	0	1,928	FDOT
4373301	SR 527/Orange Ave.	Southbound Bifurcation	Grant Street	2.28	Resurfacing	Overview page 7	1,323	3,678 348 <u>752</u> 4,778	0 <u>0</u>	0 0 <u>0</u> 0	0 0 <u>0</u>	0 <u>0</u>	DS LF <u>SU</u> Total	CST CST CST	0	6,101	FDOT
4373311	SR 500/US 441	N of Jones Ave.	S of Wadsworth Rd.	3.05	Resurfacing	Overview page 7	759	3,818 3,818		<u>0</u> 0	0		<u>DS</u> Total	CST	0	4,577	FDOT
4373411	SR 435/Kirkman Rd.	N of SR 482/Sand Lake Rd.	S of SR 408	6.63	Resurfacing	Overview page 7	2,373	6,332 837 3,207 1,506 1,800 5,532 672 82 19,968	0 0 0 0 0 0	0 0 0 0 0 0 0	0 0 0 0 0 0 0 0	0 0 0 0 0 0	DDR DIH DS LF NHRE SA TALT TALU Total	CST CST CST CST CST CST CST CST	0	22,341	FDOT

MetroPlan Orlando Transportation Improvement Program <u>State Highway Projects</u> Orange County

			Project Description				Historic			Projec	t Status an	d Cost			Estimated		
FDOT Financial Management	Project Name or			Length		2040 LRTP	Cost Prior to 2018/19				(\$000's)		Funding	Project	Future Cost After 2022/23	Total Project Cost	Responsible
Number	Designation	From	То	(Miles)	Work Description	Reference	(\$000's)	2018/19	2019/20	2020/21	2021/22	2022/23	Sources	Phases	(\$000's)	(\$000's)	Agency
4374581	N. Fort Christmas Rd.	Lake Pickett Rd.	NW of Lake Pickett Rd.	0.40	Pave Shoulders	Overview page 7	172	430 430		<u>0</u> 0	<u>0</u> 0	<u>O</u>	HSP Total	CST	0	602	FDOT
4375441	SR 551/Goldenrod Rd.	SR 15/Hoffner Rd.	SR 552/Curry Ford Rd.	2.50	Resurfacing	Overview page 7	770	0 0 0	<u>5</u>	0 <u>0</u> 0	0 <u>0</u> 0	0 0 0	DDR <u>DIH</u> Total	CST CST	0	4,430	FDOT
4376341	SR 551/Goldenrod Rd.	SR 408	SR 50	1.80	Safety Project	Overview page 7	1,727	600 0 0 600	0 <u>0</u>	240 538 <u>9,243</u> 10,021	130 0 <u>0</u> 130	0 0	HSP DIH <u>HSP</u> Total	ROW CST CST	0	12,942	FDOT
4392331	SR 520	W of WB off-ramp to SR 50	W of WB off-ramp to SR 528	7.82	Resurfacing	Overview page 7	860	0 0 0	1,065 5 <u>10,434</u> 11,504	0 0 <u>0</u> 0	0 0 <u>0</u>	0 0 0 0	DDR DIH <u>NHRE</u> Total	CST CST CST	0	12,364	FDOT
4392351	SR 551/Goldenrod Rd.	S of SR 408 off-ramp	SR 426/Aloma Ave.	2.51	Resurfacing	Overview page 7	945	0 0 0	5 <u>3,802</u>	0 0 <u>0</u> 0	0 0 <u>0</u> 0	0 0 0 0	DDR DIH <u>SA</u> Total	CST CST CST	0	5,638	FDOT
4392361	SR 50	Tampa Ave.	SR 500/US 441	0.62	Resurfacing	Overview page 7	475	0 0 0	1,588 <u>5</u> 1,593	0 <u>0</u> 0	0	0	DDR <u>DIH</u> Total	CST CST	0	2,068	FDOT
4392371	SR 535	N of Lake Bryan Beach Blvd.	Lake Bryan Dr.	0.75	Resurfacing	Overview page 7	505	0 0	2,603 <u>5</u> 2,608	0 <u>0</u> 0	0 <u>0</u> 0	0	DDR <u>DIH</u> Total	CST CST	0	3,113	FDOT
4392521	Buck Rd.	over Little Econ River		0.06	Bridge Repair/Rehabilitation	Overview page 7	1,000	0 0	<u>0</u>	0 <u>0</u> 0	0 <u>0</u> 0	3,770 1,178 4,948	ACBR <u>LF</u> Total	CST CST	0	5,948	FDOT
4393591	Wilshire Rd.	over retention pond		0.19	Bridge Repair/Rehabilitation	Overview page 7	33	0 0 0	0 <u>0</u> 0	0 <u>0</u> 0	665 <u>182</u> 847	<u>0</u>	ACBZ <u>LF</u> Total	CST CST	0	880	Orlando
4398803	Orange Co. Pedestrian Lighting - Bundle C			7.65	Lighting at 12 Intersections	Overview page 7	10	60 60			<u>0</u> 0	-	HSP Total	CST	0	70	FDOT
4398805	Orange Co. Pedestrian Lighting - Bundle E			6.37	Lighting at 17 Intersections	Overview page 7	47	290 29 0		<u>0</u> 0	<u>0</u> 0	-	HSP Total	CST	0	337	FDOT
4398807	Orange Co. Pedestrian Lighting - Bundle G			11.69	Lighting at 24 Intersections	Overview page 7	50	51 <u>424</u> 47 5	<u>0</u>	<u>0</u>	0 <u>0</u> 0	0	DDR <u>HSP</u> Total	CST CST	0	525	FDOT
4409701	SR 500/US 441	over SCL Railroad Tracks		0.07	Bridge Repair/Rehabilitation	Overview page 7	27	214 2 216	<u>0</u>	0 <u>0</u> 0	0 <u>0</u> 0	0 0 0	BRRP <u>DIH</u> Total	CST CST	0	243	FDOT

MetroPlan Orlando Transportation Improvement Program <u>State Highway Projects</u> Orange County

			Project Description				Historic		Projec	t Status an	nd Cost			Estimated		
FDOT Financial Management Number	Project Name or Designation	From	То	Length (Miles)	Work Description	2040 LRTP Reference	Cost Prior to 2018/19 (\$000's)	2018/19	2019/20 2020/21	(\$000's) 2021/22	2022/23	Funding Sources	Project Phases	Future Cost After 2022/23 (\$000's)	Total Project Cost (\$000's)	Responsible Agency
4411441	SR 527/Orange Ave.	SR 482/Sand Lake Rd.	Prince St.	1.18	Resurfacing	Overview page 7	0	900 10 0 0 910	0 0 0 0 0 2,960 0 11 0 2,971	0 0 0 0	0 0 0 0 0 0 0 0	DDR DIH DDR <u>DIH</u> Total	PE PE CST CST	0	3,881	FDOT
4411451	SR 527/Orange Ave.	N of Grant St.	S of Gore St.	1.00	Resurfacing	Overview page 7	0	800 10 0 0 0 810	0 0 0 2,190 0 11 0 107 0 2,308	0 0 0 0 0	0 0 0 0 0 0	DDR DIH DDR DIH <u>DS</u> Total	PE PE CST CST CST	0	3,118	FDOT
4411461	SR 535/ Kissimme Vineland Rd.	International Dr.	S of I-4	1.84	Resurfacing	Overview page 7	0	600 10 0 0 610	0 0 0 0 0 3,393 0 11 0 3,404	0 0 0 0	0 0 0 0 0 0 0 0 0	DDR DIH DDR <u>DIH</u> Total	PE PE CST CST	0	4,014	FDOT
4411491	Dillard St. Corridor	SR 50	E. Plant St.	1.03	Reduce from 4 lanes to 2 lanes, add roundabouts, 8-ft. sidewalks, 10-foot bike lane, on-street parking, landscaping, etc.	Tech. Rep. 3 page 50	0	0 <u>0</u> 0	812 0 0 0 812 0	6,784 6,784		SU <u>SU</u> Total	ROW CST	0	7,596	FDOT
4422151	Railroad Crossing	at Silver Star Rd. in Orlando			Railroad Signal Safety Project	Overview page 7	0	200 200	0 0	<u>0</u>	- -	RHP Total	RRU	0	200	FDOT
4422161	Railroad Crossing	at New Hampshire St. in Orlando			Railroad Signal Safety Project	Overview page 7	0	178 178	0 0	<u>0</u>	-	RHP Total	RRU	0	178	FDOT
4423571	Railroad Crossing	at W. 4th St. in Apopka			Railroad Signal Safety Project	Overview page 7	0	182 182	0 0	<u>0</u>	- -	RHP Total	RRU	0	182	FDOT
4423591	Railroad Crossing	at E. 8th St. in Apopka			Railroad Signal Safety Project	Overview page 7	0	244 244	0 0	<u>0</u>		RHP Total	RRU	0	244	FDOT
4423611	Railroad Crossing	at Vulcan Rd. in Apopka			Railroad Signal Safety Project	Overview page 7	0	192 192	<u>0</u> <u>0</u> <u>0</u>	<u>0</u>		RHP Total	RRU	0	192	FDOT
4423901	Orange Co. Pedestrian Lighting - Bundle A			7.44	Lighting at 16 Intersections	Overview page 7	0	<u>590</u> 590	0 0	<u>0</u>		<u>HSP</u> Total	CST	0	590	FDOT
4423902	Orange Co. Pedestrian Lighting - Bundle B			28.42	Lighting at 82 Intersections	Overview page 7	0	<u>0</u> 0	1,245 <u>0</u> 1,245 0	0		HSP Total	CST	0	1,245	FDOT
4423903	Orange Co. Pedestrian Lighting - Bundle D			32.93	Lighting at 85 Intersections	Overview page 7	0	50 <u>1,300</u> 1,350	0 0 0 0	0 <u>0</u>	0 0 0 0	DDR <u>HSP</u> Total	CST CST	0	1,350	FDOT
4423904	Orange Co. Pedestrian Lighting - Bundle F			3.75	Lighting at 13 Intersections	Overview page 7	0	195 195	0 0	0		<u>HSP</u> Total	CST	0	195	FDOT
4423905	Orange Co. Pedestrian Lighting - Bundle G			11.69	Lighting at 24 Intersections	Overview page 7	0	265 265	0 0	<u>0</u>		<u>HSP</u> Total	CST	0	265	FDOT

MetroPlan Orlando Transportation Improvement Program <u>State Highway Projects</u> Osceola County

FDOT			Project Description				Historic		Proje	ect Status ar (\$000's)	nd Cost			Estimated	Total	
Financial Management Number	Project Name or Designation	From	То	Length (Miles)	Work Description	2040 LRTP Reference	Cost Prior to 2018/19 (\$000's)	2018/19	2019/20 2020/22	2021/22	2022/23	Funding Sources	Project Phases	Future Cost After 2022/23 (\$000's)	Total Project Cost (\$000's)	Responsible Agency
2396821	SR 500/US 192	Aeronautical Blvd.	Budinger/Columbia Ave.	3.97	Widen to 6 Lanes	Tech. Rep. 3 page 7	57,123	160 160		<u>o</u> <u>o</u>	0 0	<u>DS</u> Total	CST	0	57,283	FDOT
2397141	SR 600/US 17/92	W of Poinciana Blvd.	CR 535/Ham Brown Rd.	2.22	Widen to 4 Lanes	Tech. Rep. 3 page 7	8,835	2,962 30,327 144 <u>55</u> 33,488	0 7 0 <u>0</u>	0 0	0 0 0 0 0	LF DDR DIH <u>LF</u> Total	RRU CST CST CST	0	42,399	FDOT
4184032	SR 600/US 17/92/ John Young Pkwy.	Portage St.	SR 530/US 192	1.37	Widen to 6 Lanes	Tech. Rep. 3 page 7	22,988	<u>53</u> 53		<u>O</u> <u>C</u>		DDR Total	CST	0	23,041	FDOT
4184033	SR 600/US 17/92/ John Young Pkwy.	Pleasant Hill Rd.	Portage St.	2.38	Widen to 6 Lanes	Tech. Rep. 3 page 38	8,586	0 0 0	<u>0</u>	0 0 0 0	100	DDR <u>DIH</u> Total	ROW ROW	39,500	50,801	FDOT
4184035	SR 600/US 17/92/ John Young Pkwy.	Pleasant Hill Rd.	Portage St.	2.38	Right-of-Way Acquisition (Retention Pond)	Tech. Rep. 3 page 38	0	<u>0</u> 0		<u>o</u> <u>o</u>	-	<u>DDR</u> Total	ROW	0	2,200	FDOT
4283285	Hoagland Blvd.	N of Shingle Creek	5th St.	1.77	Widen to 4 Lanes/Realign	Tech. Rep. 3 page 48	2,123	16,997 11,132 28,129	<u>0</u>	0 0 0 0	0	ACSU <u>LF</u> Total	CST CST	0	30,252	Osceola Co.
4371741	SR 535	US 192/Vineland Rd.	Orange/Osceola Co. Line	1.15	Project Development & Environment Study	Tech. Rep. 3 page 38	114	0 0 0	<u>5</u>	0 0 0 0	0	DDR <u>DIH</u> Total	PD&E PD&E	0	669	FDOT
4372001	US 17/92	Polk/Osceola Co. Line	W of Poinciana Blvd.	5.56	Project Development & Environment Study	Tech. Rep. 3 page 52	184	0 0 0	8	0 0 0 0	0 0	DDR <u>DIH</u> Total	PD&E PD&E	0	1,692	FDOT
4374821	CR 530/Simpson Rd.	Myers Rd.	Boggy Creek Rd.	0.79	Widen to 4 Lanes	Tech. Rep. 3 page 35	0	0 0 0 0 0	0 0 0	8,002 0 16,500 0 2,383 0 3,390 0 30,275	0 0 0 0	CIGP LF TRIP TRWR Total	CST CST CST CST	0	30,275	Osceola Co.
4375431	SR 15/US 441	N of Tyson Creek Rd.	SR 500/US 192	14.95	Resurfacing	Overview page 7	1,025	0 0 <u>0</u> 0	5 8,468	0 0 0 0 0 0 0 0	0 0 0 0 0 0	DDR DIH <u>DS</u> Total	CST CST CST	0	11,465	FDOT
4391221	SR 500/US 192	W of Arthur J. Gallagher Blvd.	E of Harmony Square Dr.	0.92	Resurfacing	Overview page 7	331	0 0 0	<u>5</u>	0 0 0 0	0	DDR <u>DIH</u> Total	CST CST	0	1,985	FDOT
4394871	SR 15/US 441	Osceola/Okeechobee Co. Line	SR 60	4.33	Resurfacing	Overview page 7	0	700 10 0 0 0 710		1 C		DDR DIH DDR DIH <u>DS</u> Total	PE PE CST CST CST	0	4,451	FDOT

MetroPlan Orlando Transportation Improvement Program <u>State Highway Projects</u> Osceola County

FDOT Financial			Project Description				Historic Cost Prior to			Projec	t Status and	Estimated Future Cost After	Total Project				
Management Number	Project Name or Designation	From	То	Length (Miles)	Work Description	2040 LRTP Reference	2018/19 (\$000's)	2018/19	2019/20	2020/21	2021/22	2022/23	Funding Sources	Project Phases	2022/23 (\$000's)	Cost (\$000's)	Responsible Agency
4398851	Osceola Co. Pedestrian Lighting - Bundle A			14.84	Lighting at 32 Intersections	Overview page 7	460	1,238 1,238	<u>0</u> 0	<u>0</u> 0	<u>0</u> 0	<u>0</u> 0	<u></u>	CST	0	1,698	FDOT
4398852	Osceola Co. Pedestrian Lighting - Bundle B			15.16	Lighting at 27 Intersections	Overview page 7	385	0 <u>0</u> 0	11 <u>1,388</u> 1,399	<u>0</u>	<u>0</u>	0 <u>0</u> 0	HSP	CST CST	0	1,784	FDOT
4398853	Osceola Co. Pedestrian Lighting - Bundle A			14.84	Lighting at 32 Intersections	Overview page 7	0	240 240	<u>0</u> 0	_		<u>0</u> 0		CST	0	240	FDOT
4398854	Osceola Co. Pedestrian Lighting - Bundle B			15.16	Lighting at 27 Intersections	Overview page 7	0	<u>0</u> 0	200 200			<u>0</u> 0		CST	0	200	FDOT
4409671	US 441	Bridge #920089 & 920163		8.89	Bridge Repair/Rehabilitation	Overview page 7	45	590 <u>2</u> 592	0 <u>0</u> 0	0	0 <u>0</u> 0	0 <u>0</u> 0	DIH	CST CST	0	637	FDOT
4410171	SR 500/US 441	US 192	Old Dixie Hwy.	0.46	Resurfacing	Overview page 7	0	450 10 0 <u>0</u> 460	0 0 0 0	0 0 874 <u>11</u> 885	0 0 <u>0</u>	0 0 0 0	DIH DDR <u>DIH</u>	PE PE CST CST	0	1,345	Osceola Co.
4410211	SR 530/US 192	SR 417	Bamboo Ln.	2.93	Resurfacing	Overview page 7	0	700 10 0 0 0 710	0 0 0 0 0	0 0 753 11 7.259 8,023	0 0 0 0 0	0 0 0 0 0 0	DDR DIH DDR DIH DS	PE PE CST CST CST	0	8,733	FDOT
4410361	SR 60	E of SR 15/US 441	W of Florida's Turnpike	0.87	Widen/Traffic Operations Improvements	Tech. Rep. 3 page 30	648	<u>0</u> 0	<u>0</u> 0	4,032 4,032	<u>0</u>	<u>0</u> 0		CST	0	4,680	FDOT

May 2018 V-6

MetroPlan Orlando Transportation Improvement Program <u>State Highway Projects</u> Seminole County

FDOT Financial Management Number		Project Description															
							Historic Cost	Project Status and Cost (\$000's)							Estimated Future	Total	
	Project Name or Designation	From	То	Length (Miles)	Work Description	2040 LRTP Reference	Prior to 2018/19 (\$000's)	2018/19	2019/20	2020/21	2021/22	2022/23	Funding Sources	Project Phases	Cost After 2022/23 (\$000's)	Project Cost (\$000's)	Responsible Agency
2401961	SR 15/600/US 17/92	Shepard Rd.	Lake Mary Blvd.	3.65	Widen to 6 Lanes	Tech. Rep. 3 page 8	66,964	150 150	<u>0</u> 0	_	<u>0</u> 0	<u>0</u> 0	<u>DDR</u> Total	CST	0	67,114	FDOT
2402002 SIS Project	SR 46/429/Wekiva Pkwy.	E of Osprey Hammock Tr.	Orange Blvd.	3.04	New Road Construction	Tech. Rep. 3 page 47	202,142	0 817 1,594 <u>1,200</u> 3,611	0 0 0	0 0 <u>0</u>	0 0 <u>0</u>	0 0 0 <u>0</u>	SA WKOC <u>DDR</u>	ROW ROW ROW CST	0	223,210	FDOT
2402003 SIS Project	SR 46/Wekiva Pkwy.	Orange Blvd.	N. Oregon St./Wayside Dr.	1.30	Widen to 6 Lanes	Tech. Rep. 3 page 47	2,574	28,355 77 <u>231</u>	0 0 0	0 0 <u>0</u>	ŭ	0 0 0 0	ACNP DDR <u>DIH</u>	CST CST CST	0	31,237	FDOT
2402004 SIS Project	SR 429/Wekiva Pkwy.	Orange Blvd.	W of I-4	2.64	New Road Construction	Tech. Rep. 3 page 47		10,869 0 100 21,381 0 163,021 1,458 23,752 4,323	2,550 5,000 0 0 0 1,800 0	0 0 0 3,000 0 0	0 0 0 0 0 0	0 0 0 0 0 0 0 0 0 0 0 0 0 0 0 0 0 0 0 0	DDR DI DIH WKOC DDR ACNP DDR DIH	ROW ROW ROW INC DSB DSB DSB DSB		<u> </u>	FDOT
2402162	SR 46	Mellonville Ave.	SR 415	2.83	Widen to 4 Lanes	Tech. Rep. 3	64,850	105,084	<u>0</u> 9,350	9,561	<u>0</u> 0	0 0	WKOC	DSB	O	413,749	FDOT
2102102	SIX 10	meloliville / we.	Sitvice	2.00	Machine 4 Ediles	page 48	34,394	590 <u>15,159</u>	0 <u>0</u>	0 <u>0</u>	0 <u>0</u>	0 <u>0</u> 0	DDR <u>DDR</u>	INC Payback	0	50,255	
2402168	SR 46	SR 415	CR 426	8.56	Widen to 4 Lanes	Tech. Rep. 3 page 48	0	0 0 0	<u>0</u>	<u>0</u>	0 <u>0</u> 0	5,175 <u>30</u> 5,205	DDR <u>DIH</u> Total	PE PE	85,740	90,945	FDOT
4150303	SR 426/CR 419	Pine Ave.	Avenue B	1.41	Widen to 4 Lanes	Tech. Rep. 3 page 48	11,475	1,050 298 3,100 4,448	0 <u>2,525</u>	0 <u>0</u>	0 <u>0</u>	0 0 <u>0</u> 0		ROW ROW ROW	0	39,264	FDOT
4150306	SR 426/CR 419	Pine Ave.	Avenue B	1.41	Widen to 4 Lanes	Tech. Rep. 3 page 48	0	0 0 0 0 0	0 0 0 0	597 2,319 284 3,359	0 0 0 0 0	0 0 0 0 0	DDR LF TRIP TRWR	CST CST CST CST CST		14,148	Seminole Co

MetroPlan Orlando Transportation Improvement Program <u>State Highway Projects</u> Seminole County

FDOT			Co	Historic Cost			Projec	t Status and (\$000's)	d Cost	Estimated Future	Total						
Financial Management Number	Project Name or Designation	From	То	Length (Miles)	Work Description	2040 LRTP Reference	Prior to 2018/19 (\$000's)	2018/19	2019/20	2020/21	2021/22	2022/23	Funding Sources	Project Phases	Cost After 2022/23 (\$000's)	Project Cost (\$000's)	Responsible Agency
4366791	SR 15/600/US 17/92	N of Lake Mary Blvd.	N of Airport Blvd.	1.07	Add Continuous Right Turn Lanes	Tech. Rep. 3 page 7		450 20 0 0 0	800 20 158 351 <u>4,000</u>	559 0 0 0	0 0 0 <u>0</u>	0 0 0 0 0	DDR DIH DDR DIH <u>SU</u>	ROW ROW CST CST			FDOT
4368571	SR 15/600/US 17/92	N of Lake Mary Blvd.	Airport Blvd.	1.06	Resurfacing	Overview page 7	1,582	470 0 0 0	5,329 11 175 1,403	559 0 0 0		0 0 0 0	DDR DIH DS	CST CST CST	0	7,940	FDOT
4371147 SIS Project	SR 46/429/Wekiva Pkwy.	Wekiva River Rd.	Orange Blvd.	3.53	Landscaping	Overview page 9	263	0	1,589	0 0	383 3.718	o 0 0	DIH DS	CST	0	1,852	FDOT
0,0 7 10,000						page o	0	0	0	0	4,101	0	Total	331	o	4,101	
4371148	SR 46	Orange Blvd.	1-4	1.88	Landscaping	Overview page 9		0 <u>0</u>	0 <u>0</u>	0 <u>0</u>	707	0 <u>0</u>	DIH DS	CST			FDOT
4371149	SR 46	Orange Blvd.	W of I-4	2.64	Landscaping	Overview	0	0	0	0	808	391	Total DIH	CST	0	808	FDOT
						page 9	0	<u>0</u> 0	<u>0</u> 0	<u>0</u> 0	<u>0</u> 0	3,786 4,177	<u>DS</u> Total	CST	0	4,177	
4396824	E.E. Williamson Rd.	over I-4		0.06	Bridge Replacement	Overview page 7	820	<u>0</u> 0	6,825 6,825	<u>0</u> 0		<u>0</u> 0	DDR Total	CST	0	7,645	FDOT
4398842	Seminole Co. Pedestrian Lighting - Bundle A			5.41	Lighting at 15 Intersections	Overview page 7	0	<u>0</u> 0	350 350	<u>0</u>	_	<u>0</u>	HSP Total	CST	0	350	FDOT

V-8

Section VI

MetroPlan Orlando Transportation Improvement Program Toll Road Projects

Note: Florida's Turnpike Enterprise (FTE) projects are funded with toll revenues rather than traditional federal and state funding categories and are therefore not subject to approval by the MetroPlan Orlando Board. However, these projects are required to be shown in the TIP for information purposes based on federal and state statutes.

VI-1

MetroPlan Orlando Transportation Improvement Program Toll Road Projects - Florida's Turnpike Enterprise

Orange County

			Project Description				Historic			Projec	t Status an	d Cost			Estimated		
FDOT Financial						2040 LRTP Reference	Cost Prior to	(\$000's)						Future Cost After	Total Project		
Management Number	Project Name or Designation	From	То	Length (Miles)	Work Description		2018/19 (\$000's)	2018/19	2019/20	2020/21	2021/22	2022/23	Funding Sources	Project Phases	2022/23 (\$000's)	Cost (\$000's)	Responsible Agency
4060907 SIS Project	SR 528/Beachline Expy.	I-4	Florida's Turnpike	4.30	Signing/Pavement Markings	Overview page 7	0	482 482	<u>0</u>	<u>0</u> 0	<u>0</u> 0	<u>0</u> 0	<u>PKYI</u> Total	CST	0	482	FTE
4114061 SIS Project	Florida's Turnpike	Orange/Osceola Co. Line	SR 528/Beachline Expy.	5.77	Add 2 Variable-Toll Express Lanes in Each Direction	Tech. Rep. 3 page 40	203,464	1,000 1,000	<u>0</u> 0	<u>0</u> 0	<u>0</u> 0	<u>0</u> 0	PKYI Total	CST	0	204,464	FTE
4336631 SIS Project	Florida's Turnpike	at Sand Lake Rd.		1.89	New Interchange	Tech. Rep. 3 page 40	7,401	0 0 0 0 <u>0</u>	2,956 0 0 0 0 0 2,956	0 7,000 0 0 110 7,110	0 0 22,060 35,000 <u>0</u> 57,060	0 0 1,550 0 0 1,550	PKYI PKBD PKBD PKED <u>PKYI</u> Total	ROW RRU CST CST ENV	0	76,077	FTE
4357841 SIS Project	Florida's Turnpike	SR 50	Orange/Lake Co. Line	1.16	Add 2 Variable-Toll Express Lanes in Each Direction	Tech. Rep. 3 page 40	2,421	2,147 1,145 0 200 3,492	0 0 0 0 <u>0</u>	0 0 47,912 <u>0</u> 47,912	0 0 2,700 <u>0</u> 2,700	0 0 0 <u>0</u> 0	PKED PKYI PKBD <u>PKYI</u> Total	PE ROW CST ENV	0	56,525	FTE
4371564 SIS Project	SR 528/Beachline Expy.	Milepost 4.30	Milepost 8.42	4.12	Signing/Pavement Markings	Overview page 7	0	<u>0</u> 0	280 280	<u>0</u>	<u>0</u> 0	<u>0</u> 0	PKYI Total	CST	0	280	FTE
4371662 SIS Project	Florida's Turnpike	at I-4		0.60	Build Direct Connect Ramps	Tech. Rep. 3 page 40	89,013	<u>0</u> 0	4,551 4,551	<u>0</u> 0	<u>0</u> 0	<u>0</u> 0	PKYI Total	DSB	0	93,564	FTE
4385471 SIS Project	SR 528/Beachline Expy.	at Florida's Turnpike		1.90	Interchange Improvement	2040 LRTP to be amended	2,836	14,663 0 0 0 14,663	0 0 0 <u>0</u> 0	0 0 4,000 <u>100</u> 4,100	0 11,764 0 <u>0</u> 11,764	0 0 0 <u>0</u> 0	PKYI PKYI PKED <u>PKYI</u> Total	PE ROW RRU RRU	185,733	219,096	FTE
4385481 SIS Project	Florida's Turnpike	at SR 429		1.54	Bridge Painting	Overview page 7	2	532 <u>0</u> 532	0 <u>7,432</u> 7,432	0 <u>0</u> 0	0 <u>0</u> 0	0 <u>0</u> 0	PKYR <u>PKYR</u> Total	PE CST	0	7,966	FTE
4394571 SIS Project	Florida's Turnpike	Milepost 269.4	Milepost 273.3	3.90	Resurfacing	Overview page 7	580	15,216 15,216	<u>0</u> 0	<u>0</u> 0	<u>0</u> 0	<u>0</u> 0	PKYR Total	CST	0	15,796	FTE
4394572 SIS Project	Florida's Turnpike	ramps at SR 408, SR 429 & SR 50		4.39	Guardrail Improvements	Overview page 7	346	<u>0</u> 0	<u>0</u> 0	<u>0</u> 0	2,668 2,668	<u>0</u> 0	PKYR Total	CST	0	3,014	FTE
4394574 SIS Project	Florida's Turnpike	ramps at SR 408, SR 429 & SR 50		4.39	Resurfacing	Overview page 7	3	<u>0</u> 0	216 216	<u>0</u> 0	<u>0</u> 0	<u>0</u> 0	PKYR Total	PE	TBD	TBD	FTE
4394575 SIS Project	Florida's Turnpike	Milepost 265.3	Milepost 269.4	4.29	Resurfacing	Overview page 7	3	<u>0</u> 0	1,584 1,584	<u>0</u> 0	<u>0</u> 0	<u>0</u> 0	PKYR Total	PE	TBD	TBD	FTE
4394576 SIS Project	Florida's Turnpike	Milepost 265.3	Milepost 269.4	4.29	Safety Improvements	Overview page 7	273	400 400	<u>0</u> 0	<u>0</u> 0	<u>0</u> 0	<u>0</u> 0	PKYR Total	PD&E	TBD	TBD	FTE
4394577 SIS Project	Florida's Turnpike	off-ramp to SR 429		0.64	Improve Traffic Operations	Overview page 7	3	<u>0</u> 0	1,364 1,364	<u>0</u>	<u>0</u>	<u>0</u> 0	<u>PKYI</u> Total	PE	TBD	TBD	FTE
4402901 SIS Project	SR 429/Western Beltway	Milepost 5.3	Milepost 11.0	5.33	Resurfacing	Overview page 7	2	<u>0</u> 0	<u>0</u>	1,242 1,242	<u>0</u>	<u>0</u> 0	PKYR Total	PE	TBD	TBD	FTE

MetroPlan Orlando Transportation Improvement Program <u>Toll Road Projects - Florida's Turnpike Enterprise</u>

Orange County

			Project Description				Historic			Projec	t Status ar	nd Cost			Estimated		I
FDOT Financial							Cost Prior to				(\$000's)				Future Cost After	Total Project	I
Management Number	Project Name or Designation	From	То	Length (Miles)	Work Description	2040 LRTP Reference	2018/19 (\$000's)	2018/19	2019/20	2020/21	2021/22	2022/23	Funding Sources	Project Phases	2022/23 (\$000's)	Cost (\$000's)	Responsible Agency
4402902 SIS Project	SR 429/Western Beltway	Milepost 5.3	Milepost 11.0	5.33	Guardrail Improvements	Overview page 7		0 <u>0</u>	400 <u>0</u>	0 <u>46</u>	0 <u>405</u>	0 <u>0</u>	PKYR <u>PKYR</u>	PE CST			FTE
-							2	0	400	46	405	0	Total		0	853	I
4402931 SIS Project	Florida's Turnpike	Milepost 259.9	Milepost 265.3	6.90	Resurfacing	Overview page 7		2,166 <u>0</u>	0 <u>21,997</u>	0 <u>0</u>	0 <u>0</u>	0 <u>0</u>	PKYR <u>PKYR</u>	PE CST			FTE
							42	2,166	21,997	0	0	0	Total		0	24,205	I
4402932 SIS Project	Florida's Turnpike	Milepost 259.9	Milepost 266.8	6.90	Guardrail Improvements	Overview page 7	430	<u>0</u> 0	<u>1,518</u> 1,518	<u>o</u>	<u>0</u> 0	<u>0</u> 0	PKYR Total	CST	0	1,948	FTE
4403141	Colonial Pkwy.	Woodbury Rd.	SR 520	7.00	New Road Construction	Amended into 2040 LRTP		13,829 7,500	20,000	0	0	0	PKYI PKYI	PE ROW			FTE
							6,233	<u>0</u> 21,329	60 20,060	<u>0</u> 0	<u>0</u> 0	<u>0</u> 0	<u>PKYI</u> Total	RRU	TBD	TBD	I
4403151	Colonial Pkwy.	SR 520	SR 528/Beachline Expy.		New Road Construction	Amended into 2040 LRTP	23	<u>0</u> 0	<u>0</u> 0	<u>0</u> 0	2,000 2,000	<u>0</u> 0	PKYI Total	PD&E	TBD	TBD	FTE
4413091	Turkey Lake Service Plaza			0.57	Tandem Truck Staging Lot	Overview page 7		15 <u>0</u>	0 <u>8,736</u>	0 <u>0</u>	0 <u>0</u>	0 <u>0</u>	PKYI PKYI	RRU CST			FTE
							1,024	15	8,736	0	0	0	Total		0	9,775	I
4415491	SR 528	at Universal Blvd.		0.10	Improve Westbound Off-Ramp	Overview page 7		726 <u>50</u>	0	0	0	0	PKYI PKYI	CST ENV			FTE
						page 1	188		o o	Ö	ŏ	<u>o</u>	Total	LIVV	0	964	I

May 2018 VI-3

MetroPlan Orlando Transportation Improvement Program <u>Toll Road Projects - Florida's Turnpike Enterprise</u> Osceola County

			Project Description				Historic			Projec	t Status an	d Cost			Estimated		
FDOT Financial Management Number	Project Name or Designation	From	То	Length (Miles)	Work Description	2040 LRTP Reference	Cost Prior to 2018/19 (\$000's)	2018/19	2019/20	2020/21	(\$000's) 2021/22	2022/23	Funding Sources	Project Phases	Future Cost After 2022/23 (\$000's)	Total Project Cost (\$000's)	Responsible Agency
4114064 SIS Project	Florida's Turnpike	S of Osceola Pkwy.	Orange/Osceola Co. Line	0.76	Add 2 Variable-Toll Express Lanes in Each Direction	Tech. Rep. 3 page 40	10,042	<u>5</u> 5	<u>0</u> 0	<u>0</u> 0	<u>0</u> 0	<u>0</u> 0	<u>PKYI</u> Total	CST	0	10,047	FTE
4289711 SIS Project	SR 417/Southern Connector Extension			1.40	Bridge Painting	Overview page 7	240	42 0 <u>0</u> 42	0 92 <u>3,370</u> 3,462	0 0 <u>0</u> 0	0 0 <u>0</u> 0	0 0 <u>0</u> 0	PKYR PKYI <u>PKYR</u> Total	PE CST CST	o	3,744	FTE
4361941 SIS Project	Florida's Turnpike	US 192/441	Osceola Pkwy.	6.93	Add 2 Variable-Toll Express Lanes in Each Direction	Tech. Rep. 3 page 40	13,529	1,437 0 0 1 <u>50</u> 1,587	1,223 0 0 0 1,223	0 0 0 <u>0</u> 0	0 10,000 262,604 <u>0</u> 272,604	0 0 6,900 <u>0</u> 6,900	PKYI PKYI PKYI <u>PKYI</u> Total	ROW RRU CST ENV	0	295,843	FTE
4365161 SIS Project	Florida's Turnpike	Milepost 235.0	Milepost 238.8	3.81	Resurfacing	Overview page 7	41	628 <u>0</u> 628	0 <u>6,155</u> 6,155	0 <u>0</u> 0	0 <u>0</u> 0	0 <u>0</u> 0	PKYR <u>PKYR</u> Total	PE CST	0	6,824	FTE
4365163 SIS Project	Florida's Turnpike	Milepost 235.0	Milepost 238.8	3.81	Guardrail Improvements	Overview page 7	245	<u>0</u> 0	1,102 1,102	<u>0</u> 0	<u>0</u>	<u>0</u>	PKYR Total	CST	0	1,347	FTE
4402891 SIS Project	SR 429/Western Beltway	Milepost 0.0	Milepost 5.3	4.53	Resurfacing	Overview page 7	2	<u>0</u> 0	<u>0</u> 0	1,249 1,249	<u>0</u> 0	<u>0</u> 0	PKYR Total	PE	TBD	TBD	FTE
4402892 SIS Project	SR 429/Western Beltway	Milepost 0.0	Milepost 5.3	4.53	Guardrail Improvements	Overview page 7	2	0 <u>0</u> 0	400 <u>0</u> 400	0 <u>44</u> 44	0 <u>387</u> 387	0 <u>0</u> 0	PKYR <u>PKYR</u> Total	PE CST	0	833	FTE
4407001 SIS Project	Florida's Turnpike	Milepost 190.5	Milepost 198.5	8.00	Resurfacing	Overview page 7	24	1,550 <u>0</u> 1,550	0 <u>18,095</u> 18,095	0 <u>0</u> 0	0 <u>0</u> 0	0 <u>0</u> 0	PKYR <u>PKYR</u> Total	PE CST	0	19,669	FTE
4407002 SIS Project	Florida's Turnpike	Milepost 190.5	Milepost 198.5	8.00	Guardrail Improvements	Overview page 7	314	<u>0</u> 0	608 608	<u>0</u> 0	<u>0</u> 0	<u>0</u> 0	PKYR Total	CST	0	922	FTE
4408591 SIS Project	Florida's Turnpike	at Kissimmee Park Rd.		0.40	Convert Toll Plaza to All Electronic	Overview page 7	977	7,072 7,072	<u>0</u>	<u>0</u> 0	<u>0</u>	<u>0</u>	<u>PKYI</u> Total	CST	0	8,049	FTE
4412241 SIS Project	Florida's Turnpike	Kissimmee Park Rd.	US 192	4.00	Add 2 Variable-Toll Express Lanes in Each Direction	Tech. Rep. 3 page 40	88	1,500 2,075 0 0 0 3,575	0 2,000 0 250 <u>0</u> 2,250	0 6,600 0 0 0 <u>0</u> 6,600	0 0 1,600 0 600 2,200	0 0 0 0 0 <u>0</u>	PKYI PKYI PKYI PKYI <u>PKYI</u> Total	PD&E PE ROW RRU ENV	74,418	89,131	FTE
4412242 SIS Project	Florida's Turnpike	at Kissimmee Park Rd.		0.60	Interchange Improvement	Tech. Rep. 3 page 40	6	0 <u>0</u> 0	4,912 <u>0</u> 4,912	0 <u>0</u> 0	0 <u>43,301</u> 43,301	0 <u>0</u> 0	PKYI <u>PKYI</u> Total	ROW CST	0	48,219	FTE
4417181 SIS Project	Florida's Turnpike	Milepost 227.0	Milepost 235.0	8.00	Flexible Pavement Reconstruction	Overview page 7	4	0 <u>0</u> 0	2,203 0 2,203	0 29.596 29,596	0 <u>0</u> 0	0 <u>0</u> 0	PKYR <u>PKYR</u> Total	PE CST	0	31,803	FTE

MetroPlan Orlando Transportation Improvement Program <u>Toll Road Projects - Florida's Turnpike Enterprise</u> Osceola County

			Project Description				Historic			Projec	t Status and	Cost			Estimated		
FDOT Financial							Cost Prior to				(\$000's)				Future Cost After	Total Project	l
Management Number	Project Name or Designation	From	То	Length (Miles)	Work Description	2040 LRTP Reference	2018/19 (\$000's)	2018/19	2019/20	2020/21	2021/22 2	2022/23	Funding Sources	Project Phases	2022/23 (\$000's)	Cost (\$000's)	Responsible Agency
4417182 SIS Project	Florida's Turnpike	Milepost 227.0	Milepost 235.0	8.00	Safety Project	Overview page 7	7	500 <u>0</u> 500	0 <u>0</u> 0	0 <u>1,824</u> 1,824	0 <u>0</u> 0	0 <u>0</u> 0	PKYR <u>PKYR</u> Total	PD&E CST	0	2,331	FTE
4417191 SIS Project	Florida's Turnpike	Milepost 198.5	Milepost 207.0	8.50	Resurfacing	Overview page 7	2	<u>0</u> 0	<u>0</u> 0	1,700 1,700	<u>0</u> 0	<u>0</u> 0	PKYR Total	PE	TBD	TBD	FTE
4417192 SIS Project	Florida's Turnpike	Milepost 198.5	Milepost 207.0	8.50	Flexible Pavement Reconstruction	Tech. Rep. 3 page 40	2	0 <u>0</u> 0	500 <u>0</u> 500	0 <u>0</u> 0	0 <u>1,587</u> 1,587	0 <u>0</u> 0	PKYR <u>PKYR</u> Total	PD&E CST	0	2,089	FTE

Seminole County

2402592	SR 417	E of Old Lake Mary Rd.	2,157' E of Rinehart Rd.	2.66	New 4-Lane Expressway	Completed		2,482	2,482	2,482	2,482	2,482	PKYI	Payback			FTE
SIS Project						before 2010	68,987	2,482	2,482	2,482	2,482	2,482	Total		5,583	86,980	
4293353	SR 417	Orange/Seminole Co. Line	Aloma Ave.	0.69	Widen to 6 Lanes	Tech. Rep. 3		8,943	<u>0</u>	<u>0</u>	<u>0</u>	<u>0</u>	<u>PKYI</u>	CST			FTE
SIS Project						page 40	2	8,943	0	0	0	0	Total		О	8,945	
4385491	SR 417	Milepost 50.3	Milepost 54.6	4.51	Bridge Painting	Overview		420	0	0	0	0	PKYR	PE			FTE
SIS Project						page 7		<u>0</u>	2,187	<u>0</u>	0	<u>0</u>	<u>PKYR</u>	CST			
							2	420	2,187	0	0	0	Total		О	2,609	
4402911	SR 417	Milepost 38.0	Milepost 44.5	6.50	Resurfacing	Overview		1,316	0	0	0	0	PKYR	PE			FTE
SIS Project						page 7		<u>0</u>	13,348	<u>0</u>	0	<u>0</u>	<u>PKYR</u>	CST			
							45	1,316	13,348	0	0	0	Total		О	14,709	
4402912	SR 417	Milepost 38.0	Milepost 44.5	6.50	Guardrail Improvements	Overview		<u>0</u>	<u>765</u>	<u>0</u>	<u>0</u>	<u>0</u>	<u>PKYR</u>	CST			FTE
SIS Project						page 7	338	0	765	0	0	0	Total		О	1,103	
4402921	SR 417	Milepost 44.5	Milepost 49.9	5.40	Resurfacing	Overview		0	924	0	0	0	PKYR	PE			FTE
SIS Project						page 7		<u>0</u>	<u>0</u>	11,544	0	<u>0</u>	<u>PKYR</u>	CST			
							2	0	924	11,544	0	0	Total		О	12,470	
4402922	SR 417	Milepost 44.5	Milepost 49.9	5.40	Guardrail Improvements	Overview		400	0	0	0	0	PKYR	PE			FTE
SIS Project						page 7		<u>0</u>	0	828	0	<u>0</u>	PKYR	CST			
							2	400	0	828	0	0	Total		0	1,230	

May 2018 VI-5



Section VII

MetroPlan Orlando Transportation Improvement Program Transportation Systems Management & Operations Projects

May 2018 VII-1

MetroPlan Orlando Transportation Improvement Program <u>Transportation Systems Management & Operations Projects</u> Orange County

			Project Description				Historic			Project Status ar	nd Cost			Estimated		
FDOT Financial Management Number	Project Name or Designation	From	То	Length (Miles)	Work Description	2040 LRTP Reference	Cost Prior to 2018/19 (\$000's)	2018/19	2019/20	(\$000's) 2020/21 2021/22	2022/23	Funding Sources	Project Phases	Future Cost After 2022/23 (\$000's)	Total Project Cost (\$000's)	Responsible Agency
4130195	Orange Co. Traffic Signal Engineering Contract	Countywide			Traffic Signals	Overview page 10	13,296	1,047 1,047	1,047 1,047	0 0	0 0	DDR Total	OPS	0	15,390	Orange Co.
4217441	SR 535	at SR 536			Intersection Improvement Proportionate Share	Overview page 10	0	480 480	<u>0</u> 0	0 0	-	<u>LFP</u> Total	CST	0	480	FDOT
4355251	Gatlin Ave.	at Barber Park Access Rd./ Kennedy Ave.			Intersection Improvement	Overview page 10	158	1,338 1,338	<u>0</u> 0	0 0		<u>SU</u> Total	CST	0	1,496	Orange Co.
4355261	SR 434/Alafaya Tr.	at Corporate Blvd.			Intersection Improvement	Overview page 10	220	<u>0</u> 0	<u>0</u> 0	566 C		<u>SU</u> Total	CST	0	786	Orange Co.
4355271	Powers Dr.	at North Ln.			Intersection Improvement	Overview page 10	300	<u>0</u>	<u>567</u> 567	<u>0</u> <u>0</u> 0	-	<u>SU</u> Total	CST	0	867	Orange Co.
4355541	Vineland Ave.	at SR 535			Intersection Improvement	Overview page 10	302	<u>0</u> 0	1,675 1,675	0 0	- -	SU Total	CST	0	1,977	Orange Co.
4363461	UCF Big Data Research	Countywide			Advanced Traveler Information System	Overview page 10	300	100 100	100 100	0 100 0 100		<u>DITS</u> Total	OPS	0	600	Orange Co.
4375081	Orlando Pedestrian Traffic Signals	Citywide			Traffic Signals	Overview page 10	466	0 <u>0</u> 0	0 <u>0</u> 0	25 2,104 2,129	0	LF <u>SU</u> Total	CST CST	0	2,595	Orlando
4375921	SR 500/US 441	S of SR 482/Sand Lake Rd.	N of SR 482/Sand Lake Rd.	0.15	Intersection Improvement	Overview page 10	794	33 69 20 <u>1,173</u> 1,295	0 0 <u>0</u>	0 0 0 0 0 0 0 0 0 0 0 0 0 0 0 0 0 0 0	0 0 0 0 0	DDR DIH DS <u>HSP</u> Total	CST CST CST CST	0	2,089	FDOT
4391331	SR 15	at Curry Ford Rd.		0.03	Traffic Signal Update	Overview page 10	340	0 <u>0</u> 0	11 769 780	0 0 0 0	0	DIH <u>DS</u> Total	CST CST	0	1,120	FDOT
4408212	UCF Automated Shuttle Service				ITS Communication System	Overview page 10	0	840 840	<u>0</u> 0	<u>o</u> <u>o</u> <u>c</u>		TSM Total	CAP	0	840	FDOT
4413951	SR 500/US 441	at Rosamund Dr.			Intersection Improvement	Overview page 10	0	75 75		0 0	-	HSID Total	PE	TBD	TBD	FDOT
4414001	Sadler Rd.	at SR 500/US 441			Intersection Improvement	Overview page 10	0	493 493		0 0	- -	SU Total	CST	0	493	Orlando
4414021	Turkey Lake Rd.	at Vineland Rd.			Intersection Improvement	Overview page 10	0	159 <u>0</u> 159	0 <u>0</u> 0	0 0 929 0 929 0	0	SU <u>SU</u> Total	PE CST	0	1,088	FDOT
4414901	University Blvd.	at Dean Rd.		0.02	Intersection Improvement	Overview page 10	431	0 <u>0</u> 0	271 0 271	0 0 0 0 1,869	0	SU <u>SU</u> Total	ROW CST	0	2,571	Orange Co.

May 2018 V

MetroPlan Orlando Transportation Improvement Program <u>Transportation Systems Management & Operations Projects</u> Orange County

			Project Description				Historic				Status and	d Cost			Estimated	_	
FDOT Financial Management Number	Project Name or Designation	From	То	Length (Miles)	Work Description	2040 LRTP Reference	Cost Prior to 2018/19 (\$000's)	2018/19	2019/20	`	\$000's) 2021/22	2022/23	Funding Sources	Project Phases	Future Cost After 2022/23 (\$000's)	Total Project Cost (\$000's)	Responsible Agency
4416161	Orange Co. ATMS Phase 4	Countywide Roads			ITS Communication System	Overview		345	_	0	0	0	SU	PE			FDOT
						page 10		<u>0</u>	3,997	<u>0</u>	<u>0</u>	<u>0</u>	<u>SU</u>	CST			
							0	345	3,997	0	0	0	Total		0	4,342	
4419821	Ped/Safe	Winter Park & International Dr.			ITS Communication System	Overview		0	0	0	400	0	DITS	PE			FDOT
						page 10		0	0	0	0	294	DIH	CST			
								<u>0</u>	<u>0</u>	<u>0</u>	<u>0</u>	3,280	DITS	CST			
							0	0	0	0	400	3,574	Total		0	3,974	
4427391	Adoptive Traffic Signal				ITS Communication System	Overview		250	0	<u>0</u>	0	0	TSM	CAP			FDOT
	Interface with Train					page 10	0	250	0	0	0	0	Total		0	250	
4427411	Advanced Transportation &	in East Orange Co.			Connected & Autonomous	Overview		250	250	500	500	<u>0</u>	TSM	OPS			FDOT
	Congestion Management				Vehicle ATCMTD Research	page 10	0	250	250	500	500	0	Total		0	1,500	
	Technology Deployment																
4427421	Advanced Transportation &	in East Orange Co.			ATCMTD Mobility & Safety	Overview		0	0	200	0	0	TSM	OPS			FDOT
	Congestion Management				Before & After Study	page 10	105	0	0	200	0	0	Total		0	305	
	Technology Deployment																

May 2018 **VII-3**

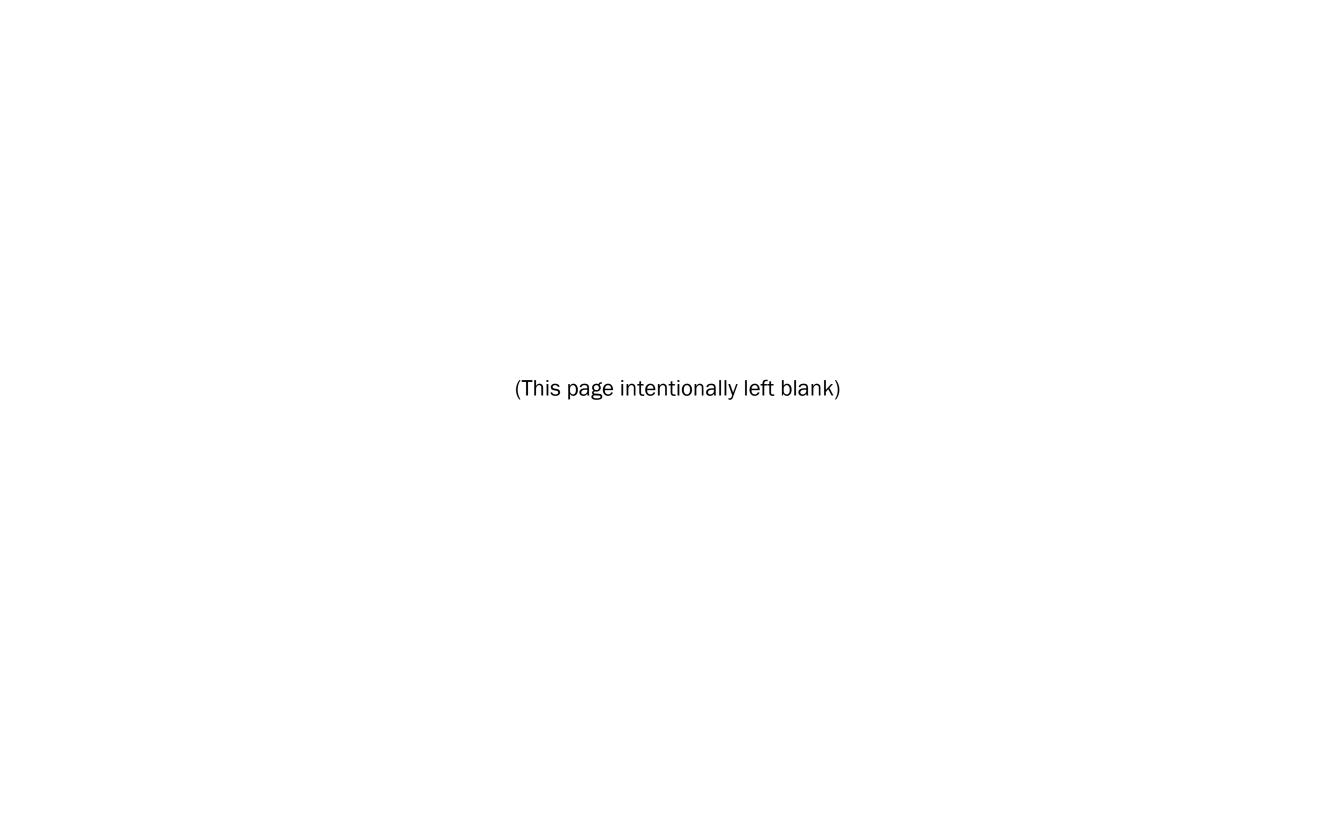
MetroPlan Orlando Transportation Improvement Program <u>Transportation Systems Management & Operations Projects</u> Osceola County

			Project Description				Historic			Project Stat					Estimated		
FDOT Financial Management Number	Project Name or Designation	From	То	Length (Miles)	Work Description	2040 LRTP Reference	Cost Prior to 2018/19 (\$000's)	2018/19	2019/20	2020/21 2022	· .		Funding Sources	Project Phases	Future Cost After 2022/23 (\$000's)	Total Project Cost (\$000's)	Responsible Agency
4130196	Osceola Co. Traffic Signal Engineering Contract	Countywide			Traffic Signals	Overview page 10	2,103	161 161		<u>o</u> o	<u>0</u>	<u>0</u> 0	DDR Total	OPS	0	2,425	Osceola Co.
4183211	SR 500/US 17/92	SR 530/US 192	Donegan Ave.	1.10	Add Turn Lane(s)	Overview page 10	6,489	45 45	<u>0</u> 0	<u>o</u>	<u>0</u>	<u>0</u>	DDR Total	CST	0	6,534	FDOT
4349161	W. Oak St.	at John Young Pkwy.		0.52	Intersection Improvement	Overview page 10	2,531	<u>0</u> 0	1,675 1,675		<u>0</u>	<u>0</u> 0	<u>SU</u> Total	CST	0	4,206	Kissimmee
4374511	US 192	at Hoagland Blvd.		0.33	Intersection Improvement	Overview page 10	722	150 312 0 <u>0</u> 462	260 0 <u>0</u>	150 32 <u>1,712</u>	0 54 0 <u>0</u> 54	0 0 0 <u>0</u> 0	HSP HSP DDR HSP Total	PE ROW CST CST	0	3,392	FDOT
4374701	Advanced Traffic Management System	Osceola Co.			Purchase ATMS Equipment	Overview page 10	275	2,917 2,917	<u>0</u> 0	<u>0</u> 0	<u>0</u>	<u>0</u>	SU Total	CST	0	3,192	Osceola Co.
4375991	SR 500/600/US 17/92	at Westgate Dr.		0.28	Traffic Operations Improvement	Overview page 10	284	473 <u>73</u> 546	<u>0</u>	0 <u>0</u> 0	0 <u>0</u> 0	0 <u>0</u> 0	DDR <u>DIH</u> Total	CST CST	0	830	FDOT
4398251	Pleasant Hill Rd.	at Eagle Lake Rd./Oak Point Blvd.		0.02	Safety Project	Overview page 10	0	<u>0</u> 0	498 498		<u>0</u> 0	<u>0</u> 0	HSP Total	CST	0	498	FDOT
4412041	Poinciana Blvd.	at Siesta Lago Blvd.			Traffic Signals	Overview page 10	0	348 348		<u>o</u> o	<u>0</u>	<u>0</u>	<u>SU</u> Total	CST	0	348	FDOT

May 2018 VII-4

MetroPlan Orlando Transportation Improvement Program <u>Transportation Systems Management & Operations Projects</u> Seminole County

			Project Description				Historic			Project Status an	nd Cost			Estimated		
FDOT Financial							Cost Prior to			(\$000's)				Future Cost After	Total Project	
Management Number	Project Name or Designation	From	То	Length (Miles)	Work Description	2040 LRTP Reference	2018/19 (\$000's)	2018/19	2019/20	2020/21 2021/22	2022/23	Funding Sources	Project Phases	2022/23 (\$000's)	Cost (\$000's)	Responsible Agency
4130197	Traffic Signal Engineering Contract	Seminole Co.			Traffic Signals	Overview page 10	5,251	399 399	399 399	0 0 0	0 0	<u> </u>	OPS	0	6,049	Seminole Co.
4326421	SR 434	at Winding Hollow Blvd.			Add Turn Lanes	Overview page 10	147	<u>0</u> 0	419 419	<u>0</u> <u>0</u> 0	- -		CST	0	566	Winter Springs
4366792	SR 15/600/US 17/92	at Airport Blvd.		0.05	Improve Traffic Operations	Overview page 10	278	0 <u>0</u> 0	1,549 <u>21</u> 1,570	0 0 0 0 0 0	0	DDR <u>DIH</u> Total	CST CST	0	1,848	Seminole Co.
4398591	CR 419	at Lockwood Blvd.		0.11	Intersection Improvement	Overview page 10	0	631 631	<u>0</u> 0	<u>0</u> <u>0</u> 0	0 0	<u>SU</u> Total	CST	0	631	Seminole Co.
4404131	SR 434 Connected Vehicle Pilot Project			3.28	Other ITS	Overview page 10	340	583 <u>103</u> 686	0 <u>0</u> 0	0 0 0 0 0 0	0	DITS DS Total	CST CST	0	1,026	FDOT
4413651	SR 436	S of Howell Branch Rd.	N of Howell Branch Rd.	0.20	Safety Project	Overview page 7	5	<u>50</u> 50	<u>0</u> 0	O O			PE	TBD	TBD	FDOT
4412111	Advanced Traffic Management System/Dynamic Message Signs	Seminole Co.		3.78	ITS Communication System	Overview page 10	205	4,485 4,585	<u>o</u> o	<u>O</u> O	-	<u>SU</u> Total	DSB	0	4,790	Seminole Co.
					Three-Count	y Region										
4354461	Greater Orlando Transit Signal Priority Equipment				Arterial Traffic Management	Overview page 10	5,264	101 3,166 3,267	0 <u>0</u> 0	0 0 0 0	0 0 0	DIH <u>DS</u> Total	CST CST	0	8,531	FDOT



Section IX

MetroPlan Orlando Transportation Improvement Program Bicycle & Pedestrian Projects

IX-1

Note: The bicycle and pedestrian projects included in this section are funded with federal and/or state funds in FDOT's Five Year Work Program.

MetroPlan Orlando Transportation Improvement Program <u>Bicycle & Pedestrian Projects</u> Orange County

FDOT Financial			Project Description				Historic Cost Prior to			Proje	ct Status a (\$000's				Estimated Future Cost After	Total Project	
Management Number	Project Name or Designation	From	То	Length (Miles)	Work Description	2040 LRTP Reference	2018/19	2018/19	2019/20 2	2020/21	2021/22	2022/23	Funding Sources	Project Phases	2022/23 (\$000's)	Cost (\$000's)	Responsible Agency
2395051	Bicycle/Pedestrian Contingency Box	Orlando Urban Area (Orange, Osceola, & Seminole Counties)			Bike Path/Trail Projects to be Identified	Overview page 7	1,605	1,896 <u>1,796</u> 3,692	2,245	2,492 <u>0</u> 2,492	2,252	18,484 2,252 20,736	SU <u>TALU</u> Total	CST CST	0	45,575	MetroPlan Orlando
4302254	Shingle Creek Trail	Central Florida Pkwy.	SR 528/Beachline Expy.		Bike Path/Trail	Overview page 7	0	<u>0</u> 0	2,200 2,200	<u>0</u> 0	<u>0</u> 0	<u>0</u> 0	TALT Total	CST	0	2,200	Orange Co.
4302255	Shingle Creek Trail Segment 3	SR 528/Beachline Expy.	Destination Pkwy.		Bike Path/Trail	Overview page 7	0	0 0 <u>0</u> 0	0 0 <u>0</u> 0	657 400 <u>2,252</u> 3,309	0 0 <u>0</u> 0	0 0 <u>0</u> 0	SU TALT <u>TALU</u> Total	CST CST CST	0	3,309	Orange Co.
4355211	St. Andrew's Trail	Cady Way Trail	Aloma Ave.		Bike Path/Trail	Overview page 7	450	<u>0</u> 0	3,040 3,040	<u>0</u> 0	<u>o</u> o	<u>0</u> 0		CST	0	3,490	Winter Park
4364331	Orange Co. Gap Segment 2	Hiawassee Rd.	N of SR 414/Maitland Blvd.		Bike Path/Trail	Overview page 7	1,346	10 230 0 <u>0</u> 240	575 0 <u>0</u>	41 675 0 <u>0</u> 716	440 0 <u>0</u>	0 277 5,925 <u>412</u> 6,614	TLWR DDR <u>DIH</u>	ROW ROW CST CST	0	9,972	FDOT
4364351	Orange Co. Gap Segment 1	Clarcona-Ocoee Rd.	West Orange Trail	0.28	Bike Path/Trail	Overview page 7	374	515 15 0 <u>0</u> 530		27 0 0 0 <u>0</u> 27	0 0 0 0 0	0 0 0 <u>0</u>	DIH DDR <u>SA</u>	ROW ROW CST CST	0	1,290	FDOT
4375751	Orange Blossom Trail Phase 2A	30th St.	Gore St.		Bike Path/Trail	Overview page 7	0	1,010 <u>0</u> 1,010	0 0 0	0 <u>4,420</u> 4,420	0 <u>0</u> 0	0 <u>0</u> 0	<u>SU</u>	PE CST	0	5,430	Orange Co.
4390661	Orlando Urban Trail Extension	along Orange Ave. & South St. t	o Orlando Health/Amtrak station		Bike Path/Trail	Overview page 7	820	<u>0</u> 0	<u>0</u>	6,140 6,140	<u>0</u> 0	<u>0</u> 0		CST	0	6,960	Orlando)
4396791	SR 500/US 441	N of Holden Ave.	37th St.	0.59	Pedestrian Safety Improvements	Overview page 7	407	1,044 1,044	<u>0</u>	<u>0</u> 0	<u>0</u> 0	<u>0</u> 0		CST	0	1,451	FDOT L
4410661	SR 482/Sand Lake Rd.	Lake Gloria Blvd.	Orange Ave.	0.57	Sidewalk	Overview page 7	506	1,271 266 <u>566</u> 2,103	0 0 0	0 0 <u>0</u>	0 0 <u>0</u>	0 0 <u>0</u>		CST CST CST	0	2,609	FDOT

May 2018 IX-2

MetroPlan Orlando Transportation Improvement Program <u>Bicycle & Pedestrian Projects</u> Osceola County

Project Name or Designation Shingle Creek Trail th Project Phase 2B st Lake Elementary School Sidewalks International Dr.	From Tapestry Subdivision E of Turnberry Blvd. SR 417 Overpass	To Osceola Pkwy. W of N. Point Blvd. S of Gaylord Palms Resort	Length (Miles)	Work Description Bike Path/Trail Sidewalk	2040 LRTP Reference Overview page 7 Overview page 7	Cost Prior to 2018/19 (\$000's)	2018/19 20 2,581 2,581 160	0 0	2020/21 0 0	(\$000's) 2021/22 2 0 0		Funding Sources SU Total	Project Phases CST	Future Cost After 2022/23 (\$000's)	Total Project Cost (\$000's)	Responsibl Agency Kissimmee
st Lake Elementary School Sidewalks International Dr.	E of Turnberry Blvd. SR 417 Overpass	W of N. Point Blvd.	0.36	Sidewalk	page 7 Overview		2,581 <u>160</u>	0	ŭ	<u>0</u> 0	<u>0</u> 0		CST	0	2,581	Kissimmee
School Sidewalks International Dr.	SR 417 Overpass		0.36			46		0	0	0						I .
	·	S of Gaylord Palms Resort				40	160	0	O	0	<u>0</u> 0	<u>SU</u> Total	CST	0	206	Osceola Co.
ghlands Elementary	0 (1 1 0			Sidewalk	Overview page 7	65	<u>0</u>	230 230	<u>0</u> 0	<u>0</u> 0	<u>0</u> 0	<u>SU</u> Total	CST	0	295	Osceola Co.
School Sidewalks	S of Jackson Sr.	N of Carroll St.	0.46	Sidewalk	Overview page 7	59	177 177	<u>0</u> 0	<u>0</u>	<u>0</u> 0	<u>0</u> 0	<u>SU</u> Total	CST	0	236	Osceola Co.
entura Elementary School Sidewalks	on Royal Palm Dr.			Sidewalk	Overview page 7	57	<u>0</u>	187 187	<u>0</u>	<u>0</u> 0	<u>0</u> 0	<u>SU</u> Total	CST	0	244	Osceola Co.
mmee/St. Cloud Trail	Neptune Rd.	E. Lake Shore Blvd.		Bike Path/Trail	Overview page 7	0	329 329	<u>0</u> 0	<u>0</u>	<u>0</u> 0	<u>0</u> 0	<u>SU</u> Total	PE	TBD	TBD	Osceola Co.
Emory Canal Trail	Mabbette St./US 192	John Young Pkwy.		Bike Path/Trail	Overview page 7	0	699 699	<u>0</u>	<u>0</u>	<u>0</u>	<u>0</u> 0	<u>SU</u> Total	CST	0	699	Osceola Co.
oho-Valencia Trail	along US 192/Mill Slough to Valencia College			Bike Path/Trail	Overview page 7	60	<u>0</u>	<u>0</u> 0	341 341	<u>0</u> 0	<u>0</u> 0	<u>SU</u> Total	CST	0	401	Osceola Co.
gold Ave., San Lorenzo d., Donlington Ct., Dartmoore Pl.				Sidewalk	Overview page 7		0 0 <u>0</u>	103 0 <u>0</u>	0 0 <u>0</u>	0 5 <u>787</u>	0 0 <u>0</u>	SA SA <u>SR2T</u>	PE CST CST		200	FDOT
oh gold	o-Valencia Trail d Ave., San Lorenzo Donlington Ct.,	o-Valencia Trail along US 192/Mill Slough to Valencia College d Ave., San Lorenzo Donlington Ct.,	o-Valencia Trail along US 192/Mill Slough to Valencia College d Ave., San Lorenzo Donlington Ct.,	o-Valencia Trail along US 192/Mill Slough to Valencia College d Ave., San Lorenzo Donlington Ct.,	o-Valencia Trail along US 192/Mill Slough to Valencia College d Ave., San Lorenzo Donlington Ct.,	ory Canal Trail Mabbette St./US 192 John Young Pkwy. Bike Path/Trail Overview page 7 o-Valencia Trail along US 192/Mill Slough to Valencia College d Ave., San Lorenzo Donlington Ct., Sidewalk Overview page 7	ory Canal Trail Mabbette St./US 192 John Young Pkwy. Bike Path/Trail Overview page 7 Overview page 7	ory Canal Trail Mabbette St./US 192 John Young Pkwy. Bike Path/Trail Overview page 7 Overview page 7	ory Canal Trail Mabbette St./US 192 John Young Pkwy. Bike Path/Trail Overview page 7 O 699 O-Valencia Trail along US 192/Mill Slough to Valencia College D O O O Ave., San Lorenzo Donlington Ct.,	ory Canal Trail Mabbette St./US 192 John Young Pkwy. Bike Path/Trail Overview page 7 O 699 O 0 O-Valencia Trail along US 192/Mill Slough to Valencia College Ave., San Lorenzo Donlington Ct., Partmoore Pl.	ory Canal Trail Mabbette St./US 192 John Young Pkwy. Bike Path/Trail Overview page 7 699 0 0 0 0 o-Valencia Trail along US 192/Mill Slough to Valencia College Bike Path/Trail Overview page 7 0 0 0 341 0 d Ave., San Lorenzo Donlington Ct., Partmoore Pl. Sidewalk Overview page 7 0 0 0 5 page 7 0 0 0 0 5	ory Canal Trail	ory Canal Trail	Ory Canal Trail Mabbette St./US 192 John Young Pkwy. Bike Path/Trail Overview page 7 O 699 O O O O Total	ory Canal Trail	ory Canal Trail

MetroPlan Orlando Transportation Improvement Program <u>Bicycle & Pedestrian Projects</u> Seminole County

			Project Description				Historic			Proje	ct Status				Estimated		
FDOT Financial Management Number	Project Name or Designation	From	То	Length (Miles)	Work Description	2040 LRTP Reference	Cost Prior to 2018/19 (\$000's)	2018/19 201	L9/20	2020/21	(\$000's	<u> </u>	Funding Sources	Project Phases	Future Cost After 2022/23 (\$000's)	Total Project Cost (\$000's)	Responsible Agency
4309132	Riverwalk Phase 3	Mangoustine Ave.	Monroe Rd.	2.58	Bike Path/Trail	Overview page 7	0	13,000 4,000 17,000	0 <u>0</u> 0	-	0 <u>0</u> 0	0 <u>0</u> 0	LF <u>TRWR</u> Total	CST CST	0	17,000	Seminole Co.
4374791	Casselberry Elementary School Sidewalks	on Queens Mirror Cir.			Pedestrian Safety Improvement	Overview page 7	0	<u>0</u>	84 84	<u>0</u> 0	<u>0</u> 0	<u>0</u> 0	<u>SU</u> Total	CST	0	84	Casselberry
4379331	Cross Seminole Trail Connector	Church Ave. at CR 427	Cross Seminole Trail		Bike Path/Trail	Overview page 7	0	98 <u>269</u> 367	0 <u>0</u> 0	0 <u>0</u> 0	0 <u>0</u> 0	0 <u>0</u> 0	ACTU <u>TALU</u> Total	CST CST	0	367	Longwood
4390751	Sunset Dr. Livable Street	Oxford Rd.	Button Rd.		Pedestrian Safety Improvement	Overview page 7	0	241 <u>0</u> 241	0 <u>0</u> 0	J	0 <u>0</u> 0	0 <u>0</u> 0	SU <u>SU</u> Total	PE CST	0	2,527	Seminole Co.

May 2018 IX-4

Section XII

MetroPlan Orlando Transportation Improvement Program Transit Projects

May 2018 XII-1

MetroPlan Orlando Transportation Improvement Program Transit Projects

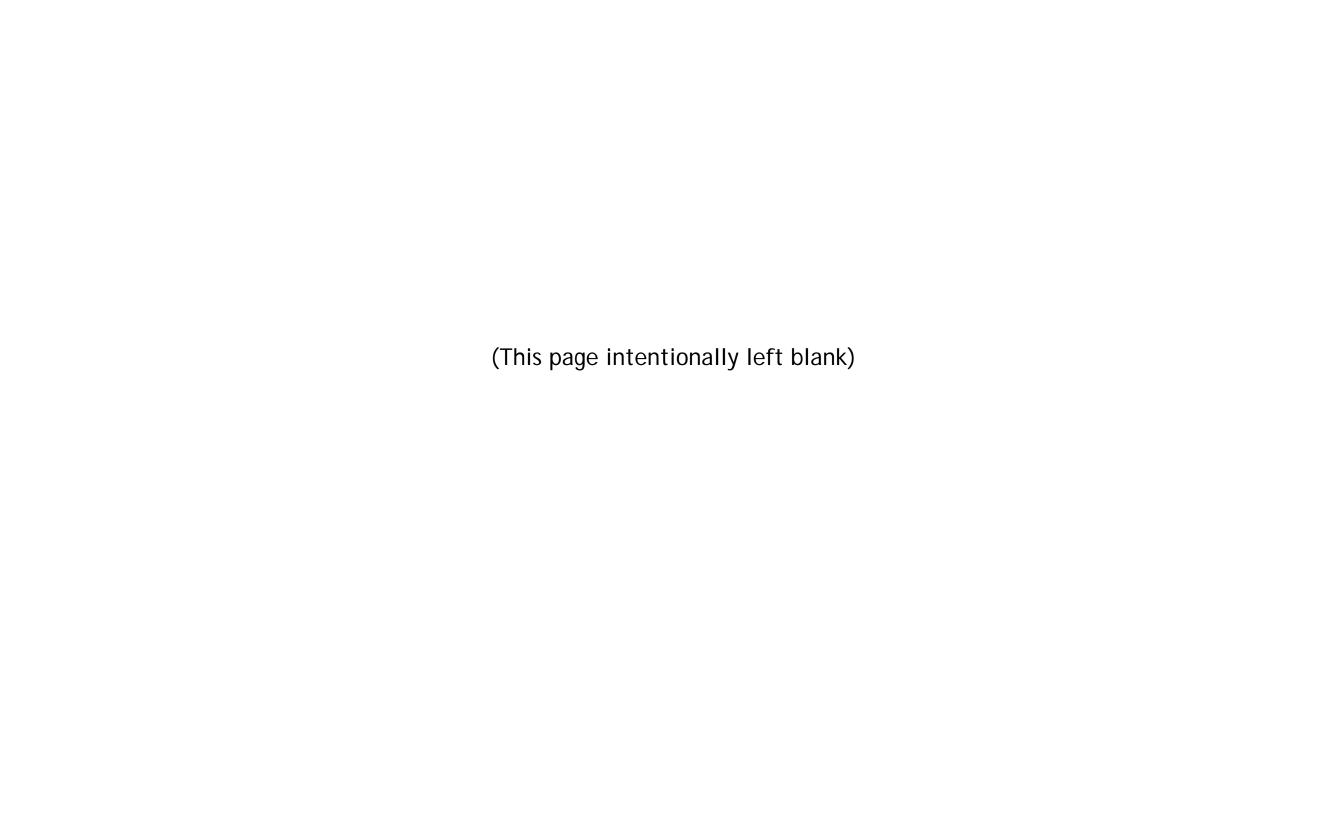
FDOT Financial			Historic Cost Prior to			Project \$	Status & Cos	et (\$000s)		Estimated Future Cost After	Total Project		Consistent with Transit
Management Number	Project Description	2040 LRTP Reference	2018/19 (\$000's)	2018/19	2019/20	2020/21	2021/22	2022/23	Funding Sources	2022/23 (\$000's)	Cost (\$000's)	Responsible Agency	Development Plan?
2465721	Transit Centers, Super Stops, Passenger Amenities, Transit Enhancements	Overview page 7	51,727	3,000 <u>750</u> 3,750	3,000 <u>750</u> 3,750	3,000 <u>750</u> 3,750	0 <u>0</u> 0	0 <u>0</u> 0	FTA Sec. 5307 <u>LF</u> Total	0	62,977	CFRTA/LYNX	Yes
2465942	Purchase Commuter Vans	Overview page 7	6,960	1,500 <u>375</u> 1,875	<u>375</u>	2,000 <u>500</u> 2,500	0 <u>0</u> 0	0 <u>0</u> 0	FTA Sec. 5307 <u>LF</u> Total	0	13,210	CFRTA/LYNX	Yes
2465951	Facility Improvements/Equipment	Overview page 7	22,079	1,000 <u>250</u> 1,250	<u>250</u>	2,000 <u>500</u> 2,500	0 <u>0</u> 0	<u>0</u>	FTA Sec. 5307 <u>LF</u> Total	0	27,079	CFRTA/LYNX	Yes
4147491	Fixed Route Capital, Maintenance, & Support Equipment	Overview page 7	169,506	42,000 <u>10,500</u> 52,500		42,000 <u>10,500</u> 52,500	42,000 <u>10,500</u> 52,500	42,000 <u>10,500</u> 52,500	FTA Sec. 5307 <u>LF</u> Total	0	432,006	CFRTA/LYNX	Yes
4147492	Fixed Route Capital, Maintenance, & Support Equipment	Overview page 7	15,000	1,000 <u>250</u> 1,250	<u>250</u>	1,000 <u>250</u> 1,250	0 <u>0</u> 0	0 <u>0</u> 0	FTA Sec. 5307 <u>LF</u> Total	0	18,750	CFRTA/LYNX	Yes
4242541	Dept. of Homeland Security Training	Overview page 7	10,516	500 <u>125</u> 625	<u>125</u>	0 <u>0</u> 0	0 <u>0</u> 0	0 <u>0</u> 0	FTA <u>LF</u> Total	0	11,766	CFRTA/LYNX	Yes
4242551	LYMMO Upgrade - Fixed Guideways Improvements	Overview page 7	3,040	400 400		400 400	<u>0</u> 0	<u>0</u> 0	FTA Sec. 5309 Total	0	4,240	CFRTA/LYNX	Yes
4242553	LYMMO Upgrade - Fixed Guideways Improvements	Overview page 7	2,500	500 <u>125</u> 625	<u>125</u>	0 <u>0</u> 0	0 <u>0</u> 0	0 <u>0</u> 0	FTA Sec. 5309 <u>LF</u> Total	0	3,750	CFRTA/LYNX	Yes
4251471	Commuter Assistance/Car Share Program/reThink	Overview page 7	8,173	943 943		1,000 1,000	1,030 1,030	1,061 1,061	<u>DPTO</u> Total	0	13,178	FDOT	Yes
4314051	MetroPlan Orlando - Public Transportation Planning Studies Support	Overview page 7	2,063	67 533 <u>67</u> 667	549 <u>67</u>	68 555 <u>68</u> 691	0 0 <u>0</u> 0	· · · · · · · · · · · · · · · · · · ·	DPTO DU <u>LF</u> Total	0	4,104	MetroPlan Orlando	Yes
4333061	Operating Assistance for Fixed Route Service	Overview page 7	114,575	1,618 9,424 1,000 <u>103,383</u> 115,425	9,836 1,000 <u>103,383</u>	1,552 10,327 1,000 <u>103,383</u> 116,262	1,931 10,844 1,000 <u>103,383</u> 117,158	0 0 0 <u>0</u> 0	DDR DPTO FTA Sec. 5307 <u>LF</u> Total	0	579,205	CFRTA/LYNX	Yes

May 2018 XII-2

MetroPlan Orlando Transportation Improvement Program *Transit Projects*

FDOT Financial			Historic Cost Prior to			Project	Status & Cos	t (\$000s)		Estimated Future Cost After	Total Project		Consistent with Transit
Management Number	Project Description	2040 LRTP Reference	2018/19 (\$000's)	2018/19	2019/20	2020/21	2021/22	2022/23	Funding Sources	2022/23 (\$000's)	Cost (\$000's)	Responsible Agency	Development Plan?
4333091	Rural Transportation	Overview page 7	818	429 429 858	<u>451</u>	<u>473</u>	<u>497</u>	0 <u>0</u> 0	DU <u>LF</u> Total	0	4,518	CFRTA/LYNX	Yes
4352501	Capital for Buses & Equipment	Overview page 7	0	7,334 1,834 <u>7,334</u> 16,502	1,776 <u>7,102</u>	1,798 <u>7,191</u>	2,228 <u>8,911</u>	2,160 <u>8,641</u>	FTAT Sec. 5307 LF <u>SU</u> Total	0	88,154	CFRTA/LYNX	Yes
4357121	Capital Grant for Buses & Bus Facilities	Overview page 7	19,024	2,400 <u>600</u> 3,000	600	<u>0</u>	0 <u>0</u> 0	0 <u>0</u> 0	FTA Sec. 5339 <u>LF</u> Total	0	25,024	CFRTA/LYNX	Yes
4408001	MetroPlan Orlando TPO Planning Studies	Overview page 7	0	0 0 <u>0</u> 0	0 0 <u>0</u> 0	0 0 <u>0</u> 0	69 561 <u>69</u> 699	27 214 <u>27</u> 268	DPTO DU LE Total	0	967	MetroPlan Orlando	Yes
4424541	Operating Assistance for Fixed Route Service	Overview page 7	0	0 0 0 <u>0</u> 0	0 0 0 <u>0</u>	0 0 0 0	0 0 0 <u>0</u>	1,906 11,386 1,000 <u>11,386</u> 25,678	DDR DPTO FTA Sec. 5307 <u>LF</u> Total	0	25,678	CFRTA/LYNX	Yes
4424591	Rural Transportation Operating Assistance	Overview page 7	0	0 <u>0</u> 0	0 <u>0</u> 0	0 <u>0</u> 0	0 <u>0</u> 0	522 <u>522</u> 1,044	DU <u>LF</u> Total	0	1,044	CFRTA/LYNX	Yes

May 2018 XII-3



Section XIII

MetroPlan Orlando Transportation Improvement Program Commuter Rail Projects

May 2018 XIII-1

MetroPlan Orlando Transportation Improvement Program Commuter Rail Projects

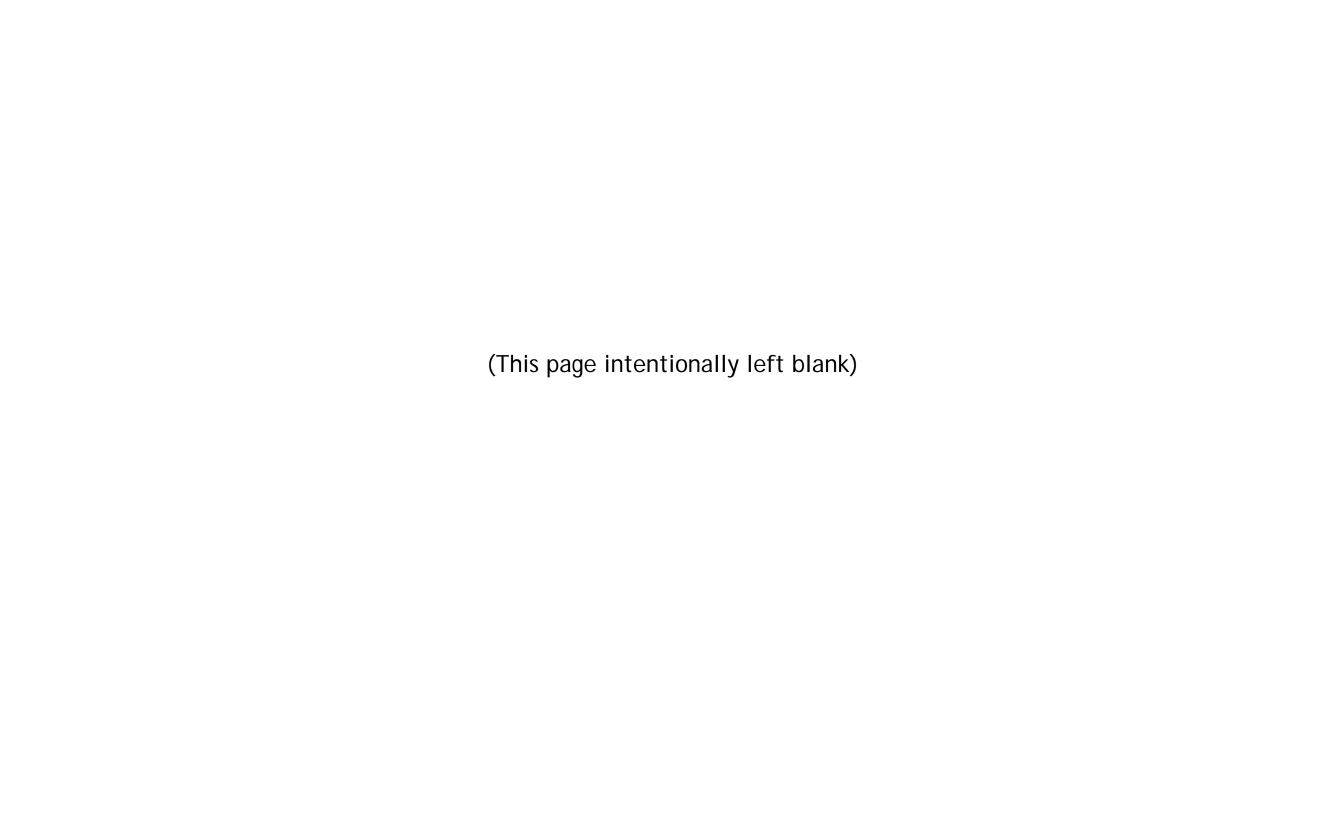
FDOT Financial			Historic Cost Prior to			Project \$	Status & Co	ost (\$000s)			Estimated Future Cost After	Total Project	
Management Number	Project Description	2040 LRTP Reference	2018/19 (\$000's)	2018/19	2019/20	2020/21	2021/22	2022/23	Funding Sources	Project Phases	2022/23 (\$000's)	Cost (\$000's)	Responsible Agency
4129942 <i>SIS Project</i>	Central Florida Commuter Rail System (SunRail) Public Involvement Meetings/Public Information Outreach/ Legal Consultant/ Expert Witness/Operating Segment from DeBary to Downtown Orlando	Tech. Rep. 3 page 44	127,650	1,500 50 2,541 2,500 6,591	1,500 50 2,340 <u>0</u> 3,890	50 2,439 <u>0</u>	0 341 <u>0</u>	0 0 446 <u>0</u> 446	DPTO DIH DPTO <u>DS</u> Total	PD&E PE PE PE	0	142,907	FDOT
4129948 SIS Project	Central Florida Commuter Rail System (SunRail) Operations & Maintenance	Tech. Rep. 3 page 44	272,879	30 9,600 4,036 14,219 0 19,629 6,704 7,604 225 62,047	30 7,000 1,709 20,882 0 9,815 8,255 8,255 55,946	2,290 5,293 0 29,369 0 8,916 0	0 0 0 0 0 0	0 0 0 0 0 0 <u>0</u>	D DI DPTO DS DDR DFTA SROM TRIP LFB Total	OPS	0	436,770	FDOT
4205617 SIS Project	Central Florida Commuter Rail System (SunRail) Construction Contingency - Phase 2 South - Funding Action	Tech. Rep. 3 page 44	21,718	10,000 10,000	<u>0</u>	1 —		<u>0</u>	<u>LFB</u> Total	CST	0	31,718	FDOT
4205618 SIS Project	Central Florida Commuter Rail System (SunRail) Construction Contingency - Phase 2 North - Funding Action	Tech. Rep. 3 page 44	8,471	1,283 1,283 2,566	0 <u>0</u> 0	0	0	0 <u>0</u> 0	LF <u>NSTP</u> Total	CST CST	0	11,037	FDOT
4234461 SIS Project	Central Florida Commuter Rail System (SunRail) Phase 2 North - Storage Facility	Tech. Rep. 3 page 44	8,632	8,976 <u>5,298</u> 14,274	0	0	0	<u>0</u>	LF <u>NSTP</u> Total	CST CST	0	22,906	FDOT
4234469 SIS Project	Central Florida Commuter Rail System (SunRail) Phase 2 South - Track, Signal, Material Testing, Station Enhancements, Utility Hold, Duke Energy, Verizon Business, etc.	Tech. Rep. 3 page 43	235,496	3,865 3,865	<u>0</u> 0		· -		<u>DS</u> Total	CST	0	239,361	FDOT
4259391 SIS Project	Central Florida Commuter Rail System (SunRail) Self Insurance Retention Fund	Tech. Rep. 3 page 44	0	5,000 5,000	<u>0</u> 0			<u>0</u> 0	<u>LFB</u> Total	OPS	0	5,000	FDOT

May 2018 XIII-2

MetroPlan Orlando Transportation Improvement Program Commuter Rail Projects

FDOT Financial			Historic Cost Prior to			Project \$	Status & Co	ost (\$000s)			Estimated Future Cost After	Total Project	
Management Number	Project Description	2040 LRTP Reference	2018/19 (\$000's)	2018/19	2019/20	2020/21	2021/22	2022/23	Funding Sources	Project Phases	2022/23 (\$000's)	Cost (\$000's)	Responsible Agency
4259841 SIS Project	Central Florida Commuter Rail System (SunRail) Operations & Maintenance	Tech. Rep. 3 page 44	31,808	0 528 833 1,466 0 10,000 876 1,993	0 379 673 594 5,872 0 0 2,318 9,836	4,267 25 157 0 6,776 0 0 5,000 16,225	22,500 0 0 0 0 0 0 0 22,500	0 0 0 0 0 0	DDR DI DPTO DS LF LFB SROM TRIP Total	OPS OPS OPS OPS OPS OPS OPS OPS OPS	0	118,565	FDOT
4284561 SIS Project	Central Florida Commuter Rail System (SunRail) In-House Overhead	Tech. Rep. 3 page 44	3,531	<u>555</u> 555	<u>575</u> 575	<u>590</u> 590	<u>590</u> 590		<u>D</u> Total	ADM	0	6,431	FDOT
4292151	OIA Connector Alternatives Analysis	Tech. Rep. 3 page 44	1,730	0 <u>0</u> 0	1,000 3,000 4,000	0 <u>0</u> 0	<u>0</u>	<u>0</u>	LF <u>TRIP</u> Total	PD&E PD&E	0	5,730	FDOT
4292152	SunRail Phase 3 from SunRail Mainline to Orlando International Airport	Tech. Rep. 3 page 44	10,283	<u>0</u> 0	<u>0</u> 0	<u>0</u> 0	20,000 20,000			CST	TBD	TBD	FDOT
4331661	SunRail Feeder Bus Service - LYNX Phase 1 & 2	Tech. Rep. 3 page 44	6,788	500 1,250 0 254 <u>254</u> 2,258	515 0 353 550 <u>903</u> 2,321	593 0 0 0 1,750 2,343	0 0 0 0 0	0 0 0 <u>0</u>	DIS DPTO LF SROM TRIP Total	OPS OPS OPS OPS OPS	0	13,710	LYNX
4355241 <i>SIS Project</i>	Central Florida Commuter Rail System (SunRail) Operations & Maintenance	Tech. Rep. 3 page 44	25,200	6,300 6,300	6,300 6,300	6,300 6,300	6,300 6,300		<u>D</u> Total	MNT	0	56,700	FDOT
4365841 SIS Project	Central Florida Commuter Rail System (SunRail) Reserve Box for Future Bridge Rehab Projects	Tech. Rep. 3 page 44	500	250 250	250 250	250 250	250 250		BRRP Total	CST	0	1,750	FDOT
4420651 SIS Project	Central Florida Commuter Rail System (SunRail) Positive Train Control Maintenance	Tech. Rep. 3 page 44	0	3,500 3,500	<u>3,500</u> 3,500	3,500 3,500	<u>0</u> 0		TRIP Total	OPS	0	10,500	FDOT
4420652 SIS Project	Central Florida Commuter Rail System (SunRail) Positive Train Control Maintenance	Tech. Rep. 3 page 44	0	0 <u>0</u> 0	0 <u>0</u> 0	0 <u>0</u> 0	3,250 <u>250</u> 3,500	3,250	DPTO <u>TRIP</u> Total	OPS OPS	0	6,750	FDOT
4425661 SIS Project	Central Florida Commuter Rail System (SunRail) Capital for State of Good Repair	Tech. Rep. 3 page 44	0	12,557 <u>4,641</u> 17,198	3,000 <u>0</u> 3,000	0 <u>0</u> 0	0 <u>0</u> 0	<u>0</u>	DPTO <u>DS</u> Total	CAP CAP	0	20,198	FDOT

May 2018 XIII-3





FY 2022/23 - 2039/40 Prioritized Project List Adopted July 2017 - Updated May 2018 Based on FY 2018/19 - 2022/23 Tentative Five Year Work Program

This is the list of highway, Transportation Systems Management & Operations (TSMO), bicycle and pedestrian and transit projects from the FY 2022/23 - 2039/40 Prioritized Project List (PPL) that was adopted in July 2017. These project lists were updated in May 2018 to highlight those projects that have had new phases funded by FDOT in the FY 2018/19 - 2022/23 Tentative Five Year Work Program. New phases funded for those projects since last year's PPL are shown in *bold italic*. This updated list was developed for the purpose of providing a starting point for developing the list of projects to be included in the FY 2023/24 - 2039/40 PPL.

The figures shown in the Estimated Remaining Cost column for the highway projects are present-day cost estimates provided by FDOT.

During even numbered years, the PPL must be adopted by the MetroPlan Orlando Board and submitted to FDOT by September. During odd numbered years, the PPL must be adopted by the MetroPlan Orlando Board and submitted to FDOT by July due to the early start for the Florida legislative session the following year.

FY 2023/24 Funding Allocation Estimates

Surface Transportation Program (SU) funds = Approx. \$27.6 million (Annual average of SU funds programmed from FY 2018/19 through 2022/23)

32% of \$27.6 million for Highway Projects = \$8.8 million

30% of \$27.6 million for Transit Projects = \$8.3 million

21% of \$27.6 million for TSMO Projects = \$5.8 million

17% of \$27.6 million for Bicycle & Pedestrian (Enhancement) Projects = \$4.7 million

District Dedicated Revenue (DDR) funds = Approx. \$99.3 million (Annual average of DDR highway funds programmed from FY 2018/19 through 2022/23) (*Note:* Beginning in FY 2020/21, MetroPlan Orlando will allocate up to 30% of DDR funds for the operation of the premium transit projects specifically identified in the 2040 LRTP that are ready to utilize the funding. The remaining DDR funds will be combined with the SU funds for the highway projects.)

National Highway System (NHS) funds = Approx. \$157.2 million (Annual average of NHS funds programmed from FY 2018/19 through 2022/23)

Transportation Regional Incentive Program (TRIP) funds = Approx. \$20.9 million (Annual average of TRIP funds programmed from FY 2018/19 through 2022/23)

MetroPlan Orlando FY 2022/23 - 2039/40 Prioritized Project List Interstate Projects

Candidates for National Highway System (NH) Funds

Priority #/ FDOT Work Program #	Project Jurisdiction(s)	Project Name or Designation	From	То	Length (Miles)	Work Description	Latest Project Phase Funded	Project Phase(s) Remaining Unfunded	Estimated Remaining Cost (Present-Day)
1 / 2424848, 4314561 &	Orange Co./ Osceola Co.	I-4 Beyond the Ultimate	W of CR 532 (Polk/Osceola Line)	W of Central Florida Pkwy	15.50	Ultimate Configuration for General Use & Managed Lanes	ROW thru 2022/23	CST	\$1,731,919,000
4413621	Orange Co.	I-4 Beyond the Ultimate	W of Central Florida Pkwy	SR 528/Beachline Expy.	0.95		CST 2019/20	_	_
2 / 2425924	Seminole Co.	I-4 Beyond the Ultimate	E of SR 434	Seminole/Volusia Co. Line	10.30	Ultimate Configuration for General Use & Managed Lanes	Partial ROW thru 2022/23	Remaining ROW/ CST	\$865,068,397
3	FDOT Dist. 5	I-4	Polk/Osceola Co. Line	Seminole/Volusia Co. Line		Construct Truck Rest Stops [®]		PD&E/PE/ROW/ CST	to be determined
/ 4084642 ②	Volusia Co.	I-4 Beyond the Ultimate	Seminole/Volusia Co. Line	SR 472 in Volusia Co.		Ultimate Configuration for General Use & Managed Lanes	PE 2016/17	ROW/CST	\$528,000,000
/ 2012103 ②	Polk Co.	I-4 Beyond the Ultimate	W of US 27 in Polk Co.	W of CR 532 (Polk/Osceola Line)		Ultimate Configuration for General Use & Managed Lanes	PE 2016/17	ROW/CST	\$436,000,000

This project would involve providing truck rest stop areas with adequate capacity in suitable locations, either on I-4 or in close proximity to I-4 with convenient access. FDOT is currently conducting a study to identify potential locations for truck rest stop areas along I-4 throughout FDOT District 5 (Orange, Osceola, Seminole and Volusia Counties).

2

② Although they are outside the MetroPlan Orlando region, the I-4 Beyond the Ultimate projects from the Seminole/Volusia Co. line to SR 472 in Volusia County and from west of US 27 to the Polk/Osceola County Line in Polk County are included in MetroPlan Orlando's PPL for information purposes in order to show the entire length of the I-4 Beyond the Ultimate improvements.

State Road System Projects

Candidates for Surface Transportation Program (SU), District Dedicated Revenue (DDR) &

Transportation Regional Incentive Program (TRIP) Funds

Project Priority #/ FDOT Work Program #	Project Jurisdiction(s)	Project Name or Designation	From	То	Length (Miles)	Work Description	Latest Project Phase Funded	Project Phase(s) Remaining Unfunded	Estimated Remaining Cost (Present-Day)
1a / 4379311	Seminole Co.	SR 434	at CR 427			Improve Intersection	Partial CST 2019/20	Remaining CST	\$10,000,000
1b / 4357771	Longwood	SR 434	Range Line Rd.	US 17/92	2.10	Context Sensitive Improvements	Planning Study completed	PE/ROW/CST	\$14,000,000
2 / 2392038	Orange Co.	SR 50	Chuluota Rd.	SR 520	3.11	Widen to 6 Lanes	PE 2014/15	ROW/CST	\$22,300,000
3 / 4357331	Orange Co. Orange Co. Orlando	SR 527/Orange Ave. SR 527/Orange Ave. SR 527/Orange Ave.	SR 482/Sand Lake Rd. SR 15/Hoffner Ave. Pineloch Ave.	SR 15/Hoffner Ave. Pineloch Ave. Anderson St.	1.80 2.42 1.80	Context Sensitive Improvements Context Sensitive Improvements Context Sensitive Improvements	Planning Study completed Planning Study completed Planning Study completed	PE/CST PE/CST PE/CST	\$27,000,000 \$22,000,000 \$10,000,000
4 / 4357311	Orange Co.	SR 434/Alafaya Tr.	SR 50	McCulloch Rd.	3.00	Context Sensitive Improvements	PE underway	CST	to be determined
5 / 4084291	Winter Park	SR 15/600/US 17/92 &	Norfolk Ave.	Monroe St.	2.00	Construct medians/improve	PE 2017/18	ROW/CST	\$16,000,000
6 / 4407011	Seminole Co.	SR 434	SR 417	Mitchell Hammock Rd.	3.60	Widen to 4 Lanes	PE/Partial ROW 2020/21	Remaining ROW/ CST	to be determined
7 / 4184033	Osceola Co./ Kissimmee	John Young Pkwy.	Pleasant Hill Rd.	Portage St.	2.20	Widen to 6 Lanes & Flyover at Pleasant Hill Rd.	ROW 2020/21 2022/23	CST	\$39,500,000
8 / 4371741 & 4371751	Orange Co./ Osceola Co.	SR 535 SR 535	US 192 SR 536/World Center Dr.	SR 536/World Center Dr. I-4	3.06 1.50	Widen to 6 Lanes Widen to 8 Lanes	PD&E 2019/20 PD&E 2019/20	PE/ROW/CST PE/ROW/CST	to be determined to be determined
9 / 4407201	Ocoee	SR 438/Silver Star Rd.	SR 429	Bluford Ave.	0.90	Context Sensitive Improvements	Planning Study 2017/18	PE/CST	to be determined
10	Alt. Springs	SR 436	1-4	US 17/92	3.00	Context Sensitive Improvements	PE 2016/17	CST	to be determined
	Alt. Springs	SR 436	Newburyport Ave.	CR 427/Ronald Reagan Blvd.	0.12	Intersection Improvements	Partial ROW 2016/17	Remaining ROW CST	\$2,000,000 \$1,600,000
	Seminole Co./ Casselberry	SR 436	US 17/92	Wilshire Dr.	1.00	Context Sensitive Improvements	Planning Study completed	PE/ROW/CST	to be determined
	Casselberry	SR 436	Orange/Seminole Co. Line	Wilshire Dr.	3.50	Context Sensitive Improvements		PD&E/PE/ ROW/CST	to be determined
	Orange Co./ Orlando	SR 436	Orlando International Airport	Orange/Seminole Co. Line	11.00	Context Sensitive Improvements (to include BRT)		PD&E/PE/ ROW/CST	to be determined

O Context Sensitive improvements are non-capacity projects designed to improve traffic flow on constrained roadways without adding lanes. These projects can include such improvements as bicycle & pedestrian facilities (bike lanes, wider sidewalks, etc.), transit improvements (bus rapid transit/BRT, designated transit lanes, bus bays and shelters, etc.) as well as minor intersection improvements, landscaping and drainage improvements that help improve traffic flow on existing roads without adding capacity.

May 2018 3

State Road System Projects

Candidates for Surface Transportation Program (SU), District Dedicated Revenue (DDR) &

Transportation Regional Incentive Program (TRIP) Funds

Project Priority #/ FDOT Work Program #	Project Jurisdiction(s)	Project Name or Designation	From	То	Length (Miles)	Work Description	Latest Project Phase Funded	Project Phase(s) Remaining Unfunded	Estimated Remaining Cost (Present-Day)
11	Longwood	US 17/92	Dog Track Rd.	Shepard Rd.	2.50	Context Sensitive Improvements		PE/CST	\$1,500,000 (PE)①
12 / 4372001	Osceola Co.	US 17/92	Polk/Osceola Co. Line	1,900' W of Poinciana Blvd.	4.53	Widen to 4 Lanes	PD&E 2019/20	PE/ROW/CST	to be determined
13	Seminole Co.	SR 436	Maitland Ave. (CR 427) Weathersfield Ave.	Palm Springs Dr. Lynchfield Dr.	0.50 0.50	Add 4th Lane - Aux lane		PE/CST	\$3,250,000
14	Sanford	US 17/92	SR 417	SR 46/1st St.	2.80	Context Sensitive Improvements	Planning Study underway	PE/CST	\$1,500,000 (PE)
15	Orlando	SR 527/Orange Ave.	SR 50	Princeton St.	1.30	Context Sensitive Improvements		PE/CST	\$1,000,000 (PE)
16	Orange Co.	SR 15/Conway Rd.	at Gatlin Ave.			Add Turn Lanes		PD&E/PE/ ROW/CST	\$500,000 (PD&E/PE)
17 / 2402168	Seminole Co.	SR 46	SR 415	CR 426	8.56	Widen to 4 Lanes - Phase 2	PE 2021/22 2022/23	ROW/CST	\$85,740,000
18	Orange Co.	SR 424/Edgewater Dr.	at SR 426/Fairbanks Ave.			Add Turn Lanes		PD&E/PE/ ROW/CST	\$500,000 (PD&E/PE)
19	Orange Co.	SR 500/US 441	at Piedmont Wekiva Rd.			Add Turn Lanes		PD&E/PE/ ROW/CST	\$500,000 (PD&E/PE)
20	Orange Co.	SR 551/Goldenrod Rd.	SR 408	SR 50	2.00	Context Sensitive Improvements		PE/CST	\$1,432,500 (PE)
21	Orange Co.	SR 424/Edgewater Dr.	at SR 423/Lee Rd.			Add Turn Lanes		PD&E/PE/	\$500,000
								ROW/CST	(PD&E/PE)
22	Orange Co.	SR 426/Aloma Ave.	SR 436	Orange/Seminole Co. Line	1.50	Context Sensitive Improvements		PE/CST	\$1,185,000 (PE)
23	Orange Co.	SR 482/Sand Lake Rd.	SR 500/US 441	SR 527/Orange Ave.	2.30	Context Sensitive Improvements		PE/CST	\$1,695,000 (PE)
24	Orlando	SR 50	Bumby Ave.	Old Cheney Hwy.	1.90	Context Sensitive Improvements		PE/CST	\$1,500,000 (PE)
25	Orlando	SR 552/Curry Ford Rd.	Crystal Lake Dr.	SR 436	2.03	Context Sensitive Improvements		PE/CST	\$1,000,000 (PE)
26	Orange Co.	SR 423/Lee Rd.	at I-4			Add Turn Lanes		PD&E/PE/ ROW/CST	\$500,000 (PD&E/PE)
27	Orlando	SR 435/Kirkman Rd.	SR 482/Sand Lake Rd.	SR 50	7.00	Context Sensitive Improvements		PE/CST	\$500,000 (PE)
28	Alt. Springs	SR 434	Maitland Blvd.	SR 436	2.00	Context Sensitive Improvements		PE/CST	\$750,000 (PE)

Those projects that are candidates for state funds for only the PD&E and/or design (PE) phases have cost estimates available just for those phases. The full cost estimates for these projects will eventually also include the right-of-way (if applicable) and construction phases, and these full cost estimates will be shown on this list once they have been provided by the local jurisdictions. Once the full cost estimates for these projects have been provided, the projects may eventually be reprioritized in order to maximize funding equity among the three counties.

MetroPlan Orlando FY 2022/23 - 2039/40 Prioritized Project List State Road System Projects

Candidates for Surface Transportation Program (SU), District Dedicated Revenue (DDR) & Transportation Regional Incentive Program (TRIP) Funds

Project Project Priority #/ Phase(s) Estimated **FDOT Work** Project Name or Length **Remaining Cost** Project Latest Project Remaining Designation To (Miles) Work Description **Phase Funded** (Present-Day) Program # Jurisdiction(s) From Unfunded 29 at Plymouth Sorrento Rd. PD&E/PE/ \$500,000 Orange Co. SR 500/US 441 Add Turn Lanes (PD&E/PE) ROW/CST 30 Orlando SR 50 N. Tampa Ave. Hughey Ave. 1.40 **Context Sensitive Improvements** PE/CST \$750,000 (PE only) 31 SR 500/US 441 SR 50 PE/CST Orlando Clarcona-Ocoee Rd. 4.80 Convert roadway segment \$750,000 (PE) from rural to urban 32 Orlando SR 50 SR 435/Kirkman Rd. N. Tampa Ave. 3.10 **Context Sensitive Improvements** PE/CST \$500,000 (PE) 33 SR 434 SR 436 Montgomery Rd 2.50 PD&E/PE/ Seminole Co. Widen to 6 Lanes \$1,000,000 (PD&E) ROW/CST 34 SR 500/US 441 US 192 Osceola Co. Osceola Pkwy. 2.25 **Context Sensitive Improvements** PE/CST \$1,000,000 (PE) 35 Osceola Co. US 17/92 Poinciana Blvd. Pleasant Hill Rd. 3.10 **Context Sensitive Improvements** Planning Study underway PE/CST \$500,000 (PE) 36 Seminole Co. SR 414/Maitland Blvd. Bear Lake Rd. Orange/Seminole Co. Line 2.20 Widen to 6 Lanes PD&E/PE/ \$1,300,000 (PD&E) ROW/CST

5

MetroPlan Orlando FY 2021/22 - 2039/40 Prioritized Project List Off-State Road System Projects

Candidates for Surface Transportation Program (SU) & Transportation Regional Incentive Program (TRIP) Funds

Project Priority #/ FDOT Work Program #	Project Jurisdiction(s)	Project Name or Designation	From	То	Length (Miles)	Work Description	Latest Project Phase Funded	Project Phase(s) Remaining Unfunded	Estimated Remaining Cost (Present-Day)
1	Orange Co.	North-South Rd. (Sunbridge Pkwy.)	Orange/Osceola Co. Line	Aeronautical Cir.		New Roadway		PE/ROW/CST	\$114,000,000
2	Oviedo	CR 419	Avenue B	Bishop Dr.	1.20	Widen to 4 Lanes - Phase 3	PD&E completed	PE/ROW/CST	\$16,000,000
3	Orange Co.	Boggy Creek Rd.	CR 530/Simpson Rd.	SR 417	1.50	Widen to 4 Lanes		ROW <u>CST</u> Total	\$5,600,000 <u>\$9,500,000</u> \$15,100,000
4	Osceola Co.	Neptune Rd.	Partin Settlement Rd.	US 192/441	3.96	Widen to 4 Lanes		CST	\$59,180,000
5	Orange Co.	CR 438A/Kennedy Blvd.	SR 434/Forest City Rd.	Wymore Rd.	1.80	Widen to 4 Lanes		ROW <u>CST</u> Total	\$12,000,000 <u>\$15,000,000</u> \$27,000,000
6 / 4374721	Kissimmee	Downtown Kissimmee Streetscape Phase 1	Broadway Ave. from Nep Sproule Ave. from Churc	<u>-</u>	0.42	Streetscape		PE/CST	\$3,708,000
4374721	Kissimmee	Downtown Kissimmee Streetscape - Phase 2	Dakin Ave Church S Monument Ave Churcl	•	0.15	Streetscape		PE/CST	\$2,200,000
4374721	Kissimmee	Downtown Kissimmee Streetscape - Phase 3	Stewart Ave Church Darlington Ave Churc		0.20	Streetscape		PE/CST	\$2,200,000
7 / 4412751	Orlando	Edgewater Dr. Streetscape	Lakeview St.	Par St.	1.50	Streetscape & bicycle & pedestrian improvements		PE CST	\$1,000,000 \$4,000,000
8	Winter Springs	Michael Blake Blvd.	SR 434			Intersection Improvements		PE/CST	\$608,000
9	Orlando	President Barack Obama Pkwy. Phase 2	Metrowest Blvd.	Raleigh St.	0.80	New 4-Lane Divided Roadway		PE <u>CST</u> Total	\$1,895,000 <u>\$12,286,000</u> \$14,181,000
10	Osceola Co.	CR 530/Simpson Rd.	US 192	Fortune Rd.	1.25	Widen to 4 Lanes		ROW/CST	\$14,700,000
	Osceola Co.	CR 530/Simpson Rd.	Hilliard Isle Rd.	Osceola Pkwy. (Myers Rd.)	1.40	Widen to 4 Lanes		PD&E/PE/ ROW/CST	\$750,000 (PD&E)
11	Orlando	Econlockhatchee Tr.	Dowden Rd.	Curry Ford Rd.		Widen to 4 Lanes		PE <u>CST</u> Total	\$1,250,000 <u>\$14,600,000</u> \$15,850,000
12	Orlando	Virginia Dr.	SR 527/Orange Ave.	US 17/92/Mills Ave.	0.50	Context Sensitive Improvements	Planning Study completed	PE/CST	to be determined
13	Orlando	Virginia Dr./Forest Ave./Corrine Dr.	US 17/92/Mills Ave.	Bennett Rd.	2.10	Context Sensitive Improvements	Planning Study underway	PE/CST	to be determined

May 2018 6

MetroPlan Orlando FY 2021/22 - 2039/40 Prioritized Project List Off-State Road System Projects

Candidates for Surface Transportation Program (SU) & Transportation Regional Incentive Program (TRIP) Funds

Project Priority #/ FDOT Work Program #	Project Jurisdiction(s)	Project Name or Designation	From	То	Length (Miles)	Work Description	Latest Project Phase Funded	Project Phase(s) Remaining Unfunded	Estimated Remaining Cost (Present-Day)
14	Osceola Co.	Shady Lane	Partin Settlement Rd.	US 192	0.55	Widen to 5 Lanes		ROW/CST	\$16,900,000
15	Oviedo	Mitchell Hammock Rd.	SR 426	Lockwood Blvd.	0.50	Intersection improvements		PE/ROW/CST	\$2,500,000
16	Orange Co.	Hamlin Rd. Extension	New Independence Pkwy.	Tiny Rd.		New 4-Lane Road		PE/ROW/CST	\$8,000,000
17	Lake Mary	Rinehart Rd.	W Lake Mary Blvd.	CR 46A	2.08	Widen to 6 Lanes		PE/CST	\$10,000,000
18	Orlando	Boggy Creek Rd.	SR 417	Jetport Dr.	6.90	Widen to 4 Lanes		ROW <u>PE/CST</u> Total	\$20,000,000 <u>\$42,700,000</u> \$62,700,000
19	Seminole Co.	CR 46A	Orange Blvd.	Cherry Laurel Dr.	1.07	Widen to 6 Lanes		PE/CST	\$10,000,000
20	Orlando	Robinson St.	Rosalind Ave.	Maguire Blvd.	1.89	Context Sensitive Improvements		PE/CST	\$1,000,000 (PE)
21	Orlando	President Barack Obama Pkwy. Phase 3	Raleigh St.	Old Winter Garden Rd.	1.10	New 4-Lane Divided Roadway		PE <u>CST</u> Total	\$2,606,000 <u>\$16,895,000</u> \$19,501,000
22	Orlando	Innovation Way North/ Dowden Rd. Extension	SR 417	SR 528 Interchange	3.20	New 4-Lane Roadway		CST	\$34,170,000
23	Seminole Co.	New Oxford Rd.	US 17/92 at Prairie Lake Dr.	SR 436 at Oxford Rd.	0.70	Reconstruction & Extension		PE/ROW/CST	\$11,814,218
24	Osceola Co.	CR 527/Orange Ave.	Osceola Pkwy.	Orange/Osceola Co. Line	0.54	Widen to 4 Lanes		PD&E/PE/ CST	\$500,000 (PD&E)
25	Osceola Co.	CR 534/Hickory Tree Rd.	Hunting Lodge Rd.	US 192	5.10	Widen to 4 Lanes		PD&E/PE/ ROW/CST	\$750,000 (PD&E)
26	Orange Co.	CR 527/Orange Ave.	Orange/Osceola Co. Line	Florida's Turnpike Bridge	0.69	Widen to 4 Lanes		PD&E/PE/ ROW/CST	\$400,000 (PD&E)
27 / 4318072	Seminole Co.	Goldsboro Community Gateway	SR 46	Persimmon Ave./8th St.	0.52	New Access Road into Goldsboro Community		ROW/CST	to be determined
28 / 4411491	Winter Garden	Dillard St.	SR 50	Plant St.	1.00	4 Lanes to 2 Lanes/ Bike Lane/Sidewalks, etc.	CST 2021/22	-	-
29	Kissimmee	Columbia Ave. Complete Streets	N. Hoagland Blvd.	Dyer Blvd.	0.55	Bicycle & Pedestrian Improvements		PE CST	\$39,572 \$221,603

MetroPlan Orlando FY 2021/22 - 2039/40 Prioritized Project List Off-State Road System Projects

Candidates for Surface Transportation Program (SU) & Transportation Regional Incentive Program (TRIP) Funds

Project Priority #/ FDOT Work Program #	Project Jurisdiction(s)	Project Name or Designation	From	То	Length (Miles)	Work Description	Latest Project Phase Funded	Project Phase(s) Remaining Unfunded	Estimated Remaining Cost (Present-Day)
30	Orlando	W. Gore St. Corridor Study	S. Rio Grande Ave.	Delaney Ave.	1.61	Road Diet/Complete Street Corridor Study		Planning Development	\$300,000

8

Transportation Systems Management & Operations Projects Candidates for Surface Transportation Program (SU) Funds

Project Priority #/ FDOT Work Program #	Jurisdiction	Project Name or Designation	From	То	Length (Miles)	Work Description	Latest Project Phase Funded	Project Phase(s) Remaining Unfunded	Estimated Remaining Cost (Present-Day)
Φ	Orange Co. Osceola Co. Seminole Co.	Traffic Signal Coordination	Regionwide			Coordinate traffic signal timing on various corridors	PE underway	CST	\$750,000
1	Orlando	CCTV Expansion Phase 1				Instal CCTV at 28 Intersections		CST	\$168,000
2 / 4412281	Seminole Co.	Airport Blvd.	W of US 17/92	E of US 17/92		Operational Improvements	CST 2019/20	-	_
3	Orlando	SR 50/Colonial Dr.	Primrose Ave.	Old Cheney Hwy.		Video Detection Upgrade - 1		CST	\$210,000
4/4374701	Osceola Co.	Osceola County ATMS Phase 4	throughout Osceola County			Expansion of ATMS	CST 2018/19		_
5 / 4412041	Osceola Co.	Poinciana Blvd.	at Siesta Lago Blvd.			Mast Arm Traffic Signal	CST 2018/19		_
6/4416161	Orange Co.	Orange County ATMS Phase 4	throughout Orange County			Expansion of ATMS	CST 2019/20		_
7 / 4412211	Seminole Co.	Seminole County ATMS	throughout Seminole County			Expansion of ATMS	CST 2018/19		_
8	Orlando	CCTV Replacement Phase 1				Replace CCTV at 15 Intersections		CST	\$60,000
9	Orlando	CCTV Expansion Phase 2				Instal CCTV at 31 Intersections		CST	\$194,000
10	Orlando	Kirkman Rd.	Conroy Rd.	Old Winter Garden Rd.		Replace Fiber Optic Cable		CST	\$70,000
11	Orlando	SR 50/Colonial Dr.	Pete Parish Blvd.	Springdale Dr.		Video Detection Upgrade - 3		CST	\$280,000
12	Orlando	CCTV Expansion Phase 3				Instal CCTV at 29 Intersections		CST	\$174,000
13	Orlando	Cyber Lock System				Install Cyber Locks in Traffic Signals & Communication Hub Cabinets		CST	\$122,800
14	Orlando	Hiawassee Rd.	Mardell Ct.	Kirkman Rd. & Metrowest Blvd		Replace Fiber Optic Cable		CST	\$100,000
15	Orlando	SR 50/Colonial Dr.	Paramore Ave.	Coy Dr.		Video Detection Upgrade - 2		CST	\$280,000
16	Osceola Co.	County Adaptive Travel Time System	Various Corridors			ITS Adaptive System Equipment		PE CST	\$100,000 \$1,000,000
17	Kissimmee	City of Kissimmee ATMS Phase 1				15 ATMS traffic signals		CST	\$2,000,000
18/4414001	Orange Co.	Sadler Rd.	at US 441			Improve intersection	CST 2018/19	_	_
19	Orange Co.	Texas Ave.	at Rio Grande Ave.			Improve intersection		CST	\$960,000

The traffic signal coordination project is a high-priority project that will need to be funded in the near future. The TAC recommended including this project at the top of the TSMO list without a priority number since this is an ongoing project from year to year.

May 2018 9

Transportation Systems Management & Operations Projects

Candidates for Surface Transportation Program (SU) Funds

Project Priority #/ FDOT Work Program #	Project Jurisdiction(s)	Project Name or Designation	From	То	Length (Miles)	Work Description	Latest Project Phase Funded	Project Phase(s) Remaining Unfunded	Estimated Remaining Cost (Present-Day)
20	Orange Co.	Woodbury Rd.	at Waterford Lakes Pkwy.			Improve intersection		PE CST	\$75,000 \$150,000
21	Orange Co.	Woodbury Rd.	at Golfway Blvd.			Improve intersection		PE CST	\$200,000 \$480,000
22	Orange Co.	Woodbury Rd.	at SR 50			Improve intersection		PE CST	\$150,000 \$360,000
23	Orange Co.	Sand Lake Rd.	at Sandpoint Blvd.			Improve intersection		PE	\$150,000
24/4414021	Orange Co.	Turkey Lake Rd.	at Vineland Rd.			Improve intersection	CST 2020/21	_	_
25	Seminole Co.	SR 436	at Montgomery Rd.			Exten EB dual left turn lanes		PE CST	\$100,000 \$400,000
26	Seminole Co.	Dike Rd.	at Lake Howell HS			Additional turn lanes		PE CST	\$100,000 \$400,000
27	Seminole Co.	SR 419	at US 17/92			Additional turn lanes		PE CST	\$150,000 \$650,000
28/4414901	Orange Co.	University Blvd.	at Dean Rd.			Improve intersection	CST 2021/22	_	_
29	Orange Co.	SR 438/Silver Star Rd.	at Hiawassee Rd.			Improve intersection		PE CST	\$250,000 to be determined
30	Orange Co.	SR 438/Silver Star Rd.	at Pine Hills Rd.			Improve intersection		PE CST	\$250,000 to be determined
31	Orlando	Fiber Optic Extension Dowden Rd.	at Narcoossee Rd.			Extend RCSS to Randal Park, SR 417, Innovation Way		CST	\$250,000
32	Kissimee	ATMS Phase 2				Expansion of ATMS		CST	\$1,800,000
33	Osceola Co.	Osceola Pkwy.	at US 441			Add lanes/Improve intersections		PE CST	\$134,600 \$1,650,000

May 2018 10

Transportation Systems Management & Operations Projects Candidates for Surface Transportation Program (SU) Funds

Project Priority #/ FDOT Work Program #	Project Jurisdiction(s)	Project Name or Designation	From	То	Length (Miles)	Work Description	Latest Project Phase Funded	Project Phase(s) Remaining Unfunded	Estimated Remaining Cost (Present-Day)
				Unranked New TSMO Pr	ojects				
	Orange Co.	Rouse Rd.	at University Blvd.			Improve intersection		PE CST	\$150,000 \$200,000
	Orange Co.	Town Center Blvd.	at Town Loop Blvd.			Improve intersection		PE CST	\$150,000 \$300,000
	Orange Co.	Winter Garden Vineland Rd.	at Lake Sheen Reserve Blvd.			Improve intersection		PE CST	\$180,000 \$320,000
	Orange Co.	Orange Ave.	at Sand Lake Rd.			Improve intersection		PE/CST	to be determined
	Orange Co.	Lakeview Rd.	at US 441			Improve intersection		PE/CST	to be determined
	Winter Park	Fairbanks Ave.	Harper St.	Ward Ave.		Extend Left Turn Lane		PE/CST	to be determined
	Casselberry	Casselton Rd.	at SR 436			Operational Improvements		PE CST	\$30,000 \$220,000
	Orlando	Pedestrian Traffic Signals	throughout City of Orlando			ADA Traffic Signal System		PE/CST	to be determined
	Casselberry	Carmel Cir.	at SR 436			Operational Improvements		PE CST	\$30,000 \$220,000
	Orlando	CCTV Replacement Phase 2				Replace CCTV at 15 Intersections		CST	\$92,100
	Orlando	CCTV Replacement Phase 3				Replace CCTV at 15 Intersections		CST	\$92,100
	Osceola Co.	Pleasant Hill Rd.	Eagle Lake Rd./Oak Point Blvd.			Mast Arm Traffic Signal		CST	\$340,232
	Osceola Co.	Osceola Pkwy.	Coralwood Cir./Plumwood Cir.			Mast Arm Traffic Signal		CST	\$358,567
	Osceola Co.	Thacker Ave.	East-West Loop Driveways			Mast Arm Traffic Signal		CST	\$364,005
	Osceola Co.	Simpson Rd.	Royal Palm Dr.			Improve intersection		PE CST	\$55,155 \$510,000
	Orlando	SR 436	Frontage Rd./TG Lee Blvd.			Replace Fiber Optic Cable		CST	\$100,000
	Orlando	Dowden Rd.	Lake District Ln./ Randal Park Blvd.			Install Fiber Optic Cable		PE CST	\$25,000 \$200,000
	Orange Co.	Curry Ford Rd.	at Econlockhatchee Tr.			Improve intersection		PE CST	to be determined
	Orange Co.	Tiny Rd.	at Tilden Rd.			Additional turn lanes		PE CST	\$375,000 \$1,550,000

Transportation Systems Management & Operations Projects

Candidates for Surface Transportation Program (SU) Funds

Project Priority #/ FDOT Work Program #	Project Jurisdiction(s)	Project Name or Designation	From	То	Length (Miles)	Work Description	Latest Project Phase Funded	Project Phase(s) Remaining Unfunded	Estimated Remaining Cost (Present-Day)		
	Unranked New TSMO Projects										
	Orange Co.	Wyndham Lakes Blvd.	at Atherton Dr.			Improve Roundabout		PE CST	\$50,000 \$110,000		
	Seminole Co.	LaserLux G7 Retroreflectometer				Mobile Devise to Evaluate Pavement Reflectivity		Purchase	\$83,200		

May 2018 12

Bicycle and Pedestrian Projects

Candidates for Surface Transportation Program (SU) & Transportation Alternative (TALU) Funds

Project Priority #/ FDOT Work Program #	Project Type	Project Sponsor	Project Name or Designation	From	То	Length (Miles)	Work Description	Latest Project Phase Funded	Project Phase(s) Remaining Unfunded	Estimated Remaining Cost (Present-Day)
Projects to close gaps in the Coast-to-Coast Trail										
•	RST	Orange Co.	Pine Hills Trail Phase 3	Clarcona-Ocoee Rd.	Orange/Seminole Co. Line	3.00	Shared Use Path		PE/ROW/CST	\$9,948,000
①	RST	Orange Co.	Clarcona-Ocoee Trail	Pine Hills Trail	Hiawassee Rd.	1.50	Shared Use Path	Partial CST 2020/21	PE/ROW/CST	\$4,371,600
				Sc	hool Mobility Projects 2					
1	Schl. Mobil.	Osceola Co.	Buenaventura Blvd. Safe Routes to School	Sidewalks along north side of Buenaventura Blvd.			Sidewalk		PE/CST	\$244,448
2	Schl. Mobil.	Maitland	Tuscarora Tr.	Temple Tr.	Brookside Rd.	0.60	Sidewalk		CST	\$197,500
				Regionally Significant T	rail & Pedestrian & Bicycle M	obility Pro	jects			
1a	RST	Orange Co.	Shingle Creek Trail Phase 3c	Town Loop Blvd.	Taft-Vineland Rd.		Shared Use Path		PE/CST	\$4,000,000
1b	RST	Osceola Co.	Shingle Creek Trail Phase 2a South	Lancaster Loop			Shared Use Path	PE 2016/17	ROW/CST	\$3,300,000
			Shingle Creek Trail Phase 2b South	Yates Connector			Shared Use Path	PE 2016/17	ROW/CST	\$7,800,000
			Shingle Creek Trail Phase 2c North	Osceola Pkwy.			Shared Use Path	PE 2016/17	ROW/CST	\$8,000,000
			Shingle Creek Trail Phase 2d North	Bridge over Osceola Pkwy.			Shared Use Path	PE 2016/17	ROW/CST	\$10,500,000
1c	RST	Orange Co.	Shingle Creek Trail Phase 3b	Orange/Osceola Co. Line	Town Loop Blvd.	2.00	Shared Use Path	PE completed	ROW/CST	\$4,000,000
2/4309132	RST	Sanford	Riverwalk Phase 3	French Ave.	C-15/Monroe Rd.	2.35	Shared Use Path	CST 2018/19	_	_
3 / 4379321	P&B Mobil.	Kissimmee	Central Ave. Bike & Ped Project	Martin Luther King Blvd.	Donegan Ave.	1.50	Complete Streets Project	Study 2015/16	PE/CST	\$3,000,000
4	RST	Orange Co.	Little Econ Trail Phase 3	Forsyth Rd.	SR 436	1.07	Shared Use Path with overpass at SR 436		PE/CST	\$5,175,000

The Pine Hills Trail Phase 3 and Clarcona-Ocoee Trail projects will help close the gaps in the Coast-to-Coast Trail system within the MetroPlan Orlando area. As a result, MetroPlan Orlando considers these to be high-priority projects, and has placed these projects at the top of the bicycle & pedestrian section of the PPL without priority numbers, since they are candidates for special funding that could become available and will not be competing for SU funds with the other projects on the list.

July 2017 13

② MetroPlan Orlando's policy for School Mobility projects is that 20% of the share of Surface Transportation Program (SU) funds for bicycle & pedestrian projects and Transportation Alternative (TALU) funds be set aside each year for these projects. The TAC has recommended that the School Mobility projects be ranked separately since there is a specific federal funding category for these projects. The statewide and district-wide TALU funds are directed toward regionally significant trail projects.

Bicycle and Pedestrian Projects

Candidates for Surface Transportation Program (SU) & Transportation Alternative (TALU) Funds

Project Priority #/ FDOT Work Program #	Project Type	Project Sponsor	Project Name or Designation	From	То	Length (Miles)	Work Description	Latest Project Phase Funded	Project Phase(s) Remaining Unfunded	Estimated Remaining Cost (Present-Day)
5 / 4388281	P&B Mobil.	Oviedo	Pine Ave. Sidewalks			0.60	Sidewalks connecting streets & Cross Seminole Trail		PE/CST	\$308,466
6	P&B Mobil.	Orange Co.	Orange Blossom Trail Pedestrian Enhancement Phase 2b	Church St.	SR 50	0.90	Upgrade sidewalks; remove impediments; correct ADA violations		PE/CST	\$2,500,000
7	P&B Mobil.	Winter Springs	Town Center Sidewalks			0.93	Connector paths & sidewalks along various streets in Winter Springs Town Center		PE/CST	\$292,363
8	P&B Mobil.	Casselberry	US 17/92 to Sunset Connector			0.20	Shared Use Path	PE 2016/17 (local)	CST	\$300,000
9	P&B Mobil.	Winter Springs	North Village Connectivity			1.40	Sidewalks along various streets in Winter Springs		PE/CST	\$296,204
10	P&B Mobil.	Casselberry	Southcot Dr. Sidewalk	Sunset Dr.	Triplet Lake Dr.	0.25	Sidewalk & shared lane markings	PE 2016/17 (local)	CST	\$300,000
11	P&B Mobil.	Oviedo	Lake Jessup Ave. Sidewalks	Mitchell Hammock Rd.	Artesia St.	2.00	Sidewalks		PE/CST	\$193,000
12	P&B Mobil.	Kissimmee	Downtown Kissimmee Path Connector	US 192	Martin Luther King Blvd.	0.45	Shared Use Path		PE/CST	\$147,500
13 / 4411631	P&B Mobil.	Orlando	Downtown Orlando Bicycle Study	Community Redevelopment Area of Downtown Orlando			Planning Study for bicyclist accommodation		Study	\$200,000
14	P&B Mobil.	St. Cloud	St. Cloud Sidewalks	along Delaware Ave., Vermont Ave. & Columbia Ave.		1.45	Sidewalks		PE/CST	\$294,073
15	P&B Mobil.	Longwood	Longwood East Pedestrian Corridors Segments 2, 3 & 4	on Church Ave. & Grant St.		1.20	Widen substandard sidewalks		PE/CST	\$380,000
16	P&B Mobil.	Longwood	Longwood South Pedestrian Corridors Segments 1 & 4	on Church Ave. & Warren Ave.		1.00	Widen substandard sidewalks		PE/CST	\$270,000
17	P&B Mobil.	Orlando	Orlando Southeast Trail	Medical City Area		1.40	Shared Use Path		PE/CST	\$3,000,000

July 2017 14

Bicycle and Pedestrian Projects

Candidates for Surface Transportation Program (SU) & Transportation Alternative (TALU) Funds

Project Priority #/ FDOT Work Program #	Project Type	Project Sponsor	Project Name or Designation	From	То	Length (Miles)	Work Description	Latest Project Phase Funded	Project Phase(s) Remaining Unfunded	Estimated Remaining Cost (Present-Day)
18	RST	Orange Co.	West Orange Trail Phase 4	Rock Springs Rd./ Welch Rd. Intersection	Kelly Park & Wekiva Springs State Park	6.80	Shared Use Path		PE/CST	\$4,000,000
19 / 4390751	P&B Mobil.	Casselberry	Sunset Dr. Livable Streets Improvement	Button Rd.	Oxford Rd.	1.10	Widen substandard sidewalk & add shared lane markings	CST 2020/21	_	_
20	RST	Seminole Co.	Lake Monroe Loop	along Mellonville	Ave. & Celery Rd.	3.60	Shared Use Path		PE/CST	\$3,000,000
21 / 4373411	P&B Mobil.	Orlando	Shingle Creek Trail Connector		Blvd. & Kirkman Rd. Rd. resurfacing project)	0.74	Shared Use Path	CST 2020/21	_	_
22 / 4379331	P&B Mobil.	Longwood	Cross Seminole Trail Connector	along Grant St. from Timocuan Way to Church Ave. & along Church Ave. to SR 427		1.68	Shared Use Path & Shared Lane Markings	CST 2018/19	-	_
23	P&B Mobil.	Kissimmee	Emory Canal Trail South	John Young Pkwy.	Shingle Creek Trail	0.40	Shared Use Path		PE/CST	\$200,000
24	P&B Mobil.	St. Cloud	17th St.	Canoe Creek Rd.	Missouri Ave.	0.20	Sidewalk		PE/CST	\$62,694
25	P&B Mobil.	Casselberry	Quail Pond Circle Connectivity	· ·	petween Sunset Drive & Lake rd Park		Shared Use Path	PE 2016/17 (local)	CST	\$287,000
26 / 4390691	P&B Mobil.	Kissimmee	Emory Canal Trail North	Mabbette St. US 192	John Young Pkwy. Mabbette St.	1.89	Shared Use Path Bicycle Boulevard	CST 2018/19	_	_
27	RST	Osceola Co.	Kissimmee-St. Cloud Connector		I from Neptune Rd. e Shore Blvd.	1.39	Shared Use Path	PE 2018/19	CST	\$703,570
28 / 4390661	RST	Orlando	Fill Gaps in Orlando Urban Trail		from Magnolia Ave. to Park Lake St. at Orange Ave. & from South St. to Orlando Health SunRail stop		Shared Use Path	CST 2020/21	_	_
29	P&B Mobil.	Orlando	Citywide Pedestrian Safety Crossing Improvements	High-Emphasis Crosswalks along S. Orange Ave. & Michigan St.			Crosswalks		PE/CST	\$300,000
30 / 4390841	P&B Mobil.	Kissimmee	Toho-Valencia Trail Phase 2	on US 192 from Mill Slough to Valencia Community College			Shared Use Path	CST 2020/21	_	_
31	P&B Mobil.	Longwood	Longwood South Pedestrian Corridors Segment 3		Rangeline Rd. from o E.E. Williamson Rd.	1.00	Widen substandard sidewalks		PE/CST	\$220,000

15

Bicycle and Pedestrian Projects

Candidates for Surface Transportation Program (SU) & Transportation Alternative (TALU) Funds

Project Priority #/ FDOT Work Program #	Project Type	Project Sponsor	Project Name or Designation	From	То	Length (Miles)	Work Description	Latest Project Phase Funded	Project Phase(s) Remaining Unfunded	Estimated Remaining Cost (Present-Day)
32	RST	Osceola Co.	Fortune/Lakeshore Trail		eshore Blvd. from US 192 to		Shared Use Path	PE 2015/16	CST	\$2,808,000
33	RST	Orange Co.	Pine Hills Trail Phase 2	Silver Star Rd.	Clarcona-Ocoee Rd.		Shared Use Path		PE/CST	\$1,591,942
34 / 4412301	RST	Orlando	East/West Trail Connector	Bruton Blvd.	Inglewood Elementary		Shared Use Path		PE/CST	\$2,500,000
35	P&B Mobil.	Osceola Co.	Buenaventura Blvd.	S of Osceola Pkwy.	S of Trotter Cir. North/ Florida Pkwy. North	0.72	Bicycle & Pedestrian Improvements	PE underway	CST	\$1,950,000
36	P&B Mobil.	Seminole Co.	Cross Seminole Trail Overpass Pedestrian Connections	at US 17/92			Staircases & Sidewalk		CST	\$200,000
37	P&B Mobil.	Winter Park	Church Trail	Lakemont Ave.	Perth Ln.	0.24	Shared Use Path		CST	\$92,423
38 / 4412741	RST	Orange Co.	Lake Apopka Connector Trail	Lake Apopka Loop Trail	West Orange Trail	4.80	Shared Use Path		PE CST	\$509,666 \$2,548,332
39 / 4412021	P&B Mobil.	Orlando	SW Orlando Bicycle/Pedestrian Study	SR 408	Sand Lake Rd.		Improve Safety & Multimodal Connectivity		Planning Development	\$300,000
40	P&B Mobil.	Casselberry	Central Casselberry Connectivity Improvements	Hibiscus Rd at SR 436	Marigold Rd. at S. Winter Park Dr.	1.02	Shared Use Path		CST	\$1,536,800
41	P&B Mobil.	Kissimmee	Carroll St. Bicycle/Pedestrian Improvement Plan	Donegan Ave.	Thacker Ave.	1.50	Shared Use Path		PE CST	\$76,853 \$384,265
42	P&B Mobil.	Alt. Springs	Altamonte Springs East-West Trail Connector	Seminole Wekiva Trail at Sanlando Park	Altamonte Springs SunRail Station	3.10	Shared Use Path		CST	\$4,000,000
43	P&B Mobil.	Kissimmee	Toho Valencia Trail Bridge	US 192	South side of US 192	0.13	Shared Use Path Bridge		PE	\$290,190
44	RST	Orange Co.	Horizons West Trail	Horizons West Regional Park/Tiny Rd.	West Orange Park/ Windermere Rd.	7.44	Shared Use Path		PE	\$1,142,627
45	P&B Mobil.	Orlando	Bike Share	International Dr.	Downtown Orlando		Expand Existing Bike Share System		CST	\$1,500,000
46	P&B Mobil.	Osceola Co.	NeoCity Trail Loop	Neptune Rd.	US 192	3.80	Shared Use Path/Sidewalk		CST	\$1,187,300

Bicycle and Pedestrian Projects

Candidates for Surface Transportation Program (SU) & Transportation Alternative (TALU) Funds

Project Priority #/ FDOT Work Program #	Project Type	Project Sponsor	Project Name or Designation	From	То	Length (Miles)	Work Description	Latest Project Phase Funded	Project Phase(s) Remaining Unfunded	Estimated Remaining Cost (Present-Day)
				Unranked E	Bicycle and Pedestrian Projec	ets				
0	P&B Mobil.	Orlando	I-4 Pedestrian Bridge	New Hampshire St.	Ivanhoe Blvd.	0.30	Pedestrian Bridge across		PE/CST	To be
			& Ivanhoe Gateway				Lake Ivanhoe next to I-4			determined

① The I-4 pedestrian bridge project is unranked since the City of Orlando is requesting funding for the project other than SU funds.

July 2017 17

MetroPlan Orlando FY 2022/23 - 2039/40 Prioritized Project List Transit Projects

Candidates for Surface Transportation Program (SU) Funds

Project Priority #/ FDOT Work		Estimated Remaining Cost		Responsible	Consistent with Transit Development		
Program #	Project Description	(Present-Day)	Funding Sources	Agency	Plan?	DDR Eligible?	Comments
			Category A:	Premium Transit I	Projects		
1 / 4292152	SunRail Phase 3 Project Development Design Construction	TBD TBD \$225,000,000	FTA/FDOT/Local	FDOT	Yes	Yes	Rail connection from the SunRail Main Line south of the Sand Lake Road station to OIA. PD&E study nearing completion.
2 / 4292151	OIA Bus Rapid Transit ① Project Development Design Construction	\$3,000,000 \$24,000,000 \$200,000,000	FTA/FDOT/Local	LYNX/Orange Co.	Yes	TBD	BRT from Orlando International Airport to the Convention Center. Locally Preferred Alternative (LPA) awaiting approval by MetroPlan Orlando Board.
3 / 4069302	US 192 Bus Rapid Transit Design Construction	\$15,600,000 \$120,000,000	FTA/FDOT/Local	LYNX/Osceola	Yes	Yes	BRT on US 192 from US 27 to US 441. Project development funded in FY 2017/18.
4	SR 50 Bus Rapid Transit Project Development Phase Design Construction	\$540,000 \$4,320,000 \$36,000,000	FTA, FDOT, LF	LYNX	Yes	Yes	BRT on SR 50 from Powers Drive to Goldenrod Rd & Express Bus system from Downtown Orlando to UCF. Alternative Analysis with a selected LPA was adopted in March 2015.
5	Downtown Orlando Bus Rapid Transit Project Development Phase Design Construction	\$480,000 \$3,520,000 \$32,000,000	FTA/FDOT/Local	LYNX	Yes	Yes	North/South expansion of the LYMMO system in downtown Orlando. LPA adopted in 2012.
6	ITS Enhanced Transit © Capital & Operations	TBD	FDOT/Local/Private	Altamonte Springs Casselberry Longwood Maitland	Yes	TBD	Capital & operation of expansion of ITS enhanced transit service within the 4-city service area.
		Cat	egory B: Projects Requ	iiring Transit Plann	ing/Feasibility Studie		
1	SR 436 Corridor Premium Transit/Complete Streets Feasibility Study	\$1,250,000	FDOT/Local	LYNX/FDOT	Yes	TBD	Feasibility study of potential forms of mobility (ie. BRT, LRT, etc.) in the SR 436 corridor from SR 434 to Orlando International Airport. Study to be completed in 2018
2	Innovation Way Corridor Feasibility Study	TBD	FDOT/FTA/Local/Private	FDOT	Yes	TBD	Corridor Study of the proposed leg of an enhanced transit system from International Drive to the Innovation Way/Lake Nona/Medical City/Osceola Co. NE District corridor.15.

Note: The transit projects in the new PPL have been divided into four categories and ranked separately based on their status. The 13 prioritized transit projects are in Categories A through C, with those projects in Category A being premium transit projects eligible for DDR operating funds. The ongoing federal formula transit projects are in Category D and are unranked.

① The Locally Preferred Alternative (LPA) for the OIA Bus Rapid Transit project has not been adopted.

② Planning studies for the ITS Enhanced Transit project were completed in previous years. This project is included under Category A as a premium transit project pending further clarification by the sponsoring municipalities on the specific operational characteristics of the project.

Transit Projects

		1			T	ı	T 1
Project Priority #/ FDOT Work Program #	Project Description	Estimated Remaining Cost (Present-Day)	Funding Sources	Responsible Agency	Consistent with Transit Development Plan?	DDR Eligible?	Comments
3	I-Drive Area Fixed Transit Circulator System Study	TBD	FTA/Local/ Private	Orange Co.	Yes	TBD	Study starting in 2018 to evaluate potential technologies that can be utilized in implementing a circulator transportation system in the vicinity of the Orange Co. Convention Center.
4	International Drive Area Intermodal Station	\$15,000,000	FTA/FDOT/Local	Orange Co.	Yes	No	Design and construction of an intermodal station at International Drive and Canadian Court on property owned by Orange Co.
			Category C: Enhand	cements to Existi	ng LYNX System		
1	Kissimmee Transit Circulator Capital Cost	TBD	FDOT/Local	Kissimmee	Yes	No	Local bus circulator connecting major employment centers to Downtown Kissimmee and SunRail.
2	Bus Expansion Operational COA Enhancements	\$51,500,000	FTA/FDOT/Local	LYNX	Yes	No	Capital funds for additional vehicles to improve fixed route transit services as determined by the LYNX Comprehensive Operational Analysis.
3	Corridor Express Service	\$1,600,000	FTA/FDOT/Local	LYNX	Yes	No	Expanded bus service along major corridors in the region. The corridors to be determined by LYNX Comprehensive Operations Analysis.
			ategory D: Unranked Fe	ederal Formula Fu	Inded Transit Projects		
	Operating Assistance	\$1,000,000 \$478,000 \$9,038,000 \$127,300,000	FTA Sec.5307 DU Sec. 5311 DS/Local/OSR	LYNX	Yes	No	Fixed Route operating and ADA cost. Includes SunRail feeder service.
	Capital Cost of Contracting	\$2,000,000	FTA Sec. 5307	LYNX	Yes	No	Federal assistance for the capital costs of contracting with private providers for demand-response and PickUpLine service.
	Seniors/Individuals with Disabilities Program	\$1,500,000 \$500,000	FTA Sec. 5310 FDOT/Local	LYNX	Yes	No	Enhanced mobility projects for the special needs of transit dependent populations beyond traditional public transportation and ADA complementary paratransit services.
	Purchase Transit Coaches	\$11,992,000 \$6,538,000 \$4,366,000	FTA Sec. 5307/5339 XU/Local	LYNX	Yes	No	New buses for replacement of retired buses and service expansion. Includes 60-foot buses.
	Purchase Commuter Vans	\$1,068,000 \$267,000	FTA Sec. 5307/5339 Local	LYNX	Yes	No	New vans for replacement of retired vans and service expansion.
	Facility Improvements/Equipment	\$2,000,000 \$500,000	FTA/Local	LYNX	Yes	No	Capital expenditures for upgrades to operating and administrative facilities. This includes the cost of depreciation of vehicles and maintenance facilities provided by private contractors for public transportation service during the contract period.

19

Transit Projects Candidates for Surface Transportation Program (SU) Funds

Project Priority #/ FDOT Work Program #	Project Description	Estimated Remaining Cost (Present-Day)	Funding Sources	Responsible Agency	Consistent with Transit Development Plan?	DDR Eligible?	Comments
	Associated Capital Maintenance	\$13,000,000	FTA, FDOT, Local	LYNX	Yes	No	Associated support equipment needed to service and maintain the bus
	and Support Equipment	\$3,250,000					fleet.
	Passenger Amenities	\$2,000,000	FTA/Local/Private	LYNX	Yes	No	Shelters, signs, benches, trash receptacles and kiosks throughout the region.
	SunRail Essential Buses (27)	\$11,039,000	FTA/FDOT/Local	LYNX	Yes	No	Commuter buses essential to support access to SunRail (within 3 miles of SunRail stations). These are replacement buses needed beyond what will be funded by SunRail.
	Marketing & Consumer Information	\$500,000	FTA Sec. 5307 Local/Private	LYNX	Yes	No	Expanded customer information and marketing of transit services.
	Intelligent Transportation Systems/Customer Information Systems/Travel Planning	\$3,250,000	FTA/FDOT/Local/Private	LYNX	Yes	No	Continued implementation of capital equipment and software to support and implement new ITS initiatives.
	Transit Centers/Super Stops	\$1,650,000 \$413,000	FTA 5307/5339 FDOT, LF	LYNX	Yes	No	Facilities to accommodate cross town bus routes and connection points for local and regional service.
	Third Operating Base Design, Construction, & Equipment Phases	\$12,000,000 \$3,000,000	FTA Sec. 5339 Local	LYNX	Yes	No	Costs related to construction of satellite operating and maintenance base in the southern part of LYNX's service area.
	Fourth Operating Base Design, Construction, & Equipment Phases	\$12,000,000 \$3,000,000	FTA Sec. 5339 Local	LYNX	Yes	No	Costs related to construction of satellite operating and maintenance base in the northern part of LYNX's service area.
	Livable/Sustainable Development Support	\$500,000	FTA Sec. 5309	LYNX	Yes	No	Facility and customer enhancements and innovative services customized to address activity center needs. Projects to be determined.



FDOT District Five - Orlando and Oviedo Operations 420 West Landstreet Road, Orlando, 32824 2400 Camp Road, Oviedo, 32765 Orlando: 321-319-8100 Oviedo: 407-278-2800

Outside Consultant
In-House Construction
Maintenance

Project Status Report as of April 19, 2018

		ORANG	E				
		er Avenue) from North of Le	e Vista Bouleva	rd to Conway Road			
IN#	239266-3-52-01, 239266-4-52-01						
CONTRACT#	T5521						
		Convention					
PROJECT DESC	CRIPTION: Widen Hoffner Avenue from	two to four lanes, with bike lane	s and sidewalk				
					TIME	COST	
CONTRACTOR:	Prince Contracting LLC	LET DATE:	3/25/2015	ORIGINAL:	1,300	\$37,089,690.00	
ED. AID #:	N/A	NTP:	6/10/2015	CURRENT:	1,417	\$37,704,577.55	
UND TYPE	Construction	TIME BEGAN:	8/10/2015	ELAPSED:	980	\$34,153,249.60	
		WORK BEGAN:	8/10/2015	% ORIGINAL:	75.38%	92.08%	
		EST. COMPLETION:	Summer 2019	% TO DATE:	69.16%	90.58%	
	CONTACT			PHONE		EMAIL	
ROJECT ADMI	CONTACT	Dan Barbato	O. EG1 E70 4E	600 C: 561-719-9885	dh a rh a ta @t	argetengineering.com	
DOT PROJECT		Trevor Williams	O: 407-482-78			ms@dot.state.fl.us	
	PROJECT MANAGER:	Thomas F. Hill		31 C: 407-702-8579		contracting.com	
ONTINACTOR	T ROJECT MANAGER.	THOHAST.THIII	0. 401-314 23	31 0. 401-102-0313	<u>urnii(a;priirice</u>	contracting.com	
		ORANG	F.				
	SR 4	23 (John Young Parkway) fr		ader Road			
IN#	239496-3-52-01	· · · · · · · · · · · · · · · · · · ·					
ONTRACT#	T5538						
		Convention					
ROJECT DESC	CRIPTION: Widen SR 423 (John Young	Parkway) from four to six lanes	from SR 50 to SI	hader Road.			
					TIME	COST	
ONTRACTOR:	Southland Construction Inc.	LET DATE:	8/30/2017	ORIGINAL:	765	\$27,752,000.00	
ED. AID #:	8785019U	NTP:	11/07/2017	CURRENT:	765	\$27,752,000.00	
UND TYPE	Conventional	TIME BEGAN:	1/7/2017	ELAPSED:	93	\$4,098,170.65	
		WORK BEGAN:	1/7/2017	% ORIGINAL:	12.16%	14.77%	
		EST. COMPLETION:	Spring 2020	% TO DATE:	12.16%	14.77%	
	CONTACT			DUONE		FRANI	
DO IECT ADMI	CONTACT	Mike Wilson	0: 407 466 96	PHONE	miko wiloon/	EMAIL	
PROJECT ADMI				29 C: 407-832-1694	mike.wilson@kisingercampo.com carlton.daley@dot.state.fl.us		
	S PROJECT MANAGER:	Carlton Daley Jomo K. Forbes			JomoF@southlandconstruction.com		
ONTRACTORS	S PROJECT MANAGER:	Joino K. Forbes	O: 407-009-90	344 C: 407-496-4274	JOHIOF (@SO	<u>umandconstruction.com</u>	
		ORANG	E				
	SR 50 (Colonial D	rive) from SR 429 (Western		t of the West Oaks M	all		
IN#	239535-3-52-01	inter irom on 420 (ir cotom	Bentway, to Euc	to the frest oaks in	IWIII		
CONTRACT#	T5313						
JOHN HOLD III	10010	Convention	nal				
PROJECT DESC	CRIPTION: This project consists of widen			d the addition of bike lar	nes sidewalks	and drainage	
mprovements.					,		
					TIME	COST	
ONTRACTOR:	Lane Construction Corporation	LET DATE:	12/03/2014	ORIGINAL:	643	\$37,587,579.02	
ED. AID #:	3003056P	NTP:	2/10/2015	CURRENT:	1,079	\$42,615,756.66	
UND TYPE	Conventional	TIME BEGAN:	5/11/2015	ELAPSED:	1,071	\$42,101,293.76	
		WORK BEGAN:	5/11/2015	% ORIGINAL:	166.56%	112.01%	
		EST. COMPLETION:	Spring 2018	% TO DATE:	99.26%	98.79%	
	CONTACT	lo -: ::	0 12= 1 ::	PHONE		EMAIL	
ROJECT ADMI		Greg Shelton	C: 407-948-90			cdmsmith.com	
DOT PROJECT		Carlton Daley		29 C: 407-832-1694		y@dot.state.fl.us	
CONTRACTOR'S	S PROJECT MANAGER:	Randy Gore	O: 407-654-73	90 C: 407-832-0459	rgore@laneconstruct.com		

	ORANGE					
SR 482 (Sand Lake Road) from West of International Drive to East of Florida's Turnpike						
FIN#	407143-4-52-01, 407143-5-52-01, 407143-6-62-01					
CONTRACT#	T5552					
Conventional						

PROJECT DESCRIPTION: Widen and reconstruct Sand Lake Boulevard from west of International Drive to east of Florida's Turnpike, including International Drive from Jamaican Court to North of Sand Lake Road

					TIME	COST
CONTRACTOR:	Prince Contracting LLC	LET DATE:	6/08/2016	ORIGINAL:	1,050	\$75,824,482.00
FED. AID #:	MULT009R	NTP:	8/18/2016	CURRENT:	1,107	\$76,383,572.00
FUND TYPE	Conventional Pay Item	TIME BEGAN:	10/14/2016	ELAPSED:	549	\$34,502,057.08
		WORK BEGAN:	10/14/2016	% ORIGINAL:	52.29%	45.50%
		EST. COMPLETION:	Late 2019	% TO DATE:	49.59%	45.17%

CONTACT	PHONE	EMAIL	
PROJECT ADMINISTRATOR	Robert Murphy	O: 407-875-8900 C: 813-918-6390	rpmurphy@transystems.com
FDOT PROJECT MANAGER	Trevor Williams	O: 321-319-8138 C: 407-625-4360	trevor.williams@dot.state.fl.us
CONTRACTOR'S PROJECT MANAGER:	Neil Parekh	O: 407-737-6741 C: 305-753-8621	nparekh@princecontracting.com

	OSCEOLA						
	SR 500 (US 192) from Aeronautical Drive to Budinger Avenue						
FIN#	239682-1-52-01						
CONTRACT#	CONTRACT# T5530						
	Conventional						

PROJECT DESCRIPTION: Widening U.S. 192 from four to six lanes. Additional improvements include milling and resurfacing, drainage improvements, removal and replacement of an existing bridge on S.R. 500 over the St. Cloud canal.

					TIME	COST
CONTRACTOR:	JR Davis Construction	LET DATE:	6/24/2015	ORIGINAL:	1,100	\$37,673,820.99
FED. AID #:	N/A	NTP:	8/31/2015	CURRENT:	1,302	\$38,253,278.09
FUND TYPE	Conventional Pay Item	TIME BEGAN:	3/31/2016	ELAPSED:	747	\$23,857,967.75
		WORK BEGAN:	3/31/2016	% ORIGINAL:	67.91%	63.33%
		EST COMPLETION:	Summer 2020	% TO DATE:	57 37%	62 37%

CONTACT		PHONE	EMAIL
PROJECT ADMINISTRATOR	Jignesh Vyas	C: 407-406-0300	jvyas@saiengr.com
FDOT PROJECT MANAGER	Ray Gopal	O: 321-319-8133 C: 321-229-8213	uvendra.gopal@dot.state.fl.us
CONTRACTOR'S PROJECT MANAGER:	Bruce Baker	C: 407-572-3881	bruce.baker@jr-davis.com

OSCEOLA SR 423/SR 600 (John Young Parkway) from Portage Street to Vine Street FIN # 418403-2-52-01 CONTRACT # T5506 Conventional

PROJECT DESCRIPTION: Pavement widening, median access changes, drainage improvements, curb and gutter, sidewalk, milling and resurfacing, pavement markings and signing, signalization, and water and sanitary sewer construction.

					TIME	COST
CONTRACTOR:	Masci Construction	LET DATE:	6/17/2015	ORIGINAL:	800	\$12,348,616.43
FED. AID #:	N/A	NTP:	8/17/2015	CURRENT:	923	\$13,264,770.12
FUND TYPE	Conventional Pay Item	TIME BEGAN:	11/16/2015	ELAPSED:	883	\$10,233,066.91
		WORK BEGAN:	11/16/2015	% ORIGINAL:	110.38%	82.87%
		EST. COMPLETION:	Summer 2018	% TO DATE:	95.67%	77.14%

CONTACT		PHONE	EMAIL	
PROJECT ADMINISTRATOR	Kris Morgan	C: 813-614-3776	kris.morgan@jacobs.com	
FDOT PROJECT MANAGER	Ryan Flipse	O: 321-319-8134 C: 407-625-0342	ryan.flipse@dot.state.fl.us	
CONTRACTOR'S PROJECT MANAGER:	Michael Anderson	O: 386-322-4500	michaelanderson@mascigc.com	



		OSCEOL	Α			
	SR 15 (US 441) from East of th			North of Tyson Cree	ek Bridge	
FIN#	434406-1-52-01			·	Ť	
CONTRACT#	E5Y74					
		Construction Lu	ımp Sum			
PROJECT DESCI	RIPTION: Mill and resurfacing 16.9 miles of US 4	141 from east of the brid	ge over Florida	's Turnpike to north of	he Tyson Cree	k Bridge. Other
	ide widening to create a turn lane for Canoe Cree		-	•	•	•
					TIME	COST
CONTRACTOR:	Hubbard Construction Co.	.ET DATE:	2/06/2018	ORIGINAL:	330	\$8,870,872.73
FED. AID #:	N/A N	NTP:	4/04/2018	CURRENT:	330	\$8,870,872.73
FUND TYPE	Lump Sum T	TME BEGAN:	4/9/2018	ELAPSED:	6	\$447,773.51
	V	VORK BEGAN:	4/9/2018	% ORIGINAL:	1.82%	5.05%
	E	ST. COMPLETION:	Early 2019	% TO DATE:	1.82%	5.05%
	CONTACT			PHONE	EMAIL	
PROJECT ADMIN	IISTRATOR	lerb Potter	C: 863-258-6	C: 863-258-6540		aptiveCE.com
FDOT PROJECT	MANAGER F	Ryan Flipse	O: 321-319-8	: 321-319-8134 <u>ryan.flipse@dot.state.fl.us</u>		<u>Odot.state.fl.us</u>
CONTRACTOR'S	PROJECT MANAGER: J	avier Saldana	C: 407-280-5	357	javier.saldana@hubbard.com	

	SEMINOLE						
	Widening US 17/92 from Shepard Road to Lake Mary Boulevard						
FIN#	240196-1-52-01						
CONTRACT#	T5557						
	Conventional						

PROJECT DESCRIPTION: Reconstruct US 17/92 from Shepard Road to Lake Mary Boulevard from a rural four-lane roadway to an urban six-lane roadway. This contract includes construction of a new bridge to replace the existing box culvert at Soldiers Creek.

					TIME	COST
CONTRACTOR:	Bergeron Land Development	LET DATE:	12/09/2015	ORIGINAL:	990	\$53,326,000.00
FED. AID #:	N/A	NTP:	2/09/2016	CURRENT:	1,098	\$54,454,262.75
FUND TYPE	Conventional Pay Item	TIME BEGAN:	5/31/2016	ELAPSED:	685	\$27,214,277.28
		WORK BEGAN:	5/31/2016	% ORIGINAL:	69.19%	51.03%
		EST. COMPLETION:	Fall 2019	% TO DATE:	62.39%	49.98%

CONTACT		PHONE	EMAIL
PROJECT ADMINISTRATOR	Chris Davis	O: 321-972-8616 C: 407-466-4151	cdavis@metriceng.com
FDOT PROJECT MANAGER	Jeff Oakes	O: 407-482-7835 C: 407-832-1354	jeff.oakes@dot.state.fl.us
CONTRACTOR'S PROJECT MANAGER:	Michael Heim	C: 954-295-2045	mheim@bergeroninc.com

		SEMINOL	.E				
	SR 46 (East 25th Street) f	rom Mellonville Avenu	e to SR 415 (E	ast Lake Mary Bouleva	ard)		
FIN#	240216-2-52-01						
CONTRACT#	T5548						
		Conventio	nal				
PROJECT DESC	RIPTION: Widen SR 46 (East 25th Street) to a	four-lane roadway, include	ding the addition	of bike lanes and sidewa	alk.		
	TIME COST						
CONTRACTOR:	Southland Construction, Inc	LET DATE:	2/24/2016	ORIGINAL:	860	\$26,475,089.42	
FED. AID #:	3141040P	NTP:	4/20/2016	CURRENT:	993	\$26,023,133.60	
FUND TYPE	Conventional Pay Item	TIME BEGAN:	5/9/2016	ELAPSED:	703	\$17,075,213.28	
		WORK BEGAN:	5/9/2016	% ORIGINAL:	81.74%	64.50%	
		EST. COMPLETION:	Spring 2019	% TO DATE:	70.80%	65.62%	
	CONTACT			PHONE		EMAIL	
PROJECT ADMIN	IISTRATOR	Charles Long	O: 407-482-78	330 C: 407-625-7591	charles.long@	dot.state.fl.us	
CONTRACTOR'S	PROJECT MANAGER:	Damon Cottingham	O: 321-230-25	538	DamonC@sou	thlandconstruction.com	
CONTRACTOR'S	SUPERINTENDENT:	George Jaoude	O: 321-230-25	559	georgej@sout	nlandconstruction.com	
		-					



SEMINOLE Widening SR 434 (Central Avenue) from Smith Street to Franklin Street 415030-5-52-01 FIN# CONTRACT# Conventional PROJECT DESCRIPTION: Widening SR 434 from Smith Street to Franklin Street, including milling and resurfacing, drainage structures, signing and pavement markings, traffic signal mastarm replacement, pedestrian lighting, hardscape and the relocation of a water line and sewer connection. TIME COST ORIGINAL: CONTRACTOR: Masci Construction LET DATE: 6/15/2016 320 \$5,373,132.25 FED. AID #: N/A NTP: 8/11/2016 CURRENT: 462 \$5,611,560.26 FUND TYPE 468 Conventional Pay Item TIME BEGAN: 1/3/2017 ELAPSED: \$5,340,336.52 WORK BEGAN: 1/3/2017 % ORIGINAL: 146.25% 99.39% **EST. COMPLETION:** % TO DATE: 101.30% 95.17% Spring 2018 CONTACT PHONE **EMAIL** simpsont@cdmsmith.com PROJECT ADMINISTRATOR Terry Simpson C: 407-622-9476 FDOT PROJECT MANAGER Jeff Oakes O: 407-482-7835 C: 407-832-1354 jeff.oakes@dot.state.fl.us CONTRACTOR'S PROJECT MANAGER: Lenny Witkowski O: 386-322-4500 C: 386-281-9801 lennywitkowski@mascigc.com

		SEMINOLE AND	VOLUSIA			
	S	pring to Spring Trail sy	stem - U.S. 17/	92		
FIN#	436434-1-52-01					
CONTRACT#	E5Y96					
		Construction Lu	mp Sum			
PROJECT DESC	RIPTION: Constructing a multi-use trail along	US 17/92 from Wayside F	ark to Lake Mo	nroe Park Entrance.		
		<u> </u>			TIME	COST
CONTRACTOR:	P & S Paving, Inc.	LET DATE:	6/06/2017	ORIGINAL:	180	\$3,268,345.00
FED. AID #:	N/A	NTP:	8/10/2017	CURRENT:	224	\$3,324,037.68
FUND TYPE	Lump Sum	TIME BEGAN:	9/9/2017	ELAPSED:	219	\$2,990,865.17
		WORK BEGAN:	9/9/2017	% ORIGINAL:	121.67%	91.51%
		EST. COMPLETION:	Spring 2018	% TO DATE:	97.77%	89.98%
					-	-
	CONTACT			PHONE		EMAIL
PROJECT ADMIN	IISTRATOR	Charles Long	O: 407-482-78	330 C: 407-625-7591	charles.long(@dot.state.fl.us
		Greg Schlaffer	O: 386-258-7911		gschlaffer@pandspavinginc.com	

		LAKE AND SEMINOL	E COUNTIES				
	SR 429/46 from west of Old Mc	Donald Road to east of	Wekiva Park R	load (Wekiva Parkway	Section 6)		
FIN#	238275-7-52-01						
CONTRACT#	E5Y47						
		Design Bu	ild				
PROJECT DESC	RIPTION: Design 5.5 miles of limited access to	Il road largely along the ex	isting State Roa	d 46 corridor from west o	f Old MacDonal	d Road to east of Wekiva	
	TIME COST						
CONTRACTOR:	Superior Construction Co. Southeast	LET DATE:	3/22/2017	ORIGINAL:	1,270	\$234,544,468.00	
FED. AID #:	3141036P	NTP:	6/27/2017	CURRENT:	1,295	\$234,544,468.00	
FUND TYPE	Design Build	TIME BEGAN:	10/18/2017	ELAPSED:	293	\$49,680,454.42	
		WORK BEGAN:	10/18/2017	% ORIGINAL:	23.07%	21.18%	
		EST. COMPLETION:	Early 2021	% TO DATE:	22.63%	21.18%	
	CONTACT			PHONE		EMAIL	
CEI PROJECT AI	DMINISTRATOR	Arnaldo Larrazabal	C: 786-205-2	699	arnaldo.larraz	abal@rsandh.com	
FDOT PROJECT	MANAGER:	Rick Vallier	O: 386-943-5	283 C: 386-846-4149	rick.vallier@do	ot.state.fl.us	
CONTRACTOR'S	PROJECT MANAGER:	Jeremy Andrews	C: 904-509-0	868	jandrews@su	periorfla.com	



		SEMINOL	-E				
	SR 43	6 Resurfacing from Orange	County Line to	Avery Lane			
FIN#	435661-1-52-01						
CONTRACT#	T5598						
		Construction Lu	ımp Sum				
PROJECT DESC	RIPTION: Milling and resurfacing, traffic	signals, striping, highway signin	g, sidewalk, guar	drail, drainage and o	curb ramp work a	long SR 436.	
					TIME	COST	
CONTRACTOR:	Hubbard Construction Co.	LET DATE:	10/25/2017	ORIGINAL:	160	\$1,387,780.91	
FED. AID #:	D517038B	NTP:	12/27/2017	CURRENT:	163	\$1,387,780.91	
FUND TYPE	Lump Sum	TIME BEGAN:	1/16/2018	ELAPSED:	68	\$1,153,167.14	
		WORK BEGAN:	1/16/2018	% ORIGINAL:	42.50%	83.09%	
		EST. COMPLETION:	Summer 2018	% TO DATE:	41.72%	83.09%	
	CONTACT			PHONE		EMAIL	
PROJECT ADMIN	NISTRATOR	Eric Plantier	O: 407-482-78	O: 407-482-7847		eric.plantier@dot.state.fl.us	
CONTRACTOR'S	PROJECT ENGINEER:	Javier Saldana	C: 407-280-53	57	javier.saldar	na@hubbard.com	





Board Meeting Highlights - May 9, 2018

- Chairwoman's Announcements: Commissioner Cheryl Grieb opened the meeting at 9:00 a.m. and welcomed everyone. Commissioner Viviana Janer led the Pledge of Allegiance. Commissioner Grieb welcomed Mayor Nelson in his new role as Mayor of Apopka. She introduced Mr. Greg Higgerson from Second Harvest Food Bank, who spoke about the work the agency does. Commissioner Grieb provided a brief report on the March 14 Personnel Committee meeting. Commissioner Janer, recently elected Chair of the Commuter Rail Commission, provided a report on the March 29th meeting. Commissioner Grieb spoke briefly about a meeting with USDOT officials that took place May 2nd at MetroPlan Orlando.
- MetroPlan Orlando Executive Director's Announcements: Mr. Harry Barley introduced alternates in attendance Commissioner Bonilla for Mayor Jacobs, Commissioner Fisher for Mayor Alvarez, Commissioner Ortiz for Mayor Dyer and Mayor Bruhn for Council President Dowless. He commented on the great need in the community that Second Harvest works so hard to fulfill and thanked the culinary students who prepared breakfast for the meeting. Mr. Barley recognized guests Mr. Ryan Matthews, Peebles, Smith and Matthews, Council Member Sladek, City of Oviedo, Mr. Jim Martin, new FTE liaison and Mr. Erin Waldron, Congresswoman Deming's staff. He congratulated Ms. Cynthia Lambert and Ms. Mary Ann Horne on the three FPRA awards they recently received. Mr. Barley recognized Mr. Gary Huttmann for his participation in a Spectrum live TV panel discussion. He called attention to the new USDOT grant program BUILD, which replaces the TIGER grant program. Commissioner Dallari requested additional information on the BUILD program. Mr. Barley added that the CFMPOA LRTP Executive Summary was provided as a supplemental item. He recognized Mr. Luis Melara who provided the audio/visual support for the board meeting.
- Agenda Review: None.
- Public Comments: None.
- Unanimously Approved Consent Items: A-D.
- Unanimously Approved the Amendment to the Transportation Improvement Program (TIP) for FY 2017/18-2021/22 (ROLL CALL VOTE CONDUCTED).
- Other Business: Report from the 2018 Florida Legislative Session (Mr. Ryan Matthews, Peebles & Smith); Preview of Performance Measures and Prioritization Process (Mr. Nick Lepp, MetroPlan Orlando); FY 2016/2017 Travel Time Delay Study (Ms. Crystal Mercedes, MetroPlan Orlando); Regional Transit Study (Ms. Virginia Whittington, MetroPlan Orlando and Mr. Mark Hardgrove, Planning Innovations).
- **Public Comments:** Ms. Joanne Counelis commented on the need for a bus stop at SR 436 and Douglas Avenue in Altamonte Springs.
- Next Board Meeting June 13, 2018 at MetroPlan Orlando



Home (/) | News and Events (/news-events/) | LYNX to Hold Public Hearings and Workshops for July 2018 Service Proposal

LYNX TO HOLD PUBLIC HEARINGS AND WORKSHOPS FOR JULY 2018 SERVICE PROPOSAL

Posted: April 30, 2018

The Central Florida Regional Transportation Authority (LYNX) has proposed making system-wide efficiencies effective July 15.

The LYNX Board of Directors (BOD) will vote on the service proposal at their May 24 meeting in the LYNX Central Station 2nd Floor Board Room.

This proposal will start two weeks prior to SunRail Phase 2.

New service will include Link 155 serving The Loop, Osceola Parkway, Tupperware SunRail Station and Buena Ventura Lakes.

Xpress 208 is proposed to be eliminated.

Route changes will include Link 1, 18, 103, 306, FastLink 418, NeighborLink 604, 631 and 632.

Schedule adjustments would include time changes on Links 15, 23, 26, 34, 42, 45, 46W, 104, 111, 426, 434, 436N and NeighborLink 652.

The public comment period will begin May 1. Comments will be accepted at public workshops and hearings.

Public Workshops/Hearings

DATE/TIME:

Tuesday, May 15

4-5 p.m. (Workshop), 5-6 p.m. (Hearing)

LOCATION:

LYNX Central Station

Main Terminal (Workshop)

2nd Floor Open Space (Hearing)

455 North Garland Ave.

Orlando, FL 32801

Passengers should use any of the 32 Links serving LYNX Central Station in addition to LYMMO Orange Downtown, North Quarter, and Lime Lines or SunRail.

DATE/TIME:

Wednesday, May 16

10-11 a.m. (Workshop), 11 a.m. - 12 p.m. (Hearing)

LOCATION:

Altamonte City Hall

225 Newburyport Ave.

Altamonte Springs, FL 32701

Passengers should use Link 436N or SunRail.

DATE/TIME:

Thursday, May 17

10-11 a.m. (Workshop), 11 a.m. - 12 p.m. (Hearing)

LOCATION:

Kissimmee City Hall

101 Church St.

Kissimmee, FL 34741

Passengers should use Links 10, 18, 26, 55, 56, 57, 108, 208, 407, 441 or NeighborLink 632.

Public comments also will be accepted through 5 p.m. on May 30 at golynx.com (https://www.golynx.com/contact-us.stml) on the "contact us" page, by mail or delivered to:

LYNX Central Station

455 N. Garland Ave.

Orlando, FL 32801

Attention: Service Change

Interested parties may view the proposed service change information at the LYNX Central Station 1st Floor Security Guard Post 8 a.m.-5 p.m. Monday-Friday. For additional information contact Bruce Detweiler, Manager of Service Planning, at (407) 254-6136. Maps and schedules are being drafted and once complete will be posted on golynx.com. (http://www.golynx.com/)

July 2018 Service Proposal*

NEW ROUTES

 Link 155 – The Loop/Buena Ventura Lakes/Osceola Parkway (Osceola County) – Will operate between Buena Ventura Lakes and The Loop shopping area via Osceola Parkway serving Tupperware SunRail Station. Service every 30 minutes during weekday peak period only.

ROUTE ELIMINATIONS

XpressLink 208 – Downtown Kissimmee Express (Orange

County/Osceola County) - Eliminate service.

ROUTE ADJUSTMENTS

- Link 1 Winter Park/Altamonte Springs (Orange County/Seminole County) – Routing from Altamonte Mall will operate via SR 436, Westmonte Drive to Wymore Road. Minor schedule changes.
- Link 18 S. Orange Ave./Kissimmee (Orange County/Osceola County)
 Extend route into Meadow Woods SunRail Station. Minor schedule changes.
- Link 103 North 17-92/Sanford (Seminole County) Change morning routing to operate via Bush Boulevard to serve the John E. Polk Correctional Facility.
- Link 306 Poinciana/Disney Springs (Orange County/Osceola County)

 Extend route into Poinciana SunRail Station. Change evening route to operate via Seralago Boulevard and U.S. 192 to Poinciana Boulevard.
 Minor schedule changes.
- FastLink 418 Florida Mall/Meadow Woods/Lake Nona (Orange County) – Eliminate service along Sand Lake Road, Orange Avenue and to the Sand Lake SunRail Station. Operate via Orange Blossom Trail and Wetherbee Road, extend into Meadow Woods SunRail Station. Minor schedule changes.
- NeighborLink 604 Intercession City/Campbell City (Osceola County) –
 Extend route into Poinciana SunRail Station. Change time point from
 Orange Blossom Trail/Pleasant Hill Road to Poinciana SunRail Station.
 Minor schedule changes. Adding additional trips to meet evening
 SunRail trains.
- NeighborLink 631 Buena Ventura Lakes (Osceola County) Extend route into Tupperware SunRail Station. Eliminate time point at Valencia College Osceola Campus and change to Tupperware SunRail Station. Minor schedule changes. Adding additional service to meet early morning SunRail trains.
- NeighborLink 632 North Kissimmee (Osceola County) Extend route into Tupperware SunRail Station. Eliminate service to Kissimmee Intermodal Station. Eliminate time point at Valencia College Osceola Campus and change to Tupperware SunRail Station. Minor schedule changes. Add additional service to meet early morning SunRail trains.

SCHEDULE ADJUSTMENTS

- Link 15 Curry Ford Road (Orange County) Minor schedule adjustments.
- Link 23 Winter Park/Springs Plaza (Orange County/Seminole County)
 Minor schedule adjustments.
- Link 26 Pleasant Hill Road/Poinciana (Osceola County) Adding 5:10 a.m. and 5:40 a.m. trips from Poinciana Walmart to Kissimmee Intermodal Station on weekdays. Minor schedule adjustments.
- Link 34 Sanford (Orange County) Minor schedule adjustments.
- Link 42 International Drive/Orlando International Airport (Orange County) – Minor schedule adjustments.
- Link 45 Lake Mary (Seminole County) Minor schedule adjustments.
- Link 46W W. SR 46/Seminole Towne Center (Seminole County) –

- Minor schedule adjustments.
- Link 104 East Colonial Drive (Orange County) Minor schedule adjustments
- Link 111 SeaWorld/Orlando International Airport (Orange County) Minor schedule adjustments.
- Link 426 Poinciana Circulator (Osceola County/Polk County) Minor schedule adjustments.
- Link 434 SR 434 Crosstown (Seminole County) Minor schedule adjustments.
- Link 436N SR 436 Crosstown (Orange County/Seminole County) Minor schedule adjustments.
- NeighborLink 652 Maitland Center (Orange County) Minor schedule adjustments.
 - * Subject to change.

-LYNX-

For more information please contact Matt Friedman, Director of Marketing Communications, at 407-254-6206 or mfriedman@golynx.com (mailto:mfriedman@golynx.com).

« back to press releases (/news-events/press-releases.stml)



Home (/) | News and Events (/news-events/) | LYNX Operator and Maintenance Team Named Best in State at Florida Triple Crown Bus Roadeo/Team LYNX Earns Back-to-Back Grand Champion Award

LYNX OPERATOR AND MAINTENANCE TEAM NAMED BEST IN STATE AT FLORIDA TRIPLE CROWN BUS ROADEO/TEAM LYNX EARNS BACK TO BACK GRAND CHAMPION AWARD

Posted: May 2, 2018

The Central Florida Regional Transportation Authority (LYNX) won their second consecutive Grand Champion award at the 2018 Florida Public Transportation Association Triple Crown Bus Roadeo. For the fifth consecutive year the LYNX maintenance team of Chris Balroop, Harryram Mootoo and Radu Solomon won the state maintenance team championship.

The maintenance squad also won awards for their assessments in electronic controls and air brakes.

Combined with operator Steve Kalicharan's fourth place finish this is the 11th Grand Champion award for LYNX. Kalicharan won first place in bus pre-trip inspection.

ACCESS LYNX operator Rhoda Scott finished fourth in her division. Angel Melendez, ACCESS LYNX maintenance technician, won the paratransit bus inspection score and third place in the paratransit maintenance division.

Team LYNX, comprised of Balroop, Kalicharan, Mootoo and Solomon, will compete this weekend at the American Public Transportation Association International Roadeo in Tampa, Fla. The maintenance team has won this international award in 2006, 2010 and 2016.

During a roadeo operators and maintenance teams are put through physical and mental challenges testing their everyday workplace skills. This past weekend's training exercise sponsored by the Florida Department of Transportation and the Florida Public Transportation Association was held at Votran in Daytona Beach, Fla.

-LYNX-

For more information please contact Matt Friedman, Director of Marketing & Communications, at 407-254-6206 or mfriedman@golynx.com (mailto:mfriedman@golynx.com).

« back to press releases (/news-events/press-releases.stml)