

MUNICIPAL ADVISORY COMMITTEE AGENDA

December 6, 2018 @ 9:30 A.M.



MUNICIPAL ADVISORY COMMITTEE MEETING NOTICE

DATE: Thursday, December 6, 2018

LOCATION: MetroPlan Orlando

David L. Grovdahl Board Room 250 S. Orange Avenue, Suite 200

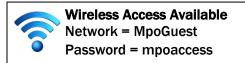
Orlando, FL 32801

**Click here for Directions to Our Office **

TIME: 9:30 a.m.

AGENDA

Thank you for silencing your cell phones during the meeting.



- I. CALL TO ORDER
- II. PLEDGE OF ALLEGIANCE
- III. CHAIRMAN'S COMMENTS Chairman John Dowless
- IV. PARTNER REPORTS
 - LYNX
 - Florida Department of Transportation
 - Florida's Turnpike Enterprise
- V. AGENDA REVIEW Ms. Virginia Whittington
- VI. CONFIRMATION OF QUORUM Ms. Cathy Goldfarb

VII. PUBLIC COMMENTS ON ACTION ITEMS

Comments from the public will be heard pertaining to <u>Action Items</u> on the agenda for this meeting. People wishing to speak must complete a "Speakers Introduction Card" at the reception desk. Each speaker is limited to two minutes. People wishing to speak on other items will be acknowledged under Agenda Item XIII.

VIII. ACTION ITEMS

A. Approval of November 8, 2018 Meeting Minutes (Tab 1)

Approval is requested of the November 8, 2018 meeting minutes, provided at Tab 1.

B. FDOT Amendment to Fiscal Year 2018/19 - 2022/23 Transportation Improvement Program: LYNX Roll-Forward and Intersection Projects (Tab 2)

Mr. Keith Caskey, MetroPlan Orlando staff, is requesting the MAC to recommend that the FY 2018/19 - 2022/23 Transportation Improvement Program (TIP) be amended to include five LYNX projects with funds rolling forward from FY 2017/18 to FY 2018/19 and two intersection improvement projects with right-of-way phases added. A letter from FDOT explaining the amendment request is provided in ${\bf Tab~2}$.

C. Amendment to 2040 Long Range Transportation Plan to Include TIP in Cost Feasible Plan (Tab 3)

Mr. Nick Lepp, MetroPlan Orlando staff, is requesting the MAC to recommend that the 2040 Long Range Transportation Plan (LRTP) be amended to include the TIP in the Cost Feasible Plan. An attachment is provided in **Tab 3**.

IX. PRESENTATIONS AND STATUS REPORTS

A. Presentation on FDOT's FY 2019/20 - 2023/24 Tentative Five Year Work Program (Tab 4)

Ms. Kellie Smith, FDOT, and Mr. Jim Martin, FTE, will present an overview of the new FY 2019/20 - 2023/24 Tentative Five Year Work Program. More information is found at **Tab 4**.

B. Update on Safety & Technology Project

Mr. David Williams, VHB (consultant for FDOT), will present on the latest status of the Advanced Transportation Congestion Management Technology Deployment project in east Orange County.

C. Presentation on Pedestrian and Bicyclist Fatalities

Mr. Mighk Wilson, MetroPlan Orlando, will present detailed information on pedestrian and bicyclist fatalities. Data is based on 402 pedestrian crashes from 2011 to 2017, and 115 bicyclist crashes from 2008 to 2017.

X. GENERAL INFORMATION (Tab 5)

A. Comparison of 2017 & 2018 Population Estimates

A spreadsheet and cover memo comparing the 2017 and 2018 population estimates provided by the University of Florida Bureau of Economic and Business Research (BEBR) for the Central Florida region is enclosed.

B. FDOT Monthly Construction Status Report

The latest FDOT monthly construction status report for the Orlando area is enclosed.

C. FY 2017/18 Federally Funded Projects

A list of the highway, transit and aviation projects in the Orlando Urban Area for which federal funding was obligated during FY 2017/18 has been prepared in order to meet the federal requirement for MPOs. This document can be accessed on the MetroPlan Orlando website at the following link: https://metroplanorlando.org/wp-content/uploads/Fed-Projects-1718.pdf

D. MetroPlan Orlando Board Highlights

Highlights from the November 2018 MetroPlan Orlando Board meeting are enclosed.

E. Approved 2019 Board/Committee Meeting Schedule

The approved 2019 MetroPlan Orlando Board and Committee Meeting Schedule is enclosed. Please remember to add the 2019 MAC meetings to your calendar!

F. 2019 Calendar

A memo from Mr. Huttmann dated November 2018 along with a copy of MetroPlan Orlando's 2019 appreciation calendar will be provided at the meeting.

XI. UPCOMING MEETINGS OF INTEREST

A. MetroPlan Orlando Board Meeting

The MetroPlan Orlando board will meet **December 12, 2018 at 9:00 a.m.** in the MetroPlan Orlando Board Room.

B. Volunteer Appreciation Reception & Toy Drive (Tab 6)

MetroPlan Orlando is holding its volunteer appreciation reception and toy drive for board and committee members, aides and staff assistants in the MetroPlan Orlando Board Room on Friday, December 14, 2018. Information is provided at Tab 6 regarding recipient organization and suggested gifts..

C. Next Municipal Advisory Committee meeting

The next MAC meeting will be on February 7, 2019.

XII. MEMBER COMMENTS

XIII. PUBLIC COMMENTS (GENERAL)

XIV. ADJOURNMENT

Public participation is conducted without regard to race, color, national origin, sex, age, disability, religion, or family status. Persons wishing to express concerns, who require special assistance under the Americans with Disabilities Act, or who require language services (free of charge) should contact MetroPlan Orlando by phone at (407) 481-5672 or by email at info@metroplanorlando.org at least three business days prior to the event.

La participación pública se lleva a cabo sin distinción de raza, color, origen nacional, sexo, edad, discapacidad, religión o estado familiar. Las personas que deseen expresar inquietudes, que requieran asistencia especial bajo la Ley de Americanos con Discapacidad (ADA) o que requieran servicios de traducción (sin cargo) deben ponerse en contacto con MetroPlan Orlando por teléfono (407) 481-5672 (marcar 0) o por correo electrónico info@metroplanorlando.org por lo menos tres días antes del evento.



MUNICIPAL ADVISORY COMMITTEE MINUTES

DATE: Thursday, November 8, 2018

LOCATION: MetroPlan Orlando Board Room

250 S. Orange Avenue, Suite 200

Orlando, Florida 32801

TIME: 9:30 a.m.

Council President John Dowless, Chairman, presided

Members in attendance:

Mayor Nathan Blackwell, City of St. Cloud Mayor Gary Bruhn, Town of Windermere Mayor Eddie Cole, Town of Eatonville Council President John Dowless, City of Edgewood Mayor Charlene Glancy, City of Casselberry Mayor Charles Lacey, City of Winter Springs Mayor Steve Leary, City of Winter Park Mayor A. Dale McDonald, City of Maitland Commissioner Sid Miller, City of Lake Mary Mayor Dominic Persampiere, City of Oviedo

Members not in attendance:

Commissioner Richard Firstner, City of Ocoee Commissioner Joseph McMullen, Town of Oakland Mayor Ben Paris, City of Longwood Mayor Lydia Pisano, City of Belle Isle Vacant, City of Winter Garden

Others in attendance were:

Mr. Myles O'Keefe, LYNX

Ms. Kellie Smith, FDOT

Ms. Rakinya Hinson, FDOT

Mr. Jim Martin, Florida's Turnpike Enterprise

Ms. Julia Holtzhausen, FDOT Consultant

Mr. Keith Caskey, MetroPlan Orlando

Mr. Nick Lepp, MetroPlan Orlando

Ms. Cynthia Lambert, MetroPlan Orlando

Ms. Virginia Whittington, MetroPlan Orlando

Ms. Cathy Goldfarb, MetroPlan Orlando

I. CALL TO ORDER

Chairman John Dowless called the meeting to order at 9:32 a.m.

II. PLEDGE OF ALLEGIANCE

Chairman Dowless led the committee in the Pledge of Allegiance.

III. CHAIR'S ANNOUNCEMENTS

Chairman Dowless welcomed everyone and congratulated Mayor Lacey on his reelection.

IV. CONFIRMATION OF QUORUM

Ms. Goldfarb confirmed a quorum was present.

V. PARTNER REPORTS

LYNX

Mr. Myles O'Keefe, LYNX, reported that he was the new LYNX liaison for MetroPlan Orlando as well as the new Manager of Strategic Planning for LYNX. He reported that Friday there would be a field tour for the SR 50 Bus Rapid Transit project that will look beyond Phase I, which is from Powers Drive to Goldenrod, all the way to the University of Central Florida. Mr. O'Keefe told MAC members that the LYNX Board would receive a presentation on the SR 436 study at their next meeting. He reported that the Pine Hills Superstop is at 30% design.

FDOT

Ms. Kellie Smith, FDOT, introduced Ms. Rakinya Hinson, the new MetroPlan Orlando FDOT liaison. She told MAC members that the FDOT Five Year Work Program dates have been moved to December 10-15 with the public hearing scheduled for December 11th. Information on the Work Program and public hearing can be found on the website at http://www.d5wpph.com. Ms. Smith called attention to a photo of the new Kirkman Road exit which is part of the I-4 Ultimate project. The photo, she added, shows the express lanes and that the section is 50% complete.

Florida's Turnpike Enterprise

Mr. Jim Martin, Florida's Turnpike Enterprise (FTE), reported that Ms. Carol Scott had returned to Florida's Turnpike Enterprise as the new Planning Manager. He called attention to an FTE Osceola County TIP Amendment under action items on the agenda.

VI. AGENDA REVIEW/FOLLOW-UP

Ms. Virginia Whittington offered congratulations to Mayor Lacey and welcomed Ms. Hinson. She called attention to the MetroPlan Orlando Annual Report which was provided and indicated that there were no changes to the agenda.

VII. Public Comments on Action Items

None.

VIII. ACTION ITEMS

A. Approval of September 6, 2018 Meeting Minutes

Approval was requested of the September 6, 2018 meeting minutes, which were provided.

MOTION: Mayor Dale McDonald moved for approval of the September 6, 2018 meeting

minutes. Mayor Gary Bruhn seconded the motion, which passed

unanimously.

B. Approval of the Proposed 2019 Board/Committee Meeting Schedule

Approval was requested of the 2019 MetroPlan Orlando Advisory Board/Committee Meeting Schedule, a copy of which was provided. Ms. Whittington called attention to the absence of a MAC meeting in July due to the meeting date falling on the Fourth of July.

MOTION: Mayor Gary Bruhn moved for approval of the 2019 MetroPlan Orlando Advisory

Board/Committee Meeting Schedule. Mayor Dale McDonald seconded the

motion, which passed unanimously.

C. FDOT Amendment to Fiscal Year 2018/19 - 2022/23 Transportation Improvement Program: Sand Lake Road Sidewalk Project

Mr. Keith Caskey, MetroPlan Orlando staff, requested the MAC to recommend that the FY 2018/19 - 2022/23 Transportation Improvement Program (TIP) be amended to include a new railroad crossing construction phase for a sidewalk project on Sand Lake Road in Orange County. A letter from FDOT explaining the amendment request was provided.

MOTION: Mayor Nathan Blackwell moved for approval of the FDOT Amendment to

Fiscal Year 2018/19 - 2022/23 Transportation Improvement Program. Mayor Gary Bruhn seconded the motion, which passed unanimously.

D. FTE Amendment to FY 2018/19 - 2022/23 Transportation Improvement Program: Florida's Turnpike in Osceola County

Mr. Keith Caskey, MetroPlan Orlando staff, requested the MAC to recommend that the FY 2018/19 - 2022/23 TIP be amended to include a project to widen the northbound

shoulder of a section of Florida's Turnpike in Osceola County. A letter from Florida's Turnpike Enterprise (FTE) explaining the amendment request was provided.

MOTION: Mayor Nathan Blackwell moved for approval of the FTE Amendment to Fiscal

Year 2018/19 - 2022/23 Transportation Improvement Program. Mayor

Eddie Cole seconded the motion, which passed unanimously.

E. FDOT National Highway System Performance Measures & Targets

Mr. Nick Lepp, MetroPlan Orlando staff, requested the MAC to recommend that the MetroPlan Orlando Board support FDOT's National Highway System performance measures and targets. An attachment was provided. Mr. Lepp reviewed the five National Highway System performance measures and targets: Safety, Travel Time Reliability, Bridge Condition, Pavement Condition and Transit Asset Management. He noted that a target zero approach is what is used for safety. Mr. Lepp told MAC members that a question was raised at the MetroPlan Orlando Board meeting as to why any percent of "poor" bridge condition was considered acceptable. After researching that question, Mr. Lepp reported that a "0" target would cause all funding to shift to fix that project, so an allowance was made to allow a small percentage above "0" or "poor" to be acceptable. He noted that a report on performance measures and targets will be generated annually in a scorecard format and priorities will shift if needed.

MOTION:

Mayor Gary Bruhn moved for approval to recommend that the MetroPlan Orlando Board support FDOT's National Highway System performance measures and targets. Mayor Charles Lacey seconded the motion, which

passed unanimously.

F. Title VI Program: Nondiscrimination & Language Plan

Ms. Cynthia Lambert, MetroPlan Orlando staff requested the MAC to recommend that MetroPlan Orlando's Title VI Program: Nondiscrimination & Language Plan be approved. An attachment was provided. Ms. Lambert told MAC members that the Title VI Program prohibits discrimination and MetroPlan Orlando is required to adhere to the policy. She reviewed who the protected classes include, how MetroPlan Orlando, which is a majorityminority region, complies and limited English proficiency statistics. Ms. Lambert noted that there is a process for complaints regarding violations of Title VI and originally there had been two separate parts to the Title VI program, but that they now have been combined. She provided maps detailing the environmental justice areas and where the underserved population resided. Mayor Bruhn asked if the MetroPlan Orlando website was ADA compliant. Ms. Lambert responded that the website had been revamped a short time ago and part of the revamping was ensuring the website was ADA compliant.

MOTION: Mayor Dominic Persampiere moved for approval of MetroPlan Orlando's Title VI Program: Nondiscrimination & Language Plan. Council President John

Dowless seconded the motion, which passed unanimously

IX. PRESENTATIONS AND STATUS REPORTS

A. Florida's Coast to Coast Trail & Stakeholder Activities

Ms. Julia Holtzhausen, in-house consultant for FDOT, gave an update on efforts to close the gaps in Florida's Coast to Coast Trail. Ms. Holtzhausen told MAC members that 22 miles of the trail had been completed since the last update and of the 13 projects, ongoing SunTrail funding is being used on six. She reviewed a map of the Coast to Coast Trail that indicated which sections were complete, along with the gaps that still need to be completed, and the status of those gaps. Ms. Holtzhausen reviewed the remaining gaps and their length, adding that as funding became available, the gaps would be completed. Funding, she noted, was currently programmed through 2025. Mayor Bruhn asked about the bridge connection over Lake Monroe. Ms. Holtzhausen responded that the existing bridge is being used with a trail added. Ms. Virginia Whittington told MAC members that the Central Florida MPO Alliance has been instrumental in getting the gaps filled. She noted that The Department of Environmental Protection has implemented a "Florida Trail Town" designation program for municipalities to promote their local trail and amenities available in close proximity to the trail. Continuing to look for additional trail funding, she added, remains a priority.

B. Health and Sustainability White Paper Series

Ms. Elizabeth Whitton, MetroPlan Orlando staff, provided an overview of the agency's FHWAfunded INVEST project. Her presentation focused on three recently released white papers: Framing the Future, Tran\$formation, and Housing: A Primer for Transportation Professionals. Ms. Whitton told MAC members that MetroPlan Orlando received the INVEST Grant in early 2017 and a three phase project was proposed which included an evaluation. a Summit and a white paper series. She added that a Transportation Think-In was held earlier in the year as part of the Summit phase and input on transportation issues was gathered from a diverse group of local stakeholders. Ms. Whitton reported that all that MetroPlan Orlando products were evaluated based on 17 criteria and it was determined that the agency does well in terms of Transportation Systems Management and Operations and Transportation Demand Management; however it does poorly in Access/Affordability, Resiliency and Multimodal/Public Health Issues. Ms. Whitton noted that housing and transportation were the biggest expenses for the population and housing affordability and job/housing imbalance were big issues, along with area growth. She reported that goals were identified along with tactics to address each goal and their transportation relationship. Possible sources for future funding were also identified.

C. Transit-Oriented Development & Potential SunRail Riders

Ms. Elizabeth Whitton, MetroPlan Orlando staff, shared forthcoming research on the relationship between recent transit-oriented developments and SunRail ridership. This research was a collaboration between MetroPlan Orlando and Florida State University. Ms. Whitton reviewed data from the study, the major takeaways, what is needed to increase ridership, recommendations on what can be done as a region to encourage ridership and additional research recommendations.

D. Request for Input on 2019 Legislative Priorities

Ms. Virginia Whittington, MetroPlan Orlando staff, requested input on MetroPlan Orlando's potential legislative priorities for the 2019 legislative session. A copy of the draft 2019 priorities and positions was provided. Ms. Whittington reported that nothing much had occurred due to the mid-term elections. She noted that the Executive Committee had met October 25th to discuss priorities for 2019. Ms. Whittington told MAC members that the top priorities remained the same as last year (increase funding for bike/ped safety, support for changes that make texting while driving a primary offense, funding for Phase II south quiet zones and flexibility of local option taxes).. She noted that CAC members requested that the rental car surcharge remain on the radar. Discussion ensued regarding a possible surcharge on Ride Share programs and flexibility with local surtaxes. Ms. Whittington told MAC members that they could provide additional suggestions either at the meeting or via email to her. She noted that she would monitor any legislation regarding scooter regulations which could supersede local regulations.

X. GENERAL INFORMATION

A. FDOT Quarterly Variance Report

The latest FDOT Quarterly Variance Report for the Orlando area was provided.

B. FDOT Monthly Construction Status Report

The latest FDOT monthly construction status report for the Orlando area was provided.

C. League of Women Voters Transportation Report Card

A report card from the League of Women Voters on transportation in the MetroPlan Orlando region was provided.

D. MetroPlan Orlando Board Highlights

Highlights from the September 12, 2018 MetroPlan Orlando Board meeting were provided.

E. 2018 Annual Report: Powered by People

The latest MetroPlan Orlando report to the community was provided.

XI. UPCOMING MEETINGS OF INTEREST

A. MetroPlan Orlando Board Meeting

The MetroPlan Orlando board held a meeting November 14, 2018 at 9:00 a.m. in the MetroPlan Orlando Board Room.

B. Transportation Disadvantaged Local Coordinating Board Public Meeting & Board meeting

The annual public meeting of the Transportation Disadvantaged Local Coordinating Board was announced to be held Thursday, November 15, 2018 at 10:00 a.m. at the Marks Street Senior Recreation Complex, 99 East Marks Street, Orlando.

C. Next Municipal Advisory Committee meeting

The next MAC meeting is scheduled on December 6, 2018.

D. Volunteer Appreciation Reception & Toy Drive

MetroPlan Orlando is hosting its volunteer appreciation reception and toy drive for board and committee members, aides and staff assistants in the MetroPlan Orlando Board Room on Friday, December 14, 2018. More details were provided.

XII. MEMBER COMMENTS

None.

XIII. PUBLIC COMMENTS (GENERAL)

None.

XIV. ADJOURNMENT

MOTION: Mayor Dale McDonald moved to adjourn the November 8, 2018 MAC meeting.

Mayor Eddie Cole seconded the motion, which passed unanimously.

The Municipal Advisory Committee meeting was adjourned at 10:47 a.m.

The meeting was recorded and transcribed by Ms. Cathy Goldfarb.

Approved this 6th day of December 2018.

Council President John Dowless Chairman

Council President John Dowless, Chairman

Ms. Cathy Goldfarb, Senior Board Services Coordinator

As required by Section 286.0105, Florida Statutes, MetroPlan Orlando hereby notifies all interested parties that if a person decides to appeal any decision made by MetroPlan Orlando with respect to any matter considered at such meeting or hearing, he or she may need to ensure that a verbatim record is made to include the testimony and evidence upon which the appeal is to be based.



Board Action Fact Sheet

Meeting Date: December 12, 2018

Agenda Item: IX.A (Tab 2)

Roll Call Vote: Yes

Action Requested: FDOT requests approval of an amendment to the FY 2018/19 -

2022/23 Transportation Improvement Program.

Reason: Funding is being rolled forward for five transit projects and being

added for two intersection projects.

Summary/Key Information: Items of particular significance for our Committees and the Board are as follows:

 \$6 million in FTA funds and \$1.5 in LF funds roll forward from FY 2017/18 to FY 2018/19 for a LYNX Capital Assistance/Transit Enhancement project which includes several super stops

- \$5 million in FTA funds and \$1.2 million in LF funds roll forward from FY 2017/18 to FY 2018/19 for a LYNX project to improve State of Good Repair facilities
- \$350,000 in FTA funds and \$937,500 in LF funds roll forward from FY 2017/18 to FY 2018/19 for a LYNX ITS Enhancement project
- \$5.2 million in FTA funds and \$1.3 million in LF funds roll forward from FY 2017/18 to FY 2018/19 for LYNX buses and bus facilities
- \$2.1 million in FTA funds and \$532,781 in LF funds roll forward from FY 2017/18 to FY 2018/19 for LYNX transportation disadvantaged services
- Adds \$288,025 in SU funds for ROW for the intersection improvement project at Alafaya Trail and Corporate Blvd. in Orange County in FY 2018/19
- Adds \$201,000 in SU funds for ROW for the intersection improvement project at Powers Drive and North Lane in Orange County in FY 2018/19

MetroPlan Budget Impact:

None

Local Funding Impact:

None

Committee Action: CAC:

TSMO: To be taken up on November 30, 2018
TAC: To be taken up on November 30, 2018
MAC: To be taken up on December 6, 2018

Recommended approval

Staff Recommendation:

Recommends approval

Supporting Information:

These documents are provided at Tab 2:

FDOT letter dated November 14, 2018

Proposed Board Resolution No. 18-18



RICK SCOTT **GOVERNOR**

719 S. Woodland Boulevard DeLand, Florida 32720-6834

MIKE DEW SECRETARY

November 14, 2018

Mr. Gary Huttmann **Executive Director** MetroPlan Orlando 250 South Orange Ave., Suite 200 Orlando, FL 32801

Dear Mr. Huttmann:

Subject:

REQUEST FOR TRANSPORTATION IMPROVEMENT PROGRAM

CHANGES

The Florida Department of Transportation requests the following changes to be made to MetroPlan Orlando's Transportation Planning Organization's Adopted Fiscal Years 2018/2019 – 2022/2023 Transportation Improvement Program (TIP) in coordination with the corresponding changes to the Department's Adopted Work Program. Please make sure that you put the amendment date on your cover page of the amended TIP and the page of the TIP that the project is listed on.

ORANGE COUNTY

FM#246572-1

Orange-CFRTA/LYNX Capital Assist/Transit Enhancement/Section

5307 - Transit Project - Project Sponsor: LYNX

Current TIP Status:

Project is currently in the TIP for Fiscal Years 2018/2019 – 2022/2023.

Current TIP:

Phase	Original Funding	Original Amount	Fiscal Year
	Type		
Transit Capital Grant	FTA (Federal)	\$3,000,000.00	2019
Transit Capital Grant	LF (Local Funds)	\$750,000.00	2019
	TOTAL	\$3,750,000.00	

Proposed Amendment:

Phase	Amended	Amended	Fiscal Year
	Funding Type	Amount =	
Transit Capital Grant	FTA (Federal)	\$9,000,000.00	2019
Transit Capital Grant	LF (Local Funds)	\$2,250,000.00	2019
	TOTAL	\$11,250,000.00	

Difference: \$7,500,000.00

Explanation: These funds rolled forward from Fiscal Year 2017/2018 to Fiscal Year 2018/2019 and will be used for super stops at Rosemont, Florida Mall, Apopka and Pine Hills together with the Fiscal Year 2018/2019 amenities program.

FM#246595-1

Orange-CFRTA/LYNX Facility Improve Equipment FTA – Section 5307 – Transit Project - Project Sponsor: LYNX

Current TIP Status:

Project is currently in the TIP for Fiscal Years 2018/2019 – 2022/2023.

Current TIP:

Phase	Original Funding	Original Amount	Fiscal Year
	Type		
Transit Capital Grant	FTA (Federal)	\$1,000,000.00	2019
Transit Capital Grant	LF (Local Funds)	\$250,000.00	2019
	TOTAL	\$1,250,000.00	

Proposed Amendment:

Phase	Amended	Amended	Fiscal Year
	Funding Type	Amount	
Transit Capital Grant	FTA (Federal)	\$6,000,000.00	2019
Transit Capital Grant	LF (Local Funds)	\$1,450,000.00	2019
	TOTAL	\$7,450,000.00	

Difference: \$6,200,000.00

Explanation: These funds rolled forward from Fiscal Year 2017/2018 to Fiscal Year 2018/2019 and will be used for State of Good Repair facilities.

FM#424253-1

CFRTA/LYNX Section 5309 Capital Improvements – Intelligent Transportation Systems (ITS) Enhancements – Transit Project -Project Sponsor: LYNX

Current TIP Status:

Project is not currently in the TIP for Fiscal Years 2018/2019 – 2022/2023.

Current TIP:

Phase	Original Funding Type	Original Amount	Fiscal Year
Transit Capital Grant	FTA (Federal)	\$0.00	2019
Transit Capital Grant	LF (Local Funds)	\$0.00	2019
	TOTAL	\$0.00	

Proposed Amendment:

Phase	Amended Funding Type	Amended Amount	Fiscal Year
Transit Capital Grant	FTA (Federal)	\$350,000.00	2019
Transit Capital Grant	LF (Local Funds)	\$937,500.00	2019
	TOTAL	\$1,287,500.00	

Difference: \$1,287,500.00

Explanation: These funds rolled forward from Fiscal Year 2017/2018 to Fiscal Year 2018/2019

and will be used for LYNX's ITS projects.

FM#435712-1

Central Florida Regional Transportation Authority/LYNX – Section 5339 - Transit Project - Project Sponsor: LYNX

Current TIP Status:

Project is currently in the TIP for Fiscal Years 2018/2019 – 2022/2023.

Current TIP:

Phase	Original Funding	Original Amount	Fiscal Year
	Type		
Transit Capital Grant	FTA (Federal)	\$2,400,000.00	2019
Transit Capital Grant	LF (Local Funds)	\$600,000.00	2019
	TOTAL	\$3,000,000.00	

Proposed Amendment:

Phase	Amended	Amended	Fiscal Year
	Funding Type	Amount	
Transit Capital Grant	FTA (Federal)	\$7,628,338.00	2019
Transit Capital Grant	LF (Local Funds)	\$1,907,085.00	2019
	TOTAL	\$9,535,423.00	

Difference: \$6,535,423.00

Explanation: These funds rolled forward from Fiscal Year 2017/2018 to Fiscal Year 2018/2019

and will be used for buses and bus facilities.

FM#436029-1

Orange-CFRTA/LYNX Central Florida Regional Transportation Authority FTA Section 5310 - Transit Project - Project Sponsor:

LYNX

Current TIP Status:

Project is not currently in the TIP for Fiscal Years 2018/2019 - 2022/2023.

Current TIP:

Phase	Original Funding Type	Original Amount	Fiscal Year
Transit Capital Grant	FTA (Federal)	\$0.00	2019
Transit Capital Grant	LF (Local Funds)	\$0.00	2019
	TOTAL	\$0.00	

Proposed Amendment:

Phase	Amended	Amended	Fiscal Year
	Funding Type	Amount	
Transit Capital Grant	FTA (Federal)	\$2,108,716.00	2019
Transit Capital Grant	LF (Local Funds)	\$532,781.00	2019
	TOTAL	\$2,641,497.00	

Difference: \$2,641,497.00

Explanation: These funds rolled forward from Fiscal Year 2017/2018 to Fiscal Year 2018/2019

and will be used for transportation disadvantaged services.

FM#435526-1 State Road 434 (Alafaya Trail) at Corporate Boulevard – Intersection Improvement Project - Project Sponsor: Orange County

Current TIP Status:

Project is currently in the TIP for Fiscal Years 2018/2019 - 2022/2023 but a Right of Way Phase needed to be added for Fiscal Year 2018/2019.

Current TIP:

Phase	Original Funding Type	Original Amount	Fiscal Year
Right of Way (In-House)	SU (Federal)	\$0.00	2019
Right of Way	SU (Federal)	\$0.00	2019
	TOTAL	\$0.00	

Proposed Amendment:

Phase	Amended Funding Type	Amended Amount	Fiscal Year
Right of Way (In-House)	SU (Federal)	\$1,000.00	2019
Right of Way	SU (Federal)	\$287,025.00	2019
	TOTAL	\$288,025.00	-

Difference: \$288,025.00

Explanation: Upon this project going through the Priority Projects Programming Process it was discovered that a right of way phase would need to be added for this project. Orange County has requested the funding from MetroPlan Orlando for the Quadrangle Corporation parcel and it was approved.

FM#435527-1 Powers Drive at North Lane – Intersection Improvement Project - Project Sponsor: Orange County

Current TIP Status:

Project is currently in the TIP for Fiscal Years 2018/2019 – 2022/2023 but a Right of Way Phase needed to be added for Fiscal Year 2018/2019.

Current TIP:

Phase	Original Funding Type	Original Amount	Fiscal Year
Right of Way (In-House)	SU (Federal)	\$0.00	2019
Right of Way	SU (Federal)	\$0.00	2019
	TOTAL	\$0.00	

Proposed Amendment:

Phase	Amended Funding Type	Amended Amount	Fiscal Year
Right of Way (In-House)	SU (Federal)	\$1,000.00	2019
Right of Way	SU (Federal)	\$200,000.00	2019
	TOTAL	\$201,000.00	

Difference: \$201,000.00

Explanation: Upon this project going through the Priority Projects Programming Process it was discovered that a right of way phase would need to be added for this project. Orange County has requested the funding from MetroPlan Orlando for two corner clip parcels and it was approved.

Sincerely,

Rakinya Hinson, MPO Liaison

Planning & Environmental Management Administrator

District Five

cc: Keith Caskey, Managing of Planning Services, MetroPlan Orlando

Kellie Smith, Government Liaison Administrator



RESOLUTION NO. 18-18

SUBJECT:

Amendment to the FY 2018/19 - 2022/23 Transportation Improvement Program

WHEREAS, the Orlando Urbanized Area Metropolitan Planning Organization (MPO), d.b.a. MetroPlan Orlando, is the duly designated and constituted body responsible for carrying out the urban transportation planning and programming process for the Orlando Urbanized Area, including the Transportation Improvement Program; and

WHEREAS, the Florida Department of Transportation (FDOT) is requesting to amend the FY 2018/19 - 2022/23 Transportation Improvement Program (TIP) in accordance with the MetroPlan Orlando Internal Operating Procedures; and

WHEREAS, the requested amendment is described as follows:

Orange County

- FM #2465721 LYNX Section 5307 Capital Assist/Transit Enhancement Super Stops Funding consists of \$6,000,000 in FTA funds and \$1,500,000 in LF funds rolling forward from FY 2017/18 to FY 2018/19;
- FM #2465951 LYNX Section 5307 Improve Facilities/Equipment State of Good Repair Funding consists of \$5,000,000 in FTA funds and \$1,200,000 in LF funds rolling forward from FY 2017/18 to FY 2018/19;
- FM #4242531 LYNX Section 5309 Capital Improvements Intelligent Transportation Systems Enhancements Funding consists of \$350,000 in FTA funds and \$937,500 in LF funds rolling forward from FY 2017/18 to FY 2018/19;
- FM #4357121- LYNX Section 5339 Buses & Bus Facilities Funding consists of \$5,228,338 in FTA funds and \$1,307,085 in LF funds rolling forward from FY 2017/18 to FY 2018/19;
- FM #4360291- LYNX Section 5310 Transportation Disadvantaged Services Funding consists of \$2,108,716 in FTA funds and \$532,781 in LF funds rolling forward from FY 2017/18 to FY 2018/19;
- FM #4355261 SR 434 (Alafaya Trail) at Corporate Boulevard Intersection Improvement Project Funding consists of \$288,025 in SU funds for right-of-way in FY 2018/19;
- FM #4355271 Powers Drive at North Lane Intersection Improvement Project Funding consists of \$201,000 in SU funds for right-of-way in FY 2018/19; and

WHEREAS, the requested amendment described above is consistent with MetroPlan Orlando's project priorities and currently adopted Long Range Transportation Plan.

Resolution No. 18-18 Page 2 of 2

NOW, THEREFORE, BE IT RESOLVED by the MetroPlan Orlando Board that the Florida Department of Transportation's amendments to the FY 2018/19 - 2022/23 Transportation Improvement Program be approved as requested.

Passed and duly adopted at a regular meeting of the MetroPlan Orlando Board on the 12^{th} day of December, 2018.

Certificate

The undersigned duly qualified as Chairman of the MetroPlan Orlando Board certifies that the foregoing is a true and correct copy of a Resolution adopted at a legally convened meeting of the MetroPlan Orlando Board.

	Honorable Cheryl L. Grieb, Chairwoman
Attest:	
Pathy Goldfarh, Sr. Roard Services Coordinator	

Cathy Goldfarb, Sr. Board Services Coordinator and Recording Secretary



Board Action Fact Sheet

Meeting Date: December 14, 2018

Agenda Item: IX.B (Tab 3)

Roll Call Vote: Yes

Action Requested: MetroPlan Orlando Staff requests approval of an amendment to the

2040 Long Range Transportation Plan to include the 2016 – 2020 Transportation Improvement Program (TIP) into the budget allocation

table located in the LRTP appendix.

Reason: In accordance with 23 CFR 450 .322(a), and discussed in the

November 2012 FHWA/FTA LRTP expectations letter, the LRTP must show projects and funding for the entire time period covered by the

LRTP, from the base year to the horizon year

Summary/Key Information: Items of particular significance for our Committees and the Board are

as follows:

 The Adopted LRTP Document includes all programed and committed projects, this amendment just adds cost details by

phase that wasn't included previously

The following amendments do not remove any projects assumed to be Cost Feasible by 2040, this is an administrative amendment.

MetroPlan Budget Impact: None

Local Funding Impact: None

Committee Action: CAC: Recommended approval

TSMO: to be determined TAC: to be determined MAC: to be determined

Staff Recommendation: Recommends approval

Supporting Information: These documents are provided at Tab 3:

2040 Cost Feasible Table with TIP – 8.5 x 11 (attached) 2040 Cost Feasible Table with TIP – 11 x 17 (see web link)

MetroPlan Orlando YEAR 2040 LONG RANGE TRANSPORTATION PLAN Priority Project Costs (\$000's) by Phase Year of Expenditure (YOE)

												Budg	get Alloc	ation by	Year (\$0	00's)					
Priority	Roadway		То	Improvement	Distance / Units:	2015 LRE	Phase	2015 Total	2016 - 2020 TIP	Phase	2020 Total	2021 - 2025 Pha	2025 P	roject 2026 - Cost 2030	Ph	2030 I	Project Cost	2031 - 2040	Phase	2040 Project Cost	Unfunded Phase Project Cost
1	SR 50	E. of SR 417	E. Old Cheney Hwy.	Widen to 6 Lanes	5.95	\$ 9,787 \$ 19,574 \$ 68,508 \$ 97,868	PD&E PE ROW CST	195,736	s - s - s - s 111,570	PD&E PE ROW CST	111,570		s			s	-			s -	s -
2	SR 50	SR 429	E. of West Oaks mall	Widen to 6 Lanes	2.56	\$ 3,136 \$ 6,271 \$ 21,950 \$ 31,357	PD&E PE ROW CST	62,714	\$ - \$ - \$ - \$ 35,747	PD&E PE ROW CST	35,747		s			s	-			s -	s -
3	SR 482/Sand Lake Rd	Turkey Lake Rd.	W. of John Young Pkwy	Widen to 6 Lanes	6.50	\$ 4,460 \$ 8,921 \$ 31,222 \$ 44,603	PD&E PE ROW CST	89,205	\$ - \$ - \$ - \$ 50,847	PD&E PE ROW CST	50,847		s			s				s -	s .
4	SR 500/ US 192	Aeronoutical Blvd.	CR 532 / Nova Rd	Widen to 6 Lanes	7.20	\$ 3,980 \$ 7,961 \$ 27,863 \$ 39,804	PD&E PE ROW CST	79,608	\$ - \$ - \$ - \$ 45,377	PD&E PE ROW CST	45,377		s			s	-			s -	s -
5	SR 46	Mellonville Ave	SR 415	Widen to 4 Lanes	2.64	\$ 1,865 \$ 2,798 \$ 3,730 \$ 13,322	PD&E PE ROW CST	21,715	\$ - \$ - \$ - \$ 15,187	PD&E PE ROW CST	15,187		s			s	-			s -	s -
6	SR 434/Forest City Rd	Edgewater Dr	Orange/Seminole Co. Line	Widen to 6 Lanes	2.09	\$ 1,340 \$ 2,009 \$ 2,679 \$ 9,569	PD&E PE ROW CST	15,597	\$ - \$ - \$ - \$ 10,909	PD&E PE ROW CST	10,909		s			s	-			s -	s -
7	SR 423/John Young Pkwy	SR 50	Shader Rd	Widen to 6 Lanes	2.20	\$ 1,412 \$ 2,118 \$ 2,824 \$ 10,087	PD&E PE ROW CST	16,442	\$ - \$ - \$ - \$ 11,499	PD&E PE ROW CST PD&E	11,499		s			s	-			s -	s -
8	SR 434	at CR 427		Improve Intersection	1.00	\$ 42 \$ 63 \$ 84 \$ 300	PD&E PE ROW CST	489	\$ 48 \$ 72 \$ 96 \$ 342	PE ROW CST	557		s			s	-			s -	s -
9	SR 434	Range Line Rd	US 17/92	Multimodal Context/Sensitive Improvements	2.10	\$ 588 \$ 882 \$ - \$ 4,200	PD&E PE ROW CST	5,670	\$ 670 \$ 1,005 \$ - \$ 4,788	PD&E PE ROW CST	6,464		s			s	-			s -	s -
10	Hoagland Blvd Phase 2	US 17/92	5th St	Widen to 4 Lanes/Realign	2.57	\$ 1,817 \$ 2,725 \$ 3,634 \$ 12,979	PD&E PE ROW CST	21,155	\$ - \$ - \$ - \$ 14,795	PD&E PE ROW CST	14,795		s			s	-			s -	s -
11	SR 414/Maitland Blvd	1-4	Maitland Ave	Widen to 6 Lanes	1.39	\$ 892 \$ 1,338 \$ 1,784 \$ 6,373	PD&E PE ROW CST	10,388	\$ - \$ - \$ 2,034 \$ 7,265	PD&E PE ROW CST	9,300		s			s	-			s -	s -
12	SR 434	Smith St	Franklin St	Widen to 4 Lanes - Phase 1	0.40	\$ 283 \$ 424 \$ 566 \$ 2,020	PD&E PE ROW CST	3,293	\$ - \$ - \$ - \$ 2,303	PD&E PE ROW CST	2,303		s			s	-			s -	s -
13	SR 426/CR 419	Pine Ave	Avenue B	Widen to 4 Lanes - Phase 2	1.30	\$ 919 \$ 1,379 \$ 1,838 \$ 6,565	PD&E PE ROW CST	10,701	\$ 1,048 \$ 1,572 \$ - \$ -	PD&E PE ROW CST	2,619	\$ - \$ - \$ 2,335 R \$ 8,338	ROW \$	10,672		s	-			s -	s -
14	CR 419	Avenue B	W of Lockwood Blvd	Widen to 4 Lanes - Phase 3	1.70	\$ 1,202 \$ 1,803 \$ 2,404 \$ 8,585	PD&E PE ROW CST	13,994	\$ 1,370 \$ 2,055 \$ - \$ -	PD&E PE ROW CST	3,425	\$ - \$ - \$ 3,053 R \$ 10,903	ROW \$	13,956		s	-			s -	s -
15	SR 50	E Old Cheney Hwy	SR 520	Widen to 6 Lanes	5.50	\$ 3,530 \$ 5,296 \$ 7,061 \$ 25,218	PD&E PE ROW CST	41,105	\$ 4,025 \$ 6,037 \$ - \$ -	PD&E PE ROW CST	10,062	\$ - \$ - \$ 8,967 R \$ 32,026	ROW \$ 4	10,994		s	-			s -	s .

MetroPlan Orlando YEAR 2040 LONG RANGE TRANSPORTATION PLAN Priority Project Costs (\$000's) by Phase Year of Expenditure (YOE)

													Budget Al	llocation by \	ear (\$000	's)				
Priority	Roadway	From	То	Improvement	Distance / Units:	2015 LRE	Phase	2015 Total	2016 - 2020 TIP	Phase	2020 Total	2021 - 2025	20 Phase	25 Project 2026 - Cost 2030	Phase	2030 Projec Cos	t 2031 - t 2040	2040 Project Phase Cost		Unfunded Project Cost
16	Innovation Way North / Dowden Rd Ext	SR 417	SR 528 / Beachline Exwy	New 4 Lane Roadway	3.20	\$ 3,087 \$ 4,630 \$ 6,173 \$ 22,048	PD&E PE ROW CST	35,938	\$ 3,519 \$ 5,278 \$ 7,038 \$ -	PD&E PE ROW CST	15,835	\$ - \$ - \$ - \$ 28,001	\$ CST	28,001		s -		s -	s	
17	SR 46	SR 415	CR 426	Safety Improvements - Phase 1	7.50	\$ 126 \$ 189 \$ 252 \$ 900	PD&E PE ROW CST	1,467	\$ - \$ - \$ - \$ -	PD&E PE ROW CST	-	\$ 152 \$ 229 \$ 320 \$ 1,143	PD&E PE ROW CST	1,844		s -		s -	s	
18	SR 436	Newburyport Ave	CR 427/Ronald Reagan Blvd	Intersection Improvements	1.00	\$ 49 \$ 74 \$ 98 \$ 350	PD&E PE ROW CST	571	\$ - \$ - \$ -	PD&E PE ROW CST	-	\$ 59 \$ 89 \$ 124 \$ 445	PD&E PE ROW CST	717				s -	s	
19	SR 15/Conway Rd	at Gatlin Ave		Add Turn Lanes	1.00	\$ 42 \$ 63 \$ 84 \$ 300	PD&E PE ROW CST	489	\$ - \$ - \$ -	PD&E PE ROW CST	-	\$ 51 \$ 76 \$ 107 \$ 381	PD&E PE ROW CST	615				s -	s	
20	SR 500/US 441	at Piedmont Wekiva Rd	0	Add Turn Lanes	1.00	\$ 49 \$ 74 \$ 98 \$ 350	PD&E PE ROW CST	571	\$ - \$ - \$ -	PD&E PE ROW CST	-	\$ 59 \$ 89 \$ 124 \$ 445	PD&E PE ROW CST	717				s -	s	
21	SR 424/Edgewater Dr	at SR 423/Lee Rd	0	Add Turn Lanes	1.00	\$ 42 \$ 63 \$ 84 \$ 300	PD&E PE ROW CST	489	\$ - \$ - \$ -	PD&E PE ROW CST	-	\$ 51 \$ 76 \$ 107 \$ 381	PD&E PE ROW CST	615				s -	s	
22	SR 500/US 441	at Plymouth Sorrento Rd	0	Add Turn Lanes	1.00	\$ 42 \$ 63 \$ 84 \$ 300	PD&E PE ROW CST	489	\$ - \$ - \$ -	PD&E PE ROW CST	-	\$ 51 \$ 76 \$ 107 \$ 381	PD&E PE ROW CST	615				s -	s	
23	SR 527/Orange Ave	SR 482/Sand Lake Rd	SR 15/Hoffner Ave	Multimodal Context/Sensitive Improvements	1.80	\$ 504 \$ 756 \$ - \$ 3,600	PD&E PE ROW CST	4,860	\$ - \$ - \$ -	PD&E PE ROW CST	-	\$ 610 \$ 915 \$ - \$ 4,572	PD&E PE \$	6,097				s -	s	
24	SR 434/Alafaya Tr	SR 50	McCulloch Rd	Multimodal Context/Sensitive Improvements	3.00	\$ 840 \$ 1,260 \$ - \$ 6,000	PD&E PE ROW CST	8,100	\$ - \$ - \$ -	PD&E PE ROW CST	-	\$ 1,016 \$ 1,525 \$ - \$ 7,620	PD&E PE \$ CST	10,161				s -	s	
25	SR 424/Edgewater Dr	at SR 426/Fairbanks Ave	0	Add Turn Lanes	1.00	\$ 42 \$ 63 \$ 84 \$ 300	PD&E PE ROW CST	489	\$ - \$ - \$ -	PD&E PE ROW CST	-	\$ 51 \$ 76 \$ 107 \$ 381	PD&E PE ROW CST	615				s -	s	
26	SR 426/Aloma Ave	SR 436	Orange/Seminole Co. Line	Multimodal Context/Sensitive Improvements	1.50	\$ 420 \$ 630 \$ - \$ 3,000	PD&E PE ROW CST	4,050	\$ - \$ - \$ -	PD&E PE ROW CST	-	\$ 508 \$ 762 \$ - \$ 3,810	PD&E PE \$	5,081				s -	s	
27	SR 423/Lee Rd	at I-4	0	Add Turn Lanes	1.00	\$ 42 \$ 63 \$ 84 \$ 300	PD&E PE ROW CST	489	\$ - \$ - \$ -	PD&E PE ROW CST	-	\$ 51 \$ 76 \$ 107 \$ 381	PD&E PE ROW CST	615		s -		s -	s	
28	SR 50	N Tampa Ave	Hughey Ave	Multimodal Context/Sensitive Improvements	1.40	\$ 392 \$ 588 \$ - \$ 2,800	PD&E PE ROW CST	3,780	S - S - S -	PD&E PE ROW CST	-	\$ 474 \$ 711 \$ - \$ 3,556	PD&E PE \$ CST	4,742		· .		s -	s	
29	SR 500/US 441	US 192	Osceola Pkwy	Multimodal Context/Sensitive Improvements	2.25	\$ 630 \$ 945 \$ - \$ 4,500	PD&E PE ROW CST	6,075	s - s - s -	PD&E PE ROW CST	-	\$ 762 \$ 1,143 \$ - \$ 5,715	PD&E PE \$ CST	7,621		s -		s -	s	
30	SR 527/Orange Ave	Pineloch Ave	Anderson St	Multimodal Context/Sensitive Improvements	1.80	\$ 504 \$ 756 \$ - \$ 3,600	PD&E PE ROW CST	4,860	\$ - \$ - \$ - \$ -	PD&E PE ROW CST	-	\$ 610 \$ 915 \$ - \$ 4,572	PD&E PE \$ CST	6,097		s -		s -	s	

MetroPlan Orlando

YEAR 2040 LONG RANGE TRANSPORTATION PLAN Priority Project Costs (\$000's) by Phase Year of Expenditure (YOE)

													Budget I	Allocation	by Yea	r (\$000's)				
Priority	Roadway	From	То	Improvement	Distance / Units:	2015 LRE	Phase	2015 Tota	2016 - 2020 TIP	Phase	2020 Total	2021 - 2025	Phase	2025 Project 2 Cost 2	2026 - 2030	2 Phase	030 Project Cost	2031 - 2040	Phase	2040 Project Cost	Unfunde Phase Project Cos
31	SR 527/Orange Ave	SR 50	Princeton St	Multimodal Context/Sensitive Improvements	1.30	\$ 364 \$ 546 \$ - \$ 2,600	PD&E PE ROW CST	3,510	s - s - s -	PD&E PE ROW CST	-	\$ 440 \$ 661 \$ - \$ 3,302	PD&E PE S	4,403		s	-		s		s -
32	US 17/92	SR 50	Princeton St	Multimodal Context/Sensitive Improvements	1.20	\$ 336 \$ 504 \$ - \$ 2,400	PD&E PE ROW CST	3,240	s - s - s -	PD&E PE ROW CST	-	\$ 407 \$ 610 \$ - \$ 3,048	PD&E PE \$	4,064		\$	-		s		s -
33	SR 15/600/US 17/92 &Lee Rd Ext	Norfolk Ave SR15/600/US 17/92	Monroe St/Denning Dr	Constr medians/improve Intersection/Extend Road	2.25	\$ 2,170 \$ 3,256 \$ 4,341 \$ 15,503	PD&E PE ROW CST	\$ 25,269	S - S - S -	PD&E PE ROW CST	-	\$ 2,626 \$ 3,939 \$ - \$ -	PD&E PE \$	6,565	\$ - \$ - \$ 6,511 \$ 23,254	ROW S	29,765		s		s -
34	SR 46	SR 415	CR 426	Widen to 4 Lanes - Phase 2	7.50	\$ 5,303 \$ 7,954 \$ 10,605 \$ 37,875	PD&E PE ROW CST	61,736	S - S - S -	PD&E PE ROW CST	-	\$ 6,416 \$ 9,624 \$ - \$ -	PD&E PE \$	16,040	\$ - \$ - \$ 15,908 \$ 56,813	ROW S	72,720		s		s .
35	John Young Pkwy	Pleasant Hill Rd	Portage St	Widen to 6 Lanes	2.20	\$ 1,412 \$ 2,118 \$ 2,824 \$ 10,087	PD&E PE ROW CST	16,442	s - s - s -	PD&E PE ROW CST	-	\$ 1,709 \$ 2,563 \$ - \$ -	PD&E PE \$	4,272	\$ - \$ - \$ 4,237 \$ 15,131	ROW S	19,367		s		s .
36	SR 535	US 192	Orange/Osceola Co. Line	Widen to 6 Lanes (2 miles)	2.00	\$ 1,284 \$ 1,926 \$ 2,568 \$ 9,170	CST	\$ 14,947	S - S - S -	PD&E PE ROW CST	-	\$ 1,553 \$ 2,330 \$ - \$ -	PD&E PE \$	3,883	\$ - \$ - \$ 3,851 \$ 13,755	ROW S	17,606		s		s .
37	SR 535	Orange/Osceola Co. Line	1-4	Widen to 8 Lanes (1.5 miles)	1.50	\$ 1,110 \$ 1,665 \$ 2,220 \$ 7,928	CST	12,922	S - S - S -	PD&E PE ROW CST	-	\$ 1,343 \$ 2,014 \$ - \$ -	PD&E PE \$	3,357	\$ - \$ - \$ 3,330 \$ 11,891	ROW S	15,221		s		s .
38	SR 438/Silver Star Rd	SR 429	Bluford Ave	Widen to 4 Lanes	0.90	\$ 636 \$ 954 \$ 1,273 \$ 4,545	PD&E PE ROW CST	7,408	S - S - S -	PD&E PE ROW CST	-	\$ 770 \$ 1,155 \$ - \$ -	PD&E PE \$	1,925	\$ - \$ - \$ 1,909 \$ 6,818	ROW S	8,726		s		s .
39	SR 436	US 17/92	Wilshire Dr	Widen to 8 Lanes/Multimodal Context/Sensitive Imp	1.00	\$ 740 \$ 1,110 \$ 1,480 \$ 5,285	PD&E PE ROW CST	8,615	\$ - \$ - \$ -	PD&E PE ROW CST	-	\$ 895 \$ 1,343 \$ - \$ -	PD&E PE \$	2,238	\$ - \$ - \$ 2,220 \$ 7,928	ROW S	10,147		s		s .
40	SR 434	SR 417	Mitchell Hammock Rd	Widen to 4 Lanes	3.60	\$ 2,545 \$ 3,818 \$ 5,090 \$ 18,180	CST	\$ 29,633	\$ - \$ - \$ -	PD&E PE ROW CST	-	\$ 3,080 \$ 4,620 \$ - \$ -	PD&E PE \$	7,699	\$ - \$ - \$ 7,636 \$ 27,270	ROW S	34,906		s		s .
41	US 17/92	SR 417	SR 46/1st St	Multimodal Context/Sensitive Improvements	2.80	\$ 784 \$ 1,176 \$ - \$ 5,600	PD&E PE ROW CST	7,560	\$ - \$ - \$ - \$ -	PD&E PE ROW CST	-	\$ 949 \$ 1,423 \$ - \$ -	PD&E PE \$	2,372	s - s - s - \$ 8,400	\$ CST	8,400		s		s .
42	SR 436	Orlando International Airport	Orange/Seminole Co. Line	Multimodal/Context/Sensitive Improvements to incl BRT	11.00	\$ 3,080 \$ 4,620 \$ - \$ 22,000	PD&E PE ROW CST	\$ 29,700	S - S - S -	PD&E PE ROW CST	-	\$ 3,727 \$ 5,590 \$ - \$ -	PD&E PE \$	9,317	s - s - s - s 33,000	\$ CST	33,000		s		s .
43	SR 436	1-4	US 17/92	Multimodal Context/Sensitive Improvements	3.00	\$ 840 \$ 1,260 \$ - \$ 6,000	PD&E PE ROW CST	8,100	\$ - \$ - \$ -	PD&E PE ROW CST	-	\$ 1,016 \$ 1,525 \$ - \$ -	PD&E PE \$	2,541	s - s - s - \$ 9,000	\$ CST	9,000		s		s .
44	SR 551/Goldenrod Rd	SR 408	SR 50	Multimodal Context/Sensitive Improvements	2.00	\$ 560 \$ 840 \$ - \$ 4,000	PD&E PE ROW CST	5,400	\$ - \$ - \$ -	PD&E PE ROW CST	-	\$ 678 \$ 1,016 \$ - \$ -	PD&E PE \$	1,694	s - s - s - \$ 6,000	\$ CST	6,000		s		s .
45	SR 50	Orange Ave	Bumby Ave	Multimodal Context/Sensitive Improvements	1.50	\$ 420 \$ 630 \$ - \$ 3,000	PD&E PE ROW CST	4,050	\$ - \$ - \$ -	PD&E PE ROW CST	-	\$ 508 \$ 762 \$ - \$ -	PD&E PE \$	1,271	s - s - s - \$ 4,500	\$ CST	4,500		s	-	s .

MetroPlan Orlando YEAR 2040 LONG RANGE TRANSPORTATION PLAN Priority Project Costs (\$000's) by Phase Year of Expenditure (YOE)

												Budget	Allocation	n by Yea	r (\$000	's)				
Priority	Roadway	From	То	Improvement	Distance / Units:	2015 LRE Pha	ase 2015 Tota	2016 - I 2020 TIP	Phase 2020		21 - 25	Phase	2025 Project : Cost :	2026 - 2030	Phase	2030 Projec Cos	t 2031 - t 2040	Phase	2040 Project Cost	Unfunded Phase Project Cost
46	US 17/92	Shepard Rd	Dog Track Rd	Multimodal Context/Sensitive Improvements	2.50	\$ - R	PE \$ 6,750	s - s - s -	PD&E PE ROW CST	- s - s	847 1,271 -	PD&E PE	\$ 2,118	\$ - \$ - \$ - \$ 7,500	CST	\$ 7,500			s -	s -
47	SR 436	Orlando International Airport	Orange/Seminole Co. Line	Multimodal Context/Sensitive Improvements	11.00	\$ 4,620 \$ - R	PE \$ 29,700	s - s - s -	PD&E PE ROW CST	- - - - - -	3,727 5,590 -	PD&E PE	\$ 9,317	s - s - s - s 33,000	CST	\$ 33,000			s -	s -
48	SR 436	Wilshire Dr	Orange/Seminole Co. Line	Multimodal Context/Sensitive Improvements	3.50	\$ 1,470 \$ - R	PE \$ 9,450	s - s - s -	PD&E PE ROW CST	- - - - - - -	1,186 1,779	PD&E PE	\$ 2,965	S - S - S - S 10,500	CST	\$ 10,500			s -	s -
49	SR 482/Sand Lake Rd	SR 500/US 441	SR 527/Orange Ave	Multimodal Context/Sensitive Improvements	2.30	\$ 966 \$ - R	PE \$ 6,210	s - s - s -	PD&E PE ROW CST	- s s	779 1,169 -	PD&E PE	\$ 1,948	s - s - s - \$ 6,900	CST	\$ 6,900			s -	s -
50	SR 50	Bumby Ave	Old Cheney Hwy	Multimodal Context/Sensitive Improvements	1.90	\$ 798 \$ - R	PE \$ 5,130	s - s - s -	PD&E PE ROW CST	- - s	644 966 -	PD&E PE	\$ 1,609	s - s - s - \$ 5,700	CST	\$ 5,700			s -	s -
51	SR 500/US 441	1-4	SR 50	Multimodal Context/Sensitive Improvements	3.00	\$ 1,260 \$ - R	PE \$ 8,100	s - s - s -	PD&E PE ROW CST	- - - - - -	1,016 1,525 -	PD&E PE	\$ 2,541	s - s - s - s 9,000	CST	\$ 9,000			s -	s -
52	SR 435/Kirkman Rd	SR 482/Sand Lake Rd	SR 50	Multimodal Context/Sensitive Improvements	7.00	\$ 2,940 \$ - Ri \$ 14,000	PE \$ 18,900	s - s - s -	PD&E PE ROW CST	s s s	2,372 3,557 -	PD&E PE	\$ 5,929	s - ! s - s - s 21,000	CST CST	\$ 21,000			s -	s -
53	SR 434	Maitland Blvd	SR 436	Multimodal Context/Sensitive Improvements	2.00	\$ 840 \$ - R \$ 4,000	PE \$ 5,400	s - s - s -	PD&E PE ROW CST	- s s	678 1,016 -	PD&E PE	\$ 1,694	s - s - s - \$ 6,000	CST	\$ 6,000			s -	s -
54	US 17/92	Lake Mary Blvd	Airport Rd	Widen to 6 Lanes	1.00	\$ 963 \$ 1,284 R	PE \$ 7,474	s - s - s -	PD&E PE ROW CST	- s s	777 1,165 -	PD&E PE	\$ 1,942	\$ - \$ - \$ 1,926 \$ 6,878	ROW	\$ 8,803			s -	s -
55	SR 500/US 441	SR 50	Clarcona-Ocoee Rd	Convert roadway segment from rural to urban	4.80	\$ 1,084 \$ - R	PE \$ 6,966	s - s - s -	PD&E PE ROW CST	- - s	874 1,311 -	PD&E PE	\$ 2,185	s - s - s - \$ 7,740	CST	\$ 7,740			s -	s -
56	SR 50	SR 435/Kirkman Rd	N Tampa Ave	Multimodal Context/Sensitive Improvements	3.10	\$ 1,302 \$ - R	PE \$ 8,370	s - s - s -	PD&E PE ROW CST	- - - - - -	1,050 1,575 -	PD&E PE	\$ 2,626	s - s - s - \$ 9,300	CST	\$ 9,300			s -	s -
57	SR 434	SR 436	Montgomery Rd	Widen to 6 Lanes	2.50	\$ 2,407 \$ 3,210 R	PE \$ 18,684	s - s - s -	PD&E PE ROW CST	- - - - - -	1,942 2,913 -	PD&E PE	\$ 4,854	\$ - \$ - \$ 4,814 \$ 17,194	ROW	\$ 22,008			s -	s -
58	US 17/92	at Pleasant Hill Rd	0	Inters Improv -Potent Flyover/Crossover Diverted Left turn lanes	1.00	\$ 6,300 \$ 8,400 R	PE \$ 48,900	S - S - S -	PD&E PE ROW CST	s s s	5,082 7,623 -	PD&E PE	\$ 12,705	\$ - \$ - \$ 12,600 \$ 45,000	ROW CST	\$ 57,600			s -	s -
59	SR 414	Orange Co. Line	SR 434/Forest City Rd Ramps	Widen to 6 Lanes	1.13	\$ 1,088 \$ 1,451 R	PE \$ 8,445	S - S - S -	PD&E PE ROW CST				s -	\$ 994 \$ 1,491 \$ - \$ -	PD&E PE	\$ 2,484	\$ - \$ - \$ 2,771 \$ 9,896		\$ 12,667	s -
60	North-South Rd	Osceola County Line	Wewahootee Rd	New 4 Lane	5.30	\$ 7,669 \$ 10,225 R	PE \$ 59,523	s - s - s -	PD&E PE ROW CST	-			s -	\$ 7,004 \$ 10,506 \$ - \$ -	PD&E PE	\$ 17,510	\$ - \$ - \$ 19,529 \$ 69,747	KUW	\$ 89,277	s -

MetroPlan Orlando

YEAR 2040 LONG RANGE TRANSPORTATION PLAN Priority Project Costs (\$000's) by Phase Year of Expenditure (YOE)

													Budget	Allocation	n by Year	- (\$000's	s)				
Priority	Roadway	From T		Improvement	Distance / Units:	2015 LRE	Phase		2016 - I 2020 TIP	Phase		2021 - 2025	Phase	2025 Project Cost	2026 - 2030	Phase 2	030 Project 2 Cost 2	2031 - 2040	Phase 20	040 Project Cost	Unfunded Phase Project Cost
61	Orange Ave	Osceola County Line	Town Center Blvd	Widen to 4 Lanes	1.22	\$ 863 \$ 1,294 \$ 1,725 \$ 6,161	CST	\$ 10,042	s - s - s -	CST	\$ -			-	\$ 1,182 \$ 1,773 \$ • \$ •	PD&E PE \$	2,954	\$ - \$ - \$ 3,295 \$ 11,768	ROW \$	15,062	s -
62	Goldsboro Community Gateway	SR 46	Persimmon Ave. / 8th St.	New 2 Lane Access Road	0.52	\$ 349 \$ 524 \$ 699 \$ 2,496	PD&E PE ROW CST	\$ 4,068	S - S - S -	PE ROW CST	\$ -		5	-	\$ 479 \$ 718 \$ - \$ -	PD&E PE \$	1,197	\$ - \$ - \$ 1,335 \$ 4,767	ROW \$	6,102	s -
63	Dillard St.	SR 50	Plant St.	4 Lanes to 2 Lanes Multimodal Context Sensitive Project	1.00	\$ 280 \$ 420 \$ - \$ 2,000	PD&E PE ROW CST	\$ 2,700	s - s - s -	PD&E PE ROW CST	\$ -				\$ 384 \$ 575 \$ - \$ -	PD&E PE \$	959	\$ - \$ - \$ - \$ 3,820	\$ CST	3,820	s -
64	SR 419	Edgemon Ave	US 17-92	Widen to 4 Lanes	1.63	\$ 1,152 \$ 1,729 \$ 2,305 \$ 8,232	CST	\$ 13,417	s - s - s -	PD&E PE ROW CST	\$ -		5		\$ 1,579 \$ 2,368 \$ - \$ -	PD&E PE \$	3,947	\$ - \$ - \$ 4,402 \$ 15,722	ROW \$	20,124	\$.
65	SR 434	CR 427/Ronald Reagan Blvd	Rangeline Rd	Widen to 6 Lanes	0.96	\$ 616 \$ 924 \$ 1,232 \$ 4,402	PD&E PE ROW CST	\$ 7,175	s - s - s -	PD&E PE ROW CST	\$ -				\$ 844 \$ 1,266 \$ - \$ -	PD&E PE \$	2,111	\$ - \$ - \$ 2,354 \$ 8,407	ROW \$	10,761	s -
66	SR 434	SR 417	Mitchell Hammock Rd	Widen to 4 Lanes	3.60	\$ 2,545 \$ 3,818 \$ 5,090 \$ 18,180	PD&E PE ROW CST	\$ 29,633	s - s - s -	PD&E PE ROW CST	\$ -					s		\$ 3,971 \$ 7,292 \$ 9,723 \$ 34,724	PD&E PE ROW CST	55,709	s -
67	SR 436	US 17-92	Wilshire Dr	Widen to 8 Lanes	1.02	\$ 755 \$ 1,132 \$ 1,509 \$ 5,391	CST	\$ 8,787	s - s - s -	ROW	\$ -		2			s		\$ 1,177 \$ 2,162 \$ 2,883 \$ 10,296	PD&E PE ROW \$	16,519	\$.
68	SR 426	Orange Co. Line/Old Howell Branch Rd	Tuskawilla Rd	Widen to 6 Lanes	1.15	\$ 738 \$ 1,107 \$ 1,476 \$ 5,273	PD&E PE ROW CST	\$ 8,595	\$ - \$ - \$ -		\$ -		2			\$		\$ 1,152 \$ 2,115 \$ 2,820 \$ 10,071	PD&E PE ROW CST	16,157	s ·
69	US 17-92	Lake Mary Blvd S	SR 417 (Greeneway)	Widen to 6 Lanes	1.06	\$ 680 \$ 1,021 \$ 1,361 \$ 4,860	CST	\$ 7,922	\$ - \$ - \$ -	ROW	\$ -		2			\$		\$ 1,061 \$ 1,949 \$ 2,599 \$ 9,283	PD&E PE ROW \$	14,893	s .
70	US 441 (Orange Blossom Tr)	SR 50 (Colonial Dr)	John Young Pkwy	Widen to 6 Lanes	3.63	\$ 2,330 \$ 3,495 \$ 4,660 \$ 16,644	CST	\$ 27,129	\$ - \$ - \$ -	ROW	\$ -		\$			\$		\$ 3,635 \$ 6,676 \$ 8,901 \$ 31,789	PD&E PE ROW \$	51,001	s ·
71	SR 434	Wekiva Springs Rd/Montgomery Rd	SR 436	Widen to 6 Lanes	2.50	\$ 1,605 \$ 2,407 \$ 3,210 \$ 11,463	PD&E PE ROW CST	\$ 18,684	\$ - \$ - \$ -		\$ -		2			\$		\$ 2,503 \$ 4,598 \$ 6,130 \$ 21,893	PD&E PE ROW CST	35,125	s .
72	Conway Rd	Judge Rd	Hoffner Rd	Widen to 6 Lanes	1.00	\$ 642 \$ 963 \$ 1,284 \$ 4,585	PD&E PE ROW CST	\$ 7,474	s - s - s -	PE	\$ -		2			s		\$ 1,001 \$ 1,839 \$ 2,452 \$ 8,757	PD&E PE ROW \$	14,050	\$.
73	SR 434	Edgemon Ave	US 17-92	Widen to 6 Lanes	1.06	\$ 680 \$ 1,021 \$ 1,361 \$ 4,860	PD&E PE ROW CST	\$ 7,922	s - s - s -	PD&E PE ROW CST	\$ -		5			s	-	\$ 1,061 \$ 1,949 \$ 2,599 \$ 9,283	PD&E PE ROW \$	14,893	\$.
74	SR 46	Monroe Rd	Airport Blvd	Widen to 6 Lanes	1.50	\$ 963 \$ 1,444 \$ 1,926 \$ 6,878	CST	\$ 11,210	s - s - s -	PD&E PE ROW CST	\$ -		\$			s		\$ 1,502 \$ 2,759 \$ 3,678 \$ 13,136	PD&E PE ROW \$	21,075	\$ -
75	SR 46	SR 415	CR 426	Widen to 4 Lanes	7.50	\$ 5,303 \$ 7,954 \$ 10,605 \$ 37,875	PD&E PE ROW CST	\$ 61,736	\$ - \$ - \$ - \$ -	PD&E PE ROW CST	\$ -		\$			s		\$ 8,272 \$ 15,192 \$ 20,256 \$ 72,341	PD&E PE ROW CST	116,060	ş .

MetroPlan Orlando

YEAR 2040 LONG RANGE TRANSPORTATION PLAN Priority Project Costs (\$000's) by Phase Year of Expenditure (YOE)

													Budget Allocatio	on by Y	ear (\$000's)				
Priority	Roadway	From	То	Improvement	Distance / Units:	2015 LRE	Phase		2016 - 1 2020 TIP	Phase		2021 - 2025	2025 Projec Phase Cos	t 2026 - t 2030	Phase 2	030 Project Cost	2031 - 2040	20 Phase	40 Project Cost	Unfunded Phase Project Cost
76	SR 436	Orange Co. Line	East of Lake Harriet Dr	Widen to 8 Lanes	2.40	\$ 1,776 \$ 2,664 \$ 3,552 \$ 12,684	CST	\$ 20,675	s -	ROW	\$ -		s .		s		\$ 2,770 \$ 5,088 \$ 6,783 \$ 24,226	PD&E PE ROW CST	38,868	\$ ·
77	SR 436	Weathersfield Ave	Lynchfield Ave	Add EB Lane	0.50	\$ 14 \$ 21 \$ 28 \$ 100	PD&E PE ROW CST	\$ 163	\$ - \$ - \$ -	PE ROW CST	\$ -		s -		s		\$ 22 \$ 40 \$ 53 \$ 191	PD&E PE ROW \$	306	\$.
78	Conway Rd	McCoy Rd	Judge Rd	Widen to 6 Lanes	0.82	\$ 526 \$ 790 \$ 1,053 \$ 3,760	PD&E PE ROW CST	\$ 6,128	\$ - \$ - \$ -	PD&E PE ROW CST	\$ -		s -		s		\$ 821 \$ 1,508 \$ 2,011 \$ 7,181	PD&E PE ROW CST	11,521	\$ ·
79	Plant St (SR 438)	9th St	West Crown Point Ro	Widen to 4 Lanes	1.95	\$ 1,379 \$ 2,068 \$ 2,757 \$ 9,848	PD&E PE ROW CST	\$ 16,051	\$ - \$ - \$ -	PD&E PE ROW CST	\$ -		s -		s		\$ 2,151 \$ 3,950 \$ 5,266 \$ 18,809	PD&E PE ROW ST	30,176	\$ -
80	Vineland Rd (SR 535)	US 192	Orange County Line	Widen to 6 Lanes	1.06	\$ 680 \$ 1,021 \$ 1,361 \$ 4,860	PD&E PE ROW CST	\$ 7,922	\$ - \$ - \$ -	PD&E PE ROW CST	\$ -		s -		s		\$ 1,061 \$ 1,949 \$ 2,599 \$ 9,283	PD&E PE ROW CST	14,893	\$ -
81	SR 60	US 441	SR 91 (Florida's Turnpike)	Widen to 6 Lanes	0.40	\$ 257 \$ 385 \$ 514 \$ 1,834	PD&E PE ROW CST	\$ 2,989	S - S - S -		\$ -		s -		s		\$ 401 \$ 736 \$ 981 \$ 3,503	PD&E PE ROW CST	5,620	s -
82	US 17-92	Polk County Line	CR 532 (Osceola- Polk Line Rd)	Widen to 4 Lanes	0.94	\$ 665 \$ 997 \$ 1,329 \$ 4,747	PD&E PE ROW CST	\$ 7,738	\$ - \$ - \$ -	ROW	\$ -		s -		s		\$ 1,037 \$ 1,904 \$ 2,539 \$ 9,067	PD&E PE ROW \$	14,546	\$ -
83	US 17-92	CR 532 (Osceola- Polk Line Rd)	Old Tampa Hwy	Widen to 4 Lanes	0.67	\$ 474 \$ 711 \$ 947 \$ 3,384	PD&E PE ROW CST	\$ 5,515	\$ - \$ - \$ -	ROW	\$ -		s -		s		\$ 739 \$ 1,357 \$ 1,809 \$ 6,462	PD&E PE ROW CST	10,368	\$ -
84	US 17-92	Old Tampa Hwy	Poinciana Blvd	Widen to 4 Lanes	2.86	\$ 2,022 \$ 3,033 \$ 4,044 \$ 14,443	PD&E PE ROW CST	\$ 23,542	\$ - \$ - \$ -	ROW	\$ -		s -		s		\$ 3,154 \$ 5,793 \$ 7,724 \$ 27,586	PD&E PE ROW ST	44,258	\$.
85	US 17-92	Poinciana Blvd	Ham Brown Rd	Widen to 4 Lanes	1.47	\$ 1,039 \$ 1,559 \$ 2,079 \$ 7,424	PD&E PE ROW CST	\$ 12,100	\$ - \$ - \$ -	ROW	\$ -		s -		s		\$ 1,621 \$ 2,978 \$ 3,970 \$ 14,179	PD&E PE ROW ST	22,748	s ·
86	US 17-92	Ham Brown Rd	Pleasant Hill Rd	Widen to 6 Lanes	1.65	\$ 1,059 \$ 1,589 \$ 2,118 \$ 7,565	PD&E PE ROW CST	\$ 12,331	\$ - \$ - \$ -	PE	\$ -		s -		s		\$ 1,652 \$ 3,034 \$ 4,046 \$ 14,450	PD&E PE ROW CST	23,182	s ·
87	US 17/92 John Young Pkwy	Portage St	US 192/Vine St	Widen to 6 Lanes	1.11	\$ 713 \$ 1,069 \$ 1,425 \$ 5,089	PD&E PE ROW CST	\$ 8,296	\$ - \$ - \$ -	PE	\$ -		s -		s		\$ 1,112 \$ 2,041 \$ 2,722 \$ 9,721	PD&E PE ROW \$	15,595	\$ -
88	US 192	Nova Rd (CR 532)	Pine Grove Rd	Widen to 6 Lanes	1.29	\$ 828 \$ 1,242 \$ 1,656 \$ 5,915	PD&E PE ROW CST	\$ 9,641	\$ - \$ - \$ -	PD&E PE ROW CST	\$ -		s .		s		\$ 1,292 \$ 2,372 \$ 3,163 \$ 11,297	PD&E PE ROW CST	18,124	\$ -
89	US 441	W Columbia Ave	Carroll St	Multimodal Context/Sensitive Improvements	1.20	\$ 336 \$ 504 \$ - \$ 2,400	PD&E PE ROW CST	\$ 3,240	\$ - \$ - \$ -	PD&E PE ROW CST	\$ -		s -		s		\$ 524 \$ 963 \$ - \$ 4,584	PD&E PE \$ CST	6,071	\$ -
90	US 441	US 192	W Columbia Ave	Multimodal Context/Sensitive Improvements	0.29	\$ 81 \$ 122 \$ - \$ 580	PD&E PE ROW CST	\$ 783	\$ - \$ - \$ -	PD&E PE ROW CST	\$ -		s -		s		\$ 127 \$ 233 \$ - \$ 1,108	PD&E PE \$ CST	1,467	\$ -

MetroPian Orlando YEAR 2040 LONG RANGE TRANSPORTATION PLAN Priority Project Costs (\$000's) by Phase Year of Expenditure (YOE)

91 US 441 Carroll St Osceola Pkwy Multimodal Context/Sensitive Improvements 0.76										Budget Allocation	n by Year (\$000's)			
1	Priority	Roadway	From	То	Improvement		20 2015 LRE Phase 2015 Total 20:	116 - 120 TIP Phase	2021 - 2020 Total 2025	2025 Project	2026 - 2030 Project 2		Unfunded	Unfunded Phase Project Cost
Q2	91	US 441	Carroll St	Osceola Pkwy		0.76	\$ 319 PE \$ - ROW \$ 2,052 S	- PE ROW \$	-	s -	s .	\$ 610 PE \$. 3,845		s -
SR 60 Polk Co. Line U5 411 Widen to 4 Lanes 19.68 \$ 2.207 \$ 16.996 \$	92	US 441	Osceola Pkwy	Orange Co. Line		0.71	\$ 298 PE \$ - ROW \$ 1,917 S	- PE . ROW \$	-	s -	s .	\$ 570 PE \$. \$ 3,592		ş .
### Capacity Program Estimates (Table 1) Capacity Program Estimates (Table 2) That Funds - Road Ranging Coll Funds THA Funds - Road Ranging Coll Funds THA Funds - Road Ranging Coll Funds That Funds (Tranit - 13%) That Funds (Tranit - 13%) That Funds (Road - 13%) That Funds (Road - 13%) That Funds (Tranit - 13%) The Funds (Tranit -	93	SR 60	Polk Co. Line	US 441	Widen to 4 Lanes	19.68	\$ 20,871 PE \$ 27,828 ROW \$ 161,996 S	- PE . ROW \$	-	s -	s .		\$ 63,168	ROW \$ 291,603
Transit Crable 1) Capacity Program Estimates (Table 1) Capacity Program Estimates (Table 2) That Aurida - Assa Ranger (S. Marinda Program) That Funds (Transit 1738)							•			1.21	1.37	1.56		1.85
Budget \$ \$ \$ \$ \$ \$ \$ \$ \$ \$ \$ \$ \$ \$ \$ \$ \$ \$ \$						Inflation Rates								2.27
Budget + Carry Forward Romaining Budget \$ \$. \$ \$. \$ 977.600 \$ \$. \$. \$. \$. \$. \$. \$. \$. \$.					Year of Expenditure	(YOE) Total Cost	\$ 1,249,372 \$		346,495 \$	263,846	\$ 505,571	\$ 800,179		\$ 291,603
Project Cost \$ \$. \$. \$. \$. \$. \$. \$. \$. \$.									- s				←	
Remaining Budget S					Budget + Carry Forward F									
Capacity Program Estimates (Table 1) Other Arterial Construction/ROW \$ 2021-2025 2026-2030 2031-2040 Other Arterial Construction/ROW \$ 305,800 \$ 337,400 \$ 738,100 Transit \$ 200,500 \$ 201,000 \$ 442,000 TMA Estimates (Table 2) Total TMA Funds Total TMA Funds \$ 123,200 \$ 123,200 \$ 246,400 TMA Funds-Road Rampers (0.5 Million per Year) \$ 3,175 \$ 3,750 \$ 4,775 TMA Funds-Capacity \$ 120,000 \$ 119,600 \$ 241,655 TMA Funds (Highway - 348) \$ 40,808.50 \$ 40,613 \$ 82,152.50 TMA Funds (Transit - 318) \$ 126,004 \$ 128,004 \$ 128,000 \$ 246,600 TMA Funds (Transit - 318) \$ 126,004 \$ 128,004 \$ 128,000 \$ 241,055 TMA Funds (Transit - 318) \$ 126,004 \$ 128,004 \$ 128,000 \$ 241,055 TMA Funds (Transit - 318) \$ 126,004 \$ 128,004 \$ 128,000 \$ 248,0							5							
S 356,800 \$ 337,400 \$ 738,100 \$ 738,100 \$ 738,100 \$ 738,100 \$ 738,100 \$ 738,100 \$ 742,000														
Transit \$ 200,500 \$ 210,800 \$ 442,000 TMA Estimates (Table 2) Total TIMA Funds \$ 123,200 \$ 123,200 \$ 246,400 TIMA Funds - Road Rangers (0.5 Million per Year) \$ 3,175 \$ 3,750 \$ 4,775 TMA Funds - Capacity \$ 120,005 \$ 119,450 \$ 241,655 TMA Funds (Hymbays - 348) \$ 40,808,50 \$ 40,011 \$ 82,152,50 TMA Funds (Transit - 31%) \$ 1,869 \$ 1,889 \$ 3,820,07					Capacity Program Est	imates (Table 1)				2021-2025	2026-2030	2031-2040		
TMA Estimates (Table 2) Total TMA Funds \$ 123,200 \$ 123,200 \$ 246,400 TMA Funds - Road Rangers (0.5 Million per Year) \$ 3,175 \$ 3,750 \$ 4,775 TMA Funds - Capacity \$ 120,025 \$ 119,450 \$ 241,625 TMA Funds (Highway - 34%) \$ 40,808,50 \$ 40,613 \$ 82,152,50 TMA Funds (Highway - 34%) \$ 12,650,64 \$ 12,950,05 \$ 25,467 TMA Funds (Bike/Ped - 15%) \$ 1,898 \$ 1,899 \$ 3,820,09					Other Arterial C				\$					
Total TMA Funds (D.5 Million per Year) \$ 123,200 \$ 123,200 \$ 246,400 \$ 17MA Funds - Road Rangers (D.5 Million per Year) \$ 3,175 \$ 3,750 \$ 4,775 \$ 4,775 \$ 17MA Funds - Capacity \$ 120,025 \$ 119,450 \$ 241,625 \$ 148,605 \$ 440,808.50 \$ 440,808.50 \$ 440,808.50 \$ 440,808.50 \$ 440,808.50 \$ 440,808.50 \$ 12,550.00 \$ 12,550.00 \$ 12,550.00 \$ 12,550.00 \$ 12,550.00 \$ 1,899 \$ 1,899 \$ 1,899 \$ 1,899 \$ 3,820.09						Transit			\$	200,500	\$ 210,800	\$ 442,000		
TMA Funds - Road Rangers (0.5 Million per Year) \$ 3,175 \$ 3,750 \$ 4,775 TMA Funds - Capacity \$ 120,025 \$ 119,450 \$ 241,625 TMA Funds (Highway - 345) \$ 40,808.50 \$ 40,611 \$ 82,152.50 TMA Funds (Transit - 31%) \$ 12,650.64 \$ 12,590.03 \$ 25,467 TMA Funds (Bike/Ped - 15%) \$ 1,898 \$ 1,899 \$ 3,820.09					TMA Est	imates (Table 2)								
TMA Funds - Capacity \$ 120,025 \$ 119,450 \$ 241,625 TMA Funds (Highway - 34%) \$ 40,808,50 \$ 40,613 \$ 82,152,50 TMA Funds (Transit - 31%) \$ 12,650,44 \$ 112,900,03 \$ 25,467 TMA Funds (Bike/Ped - 15%) \$ 1,898 \$ 1,899 \$ 3,820,09									\$					
TMA Funds (Highway - 34%) \$ 40,808.50 \$ 40,613 \$ 82,152.50 TMA Funds (Transit - 31%) \$ 12,650.64 \$ 12,590.03 \$ 25,467 TMA Funds (Bites/Ped - 15%) \$ 1,899 \$ 1,899 \$ 3,220.09									\$					
TMA Funds (Transit - 31%) \$ 12,650.64 \$ 12,590.03 \$ 25,467 TMA Funds (Bike/Ped - 15%) \$ 1,898 \$ 1,899 \$ 3,820.09									\$					
TMA Funds (Bike/Ped - 15%) \$ 1,896 \$ 1,896 \$ 3,820.09									\$					
									s					
									s					

397,609 \$

378,013 \$

820,253

Total State/Federal Funds for Priority Highway Projects



Florida's Turnpike Enterprise Tentative Five-Year Work Program - FY 2019/20 through FY 2023/24 Summary of Projects FDOT District Five



DISTRICT FIVE PROJECT OVERVIEW

Florida's Turnpike Enterprise continues to make significant project investments in District Five. In FY 2018 and FY 2019, Turnpike projects total over \$396 million within Brevard, Osceola, Orange, Lake, Seminole, and Sumter Counties.

The following summarizes project phase information that is referenced in subsequent project tables.

Phase		Funding Code
ENV	Environmental	C2, C8
PDE	Project Development and Environment	21, 22
PE	Preliminary Engineering	31, 32
ROW	Right of Way	41, 43, 45, 4B
RRU	Railroad and Utilities	56, 57
CST	Construction	52, 53, 54, 58, 61, 62

Summary of Major Project Funding by Project Type

The table below summarizes the funding programmed for the major Turnpike projects in the Tentative Five-Year Work Program (FY 2019/20 through FY 2023/24) that are located in District Five.

Droject Type			Fiscal Year			5 Year Total
Project Type	FY 2020	FY 2021	FY 2022	FY 2023	FY 2024	o fear folai
New Interchange	\$2,956,000	\$7,110,000	\$56,524,000	\$1,550,000	\$0	\$68,140,000
Add Lanes & Reconstruction	\$1,243,000	\$176,961,000	\$510,097,000	\$6,900,000	\$0	\$695,201,000
Interchange Improvements	\$5,191,000	\$4,100,000	\$101,497,000	\$0	\$180,987,000	\$291,775,000
Resurfacing	\$84,986,000	\$102,544,000	\$69,187,000	\$0	\$0	\$256,717,000
Other	\$10,643,000	\$0	\$13,905,000	\$0	\$0	\$24,548,000
All-Electronic Tolling	\$15,700,000	\$0	\$0	\$0	\$0	\$15,700,000
Total	\$120,719,000	\$290,715,000	\$751,210,000	\$8,450,000	\$180,987,000	\$1,352,081,000



Florida's Turnpike Enterprise Tentative Five-Year Work Program - FY 2019/20 through FY 2023/24 Summary of Projects FDOT District Five



Summary of Major Projects by County

The major Turnpike project expenditures by county in the Tentative Five-Year Work Program are shown in the following table. The five-year funding amount for All-Electronic Tolling (AET) Phase 8 (\$15,700,000), a major regional project spanning Palm Beach, Martin, St. Lucie, and Indian River Counties in District Four, Okeechobee County in District One, and Osceola County in District Five, is included in the "Regional" row.

County		5 Year Total				
	FY 2020	FY 2021	FY 2022	FY 2023	FY 2024	o rear rotai
Lake	\$1,364,000	\$130,161,000	\$264,975,000	\$0	\$0	\$396,500,000
Orange	\$35,103,000	\$87,855,000	\$70,988,000	\$1,550,000	\$180,987,000	\$376,483,000
Osceola	\$40,558,000	\$18,098,000	\$415,247,000	\$6,900,000	\$0	\$480,803,000
Seminole	\$25,185,000	\$15,178,000	\$0	\$0	\$0	\$40,363,000
Sumter	\$2,809,000	\$39,423,000	\$0	\$0	\$0	\$42,232,000
Regional	\$15,700,000	\$0	\$0	\$0	\$0	\$15,700,000
Total	\$120,719,000	\$290,715,000	\$751,210,000	\$8,450,000	\$180,987,000	\$1,352,081,000

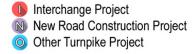
Lake County Projects



Widen the Turnpike / SR 91 between Orange / Lake County Line (MP 274.2) and Minneola (MP 279) FPN: 435785-1

The project widens a segment of the Turnpike / SR 91 between the Orange / Lake County Line and the Minneola interchange. The project will increase the number of travel lanes from four to eight. The widening includes infrastructure improvements to accommodate the future implementation of express lanes. Work includes pavement widening, and milling and resurfacing. Project Length: 4.8 miles

Phase	Fiscal Year					5 Year Total
FilaSe	FY 2020	FY 2021	FY 2022	FY 2023	FY 2024	5 Teal Total
RRU	\$20,000	\$0	\$0	\$0	\$0	\$20,000
CST	\$0	\$126,697,000	\$900,000	\$0	\$0	\$127,597,000
Total	\$20,000	\$126,697,000	\$900,000	\$0	\$0	\$127,617,000









Florida's Turnpike Enterprise Tentative Five-Year Work Program - FY 2019/20 through FY 2023/24 Summary of Projects FDOT District Five





Widen the Turnpike / SR 91 between Minneola (MP 279) and US 27 (MP 289.3) FPN: 435786-1

The project widens a segment of the Turnpike / SR 91 between the Minneola interchange and US 27. The widening will increase the number of travel lanes from four to eight. The project will increase the number of travel lanes from four to eight. The widening includes infrastructure improvements to accommodate the future implementation of express lanes. Work includes pavement widening, milling and resurfacing, and interchange improvements at Leesburg / Tavares / US 27 / SR 19 (MP 285). Project Length: 10.3 miles

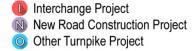
Phase	Fiscal Year					5 Voor Total
	FY 2020	FY 2021	FY 2022	FY 2023	FY 2024	5 Year Total
ROW	\$0	\$3,464,000	\$0	\$0	\$0	\$3,464,000
RRU	\$0	\$0	\$2,450,000	\$0	\$0	\$2,450,000
CST	\$0	\$0	\$248,061,000	\$0	\$0	\$248,061,000
Total	\$0	\$3,464,000	\$250,511,000	\$0	\$0	\$253,975,000



Resurface the Turnpike / SR 91 from MP 288.7 to MP 297.9 FPN: 440295-1,-2

The project resurfaces a segment of the Turnpike / SR 91 from MP 288.7 to MP 297.9. Work includes milling and resurfacing, guardrail installation, signing, and pavement marking improvements. Project Length: 9.2 miles

Dhaca	Fiscal Year					5 Voor Total
Phase	FY 2020	FY 2021	FY 2022	FY 2023	FY 2024	5 Year Total
PE	\$1,344,000	\$0	\$0	\$0	\$0	\$1,344,000
CST	\$0	\$0	\$13,564,000	\$0	\$0	\$13,564,000
Total	\$1,344,000	\$0	\$13,564,000	\$0	\$0	\$14,908,000









Orange County Projects



Widen the Turnpike / SR 91 between Clermont / SR 50 (MP 273) and Orange / Lake County Line (MP 274.2)

FPN: 435784-1

The project widens a segment of the Turnpike / SR 91 between south of Clermont / SR 50 and the Orange / Lake County Line. The project will increase the number of travel lanes from four to eight. The widening includes infrastructure improvements to accommodate the future implementation of express lanes. The project will be combined with Lake County project (FPN: 435785-1) and will extend north to Minneola (MP 278). Project Length: 1.2 miles

Dhaca		5 Voor Total				
Phase	FY 2020	FY 2021	FY 2022	FY 2023	FY 2024	5 Year Total
CST	\$0	\$46,800,000	\$2,700,000	\$0	\$0	\$49,500,000
Total	\$0	\$46,800,000	\$2,700,000	\$0	\$0	\$49,500,000



New Interchange on the Turnpike / SR 91 at Sand Lake Road / SR 482 (MP 257)

FPN: 433663-1

The project constructs a new interchange on the Turnpike / SR 91 at Sand Lake Road / SR 482. This will be a full interchange, with access to/from the Turnpike / SR 91 in both the northbound and southbound directions.

Phase			Fiscal Year			5 Year Total
	FY 2020	FY 2021	FY 2022	FY 2023	FY 2024	5 Teal Total
ENV	\$0	\$110,000	\$0	\$0	\$0	\$110,000
ROW	\$2,956,000	\$0	\$0	\$0	\$0	\$2,956,000
RRU	\$0	\$7,000,000	\$0	\$0	\$0	\$7,000,000
CST	\$0	\$0	\$56,524,000	\$1,550,000	\$0	\$58,074,000
Total	\$2,956,000	\$7,110,000	\$56,524,000	\$1,550,000	\$0	\$68,140,000



Resurface the Turnpike / SR 91 from MP 259.9 to MP 265.3

FPN: 440293-1,-2

The project resurfaces a segment of the Turnpike / SR 91 from MP 259.9 to MP 265.3. Work includes milling and resurfacing, guardrail installation, signing, and pavement marking improvements. Project Length: 5.4 miles

Phase		5 Year Total				
Filase	FY 2020	FY 2021	FY 2022	FY 2023	FY 2024	5 Teal Total
CST	\$20,329,000	\$0	\$0	\$0	\$0	\$20,329,000
Total	\$20,329,000	\$0	\$0	\$0	\$0	\$20,329,000

Interchange ProjectNew Road Construction ProjectOther Turnpike Project

P Partnership Project
R Resurfacing Project
All-Electronic Tolling (AET)

M Add Lanes Project







Resurface the Turnpike / SR 91 from MP 265.3 to MP 269.4 FPN: 439457-5

The project resurfaces a segment of the Turnpike / SR 91 from MP 265.3 to MP 269.4. Work includes milling and resurfacing, guardrail installation, signing, and pavement marking improvements. Project Length: 4.1 miles

Dhaoa		F Voor Total				
Phase	FY 2020	FY 2021	FY 2022	FY 2023	FY 2024	5 Year Total
PE	\$2,541,000	\$0	\$0	\$0	\$0	\$2,541,000
CST	\$0	\$12,462,000	\$0	\$0	\$0	\$12,462,000
Total	\$2,541,000	\$12,462,000	\$0	\$0	\$0	\$15,003,000



Resurface Western Beltway / SR 429 from MP 5.3 to MP 11

FPN: 440290-1,-2

The project resurfaces the Western Beltway / SR 429 from MP 5.3 to MP 11. Work includes milling and resurfacing, guardrail installation, signing, and pavement marking improvements. Project Length: 5.7 miles

Dhaca			Fiscal Year			5 Voor Total
Phase	FY 2020	FY 2021	FY 2022	FY 2023	FY 2024	5 Year Total
PE	\$0	\$1,242,000	\$0	\$0	\$0	\$1,242,000
CST	\$0	\$16,141,000	\$0	\$0	\$0	\$16,141,000
Total	\$0	\$17,383,000	\$0	\$0	\$0	\$17,383,000



Tandem Truck Staging Lot at Turkey Lake Service Plaza (MP 263) FPN: 441309-1

The project relocates the existing Tandem Truck Staging Lot at I-4 to the Turkey Lake Service Plaza. Work includes concrete pavement design, potential Turnpike / SR 91 northbound off-ramp widening, pond reconstruction near the Hiawassee Road overpass and within the Turkey Lake Service Plaza, roadside ditch reconstruction, and lighting improvements at the plaza.

Phase		5 Year Total				
Filase	FY 2020	FY 2021	FY 2022	FY 2023	FY 2024	5 Teal Total
CST	\$9,277,000	\$0	\$0	\$0	\$0	\$9,277,000
Total	\$9,277,000	\$0	\$0	\$0	\$0	\$9,277,000











Osceola County Projects





Widen the Turnpike / SR 91 between US 192/441 (MP 242) and Osceola Parkway (MP 248.9) FPN: 436194-1

The project widens a segment of the Turnpike / SR 91 between US 192/441 and Osceola Parkway. The project will increase the number of travel lanes from four to eight. The widening includes infrastructure improvements to accommodate the future implementation of express lanes. Work includes pavement widening, milling and resurfacing, bridge reconstruction, roadside safety enhancements, and interchange improvements at Kissimmee / St Cloud / US 192/441 (South) (MP 242) and Osceola Parkway (MP 249). Project Length: 6.9 miles

Phase		5 Year Total				
Filase	FY 2020	FY 2021	FY 2022	FY 2023	FY 2024	5 Teal Total
ROW	\$1,223,000	\$0	\$0	\$0	\$0	\$1,223,000
RRU	\$0	\$0	\$10,000,000	\$0	\$0	\$10,000,000
CST	\$0	\$0	\$245,986,000	\$6,900,000	\$0	\$252,886,000
Total	\$1,223,000	\$0	\$255,986,000	\$6,900,000	\$0	\$264,109,000



Interchange Improvements on the Turnpike / SR 91 at Kissimmee Park Road (MP 240) FPN: 441224-2

The project improves the interchange on the Turnpike / SR 91 at Kissimmee Park Road. The project will complete the interchange, providing full access for traffic to and from the north, as well as to and from the south. The PD&E and design for the interchange modification are being conducted concurrently.

Phase		5 Year Total				
Filase	FY 2020	FY 2021	FY 2022	FY 2023	FY 2024	5 Teal Total
ROW	\$4,912,000	\$0	\$0	\$0	\$0	\$4,912,000
CST	\$0	\$0	\$67,185,000	\$0	\$0	\$67,185,000
Total	\$4,912,000	\$0	\$67,185,000	\$0	\$0	\$72,097,000



Interchange Improvements on the Western Beltway / SR 429 at I-4 (MP 0) FPN: 444329-1

The project adds lanes to the existing ramps at the interchange of the Western Beltway / SR 429 at I-4. The project also adds auxiliary lanes along I-4 between CR 532 and the Western Beltway / SR 429. Project Length: 2.7 miles

Dhaga		5 Voor Total				
Phase	FY 2020	FY 2021	FY 2022	FY 2023	FY 2024	5 Year Total
PE	\$279,000	\$0	\$0	\$0	\$0	\$279,000
CST	\$0	\$0	\$22,548,000	\$0	\$0	\$22,548,000
Total	\$279,000	\$0	\$22,548,000	\$0	\$0	\$22,827,000

Interchange Project

New Road Construction Project

Other Turnpike Project

Partnership ProjectResurfacing Project

All-Electronic Tolling (AET)

M Add Lanes Project







Truck Parking at the Canoe Creek Service Plaza (MP 229) FPN: 443879-1

The project expands truck parking at the Canoe Creek Service Plaza. Work includes concrete pavement design, potential Turnpike / SR 91 off-ramp widening, pond reconstruction, roadside ditch reconstruction, and lighting improvements at the plaza.

Dhaca		F Voor Total				
Phase	FY 2020	FY 2021	FY 2022	FY 2023	FY 2024	5 Year Total
PE	\$1,366,000	\$0	\$0	\$0	\$0	\$1,366,000
CST	\$0	\$0	\$13,905,000	\$0	\$0	\$13,905,000
Total	\$1,366,000	\$0	\$13,905,000	\$0	\$0	\$15,271,000



Resurface the Turnpike / SR 91 from MP 190.5 to MP 198.5

FPN: 440700-1,-2

The project resurfaces the Turnpike / SR 91 from MP 190.5 to MP 198.5. Work includes milling and resurfacing, guardrail installation, signing, and pavement marking improvements. Project Length: 8.0 miles

Phase		5 Veer Tetal				
Phase	FY 2020	FY 2021	FY 2022	FY 2023	FY 2024	5 Year Total
CST	\$21,512,000	\$0	\$0	\$0	\$0	\$21,512,000
Total	\$21,512,000	\$0	\$0	\$0	\$0	\$21,512,000



Resurface the Turnpike / SR 91 from MP 198.5 to MP 207.0

FPN: 441719-1,-2

The project resurfaces the Turnpike / SR 91 from MP 198.5 to MP 207.0. Work includes milling and resurfacing, guardrail installation, signing, and pavement marking improvements. Project Length: 8.5 miles

Dhasa		Fiscal Year					
Phase	FY 2020	FY 2021	FY 2022	FY 2023	FY 2024	5 Year Total	
PDE	\$500,000	\$0	\$0	\$0	\$0	\$500,000	
PE	\$0	\$2,131,000	\$0	\$0	\$0	\$2,131,000	
CST	\$0	\$0	\$27,976,000	\$0	\$0	\$27,976,000	
Total	\$500,000	\$2,131,000	\$27,976,000	\$0	\$0	\$30,607,000	













Resurface the Turnpike / SR 91 from MP 227.0 to MP 235.0 FPN: 441718-1,-2

The project resurfaces the Turnpike / SR 91 from MP 227.0 to MP 235.0. Work includes milling and resurfacing, guardrail installation, signing, and pavement marking improvements. Project Length: 8.0 miles

Phase Fiscal Year						5 Year Total
Phase	FY 2020	FY 2020 FY 2021 FY 2022 FY 2023 FY 2024				
PE	\$2,733,000	\$0	\$0	\$0	\$0	\$2,733,000
CST	\$0	\$0	\$27,647,000	\$0	\$0	\$27,647,000
Total	\$2,733,000	\$0	\$27,647,000	\$0	\$0	\$30,380,000



Resurface the Turnpike / SR 91 from MP 234.95 to MP 238.76

FPN: 436516-1,-3

The project resurfaces a segment of the Turnpike / SR 91 from MP 234.95 to MP 238.76. Work includes milling and resurfacing, guardrail installation, signing, and pavement marking improvements. Project Length: 3.8 miles

Phone Fiscal Year						5 Year Total
Phase	FY 2020	FY 2020 FY 2021 FY 2022 FY 2023 FY 2024				
CST	\$6,784,000	\$0	\$0	\$0	\$0	\$6,784,000
Total	\$6,784,000	\$0	\$0	\$0	\$0	\$6,784,000



Resurface Western Beltway from MP 0 to MP 5.3

FPN: 440289-1.-2

The project resurfaces the Western Beltway / SR 429 from MP 0 to MP 5.3. Work includes milling and resurfacing, guardrail installation, signing, and pavement marking improvements. Project Length: 5.3 miles

Dhaca	Phase Fiscal Year					
Phase	FY 2020 FY 2021 FY 2022 FY 2023 FY 2024					5 Year Total
PE	\$1,249,000	\$0	\$0	\$0	\$0	\$1,249,000
CST	\$0	\$15,967,000	\$0	\$0	\$0	\$15,967,000
Total	\$1,249,000	\$15,967,000	\$0	\$0	\$0	\$17,216,000











Seminole County Projects



Resurface Seminole Expressway / SR 417 from MP 38 to MP 44.5 FPN: 440291-1,-2

The project resurfaces a segment of Seminole Expressway / SR 417 from MP 38 to MP 44.5. Work includes milling and resurfacing, guardrail installation, signing, and pavement marking improvements. Project Length: 6.5 miles

Dhace			Fiscal Year			5 Veer Tetal
Phase	FY 2020 FY 2021 FY 2022 FY 2023 FY 2024					5 Year Total
CST	\$23,641,000	\$0	\$0	\$0	\$0	\$23,641,000
Total	\$23,641,000	\$0	\$0	\$0	\$0	\$23,641,000



Resurface Seminole Expressway / SR 417 from MP 44.5 to MP 49.9

FPN: 440292-1,-2

The project resurfaces a segment of the Seminole Expressway / SR 417 from MP 44.5 to MP 49.9. Work includes milling and resurfacing, guardrail installation, signing, and pavement marking improvements. Project Length: 5.4 miles

Dhaca		E Voor Total				
Phase	Phase FY 2020 FY 2021 FY 2022 FY 2023					5 Year Total
PE	\$1,544,000	\$0	\$0	\$0	\$0	\$1,544,000
CST	\$0	\$15,178,000	\$0	\$0	\$0	\$15,178,000
Total	\$1,544,000	\$15,178,000	\$0	\$0	\$0	\$16,722,000

Sumter County Projects



Resurface the Turnpike / SR 91 from MP 297.9 to MP 308.9 FPN: 441717-1.-2

The project resurfaces a segment of the Turnpike / SR 91 from MP 297.9 to MP 308.9. Work includes milling and resurfacing, guardrail installation, signing, and pavement marking improvements. Project Length: 11.0 miles

Dhana	Phase Fiscal Year					5 Year Total
Pilase	FY 2020	FY 2020 FY 2021 FY 2022 FY 2023 FY 2024				
PE	\$2,809,000	\$0	\$0	\$0	\$0	\$2,809,000
CST	\$0	\$39,423,000	\$0	\$0	\$0	\$39,423,000
Total	\$2,809,000	\$39,423,000	\$0	\$0	\$0	\$42,232,000

Interchange Project
 New Road Construction Project
 Other Turnpike Project

P Partnership Project
R Resurfacing Project
All-Electronic Tolling (AET)

W Add Lanes Project





Regional Projects



Implement All-Electronic Tolling (AET) Phase 8 on the Turnpike / SR 91 FPN: 431737-1

The project implements Phase 8 of an overall program to convert portions of the Turnpike System to a cashless, all-electronic toll collection system. The limits of AET Phase 8 conversion project begin at Lantana Toll Plaza (MP 88) on the Turnpike / SR 91 in Palm Beach County, and extend north through Martin, St Lucie, Indian River, and Okeechobee Counties, to Three Lakes Toll Plaza (MP 236) on the Turnpike / SR 91 in Osceola County. The AET Phase 8 conversion project includes the removal and replacement of 30 ramp toll plazas and two mainline toll plazas. Project Length: 148.0 miles

Dhaoa		Fiscal Year					
Phase	FY 2020 FY 2021 FY 2022 FY 2023 FY 2024					5 Year Total	
CST	\$15,700,000	\$0	\$0	\$0	\$0	\$15,700,000	
Total	\$15,700,000	\$0	\$0	\$0	\$0	\$15,700,000	

Summary of Minor Project Funding by Project Type

Minor projects may include bridge paintings, signing/pavement markings, communications, guardrail/safety improvements, landscaping, canal revetment, and other miscellaneous types. The table below summarizes the funding programmed for minor projects for Turnpike System roadways throughout the District.

Droinet Type		Fiscal Year						
Project Type	FY 2020	FY 2021	FY 2022	FY 2023	FY 2024	5 Year Total		
Bridge Painting	\$17,540,000	\$0	\$0	\$0	\$0	\$17,540,000		
Signing / Pavement Markings	\$580,000	\$2,838,000	\$0	\$0	\$0	\$3,418,000		
Guardrail	\$0	\$0	\$2,700,000	\$0	\$0	\$2,700,000		
Miscellaneous	\$4,551,000	\$0	\$0	\$0	\$0	\$4,551,000		
Total	\$22,671,000	\$2,838,000	\$2,700,000	\$0	\$0	\$28,209,000		

Summary of All Project Funding

Drojecto		5 Voor Total				
Projects	FY 2020	FY 2021	FY 2022	FY 2023	FY 2024	5 Year Total
Minor Projects Total	\$22,671,000	\$2,838,000	\$2,700,000	\$0	\$0	\$28,209,000
Major Projects Total	\$120,719,000	\$290,715,000	\$751,210,000	\$8,450,000	\$180,987,000	\$1,352,081,000
Total	\$143,390,000	\$293,553,000	\$753,910,000	\$8,450,000	\$180,987,000	\$1,380,290,000

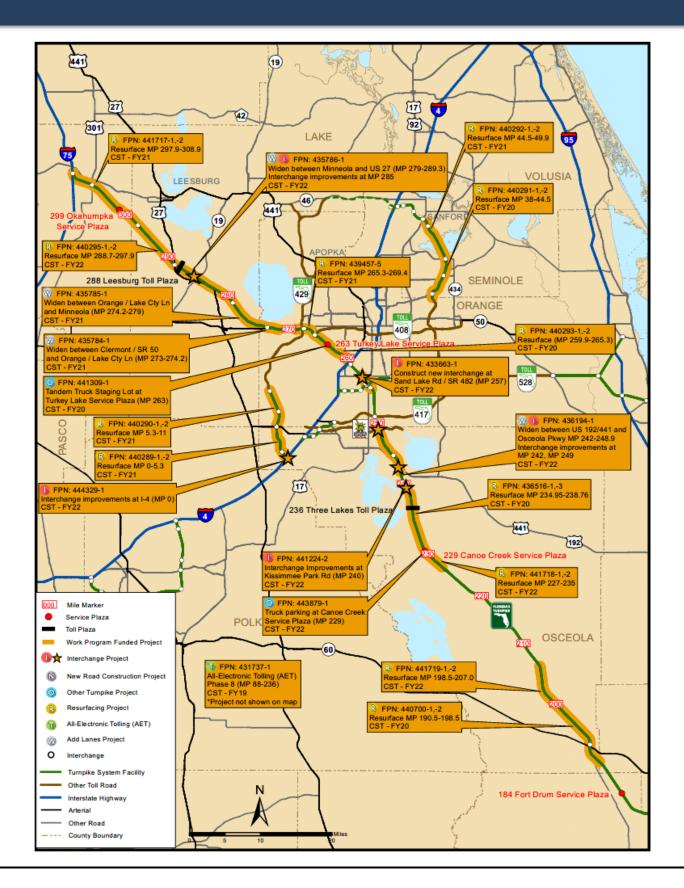


Partnership ProjectResurfacing ProjectAll-Electronic Tolling (AET)

W Add Lanes Project









November 14, 2018

TO: Board Members

FROM: Gary Huttmann AICP, Executive Director

SUBJECT: 2018 Population Estimates

The official 2018 population estimates have been released by the University of Florida's Bureau of Economic and Business Research (BEBR). The attached table compares 2017 and 2018 figures for our 3-county area. You can find the statistics for our neighboring counties and the State of Florida at https://metroplanorlando.org/wp-content/uploads/2018-Statewide-Pop.-Estimates.xlsx

Highlights are as follows:

- From 2017 to 2018, there was a 2.82% increase in the population of our 3-county area a slight increase from 2016-2017. This is an increase of over 59,000 new residents which is equivalent to the population of the City of Sanford.
- In our 3-county area, Osceola County continues to have the highest rate of growth (+4.41%).
- The Orange County municipality with the largest increase was the City of Maitland (+6.96%); the Seminole County Municipality with the largest increase was the City of Oviedo (+5.41%); and the Osceola County Municipality with the largest increase was the City of Kissimmee (+3.44%).
- Other major cities in the region with a growth rate of more than 3% included Apopka, Ocoee, Winter Garden, Winter Park, St. Cloud, and Casselberry.

These population figures will be used to develop our Unified Planning Work Program and our budget for next year.

Attachment



Comparison of 2017 & 2018 Population Estimates for MetroPlan Orlando Region

	2017 Pop.Estimates	2018 Pop.Estimates	# Change	<u>% Change</u>
Orange Co. Total	1,313,880	1,349,597	+35,717	+2.72%
Apopka	49,750	51,676	+1,926	+3.87%
Bay Lake	23	22	-1	-4.35%
Belle Isle	6,701	6,944	+243	+3.63%
Eatonville	2,305	2,323	+18	+0.78%
Edgewood	2,643	2,712	+69	+2.61%
Lake Buena Vista	22	24	+2	+9.09%
Maitland	17,401	18,612	+1,211	+6.96%
Oakland	2,658	3,119	+461	+17.34%
Ocoee	43,072	45,694	+2,622	+6.09%
Orlando	279,789	285,099	+5,310	+1.90%
Windermere	2,887	2,918	+31	+1.07%
Winter Garden	42,959	44,935	+1,976%	+4.60%
Winter Park	29,317	30,212	+895	+3.05%
Unincorporated	834,353	855,307	+20,954	+2.51%
Osceola Co. Total	337,614	352,496	+14,882	+4.41%
Kissimmee	69,962	72,369	+2,407	+3.44%
St. Cloud	45,094	46,519	+1,425	+3.16%
Unincorporated	222,558	233,608	+11,050	+4.96%
Seminole Co. Total	454,757	463,560	+8,803	+1.94%
Altamonte Springs	44,482	44,947	+465	+1.05%
Casselberry	28,548	29,778	+1,230	+4.31%
Lake Mary	16,538	16,746	+208	+1.26%
Longwood	15,156	15,279	+123	+0.81%
Oviedo	37,701	39,739	+2,038	+5.41%
Sanford	57,839	59,033	+1,194	+2.06%
Winter Springs	36,654	37,639	+985	+2.69%
Unincorporated	217,839	220,399	+2,560	+1.18%
Grand Total	2,106,251	2,165,653	+59,402	+2.82%

Comparison of 2017 & 2018 Population Estimates for Other Counties in Central Florida Region

	2017 Pop.Estimates	2018 Pop.Estimates	# Change	<u>% Change</u>
Brevard Co. Total	575,211	583,563	+8,352	+1.45%
Flagler Co. Total	105,157	107,511	+2,354	+2.24%
Lake Co. Total	331,724	342,917	+11,193	+3.37%
Marion Co. Total	349,267	353,898	+4,631	+1.33%
Polk Co. Total	661,645	673,028	+11,383	+1.72%
Sumter Co. Total	120,700	124,935	+4,235	+3.51%
Volusia Co. Total	523,405	531,062	+7,657	+1.46%
MetroPlan Orlando Region Total	2,106,251	2,165,653	+59,402	+2.82%
10-County Total	4,773,360	4,882,567	+109,207	+2.29%
State of Florida	20,484,142	20,840,568	+356,426	+1.74%

Source: University of Florida, Bureau of Economic and Business Research

November 2018



FDOT District Five - Orlando and Oviedo Operations 420 West Landstreet Road, Orlando, 32824 2400 Camp Road, Oviedo, 32765

Orlando: 321-319-8100 Oviedo: 407-278-2800

Outside Consultant
In-House Construction
Maintenance

Project Status Report as of November 16, 2018

		ORANGI	E			
	SR 15 (Hoffner Av	enue) from North of Lee	e Vista Boulevar	rd to Conway Road		
FIN#	239266-3-52-01, 239266-4-52-01					
CONTRACT#	T5521					
		Conventio	nal			
PROJECT DESC	RIPTION: Widen Hoffner Avenue from two to	four lanes, with bike lanes	s and sidewalk			
					TIME	COST
CONTRACTOR:	Prince Contracting LLC	LET DATE:	3/25/2015	ORIGINAL:	1,300	\$37,089,690.00
FED. AID #:	N/A	NTP:	6/10/2015	CURRENT:	1,433	\$37,800,264.15
FUND TYPE	Construction	TIME BEGAN:	8/10/2015	ELAPSED:	1,190	\$37,946,918.98
		WORK BEGAN:	8/10/2015	% ORIGINAL:	91.54%	102.31%
		EST. COMPLETION:	Summer 2019	% TO DATE:	83.04%	100.39%
	CONTACT			PHONE		EMAIL
PROJECT ADMIN	NISTRATOR	Dan Barbato	O: 561-578-45	00 C: 561-719-9885	dbarbato@ta	argetengineering.com
FDOT PROJECT	FDOT PROJECT MANAGER Trevor Williams 0: 407-482-7820 trevor.williams@dot.state.fl.us					
CONTRACTOR'S PROJECT MANAGER: Thomas F. Hill O: 407-374 2931 C: 407-702-8579 thill@princecontracting.com						

		ORANGE						
	SR 423 (Jo	hn Young Parkway) fro	m SR 50 to Sh	ader Road				
FIN#	239496-3-52-01							
CONTRACT#	T5538							
		Convention						
PROJECT DESCI	RIPTION: Widen SR 423 (John Young Parkw	ay) from four to six lanes	from SR 50 to S	hader Road.				
TIME COST								
CONTRACTOR:	Southland Construction Inc.	LET DATE:	8/30/2017	ORIGINAL:	765	\$27,752,000.00		
FED. AID #:	8785019U	NTP:	11/07/2017	CURRENT:	804	\$27,752,000.00		
FUND TYPE	Conventional	TIME BEGAN:	1/7/2017	ELAPSED:	308	\$7,944,086.07		
		WORK BEGAN:	1/7/2017	% ORIGINAL:	40.26%	28.63%		
		EST. COMPLETION:	Spring 2020	% TO DATE:	38.31%	28.63%		
	CONTACT			PHONE		EMAIL		
PROJECT ADMIN	IISTRATOR	John Bailey	C: 407-466-43	387	john.bailey@kisingercampo.com			
FDOT PROJECT	MANAGER	Carlton Daley	O: 321-319-81	29 C: 407-832-1694	carlton.daley@	dot state.fl.us		
CONTRACTOR'S	PROJECT MANAGER:	Jomo K. Forbes	O: 407-889-98	844 C: 407-496-4274	JomoF@southl	andconstruction.com		

		ORANGE	Ē			
	SR 482 (Sand Lake Road) f	from West of Internat	ional Drive to I	East of Florida's Turn	oike	
FIN#	407143-4-52-01, 407143-5-52-01, 407143-6-6	62-01				
CONTRACT#	T5552					
		Conventio	nal			
PROJECT DESC	RIPTION: Widen and reconstruct Sand Lake Bo	oulevard from west of In	ternational Drive	to east of Florida's Turn	pike, including	International Drive from
Jamaican Court to	North of Sand Lake Road					
					TIME	COST
CONTRACTOR:	Prince Contracting LLC	LET DATE:	6/08/2016	ORIGINAL:	1,050	\$75,824,482.00
FED. AID #:	MULT009R	NTP:	8/18/2016	CURRENT:	1,145	\$76,905,189.40
FUND TYPE	Conventional Pay Item	TIME BEGAN:	10/14/2016	ELAPSED:	759	\$44,628,739.19
	l l	WORK BEGAN:	10/14/2016	% ORIGINAL:	72.29%	58.86%
		EST. COMPLETION:	Spring 2020	% TO DATE:	66.29%	58.03%
 [·					
	CONTACT			PHONE	EMAIL	
PROJECT ADMIN	IISTRATOR	Robert Murphy	O: 407-875-89	900 C: 813-918-6390	rpmurphy@t	ransystems.com
FDOT PROJECT	MANAGER	Trevor Williams	O: 321-319-81	38 C: 407-625-4360	trevor.william	s@dot.state.fl.us
CONTRACTOR'S	PROJECT MANAGER:	Neil Parekh	O: 407-737-67	741 C: 305-753-8621	nparekh@pr	incecontracting.com

Project Status Report as of November 16, 2018

OSCEOLA SR 500 (US 192) from Aeronautical Drive to Budinger Avenue FIN# 239682-1-52-01 CONTRACT# T5530 Conventional PROJECT DESCRIPTION: Widening U.S. 192 from four to six lanes. Additional improvements include milling and resurfacing, drainage improvements, removal and replacement of an existing bridge on S.R. 500 over the St. Cloud canal. TIME COST CONTRACTOR: JR Davis Construction LET DATE: 6/24/2015 ORIGINAL: 1,100 \$37,673,820.99 FED. AID #: 8/31/2015 CURRENT: 1,324 \$38,579,417.74 N/A NTP: FUND TYPE 957 \$29,794,217.84 Conventional Pay Item TIME BEGAN: 3/31/2016 ELAPSED: WORK BEGAN: 3/31/2016 % ORIGINAL: 87.00% 79.08% EST. COMPLETION: Fall 2019 % TO DATE: 72.28% 77.23% CONTACT PHONE **EMAIL** PROJECT ADMINISTRATOR Jignesh Vyas C: 407-406-0300 ivvas@saiengr.com FDOT PROJECT MANAGER Ray Gopal O: 321-319-8133 C: 321-229-8213 uvendra.gopal@dot.state.fl.us bruce.baker@jr-davis.com CONTRACTOR'S PROJECT MANAGER: Bruce Baker C: 407-572-3881

		OSCEOL	A			
	SR 423/SR 600 (J	ohn Young Parkway) fr	om Portage Str	eet to Vine Street		
FIN#	418403-2-52-01	-				
CONTRACT#	T5506					
		Conventio	nal			
PROJECT DESC	RIPTION: Pavement widening, median access	s changes, drainage impro	ovements, curb a	nd gutter, sidewalk, millir	ng and resurfac	cing, pavement markings
and signing, signa	lization, and water and sanitary sewer construc	tion.		-		
					TIME	COST
CONTRACTOR:	Masci Construction	LET DATE:	6/17/2015	ORIGINAL:	800	\$12,348,616.43
FED. AID #:	N/A	NTP:	8/17/2015	CURRENT:	1,083	\$13,570,396.33
FUND TYPE	Conventional Pay Item	TIME BEGAN:	11/16/2015	ELAPSED:	1,093	\$13,009,613.58
		WORK BEGAN:	11/16/2015	% ORIGINAL:	136.63%	105.35%
		EST. COMPLETION:	Summer 2018	% TO DATE:	100.92%	95.87%
	CONTACT			PHONE		EMAIL
PROJECT ADMII	NISTRATOR	Kris Morgan	C: 813-614-37	76	kris.morgan@	<u>gjacobs.com</u>
FDOT PROJECT	MANAGER	Ryan Flipse	O: 321-319-81	34 C: 407-625-0342	ryan.flipse@d	dot.state.fl.us
CONTRACTOR'S	PROJECT MANAGER:	Michael Anderson	O: 386-322-4500 michaelanderson@mascig		rson@mascigc.com	

		OUOLOL	^			
	SR 15 (US 441) from East of t	the Bridge over Florida	's Turnpike to	North of Tyson Cree	k Bridge	
FIN#	434406-1-52-01					
CONTRACT#	E5Y74					
		Construction Lu	ımp Sum			
PROJECT DESCI	RIPTION: Mill and resurfacing 16.9 miles of US	6 441 from east of the brid	lge over Florida	's Turnpike to north of t	he Tyson Creek	Bridge. Other
improvements inclu	ude widening to create a turn lane for Canoe Cr	eek Road.	•	·	•	•
					TIME	COST
CONTRACTOR:	Hubbard Construction Co.	LET DATE:	2/06/2018	ORIGINAL:	330	\$8,870,872.73
FED. AID #:	N/A	NTP:	4/04/2018	CURRENT:	347	\$8,896,059.63
FUND TYPE	Lump Sum	TIME BEGAN:	4/9/2018	ELAPSED:	194	\$8,779,872.73
		WORK BEGAN:	4/9/2018	% ORIGINAL:	58.79%	98.97%
		EST. COMPLETION:	Early 2019	% TO DATE:	55.91%	98.69%
					Update p	ending final acceptance
	CONTACT			PHONE		EMAIL
PROJECT ADMIN	IISTRATOR	Herb Potter	C: 863-258-6	540	hpotter@ada	aptiveCE.com
FDOT PROJECT	MANAGER	Ryan Flipse	O: 321-319-8	134	ryan.flipse@	dot.state.fl.us
CONTRACTOR'S	PROJECT MANAGER:	Javier Saldana	C: 407-280-5	357	javier.saldar	na@hubbard.com

OSCEOLA

Project Status Report as of November 16, 2018

SEMINOLE Widening US 17/92 from Shepard Road to Lake Mary Boulevard FIN# 240196-1-52-01 CONTRACT# T5557 Conventional PROJECT DESCRIPTION: Reconstruct US 17/92 from Shepard Road to Lake Mary Boulevard from a rural four-lane roadway to an urban six-lane roadway. This contract includes construction of a new bridge to replace the existing box culvert at Soldiers Creek. TIME COST CONTRACTOR: LET DATE: Bergeron Land Development 12/09/2015 ORIGINAL: 990 \$53,326,000.00 FED. AID #: N/A NTP: 2/09/2016 CURRENT: 1,132 \$54,454,262.75 **FUND TYPE** Conventional Pay Item TIME BEGAN: 5/31/2016 ELAPSED: 895 \$37,162,151.15 5/31/2016 90.40% WORK BEGAN: % ORIGINAL: 69.69% EST. COMPLETION: Summer 2019 % TO DATE: 79.06% 68.24% CONTACT PHONE **EMAIL** PROJECT ADMINISTRATOR Chris Davis O: 321-972-8616 C: 407-466-4151 cdavis@metriceng.com FDOT PROJECT MANAGER O: 407-482-7835 C: 407-832-1354 jeff.oakes@dot.state.fl.us Jeff Oakes CONTRACTOR'S PROJECT MANAGER: Michael Heim C: 954-295-2045

	SEMINO	LE			
SR 46 (East 25th Stree	et) from Mellonville Avenu	e to SR 415 (E	ast Lake Mary Bouleva	ard)	
240216-2-52-01					
T5548					
	Conventio	nal			
RIPTION: Widen SR 46 (East 25th Street) t	o a four-lane roadway, inclu	ding the addition	of bike lanes and sidew	alk.	
				TIME	COST
Southland Construction, Inc	LET DATE:	2/24/2016	ORIGINAL:	860	\$26,475,089.42
3141040P	NTP:	4/20/2016	CURRENT:	1,022	\$26,075,596.26
Conventional Pay Item	TIME BEGAN:	5/9/2016	ELAPSED:	917	\$21,536,221.43
	WORK BEGAN:	5/9/2016	% ORIGINAL:	106.63%	81.35%
	EST. COMPLETION:	Spring 2019	% TO DATE:	89.73%	82.59%
	•				
CONTACT			PHONE		EMAIL
ISTRATOR	Charles Long	O: 407-482-78	330 C: 407-625-7591	charles.long(@dot.state.fl.us
PROJECT MANAGER:	George Jaoude	C: 407-889-98	344	georgej@soi	uthlandconstruction.com
	240216-2-52-01 T5548 RIPTION: Widen SR 46 (East 25th Street) I Southland Construction, Inc 3141040P Conventional Pay Item CONTACT	240216-2-52-01 T5548 Convention RIPTION: Widen SR 46 (East 25th Street) to a four-lane roadway, inclusion Southland Construction, Inc 3141040P NTP: Conventional Pay Item TIME BEGAN: WORK BEGAN: EST. COMPLETION: CONTACT ISTRATOR Charles Long	Conventional	Conventional	Conventional RIPTION: Widen SR 46 (East 25th Street) to a four-lane roadway, including the addition of bike lanes and sidewalk. TIME

	LAKE AND SEMINOLE COUNTIES								
SR 429/46 from west of Old McDonald Road to east of Wekiva Park Road (Wekiva Parkway Section 6)									
FIN#	238275-7-52-01								
CONTRACT#	E5Y47								
	Desian Build								

PROJECT DESCRIPTION: Design 5.5 miles of limited access toll road largely along the existing State Road 46 corridor from west of Old MacDonald Road to east of Wekiva Park Road. The project will include designing: an additional non-tolled, service road for local travel; a new, higher-profile bridge that is aesthetically pleasing over the Wekiva River; and, three wildlife bridges to allow animals to pass safely between the Seminole State Forest, Rock Springs Run State Reserve and Lower Wekiva River Preserve.

					TIME	COST
CONTRACTOR:	Superior Construction Co. Southeast	LET DATE:	3/22/2017	ORIGINAL:	1,270	\$234,544,468.00
FED. AID #:	3141036P	NTP:	6/27/2017	CURRENT:	1,333	\$232,375,345.09
FUND TYPE	Design Build	TIME BEGAN:	10/18/2017	ELAPSED:	503	\$103,170,533.21
		WORK BEGAN:	10/18/2017	% ORIGINAL:	39.61%	43.99%
		EST. COMPLETION:	Early 2021	% TO DATE:	37.73%	44.40%
	CONTACT			PHONE		EMAIL
CEI PROJECT AI	DMINISTRATOR	Arnaldo Larrazabal	C: 786-205-2	699	arnaldo.larra	azabal@rsandh.com
FDOT PROJECT	MANAGER:	Rick Vallier	O: 386-943-5	283 C: 386-846-4149	rick.vallier@dot.state.fl.us	
CONTRACTOR'S	PROJECT MANAGER:	Jeremy Andrews	C: 904-509-0	868	jandrews@s	superiorfla.com

Project Status Report as of November 16, 2018

		SEMINO	LE			
	SR 43	6 from Boston Avenue t	o east of Anch	or Road		
FIN#	434412-1-52-01					
CONTRACT#	T5609					
		Construction L	ımp Sum			
PROJECT DESCRI	IPTION: Mill and resurface, provide a conf	inuous turn lane on westbo	ound SR 436 at t	he hospital entrance, per	destrian and dr	ainage improvements, and
intersection improve	ments at Maitland Avenue					
					TIME	COST
CONTRACTOR: /	Atlantic Civil Constructors Corp.	LET DATE:	3/28/2018	ORIGINAL:	240	\$2,876,724.92
FED. AID #:	D517111B	NTP:	6/01/2018	CURRENT:	256	\$2,876,724.92
FUND TYPE	Lump Sum	TIME BEGAN:	6/24/2018	ELAPSED:	141	\$1,752,569.45
		WORK BEGAN:	6/24/2018	% ORIGINAL:	58.75%	60.92%
		EST. COMPLETION:	Spring 2019	% TO DATE:	55.08%	60.92%
	CONTACT			PHONE		EMAIL
CEI PROJECT ADM	MINISTRATOR	Scott Stagg	O: 407-319-74	160 C: 407-362-1309	sstagg@drm	ıp.com
FDOT PROJECT M	ANAGER	Charles Long	O: 407-482-78	330 C: 407-625-7591	charles.long	@dot.state.fl.us
CONTRACTOR'S F	PROJECT MANAGER:	Chris Sousa	C: 407-277-84	110	chris.sousa(@atlantic-civil.com

		SEMINO	LE			
	Pedestrian Safety Improvement			34 to north of Palmetto	Avenue	
FIN#	437931-1-52-01					
CONTRACT#	T5615					
		Conventional Co	nstruction			
PROJECT DESC	RIPTION: Pedestrian safety improvements a	long Ronald Reagan Blvd	., including cons	struction of buffered bike la	nes, on-street	parallel parking, brick
pavers and signal	modifications.					
_					TIME	COST
CONTRACTOR:	American Lighting and Signalization LLC	LET DATE:	3/28/2018	ORIGINAL:	200	\$1,435,272.80
FED. AID #:	D517088B	NTP:	5/23/2018	CURRENT:	205	\$1,435,272.80
FUND TYPE	Conventional	TIME BEGAN:	6/27/2018	ELAPSED:	134	\$336,621.00
		WORK BEGAN:	6/27/2018	% ORIGINAL:	67.00%	23.45%
		EST. COMPLETION:	Early 2019	% TO DATE:	65.37%	23.45%
	CONTACT			PHONE		EMAIL
PROJECT ADMIN	NISTRATOR	Eric Plantier	O: 407-482-7	847	eric.plantier(@dot.state.fl.us_
CONTRACTOR'S	PROJECT MANAGER:	Travis Church	O: 904-886-4	300 C: 904-334-7083	tchurch1@a	splundh.com

		LAKE AND SEMINOL	E COUNTIES			
	SR 429/46 from \	Wekiva Park Road to Orange E	Boulevard (Weki	iva Parkway Section	7A)	
FIN#	240200-2					
CONTRACT#	T5626					
		Design Bu	ıild			
PROJECT DESC	RIPTION: This project includes 3.53 mi	iles of limited access toll road large	ely along the exist	ing State Road 46 corri	dor from a half	mile east of Wekiva Park
	Boulevard. The project also includes de	=	-	•		
	. ,				TIME	COST
CONTRACTOR:	Astaldi Construction Corp.	LET DATE:	12/06/2017	ORIGINAL:	1,454	\$108,299,973.17
FED. AID #:	3141042P	NTP:	3/02/2017	CURRENT:	1,493	\$108,299,973.17
FUND TYPE	Design Build	TIME BEGAN:	4/2/2018	ELAPSED:	227	\$21,119,451.28
		WORK BEGAN:	4/2/2018	% ORIGINAL:	15.61%	19.50%
		EST. COMPLETION:	Summer 2022	% TO DATE:	15.20%	19.50%
			•			
	CONTACT			PHONE	EMAIL	
CEI PROJECT A	DMINISTRATOR	David Bowden	O: 386-333-95	37 C: 407-873-1905	dbowden@go-IEI.com	
FDOT PROJECT	MANAGER:	Jeff Oakes	O: 407-482-78	35 C: 407-832-1354	jeff.oakes@c	dot.state.fl.us
CONTRACTOR'S	PROJECT MANAGER:	Allan Fadullon	C: 954-594-58	48	a.fadullon@	astaldi.com



Board Meeting Highlights - November 14, 2018

- Chairman's Announcements: Commissioner Pete Clarke opened the meeting at 9:00 a.m. and welcomed everyone. Commissioner Jennifer Thompson led the Pledge of Allegiance. Commissioner Clarke congratulated those who won their elections on November 6, Commissioner Grieb, Commissioner Janer and Mayor Triplett. Commissioner Constantine provided a report on the October 12th CFMPOA meeting. Mr. Huttmann provided a report on the October 25th Executive Committee meeting and the November 1st MPOAC meeting. Commissioner Dallari conducted the recognition of outgoing Board members.
- MetroPlan Orlando Executive Director's Announcements: Mr. Gary Huttmann noted that Commissioner Choudhry was in attendance for Commissioner Grieb and that Council President Dowless was unable to attend today's meeting. He called attention to Hillsborough and Broward County's approval of an additional sales tax. He noted that population estimates, comparing the 2017 and 2018 numbers are published and that the information is included in the supplemental folders. Mr. Huttmann announced that the 2019 MPOAC Weekend Institute would be held March 29-31 in Orlando and May 31-June 2 in Tampa. He stated that he would make the new Board members aware of the MPOAC Institute. He recognized Mr. Jason Loschiavo for his 15 year anniversary at MetroPlan Orlando in September and Mr. Mighk Wilson for his 25 year anniversary at MetroPlan Orlando in November. Mr. Huttmann reported that the Executive Committee will meet December 12th and that the Holiday Open House is scheduled for December 14th He also mentioned that the annual Toy Drive recipient will be Great Oaks Village in Orange County.
- Agenda Review: Mr. Huttmann stated that they were ready to move forward with the agenda.
- Public Comments: None
- Unanimously Approved Consent Items: A-H.
- Unanimously Approved the FDOT Transportation Improvement Program (TIP) amendment to the Fiscal Year 2018/19 - 2022/23 Transportation Improvement Program: Sand Lake Road Sidewalk Project (ROLL CALL VOTE CONDUCTED).
- Unanimously **Approved** the FTE Amendment to FY 2018/19-2022/23 Transportation Improvement Program: Florida's Turnpike in Osceola County (ROLL CALL VOTE CONDUCTED).
- Unanimously Approved supporting the FDOT National Highway System Performance Measures & Targets.
- Unanimously Approved the Title VI Program: Nondiscrimination & Language Plan.
- Other Business: Presentations included: Health and Sustainability White Papers (Ms. Elizabeth Whitton, MetroPlan Orlando); Transit Oriented Development & Potential SunRail Riders (Ms. Elizabeth Whitton, MetroPlan Orlando); SunRail Southern Expansion Update (Ms. Nicola Liquori, Sun Rail); Lynx Autonomous Vehicle Initiative (Mr. Doug Jamison, LYNX); Florida's Coast to Coast Trail & Stakeholder Activities (Ms. Julia Holtzhausen, FDOT & Ms. Tara McCue, ECFRPC)
- **Public Comments:** Mr. Joe Dunn representing Friends of Lake Apopka, commented on the value of the Lake Apopka Loop Trail project and requested Board members support for the project.
 - Ms. Joanne Counelis commented on the need for 24 hour bus and train service, 7 days a week and on holidays. In addition, she commented on the need for an ADA compliant bus stop at Douglas Avenue and Wymore Road.
- Board Member Comments: None.
- Next Board Meeting December 12, 2018 at MetroPlan Orlando



CH 11-14-2018

MetroPlan Orlando 2019 Board & Committee Meeting Schedule

250 S. Orange Avenue, Suite 200 Orlando, FL 32801

	MetroPlan	Community	Technical	TSMO***	TDLCB***	Municipal Advisory
	Orlando Board	Advisory	Advisory			Committee (MAC)
		Committee (CAC)	Committee (TAC)			, ,
	2 nd Wednesday @	4 th Wednesday @	4 th Friday @ 10:00	4 th Friday @	2 nd Thursday	Thursday prior to the
	9:00 a.m.	9:30 am.	a.m.	8:30 a.m.	Quarterly @ 10:00	Board meeting @
					a.m.	9:30 a.m.
January		January 23	January 25	January 25		
February	February 13	February 27	February 22	February 22	February 14	February 7
March	March 13					March 7
April		April 24	April 26	April 26		
May	May 8	May 22	May 24	May 24	May 9	May 2
June	June 12	June 26	June 28	June 28		June 6
July	July 10					*
August		August 28	August 23	August 23	August 8	
September	September 11					September 5
October		October 23	October 25	October 25		
November	November 13			N 7/74 E E E	November 14	November 7
December	December 11	December 4*	December 6*	December 6*		December 5

No meeting

* Holiday Adjustment ** Adjustment Due to Conflict

*** TSMO - Transportation Systems Management & Operations TDLCB - Transportation Disadvantaged Local Coordinating Board