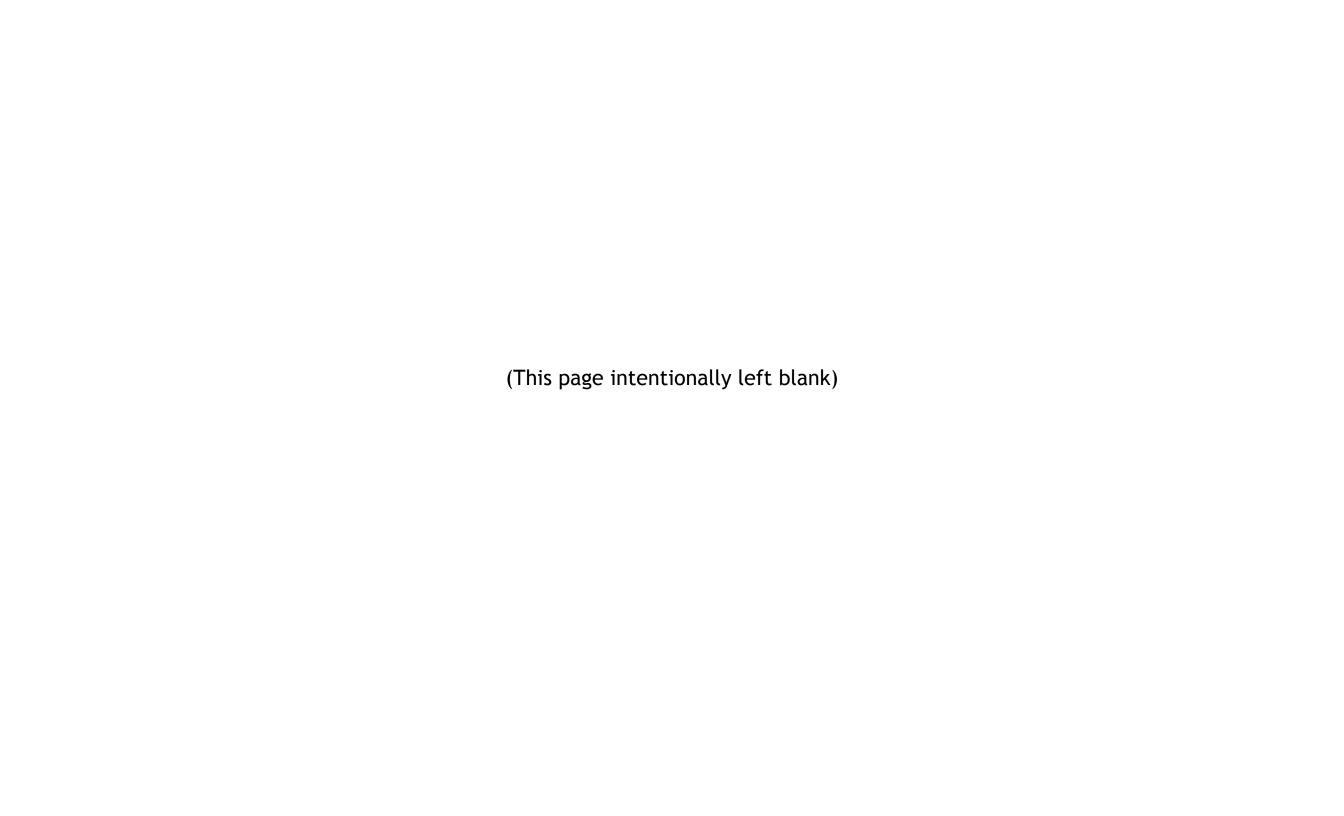
FY 2013/14 - 2017/18 Orlando Urban Area Transportation Improvement Program



Adopted July 10, 2013 (Updated April 2014)



FY 2013/14 - 2017/18

Orlando Urban Area

Transportation Improvement Program

Prepared By

MetroPlan Orlando

Adopted by the MetroPlan Orlando Board on July 10, 2013

(Updated April 2014)

This report was prepared under the FY 2013/14 Orlando Urban Area Unified Planning Work Program Element 1.3.2. It was financed by a grant through the U.S. Department of Transportation in conjunction with the Florida Department of Transportation and local governments of the Orlando Urban Area.

This data was developed for use by MetroPlan Orlando for planning purposes. MetroPlan Orlando is not liable for any direct, indirect, special, incidental or consequential damages (such as, but not limited to damages for loss of profits, business, savings or data) related to the use of this product or data, or its interpretation. This information is publicly available, and is provided with no warranty or promises of any kind whatsoever, expressed or implied, including warranties for merchantability or fitness for a particular purpose. While every effort is made to confirm the accuracy of the data and any analytical methods used to develop the data, no assurance of accuracy can be or is given. By using this data in any way, the User is acknowledging this limitation, and is agreeing to use the data at his or her own risk.



CERTIFICATION

STATE OF FLORIDA

5

COUNTY OF ORANGE

I HEREBY CERTIFY that the foregoing is a true and correct copy of Resolution No.13-15 approved in a regular meeting of the MetroPlan Orlando Board on July 10, 2013. The original copy of this document is on file in the Administrative Offices of MetroPlan Orlando, 315 East Robinson Street, Suite 355, Orlando, Florida.

IN WITNESS WHEREOF, I have hereunto set my hand and official seal of the MetroPlan Orlando Board, this 10th day of July, 2013.

Ву:

Lena E. Tolliver, Sr. Board Services

Coordinator Board Services and Recording Secretary



RESOLUTION NO. 13-15

SUBJECT: ENDORSEMENT OF FY 2013/14-2017/18 TRANSPORTATION IMPROVEMENT PROGRAM

WHEREAS, MetroPlan Orlando is the organization designated by the Governor as being responsible, together with the State, for carrying out the provisions of 23 U.S.C. 134, as provided in 23 U.S.C. 104 (f) (3), and capable of meeting the requirements of Section 3 (a) (2) and (e) (1), and 4 (a), and 5 (9) (1) and (1) of the Federal Transit Act 49 U.S.C. 1602 (a) (2) and (e) (1), 1603 (a) and 1604 (9) (1) and (1); and

WHEREAS, the Transportation Improvement Program, including the annual element, shall be endorsed annually by the MetroPlan Orlando Board and submitted (1) to the Governor and the Federal Transit Administrator and (2) through the State to the Federal Highway Administrator as provided in 23 U.S.C. 450.316;

NOW, THEREFORE, BE IT RESOLVED by the MetroPlan Orlando Board that the FY 2013/14-2017/18 Orlando Urban Area Transportation Improvement Program is hereby endorsed as an accurate representation of the area's priorities as developed through a continuing, comprehensive planning process carried on cooperatively by the State and local communities in accordance with the provisions of 23 U.S.C. 134.

PASSED AND DULY ADOPTED this 10th day of July, 2013.

CERTIFICATE

The undersigned duly qualified and acting Chairman of the MetroPlan Orlando Board certifies that the foregoing is a true and correct copy of a Resolution adopted at a legally convened meeting of the MetroPlan Orlando Board.

Honorable Daisy W. Lynum, Chairman

Attest:

Lena E. Tolliver, Senior Board Services
Coordinator and Recording Secretary

Table of Contents

Section Number		Page Number
I	Executive Summary	I-1
11	Financial Summary	II-1
III	Federal & State Funded Highway Projects	III-1
IV	Federal & State Funded Bicycle & Pedestrian Projects	IV-1
V	Locally Funded Highway Projects	V-1
VI	Aviation Projects	VI-1
VII	Transit Projects	VII-1
VIII	Transportation Disadvantaged Projects	VIII-1
IX	Transportation Planning Projects	IX-1
X	FY 2018/19-2029/30 Prioritized Project List	X-1
ΧI	Abbreviations & Acronyms	XI-1

Section I

MetroPlan Orlando Transportation Improvement Program Executive Summary

Executive Summary

I. Purpose of the TIP

The purpose of MetroPlan Orlando's Transportation Improvement Program (TIP) is to identify all federal and state funded transportation projects that have been scheduled for implementation in the Orlando Urban Area (Orange, Seminole and Osceola Counties) during the FY 2013/14-2017/18 time period. The projects listed in the TIP include improvements to the area's highway, transit, and aviation systems. Rail projects are also included. All regionally significant projects requiring FHWA or FTA approval are included in the TIP. Some locally funded projects are included as well, for information purposes, and the local governments and agencies in the area are contacted each year to obtain this information. The TIP also identifies the transportation disadvantaged projects, as well as the bicycle and pedestrian facilities, sidewalks, and other enhancement projects scheduled during this time period. The TIP has been prepared in accordance with Title 23 CFR Part 450 and Title 49 CFR Part 613.

II. Financial Plan

The TIP is financially constrained for each year in accordance with Title 23 CFR Part 450.324 (e and h). The federal and State-funded projects contained in the TIP are taken from the FDOT Five Year Work Program, which is financially constrained. The projects within the TIP are financially feasible, and the federally funded projects identified in the TIP can be implemented using current and proposed revenue sources based on FDOT's Tentative Five Year Work Program and locally dedicated transportation revenues.

III. Project Selection

The projects included in the TIP are priorities of MetroPlan Orlando, and have been drawn from MetroPlan Orlando's adopted Long Range Transportation Plan. The process used in prioritizing the projects is described below in Section V, and is consistent with federal requirements in 23 CFR 450.330(c). These prioritized projects were approved by the MetroPlan Orlando Board in September 2012, and were forwarded to FDOT to be used in developing their FY 2013/14-2017/18 Tentative Five Year Work Program.

IV. Consistency with Other Plans

All projects included in the TIP have been drawn from MetroPlan Orlando's adopted Long Range Transportation Plan, as stated above. The TIP projects are consistent with the Florida Department of Transportation's (FDOT) Adopted Work Program. They are also consistent with the local transit authority's transit development plan, the local airport master plans, the local expressway authority's master plan, and the approved comprehensive plans of the local governments located within the Orlando Urban Area.

V. Project Priority Statement

The process of compiling each TIP begins with the development of the Prioritized Project List (PPL) the previous year. This document, which is updated each year, contains a list of unfunded highway, transit, and bicycle and pedestrian projects that have been prioritized for funding based on the criteria that are described in detail below. The FY 2017/18-2029/30 PPL, which was adopted by MetroPlan Orlando in September 2012, was used by FDOT in developing the FY 2013/14-2017/18 Tentative Five Year Work Program based on the priority of the projects. That Five Year Work Program was then used to develop this TIP.

Highway Projects

In preparing the highway section of the FY 2017/18-2029/30 PPL, the MetroPlan Orlando Board and its subsidiary committees developed a list of unfunded major highway projects that have been prioritized for funding based on their potential to help relieve traffic congestion in the area. The first list includes improvements to I-4 that are to be funded with Federal National Highway System (NHS) funds. The main project list includes improvements to several major state road arterials within the urban area. MetroPlan Orlando has determined that these projects can be implemented in a timelier manner if FDOT combines Federal Surface Transportation Program (SU) and State District Dedicated Revenue (DDR) funds in programming these projects.

A list of Management and Operations (M&O) projects is included in the list. These projects utilize such methods as intersection and traffic signal improvements to alleviate traffic congestion on a roadway without adding lanes. The M&O category includes projects related to incident management, Transportation Demand Management, and other management and operations activities. In addition, FDOT has targeted about \$30 million a year in state funds that are to be used for Project Development and Environment (PD&E) studies and design phases for new highway projects on the state road system in the MetroPlan Orlando area, and a list of candidate projects for these funds has been added to the PPL. These projects include traditional road widening projects, intersection improvements, and multimodal projects that utilize bicycle & pedestrian and transit facilities to improve traffic flow on constrained roadways without adding lanes.

The highway projects in the PPL were ranked based on the consideration of the following criteria:

- The ratio of the projected traffic volume versus the existing carrying capacity for each roadway that is proposed for improvement, with those roadways that are the most over-capacity generally having the highest rankings.
- The status of the right-of-way acquisition for a highway project, with those projects for which the right-of-way acquisition is already funded generally having a higher ranking.
- The functional classification of a roadway that is proposed for improvement; i.e. freeway/expressway, major arterial, minor arterial, etc., with the roadways having the higher functional classification generally being given a higher ranking.

Bicycle and Pedestrian Projects

The list of bicycle and pedestrian projects included in the PPL was prepared by MetroPlan Orlando's Bicycle and Pedestrian Advisory Committee based on the following criteria:

Expected facility usage

- Direct connection to transit
- Inclusion in local government bicycle plans
- Linkage with other bikeway facilities
- Connectivity to road network
- Bicycle & pedestrian Level of Service
- Readiness of project for construction

Transit Projects

The list of transit projects included in the PPL was prepared by LYNX based on the projects that are currently programmed in LYNX's Transportation Development Plan for FY 2017/18. LYNX staff ranked these projects by priority based on consideration of the following criteria:

- Basic service and program funding
- Service development projects
- Capital bus replacement/repair/maintenance
- Customer amenities
- Additional capital non-basic service related
- Systems development (ITS technology, etc.)
- Studies all levels (DEIS, etc)

Funding Allocation

For the purpose of the FY 2017/18-2029/30 PPL, MetroPlan Orlando's policy was to set aside \$500,000 a year in SU funds for the Road Ranger program. The remaining SU funding allocation for the transportation improvements will be allocated for FY 2017/18 based on a percentage split of 34% for highway projects, 31% for transit projects, 20% for Management and Operations projects, and 15% for bicycle and pedestrian projects.

As stated earlier, the projects included in the TIP are consistent with FDOT's Five Year Work Program, and are financially feasible based on the availability of the funds in each funding category. These projects represent the project priorities established by MetroPlan Orlando. The list of transportation projects in the PPL is reevaluated annually by the MetroPlan Orlando Board and its advisory committees.

VI. Regionally Significant Projects

The list of federal and state-funded highway projects considered by MetroPlan Orlando to be of regionally significant size and scope, along with their implementation status, is shown beginning on page I-12. In addition, the implementation of the projects contained in the TIP is monitored in reports published by FDOT on a quarterly basis.

VII. Previous Conforming Projects

This does not apply. The Orlando Urban Area is currently in attainment for all air pollutants, and has been since before the 1990 Clean Air Act Amendments were enacted.

VIII. Public Involvement

MetroPlan Orlando has a Citizens' Advisory Committee (CAC) that meets on a monthly basis. The members of the CAC are private citizens with an interest in the transportation issues affecting the area. These individuals receive information on transportation issues from the MetroPlan Orlando staff and other agencies, and provide input to the local governing bodies regarding these issues. The CAC assists the MetroPlan Orlando Board in developing transportation-related goals and objectives for shaping the urban environment, and also conducts public information programs. The meetings of the MetroPlan Orlando Board and its advisory committees are all open to the public, and provide opportunities for public comments. In addition, public hearings are held during the development of the Long Range Transportation Plan to give private citizens an opportunity to provide input on the Plan before it is approved by the MetroPlan Orlando Board. MetroPlan Orlando's public information process also includes such activities as publishing a transportation annual report, holding periodic news conferences and public hearings on transportation issues, and publishing transportation-related newsletters.

In regard to public involvement as related to the TIP, the TIP is reviewed and approved by the CAC, the Transportation Technical Committee (TTC), the Bicycle and Pedestrian Advisory Committee (BPAC), the Municipal Advisory Committee (MAC), and the MetroPlan Orlando Board at meetings that are open to the public. On June 24, 2013, the FY 2013/14-2017/18 TIP was presented at a public hearing before being adopted by the MetroPlan Orlando Board. The draft TIP was also made available on MetroPlan Orlando's web site. This meets the public hearing requirements of 49 U.S.C. Section 5307(c), and the public notice of public involvement activities and the time established for public review and comment on the TIP satisfies the program of projects requirements of the Federal Transit Administration's Urbanized Area Formula Program. In addition, FDOT presents the Five Year Work Program at a public hearing before the Work Program is adopted.

IX. Certification

The latest federal certification review of the transportation planning process in the Orlando Urban Area by FHWA and FTA was conducted in January 2011. It is anticipated that MetroPlan Orlando's next federal certification review will occur in 2015. The latest annual FDOT certification review for MetroPlan Orlando was conducted in February 2013.

X. Management and Operations

MetroPlan Orlando has included a Management and Operations (M&O) component in the Year 2030 Long Range Transportation Plan, which was adopted in August 2009. M&O projects are designed to get the greatest efficiency out of the existing transportation network. M&O strategies include such techniques as freeway ramp metering, frontage roads, parking management, freeway lane restrictions, and lane pricing. Other strategies include Intelligent Transportation System (ITS) techniques such as computerized traffic signals and advanced traveler information systems, as well as intersection improvements. The M&O strategies are being incorporated into the TIP as they become scheduled for implementation. As mentioned previously, a list of M&O projects is included each year in the PPL.

XI. Transportation Disadvantaged Services

As required under Chapter 427.015 of the Florida Statutes, MetroPlan Orlando serves as the designated official planning agency in coordinating transportation services for the transportation disadvantaged in Orange, Osceola and Seminole Counties.

XII. Amending the TIP

This TIP can be amended at any time during the year in which it is adopted. MetroPlan Orlando uses the criteria for amending the TIP included in the FDOT Metropolitan Planning Organization Program Management Manual. Under these criteria, the TIP must be amended if:

- The change adds new individual projects to the current TIP;
- The change affects air quality conformity;
- The change adversely impacts financial constraints;
- The change results in major scope changes; and/or
- The change removes or deletes an individually listed project from the TIP.

All amendments to the TIP are presented to MetroPlan Orlando's advisory committees for their recommendations, and to the Board for final approval. Once TIP amendments are approved by the MetroPlan Orlando Board, the amendments are incorporated into the adopted TIP shown on MetroPlan Orlando's web site, and the Board resolutions documenting the approval of the amendments are sent to FDOT staff.

In the case where a TIP amendment must be approved prior to the next MetroPlan Orlando Board meeting in order for the amended project to receive funding, the MetroPlan Orlando Board Chairman is authorized to approve the amendment and sign the corresponding resolution on behalf of the Board without having to call an emergency meeting of the Board. The Chairman's approval of the amendment will then be ratified at the next regularly scheduled Board meeting. This authorization was originally adopted by the MetroPlan Orlando Board on February 11, 2009 in order to enable the Chairman to approve amending the TIP to include a list of candidate projects for American Recovery and Reinvestment Act (ARRA) funds by the appropriate deadline. Since then, this authorization has been applied to other emergency TIP amendments as necessary.

During the TIP amendment process, members of the general public are provided opportunities to address their concerns about the requested amendments. At each advisory committee meeting or Board meeting where a TIP amendment is being requested, the meeting agenda includes a time for comments from the public on any action items on the agenda. Concerns about TIP amendments may be addressed at that time. If an individual has a concern about a TIP amendment but is unable to attend MetroPlan Orlando's regularly scheduled committee or Board meeting where the amendment will be acted on, that individual may send his or her comments to MetroPlan Orlando prior to the meeting through email or by phone. These comments will be entered into the meeting record for consideration by the committee or Board at the time they take action on the amendment.

XIII. TIP Format

In order to meet the federal requirements in 23 CFR 450.324(e)(2) for MPOs to show the total costs of the projects in their TIPs, MetroPlan Orlando's TIP is now formatted to include costs prior to, within, and beyond the five-year timeframe of the TIP. As a result, the spreadsheets in the TIP include the historic costs for each project prior to FY 2013/14 (if applicable), the funding programmed during the FY 2013/14-2017/18 timeframe of the TIP, and estimates of any future costs after FY 2017/18 (if applicable). These figures are added to show the total cost of the project.

The historic, current and future cost figures are provided by the Florida Department of Transportation for the federal and state funded projects and by local governments and agencies for locally funded projects. For those projects for which the historic or future costs are not known, the spaces for the historic or future and total cost figures are shown as "TBD" (to be determined).

Each project in the TIP that is specifically listed in the MetroPlan Orlando's 2030 Long Range Transportation Plan (LRTP) has a reference showing the LRTP page that provides the information necessary to locate the full project cost estimate and/or additional details regarding the project in the LRTP. The link to the LRTP is http://www.metroplanorlando.com/plans/long-range-transportation-plan/.

Some projects in the TIP have no specific reference in the LRTP and the LRTP designation in the TIP for those projects is shown as "Not in LRTP".

The projects in the TIP include projects on the Strategic Intermodal System (SIS). The SIS is a network of high priority transportation facilities which include interstate highways, major toll roads and other designated highways, as well as the state's largest and most significant commercial service airports, deepwater seaports, freight rail terminals, passenger rail and intercity bus terminals, rail corridors, waterways and the spaceport. Each project on the SIS will have a SIS identifier (*SIS Project*) in the far-left column on the TIP spreadsheet on which the project is located.

XIV. Federal Obligated Funds

In order to meet federal requirements for MPOs, MetroPlan Orlando annually publishes a list of transportation projects for which federal funds were obligated during the preceding federal fiscal year (October 1st through September 30th). The information for the FY 2012/13 document can be found at this link: http://www.metroplanorlando.com/files/view/federally_funded_transportation_projects_fy_2012_13.pdf

Transportation Improvement Program

Federal & State Funded Regionally Significant Highway Projects

Interstate Projects

Project						Changes from
<u>Number</u>	<u>Project Name</u>	<u>From</u>	<u>To</u>	Work Description	TIP Page #	FY 2012/13-2016/17 TIP
Orange County						
2424841	1-4	Kirkman Rd.	Orange/Seminole Co. Line	Project Manager Oversight	III-2	No change
2424847	1-4	S of SR 528/Beachline Expy.	SW of SR 435/Kirkman Rd.	Add 4 Managed Lanes	III-2	No change
2424848	1-4	Orange/Osceola Co. Line	S of SR 528/Beachline Expy.	Add 4 Managed Lanes	III-2	No change
Osceola County						
4314561	I-4	Polk/Osceola Co. Line	Orange/Osceola Co. Line	Add 4 Managed Lanes	III-3	No change
Seminole County						
2425924	I-4	1.0 mi. N of SR 434	Seminole/Volusia Co. Line	Add 4 Managed Lanes	III-3	No change
Orange & Seminole	Counties					
4321931	1-4	W of SR 435/Kirkman Rd.	E of SR 434	Add 4 Managed Lanes	III-3	PE added for 2013/14; construction added for 2014/15-2017/18
			State Hig	hway Projects		
Orange County						
2392033	SR 50	E of SR 417	Dean Rd.	Widen to 6 Lanes	III-4	No change
2392034	SR 50	Dean Rd.	E of Old Cheney Hwy.	Widen to 6 Lanes	III-4	No change
2392037	SR 50	E. Old Cheney Hwy.	SR 520	Widen to 6 Lanes	III-4	PE deferred from 2015/16 to 2017/18

I-12

April 2014

Transportation Improvement Program

Federal & State Funded Regionally Significant Highway Projects

State Highway Projects

Project Number	Project Name	From	<u>To</u>	Work Description	TIP Page #	Changes from FY 2012/13-2016/17 TIP
Orange County	<u>rroject nume</u>	<u>11011</u>	<u>10</u>	WOLK DESCRIPTION	<u>III I uge #</u>	11 2012/13 2010/17 111
2392663/2392664	SR 15/Hoffner Ave.	N of Lee Vista Blvd.	Conway Rd.	Widen to 4 Lanes	III-4	Construction added for 2016/17
2392665	SR 15/Narcoossee Rd.	Goldenrod Rd.	N of Lee Vista Blvd.	Widen to 4 Lanes	III-4	No change
2394221	SR 434/Forest City Rd.	SR 424/Edgewater Dr.	Orange/Seminole Co. Line	Widen to 6 Lanes	III-4	No change
2394962	John Young Pkwy. Ext.	Shader Rd.	SR 424/Edgewater Dr.	New 6-Lane Road	III-4	No change
2394963	SR 423/John Young Pkwy.	SR 50	Shader Rd.	Widen to 6 Lanes	III-4	No change
2395352	SR 50	E Ramps of Florida's Turnpike	Avalon Rd.	Widen to 6 Lanes	III-5	No change
2395353	SR 50	SR 429/Western Expy.	E of West Oaks Mall	Widen to 6 Lanes	III-5	No change
2395355	SR 50	E of West Oaks Mall	Good Home Rd.	Widen to 6 Lanes	III-5	Construction underway
4071434	SR 482/Sand Lake Rd.	Turkey Lake Rd.	Universal Blvd.	Widen to 6 Lanes	III-5	No change
4071435	SR 482/Sand Lake Rd.	Universal Blvd.	W of John Young Pkwy.	Widen to 6 Lanes	III-5	Construction deferred from 2015/16 to 2017/18
4071436	John Young Pkwy.	at SR 482/Sand Lake Rd.		Flyover	III-6	Construction fully funded in 2015/16
4242171	SR 414/Maitland Blvd.	I-4	Maitland Ave.	Widen to 6 Lanes	III-6	No change
4311635	SR 429/Wekiva Pkwy.	Morris Access Rd,	Lake/Orange Co. Line	New Road Construction	III-7	Construction underway
4336071	SR 50	over Econ River		Bridge Replacement	III-8	New Project

Transportation Improvement Program

Federal & State Funded Regionally Significant Highway Projects

State Highway Projects


Project	Project Name	Erom	To	Work Possiption	TIP Page #	Changes from FY 2012/13-2016/17 TIP
<u>Number</u> Osceola County	<u>Project Name</u>	<u>From</u>	<u>To</u>	Work Description	TIP Page #	FY 2012/13-2016/1/ 1IP
2396821	US 192	Aeronautical Blvd.	Buddinger/Columbia Ave.	Widen to 6 Lanes	III-9	No change
2396831	US 192	Eastern Ave.	CR 532/Nova Rd.	Widen to 6 Lanes	III-9	No change
4184032	John Young Pkwy.	Portage St.	SR 530/US 192	Widen to 6 Lanes	III-9	ROW advanced from 2015/16 to 2014/15
4184033	John Young Pkwy.	Pleasant Hill Rd.	Portage St.	Widen to 6 Lanes	III-9	ROW added for 2016/17
4283282/4283283	Hoagland Blvd.	US 17/92	5th St.	Widen to 4 Lanes/Realign	III-10	No change
4332041	Carroll St.	E of John Young Pkwy.	Michigan Ave.	Widen to 4 & 6 Lanes	III-10	ROW added for 2017/18
4337221	Poinciana Pkwy.			New Road Construction (State Infrastructure Bank Loan)	III-10	New Project
Seminole County						
2401961	US 17/92	Shepard Rd.	Lake Mary Blvd.	Widen to 6 Lanes	III-11	Construction moved from 2016/17 to 2014/15
2402002	SR 429/46 (Wekiva Pkwy.)	Wekiva River Rd.	Orange Blvd.	New Road Construction	III-11	ROW added for 2014/15 & 2015/16; construction added for 2017/18
2402004	SR 429/46 (Wekiva Pkwy.)	Orange Blvd.	W of I-4	New Road Construction	III-11	ROW added for 2014/15
2402167	SR 46	SR 415	CR 426	Widen to 4 Lanes	III-11	No change
2402333	SR 434	I-4	Rangeline Rd.	Widen to 6 Lanes	III-11	No change
4044181	US 17/92	at SR 436		Grade Separated Interchange	III-12	No change

Transportation Improvement Program

Federal & State Funded Regionally Significant Highway Projects

State Highway Projects

Project <u>Number</u> Seminole County	<u>Project Name</u>	<u>From</u>	<u>To</u>	Work Description	TIP Page #	Changes from <u>FY 2012/13-2016/17 TIP</u>	
4073551	SR 415	SR 46	Seminole/Volusia Co. Line	Widen to 4 Lanes	III-12	No change	
4150302	SR 426/CR 419	at SR 434		Widen to 4 Lanes	III-12	No change	
4193691	SR 436	at Red Bug Lake Rd.		Grade Separated Interchange	III-12	Construction underway	
4315271	SR 46	Mellonville Ave.	SR 415	Widen to 4 Lanes	III-12	No change	
Turnpike Projects							
Orange County							
4114061	Florida's Turnpike	Orange/Osceola Co. Line	SR 528/Beachline Expy.	Widen to 6 Lanes	III-13	No change	



Section II

MetroPlan Orlando
Transportation Improvement Program
Financial Summary by
Funding Categories (\$000's)

April 2014 | |-1

MetroPlan Orlando Transportation Improvement Program Financial Summary by Funding Categories (\$000's)

Funding Category (Funding Code)	2013/14	2014/15	2015/16	2016/17	2017/18	Totals
Federal Funding Categories						
Advance Construction Interstate Maintenance (ACIM)						
Orange Co.	30	0	0	0	0	30
Advance Construction Principal Arterials (ACNH, ACNP)						
Orange Co.	8,923	15,583	12,442	0	0	36,948
Osceola Co.	0	1,870	2,920	0	0	4,790
Seminole Co.	4,246	1,950	3,110	0	0	9,306
Orange & Seminole Co. (I-4 Managed Lanes)	<u>0</u>	118,224	286,361	80,129	120,964	605,678
Total	13,169	137,627	304,833	80,129	120,964	656,722
Advance Construction STP, Any Area (ACSA)						
Orange Co.	84	0	0	0	0	84
Osceola Co.	498	0	0	0	0	498
Orange & Seminole Co. (I-4 Managed Lanes)	6,000	0	<u>0</u>	<u>0</u>	<u>0</u>	6,000
Total	6,582	<u>0</u> o	0	0	0	6,582
Advance Construction STP, Urban Area >200k (ACSU)						
Orange Co.	3,896	0	0	0	0	3,896
Osceola Co.	20	0	0	0	0	20
Seminole Co.	<u>3</u>	<u>0</u>	<u>0</u>	<u>0</u>	<u>0</u>	<u>3</u>
Total	3,919	0	0	0	0	3,919
Congestion Mitigation (CM)						
Orange Co.	1,968	2,525	2,523	0	2,449	9,465
Pass-Through Funds from FTA (DFTA)						
Region (SunRail)	101,387	13,000	4,028	4,485	4,610	127,510
State Primary/Federal Reimbursement (DU)						
Orange Co.	1,122	1,153	1,184	1,218	1,268	5,945
April 2014		II-2				

Funding Category (Funding Code)	2013/14	2014/15	2015/16	2016/17	2017/18	Totals
Federal Funding Categories (cont'd)						
Equity Bonus (EB)						
Orange Co.	39	0	0	0	0	39
Osceola Co.	75	0	0	0	0	<i>7</i> 5
Seminole Co.	<u>545</u>	<u>0</u> 0	<u>0</u> 0	<u>0</u> 0	<u>0</u>	<u>545</u>
Total	659	0	0	0	0	659
Federal Aviation Administration (FAA)						
Orange Co.	8,625	0	0	0	0	8,625
Osceola Co.	2,520	0	3,600	0	0	6,120
Seminole Co.	<u>17,550</u>	<u>0</u>	<u>0</u>	<u>10,500</u>	<u>0</u>	<u> 28,050</u>
Total	28,695	0	3,600	10,500	0	42,795
Federal Transit Administration (FTA)						
Orange Co.	98,387	32,318	20,318	4,000	1,000	156,023
Seminole Co.	<u>2,050</u>	<u>0</u>	<u>0</u>	<u>0</u>	<u>0</u>	<u>2,050</u>
Total	100,437	32,318	20,318	4,000	1,000	158,073
FHWA Transfer to FTA (FTAT)						
Orange Co.	6,423	6,551	6,948	5,681	5,844	31,447
Federal High Priority Projects (HPP, FHPP)						
Orange Co.	1,710	0	0	0	0	1,710
Highway Safety Program (HSP)						
Orange Co.	5,202	0	0	0	0	5,202
Osceola Co.	186	0	1,141	0	0	1,327
Seminole Co.	0	514	0	0	0	514
Orange & Seminole Co. (I-4 Managed Lanes)	<u>0</u>	<u>11,000</u>	<u>11,000</u>	<u>11,000</u>	<u>11,000</u>	<u>44,000</u>
Total	5,388	11,514	12,141	11,000	11,000	51,043
National Highway System (NH, NHAC)						
Orange Co.	77	0	0	0	0	77
Seminole Co.	<u>32,654</u>	<u>0</u> 0	<u>0</u>	<u>0</u> 0	<u>0</u>	<u>32,654</u>
Total	32,731	0	0	0	0	32,731

Funding Category (Funding Code)	2013/14	2014/15	2015/16	2016/17	2017/18	Totals
Federal Funding Categories (cont'd)						
National Highway Performance Program (NHPP, NHRE)						
Orange Co.	0	6,040	2,569	0	0	8,609
Osceola Co.	<u>647</u>	<u>0</u>	<u>0</u>	<u>0</u> 0	<u>0</u>	<u>647</u>
Total	647	6,040	2,569	0	0	9,256
New Starts Transit Program (NSTP)						
Region (SunRail)	52,709	6,900	0	0	0	59,609
Planning (PL)						
Orange Co.	1,349	1,348	1,348	1,348	1,348	6,741
Redistribution of Funds (RED)						
Osceola Co.	14	0	0	0	0	14
Rail Highway Crossings (RHH, RHP)						
Orange Co.	167	0	0	0	0	167
STP Earmarks - (S125, S129)						
Orange Co.	184	0	0	0	0	184
Osceola Co.	<u>311</u>				<u>0</u>	<u>311</u>
Total	495	<u>0</u> o	<u>0</u> 0	<u>0</u> o	0	495
STP, Any Area (SA)						
Orange Co.	714	19,471	6,610	862	6,510	34,167
Osceola Co.	1,665	0	20,994	0	5	22,664
Seminole Co.	23,133	<u>110</u>	<u>0</u>	<u>29</u>	<u>0</u>	23,272
Total	25,512	19,581	27,604	891	6,515	80,103
STP Enhancement (SE)						
Orange Co.	101	0	0	0	0	101
Seminole Co.	<u>88</u>	<u>0</u>	<u>0</u>	<u>0</u> 0	<u>0</u>	<u>88</u>
Total	189	0	0	0	0	189
STP, Mandatory Non-Urban (SN)						
Seminole Co.	4	0	0	0	0	4

Funding Category (Funding Code)	2013/14	2014/15	2015/16	2016/17	2017/18	Totals
Federal Funding Categories (cont'd)						
Safe Routes - (SR2E, SR2N, SR2S)						
Seminole Co.	2	0	0	0	0	2
STP Earmarks (ST10)						
Seminole Co.	533	0	0	0	0	533
STP over 200,000 Pop. (SU)						
Orange Co.	14,999	14,892	14,706	9,945	16,069	70,611
Osceola Co.	6,648	4,148	4,210	4,099	4,099	23,204
Seminole Co.	<u>9,508</u>	4,339	<u>4,465</u>	<u>9,334</u>	<u>3,208</u>	<u>30,854</u>
Total	31,155	23,379	23,381	23,378	23,376	124,669
Transportation Alternative Program (TALT, TALU)						
Orange Co.	2,652	1,583	2,639	4,138	1,902	12,914
Osceola Co.	0	657	396	396	395	1,844
Seminole Co.	<u>1,339</u>	<u>398</u>	<u>0</u>	<u>0</u>	<u>0</u>	<u>1,737</u>
Total	3,991	2,638	3,035	4,534	2,297	16,495
Transportation, Community & System Preservation (TCSP)						
Seminole Co.	140	0	0	0	0	140
Transportation Improvements (TIMP)						
Orange Co.	545	0	0	0	0	545
Total Federal Funds						
Orange Co.	155,655	101,464	71,287	27,192	36,390	391,988
Osceola Co.	14,126	6,675	33,261	4,495	4,499	63,056
Seminole Co.	91,795	7,311	7,575	19,863	3,208	129,752
Orange & Seminole Co. (I-4 Managed Lanes)	6,000	129,224	297,361	91,129	131,964	655,678
Region (SunRail)	<u>154,096</u>	<u> 19,900</u>	4,028	<u>4,485</u>	<u>4,610</u>	<u> 187,119</u>
Total	421,672	264,574	413,512	147,164	180,671	1,427,593

Funding Category (Funding Code)	2013/14	2014/15	2015/16	2016/17	2017/18	Totals
State Funding Categories						
State Bond Funds (BNBR, BNCA, BNDS, BNIR, BNPK)						
Orange Co.	20,000	28,373	0	0	0	48,373
Osceola Co.	2,609	0	0	0	0	2,609
Seminole Co.	9,003	<u>0</u>	<u>0</u>	<u>0</u>	<u>0</u>	9,003
Total	31,612	28,373	0	<u>0</u> 0	ō	59,985
Bridge Repair and Rehabilitation (BRP, BRRP, RBRP)						
Orange Co.	613	0	0	0	0	613
Osceola Co.	<u>78</u>	<u>0</u> 0	<u>0</u> 0	<u>0</u> 0	<u>0</u>	<u>78</u>
Total	691	ō	Ō	0	ō	691
County Incentive Grant Program (CIGP)						
Orange Co.	0	0	6,962	0	24	6,986
Unrestricted State Primary (D)						
Orange Co.	10,923	8,282	8,509	8,709	8,596	45,019
Osceola Co.	841	870	895	920	945	4,471
Seminole Co.	3,766	3,688	3,488	3,217	3,742	17,901
Region (SunRail)	<u>410</u>	<u>350</u>	<u>350</u>	<u>350</u>	<u>350</u>	<u>1,810</u>
Total	15,940	13,190	13,242	13,196	13,633	69,201
District Dedicated Revenue (DDR, DDRF)						
Orange Co.	42,389	68,414	36,100	55,653	41,091	243,647
Osceola Co.	9,404	44,955	482	3,395	20,753	<i>7</i> 8,989
Seminole Co.	8,407	49,971	4,365	3,391	13,376	79,510
Orange & Seminole Co. (I-4 Managed Lanes)	200	0	35,138	12,367	0	<i>47,705</i>
Region (SunRail)	<u>562</u>	<u>4,500</u>	<u>0</u>	<u>0</u>	<u>0</u>	<u>5,062</u>
Total	60,962	167,840	76,085	74,806	75,220	454,913
Inter/Intrastate Highway (DI)						
Orange Co.	224	0	0	0	0	224
Seminole Co.	0	0	0	0	39,971	39,971
Region (SunRail)	<u>0</u>	<u>1,511</u>	<u>0</u>	<u>10,397</u>	<u>8,146</u>	<u>20,054</u>
Total	224	1,511	0	10,397	48,117	60,249

Funding Category (Funding Code)	2013/14	2014/15	2015/16	2016/17	2017/18	Totals
State Funding Categories (cont'd)						
In-House Product Support (DIH)						
Orange Co.	4,846	546	1,355	239	100	7,086
Osceola Co.	1,248	576	322	195	158	2,499
Seminole Co.	1,171	2,045	0	0	978	4,194
Orange & Seminole Co. (I-4 Managed Lanes)	2,125	0	0	0	0	2,125
Region (SunRail)	<u>1,516</u>	<u>0</u>	<u>0</u>	<u>0</u>	<u>0</u>	<u>1,516</u>
Total	10,906	3,167	1,677	434	1,236	17,420
Overhead (DIOH)						
Orange & Seminole Co. (I-4 Managed Lanes)	695	0	0	0	0	695
Advance Acquisition of Intrastate Corridor (DIRS)						
Orange Co.	878	0	0	0	0	<i>878</i>
Strategic Intermodal System (DIS)						
Orange Co.	283	7,515	498	512	526	9,334
Osceola Co.	0	0	0	1,683	0	1,683
Orange & Seminole Co. (I-4 Managed Lanes)	500	593	300	300	300	1,993
Region (SunRail)	<u>17,759</u>	<u>0</u>	<u>11,722</u>	<u>803</u>	<u>825</u>	<u>31,109</u>
Total	18,542	8,108	12,520	3,298	1,651	44,119
State Public Transportation Office (DPTO)						
Orange Co.	10,822	13,178	10,964	10,519	9,964	55,447
Osceola Co.	850	904	1,052	395	1,100	4,301
Seminole Co.	746	57	50	0	0	853
Region (SunRail)	<u>20,232</u>	<u>13,610</u>	<u>5,200</u>	<u>5,200</u>	<u>6,200</u>	<u>50,442</u>
Total	32,650	27,749	17,266	16,114	17,264	111,043
Primary Highways and PTO (DS)						
Orange Co.	78,161	14,133	18,419	0	7,406	118,119
Osceola Co.	4,889	11,670	0	204	0	16,763
Seminole Co.	5,211	1,379	0	0	15,239	21,829
Orange & Seminole Co. (I-4 Managed Lanes)	2,500	0	34,476	0	12,777	<i>4</i> 9, <i>7</i> 53
Region (SunRail)	18,049	2,000	1,000	1,000	<u>0</u>	22,049
Total	108,810	29,182	53,895	1,204	35,422	228,513

Funding Category (Funding Code)	2013/14	2014/15	2015/16	2016/17	2017/18	Totals
State Funding Categories (cont'd)						
Weighs Stations (DWS)						
Osceola Co.	0	640	0	0	0	640
General Revenue for SIS (GMR)						
Orange Co.	0	0	0	0	15,000	15,000
Seminole Co.	0	0	0	0	4,400	4,400
Region (SunRail)	<u>11</u> 11	<u>0</u>	<u>0</u>	<u>0</u>	<u>0</u>	<u>11</u>
Total	11	0	0	0	19,400	19,411
Fixed Capital Outlay (FCO)						
Orange Co.	525	0	0	552	26,588	27,665
State Economic Development (SED)						
Orange Co.	1,490	0	0	0	0	1,490
State Infrastructure Bank Loan (SIB1)						
Orange Co.	11,766	0	0	0	0	11,766
Osceola Co.	42,182	0	0	0	0	42,182
Region (SunRail)	<u>22,182</u>	<u>0</u>	<u>0</u>	<u>0</u>	<u>0</u>	<u>22,182</u>
Total	76,130	0	0	0	0	76,130
Strategic Economic Corridors (STED)						
Seminole Co.	0	0	0	0	17,992	17,992
Orange & Seminole Co. (I-4 Managed Lanes)	<u>0</u> 0	<u>149,466</u>	<u>184,923</u>	<u>66,092</u>	<u>130,708</u>	<u>531,189</u>
Total	0	149,466	184,923	66,092	148,700	549,181
State Toll Road/Turnpike Funds						
Orange Co.	21,366	15,373	14,248	13,570	13,193	<i>77,750</i>
Osceola Co.	589	3,865	31,659	708	1,329	38,150
Seminole Co.	11,296	31,231	27,482	2,482	36,453	108,944
Orange & Seminole Co. (I-4 Managed Lanes)	<u>0</u>	<u>10,928</u>	<u>0</u>	<u>0</u>	<u>0</u>	<u>10,928</u>
Total	33,251	61,397	73,389	16,760	50,975	235,772
Transportation Regional Incentive Program (TRIP)						
Seminole Co.	237	5,737	1,756	0	0	7,730

April 2014 | |-8

Funding Category (Funding Code)	2013/14	2014/15	2015/16	2016/17	2017/18	Totals
State Funding Categories (cont'd)						
OOCEA Repayment of Dept (WKOC)						
Seminole Co.	0	11,821	0	0	19,412	31,233
Total State Funds						
Orange Co.	204,286	155,814	97,055	89,754	122,488	669,397
Osceola Co.	62,690	63,480	34,410	7,500	24,285	192,365
Seminole Co.	91,795	7,311	7,575	19,863	3,208	129,752
Orange & Seminole Co. (I-4 Managed Lanes)	6,000	129,224	297,361	91,129	131,964	655,678
Region (SunRail)	80,721	21,971	18,272	17,750	15,521	154,235
Total	445,492	377,800	454,673	225,996	297,466	1,801,427
Local Funding Categories						
Local Funds for Federal/State Projects (LF, LFD, LFF, LFF	• • •					
Orange Co.	167,927	147,093	138,330	118,684	143,342	715,376
Osceola Co.	1,575	814	3,388	13,818	8,153	27,748
Seminole Co.	21,301	3,328	2,943	2,651	7,333	37,556
Orange & Seminole Co. (I-4 Managed Lanes)	0	0	0	0	75,000	75,000
Region (SunRail)	<u>62,680</u>	<u>15,646</u>	<u>11,665</u>	<u>13,121</u>	<u>14,491</u>	<u>117,603</u>
Total	253,483	166,881	156,326	148,274	248,319	973,283
Other Local Funds						
Orange Co.	243,493	276,205	257,466	46,455	3,950	827,569
Osceola Co.	7,906	17,388	9,331	204,802	95,021	334,448
Seminole Co.	<u>14,670</u>	<u>13,715</u>	<u>0</u>	<u>0</u>	<u>0</u>	<u>28,385</u>
Total	266,069	307,308	266,797	251,257	98,971	1,190,402
Total Local Funds						
Orange Co.	411,420	423,298	395,796	165,139	147,292	1,542,945
Osceola Co.	9,481	18,202	12,719	218,620	103,174	362,196
Seminole Co.	35,971	17,043	2,943	2,651	7,333	65,941
Orange & Seminole Co. (I-4 Managed Lanes)	0	0	0	0	75,000	75,000
Region (SunRail)	62,680	<u>15,646</u>	<u>11,665</u>	<u>13,121</u>	<u>14,491</u>	<u>117,603</u>
Total	519,552	474,189	423,123	399,531	347,290	2,163,685

Funding Category (Funding Code)	2013/14	2014/15	2015/16	2016/17	2017/18	Totals
Total Programmed Funds	1,386,716	1,116,563	1,291,308	802,691	825,427	5,422,705
Total Non-Programmed Candidate Funds	27,359	29,390	41,143	13,606	13,914	125,412
Grand Total Funding	1,414,075	1,145,953	1,332,451	816,297	839,341	5,548,117

Section III

MetroPlan Orlando Transportation Improvement Program Federal & State Funded Highway Projects

Note: In order to meet the federal requirements for MPOs to include the total costs of the projects in their TIPs, MetroPlan Orlando's TIP is formatted to include the FY 2013/14-2017/18 cost figures, as well as the historic cost and estimated future cost of each project. For each TIP project that is also included in MetroPlan Orlando's 2030 Long Range Transportation Plan (LRTP), the project's LRTP page reference is shown in the column to the right of the project's Work Description column in the TIP. For more details on the TIP format, see page I-10 in the Executive Summary.

MetroPlan Orlando Transportation Improvement Program Interstate Highway Projects

Orange County

FDOT Financial		Project Description					Historic Cost Prior to		(\$000's)							Total Project	
Management Number	Project Name or Designation	From	То	Length (Miles)	Work Description	2030 LRTP Reference	RTP 2013/14	2013/14	2014/15	2015/16	2016/17	2017/18	Funding Sources	Project Phases	Cost After 2017/18 (\$000's)	Cost (\$000's)	Responsible Agency
2424843 SIS Project	1-4	S of SR 435/Kirkman Rd.	S of SR 500/US 441	5.25	Add 4 Managed Lanes/ Improve I-4/SR 435 Int.	Tech. Rep. 3 page 9	11,362	<u>19</u>	0 0	<u>0</u> 0		<u>0</u> 0	<u>DIH</u> Total	PE	0	11,381	FDOT
2424844 SIS Project	I-4	S of SR 500/US 441	S of Ivanhoe Blvd.	4.07	Add 4 Managed Lanes	Tech. Rep. 3 page 9	19,947	<u>83</u>		<u>0</u> 0		<u>0</u> 0	<u>DIH</u> Total	PE	0	20,030	FDOT
2424845 SIS Project	1-4	S of Ivanhoe Blvd.	N of Kennedy Blvd.	4.88	Add 4 Managed Lanes	Tech. Rep. 3 page 9	9,702	149 149		<u>0</u> 0		<u>0</u> 0	<u>DDR</u> Total	ENV	0	9,851	FDOT
2424846 SIS Project	I-4	N of Kennedy Blvd.	Orange/Seminole Co. Line	1.23	Add 4 Managed Lanes	Tech. Rep. 3 page 9	16,377	42 <u>40</u> 82	<u>0</u>	0 <u>0</u> 0	0	0 <u>0</u> 0	DIH <u>ACNH</u> Total	PE ROW	0	16,459	FDOT
2424847 SIS Project	I-4	S of SR 528/Beachline Expy.	W of SR 435/Kirkman Rd.	3.60	Add 4 Managed Lanes	Tech. Rep. 3 page 9	3	17 <u>0</u> 17	1,090	0 2,410 2,410	0	0 <u>0</u> 0	DIH <u>ACNP</u> Total	PE PE	224,500	228,020	FDOT
2424848 SIS Project	1-4	Orange/Osceola Co. Line	W of SR 528/Beachline Expy.	5.65	Add 4 Managed Lanes	Tech. Rep. 3 page 9	3	17 <u>0</u> 17	<u>1,500</u>	4,010 4,010	0	0 <u>0</u> 0	DIH ACNP Total	PE PE	301,200	306,730	FDOT
4084161 SIS Project	I-4 Master Plan	Countywide		24.67	Advance Right-of-Way Acquisition	Tech. Rep. 3 page 9	328,157	1,257 1,305 20,000 1 23 878 944 <u>76</u> 24,484	0 28,373 0 0 0 0 0	0 0 0 0 0 0 0 0	0 0 0 0 0 0	0 0 0 0 0 0 0 0	ACNH ACNP BNIR DDR DIH DIRS LF NHAC	ROW ROW ROW ROW ROW ROW ROW	0	381,014	FDOT
4251741 SIS Project	I-4 (westbound)	SR 482/Sand Lake Rd.	E of Conroy Rd.	4.46	Resurfacing	Overview page 27	3,425	<u>20</u> 20	0 0	<u>0</u> 0		_	<u>ACIM</u> Total	CST	0	3,445	FDOT
4288811 SIS Project	I-4	Rio Grande Ave.	Lee Rd.	7.61	Resurfacing	Overview page 27	20	10 <u>3</u> 13	<u>0</u>	0 <u>0</u> 0	0	0 <u>0</u> 0	ACIM <u>DIH</u> Total	PE PE	0	33	FDOT
4290791 SIS Project	1-4	Orange/Osceola Co. Line	E of SR 536	1.74	Resurfacing	Overview page 27	197	6,051 6,054		0 <u>0</u> 0	0	0 <u>0</u> 0	EB <u>ACNP</u> Total	PE CST	0	6,251	FDOT

April 2014

MetroPlan Orlando Transportation Improvement Program Interstate Highway Projects

Orange County

			Project Description				Historic							Estimated			
FDOT							Cost				(\$000's)				Future	Total	
Financial							Prior to		1			1			Cost After	Project	
Management	Project Name or	_	_	Length	w . b	2030 LRTP	2013/14	2012/11	204.444	2015/11	2014/17	2047/40	_	Project	2017/18	Cost	Responsible
Number	Designation	From	То	(Miles)	Work Description	Reference	(\$000's)	2013/14	2014/15	2015/16	2016/17	2017/18	Sources	Phases	(\$000's)	(\$000's)	Agency
4292431	I-4	W of Central Florida Pkwy.	E of Central Florida Pkwy.	0.97	Lighting	Overview		3	0	0	0	<u>0</u>	DIH	CST			FDOT
SIS Project						page 27	648	3	0	0	0	0	Total		0	651	
4294841	I-4	Multiple Locations		0.07	Bridge Repair/Rehabilitation	Overview		59	0	0	0	0	BRRP	CST			FDOT
SIS Project						page 27		<u>20</u> 79	<u>0</u>	<u>0</u>	<u>0</u>	<u>0</u>	<u>DIH</u>	CST			
							262	79	0	0	0	0	Total		0	341	
4294931	1-4	at Eatonville Rd. Bridge		0.02	Bridge Repair/Rehabilitation	Overview		14	0	0	0	0	DIH	PE			FDOT
SIS Project						page 27		96	0	0	0	0	BRRP	CST			
							395	44	<u>0</u>	<u>0</u>	0	<u>0</u>	<u>DIH</u>	CST			
							393	154	0	0	0	0	Total		0	549	
4306441	I-4	E of SR 536	W of SR 528/Beachline Expy.	4.28	Resurfacing	Overview		5	0	0	0	0	ACNP	PE			FDOT
SIS Project						page 27		<u>0</u>	12,993	<u>0</u>	<u>0</u>	<u>0</u>	<u>ACNP</u>	CST			
							292	5	12,993	0	0	0	Total		0	13,290	
4324531	1-4	SR 528/Beachline Expy.	SR 435/Kirkman Rd.	3.23	Resurfacing	Overview		265	0	0	0	0	ACNP	PE			FDOT
SIS Project						page 27		<u>0</u>	<u>0</u>	6,022		<u>0</u>	<u>ACNP</u>	CST			
							0	265	0	6,022	0	0	Total		0	6,287	
4339161	1-4	SR 535	SR 528/Beachline Expy.	4.35	Landscaping	Overview		224	0	0	0	0	DI	CST			FDOT
SIS Project						page 27		100	0	0	0	0	DIH	CST			
								<u>540</u>	0	<u>0</u>	0	<u>0</u>	<u>DS</u>	CST			
							0	864	0	0	0	0	Total		0	864	

MetroPlan Orlando Transportation Improvement Program Interstate Highway Projects Osceola County

			Project Description				2013/14-2017/18 Historic Project Status and Cost										
FDOT Financial							Cost Prior to	(\$000's)							Estimated Future Cost After	Total Project	i
Management	Project Name or			Length		2030 LRTP	2013/14						Funding	Project	2017/18	Cost	Responsible
Number	Designation	From	То	(Miles)	Work Description	Reference	(\$000's)	2013/14	2014/15	2015/16	2016/17	2017/18	Sources	Phases	(\$000's)	(\$000's)	Agency
4165181	1-4	US 192	Osceola Pkwy.	1.23	Construct Braided Ramp	Overview		1	0	0	0	0	DIH	PE			FDOT
SIS Project						page 27		54	0	0	0	0	DDR	CST			
								<u>22</u>	<u>0</u>	<u>0</u>	<u>0</u>	<u>0</u>	DIH	CST			
							14,487	77	0	0	0	0	Total		0	14,564	
4314561	1-4	Polk/Osceola Co. Line	Orange/Osceola Co. Line	7.89	Add 4 Managed Lanes	Tech. Rep. 3		8	0	0	0	0	DIH	PE			FDOT
SIS Project						page 9		<u>0</u>	1,870	2,920	<u>0</u>	<u>0</u>	<u>ACNH</u>	PE			
							2	8	1,870	2,920		0	Total		70,930	75,730	
4324161	1-4	Ramps at World Dr.		4.88	Resurfacing	Overview		150	0	0	0	0	DIH	PE			FDOT
SIS Project						page 27		0	0	11	0	0	DDR	CST			
								0	0	322	0	0	DIH	CST			
								<u>0</u>	<u>0</u>	<u>3,330</u>	<u>0</u>	<u>0</u>	<u>SA</u>	CST			
							0	150	0	3,663	0	0	Total		0	3,813	

Seminole County

2425922	I-4	Orange/Seminole Co. Line	0.25 mi. N of Central Pkwy.	2.54	Add 4 Managed Lanes	Tech. Rep. 3		<u>11</u>	<u>0</u>	<u>0</u>	0	0	DIH	PE			FDOT
SIS Project						page 9	7,466	11	0	0	0	0	Total		0	7,477	
2425923	I-4	0.25 mi. N of Central Pkwy.	1.0 mi. N of SR 434	2.53	Add 4 Managed Lanes	Tech. Rep. 3		44	<u>0</u>	<u>0</u>	<u>0</u>	<u>0</u>	NHAC	PE			FDOT
SIS Project						page 9	3,496	44	0	0	0	0	Total		0	3,540	
2425924	1-4	E of SR 434	Seminole/Volusia Co. Line	8.99	Add 4 Managed Lanes	Tech. Rep. 3		15	0	0	0	0	DIH	PE			FDOT
SIS Project						page 9		<u>0</u>	1,950	<u>3,110</u>	0	<u>0</u>	<u>ACNP</u>	PE			
							5	15	1,950		0	0	Total		455,000	460,080	
2427022	I-4	at SR 15/600/US 17/92		1.21	Reconstruct Eastbound Exit	Tech. Rep. 3		3	0	0	0	0	BNIR	ROW			FDOT
SIS Project					Ramp	page 38		<u>4</u>	<u>0</u>	<u>0</u>	0	<u>0</u>	DIH	ROW			
							27,878	7	0	0	0	0	Total		0	27,885	
4075731	I-4	at SR 46		3.52	Minor Interchange	Tech. Rep. 3		20	0	0	0	0	DIH	DSB			FDOT
SIS Project					Improvements	page 9		<u>54</u>	<u>0</u>	<u>0</u>	0	<u>0</u>	<u>LF</u>	DSB			
							52,954	74	0	0	0	0	Total		0	53,028	
4084171	I-4 Master Plan	Orange/Seminole Co. Line	Seminole/Volusia Co. Line	14.14	Advance Right-of-Way	Tech. Rep. 3		4,500	0	0	0	0	BNIR	ROW			FDOT
SIS Project					Acquisition	page 9		2	0	0	0	0	DIH	ROW			
								32,610	<u>0</u>	<u>0</u>	0	<u>0</u>	<u>NHAC</u>	ROW			
							98,663	37,112	0	0	0	0	Total		0	135,775	

April 2014

MetroPlan Orlando Transportation Improvement Program Interstate Highway Projects Seminole County

			Project Description				Historic			13/14-2017 ct Status aı				Estimated		
FDOT							Cost			(\$000's)				Future	Total	
Financial							Prior to							Cost After	Project	
Management	Project Name or			Length		2030 LRTP	2013/14					Funding	Project	2017/18	Cost	Responsible
Number	Designation	From	То	(Miles)	Work Description	Reference	(\$000's)	2013/14	2014/15 2015/16	2016/17	2017/18	Sources	Phases	(\$000's)	(\$000's)	Agency
4290801	1-4	W of EE Williamson Rd.	W of Lake Mary Blvd.	2.11	Resurfacing	Overview		1	0 0	0	0	DIH	PE			FDOT
SIS Project		Overpass				page 27		4,246	0 0	0	0	<u>ACNP</u>	CST			
							117	4,247	0 0	0	0	Total		0	4,364	
4345231	1-4	at SR 436		0.01	Safety Project	Overview		10	0 0	0	0	DIH	PE			FDOT
SIS Project						page 27		<u>100</u>	0 0	0	0	<u>DS</u>	PE			
							0	110	0 0	0	0	Total		0	110	

Orange & Seminole Counties

4321931	I-4	W of SR 435/Kirkman Rd.	E of SR 434	21.10	Add 4 Managed Lanes	Tech. Rep. 3		6,000	0	0	0	0	ACSA	PE			FD
SIS Project						page 9		200	0	0	0	0	DDR	PE			
								2,125	0	0	0	0	DIH	PE			
								695	18	18	18	18	DIOH	PE			
								500	300	300	300	300	DIS	PE			
								2,500	0	0	0	0	DS	PE			
								0	118,224	286,361	80,129	120,964	ACNP	CST			
								0	293	0	0	0	DIS	CST			
								0	10,928	0	0	0	PKYI	CST			
								0	149,466	184,923	66,092	130,708	STED	CST			
								0	0	35,138	12,367	0	DDR	CST			
								0	0	34,476	0	12,777	DS	CST			
								0	0	0	0	75,000	LF	CST			
								<u>0</u>	11,000	11,000	11,000	<u>11,000</u>	<u>HSP</u>	CST			
							909,779	12,020	290,229	552,216	169,906	350,767	Total		4,536,868@	6,821,785	

Φ The estimated future cost of \$4.537 billion for the I-4 ultimate project from west of Kirkman Road to east of SR 434 includes approximately \$349 million for the actual construction of the project from FY 2018/19 through FY 2020/21 and an additional \$4.188 billion in availability payments to the concessionaire to operate and maintain the facility from FY 2019/20 through FY 2053/54.

Orange County

FDOT			Project Description				Historic Cost				13/14-2017 ct Status an (\$000's)				Estimated Future	Total	
Financial Management Number	Project Name or Designation	From	То	Length (Miles)	Work Description	2030 LRTP Reference	Prior to 2013/14 (\$000's)	2013/14	2014/15	2015/16	2016/17	2017/18	Funding Sources	-	Cost After 2017/18 (\$000's)	Project Cost (\$000's)	Responsible Agency
2384295	SR 50	Orange/Lake Co. Line	E ramps of Florida's Turnpike	1.74	Widen to 6 Lanes	Lake-Sumter MPO LRTP	7,551	357 <u>12</u> 369	<u>0</u>	0 <u>0</u> 0		0 <u>0</u> 0	SIB1 <u>DIH</u> Total	ROW CST	0	7,920	FDOT
2392032	SR 50	W of SR 436	0.2 Mile W of SR 417	3.63	Widen to 6 Lanes & Flyover at SR 436	Tech. Rep. 3 page 36	79,578	<u>10</u> 10		<u>0</u> 0	_	<u>0</u> 0	<u>DIH</u> Total	CST	0	79,588	FDOT
2392033	SR 50	0.3 mi. E of SR 417	Dean Rd.	1.04	Widen to 6 Lanes	Tech. Rep. 3 page 36	69,473	109 <u>9,000</u> 9,109	9,000	9,000 9,000	9,000	9,000 9,000	SIB1 <u>DDR</u> Total	CST Payback	0	114,582	FDOT
2392034	SR 50	Dean Rd.	E. Old Cheney Hwy.	4.91	Widen to 6 Lanes	Tech. Rep. 3 page 36	6,308	14 22,575 7,690 103 40,017 975 1,485 72,859	0 2,500 0 0 0	0 0 146 0 0 0 0	0 0 0 0 0	0 0 0 0 0 0 0	DIH LF DDR DIH DS LF DDR Total	PE RRU CST CST CST CST INC	0	81,813	FDOT
2392037	SR 50	E. Old Cheney Hwy.	SR 520	5.27	Widen to 6 Lanes	Tech. Rep. 3 page 11	0	0 <u>0</u> 0	0 <u>0</u> 0	0 <u>0</u> 0	0	5,200 <u>100</u> 5,300	DDR <u>DIH</u> Total	PE PE	22,300	27,600	FDOT
2392663	SR 15/Hoffner Ave.	N of Lee Vista Blvd.	W of SR 436	2.68	Widen to 4 Lanes	Tech. Rep. 3 page 11	4,513	616 10 0 0 626	0 0 0	0 0 0 <u>0</u>	0 19,115 <u>165</u>	<u>0</u>	DDR DIH DDR <u>DIH</u> Total	PE PE CST CST	0	24,419	FDOT
2392664	SR 15/Hoffner Ave.	W of SR 436	Conway Rd.	1.13	Widen to 4 Lanes	Tech. Rep. 3 page 11	0	0 <u>0</u> 0	0 0 0	0 <u>0</u> 0	<u>54</u>	0 <u>0</u> 0	DDR <u>DIH</u> Total	CST CST	0	6,429	FDOT
2393041	SR 530/US 192	Lake/Orange Co. Line	E of Secret Lake Dr.	1.73	Widen to 6 Lanes	Tech. Rep. 3 page 14	15,164	6 500 113 1,161 412 2,192	0 0 0 0 0	0 0 0 0 0 0	0 0 0 0	0 0 0 0 0	DIH LF DIH DS <u>LFP</u> Total	PE RRU DSB DSB DSB	0	17,356	FDOT

Orange County

			Project Description				Historic				13/14-2017 ct Status ar				Estimated		
FDOT Financial							Cost Prior to				(\$000's)				Future Cost After	Total Project	
Management	Project Name or			Length		2030 LRTP	2013/14						Funding	Project	2017/18	Cost	Responsible
Number	Designation	From	То	(Miles)	Work Description	Reference	(\$000's)	2013/14	2014/15	2015/16	2016/17	2017/18	Sources		(\$000's)	(\$000's)	Agency
2394221	SR 434/Forest City Rd.	SR 424/Edgewater Dr.	Orange/Seminole Co. Line	2.09	Widen to 6 Lanes	Tech. Rep. 3		1	0	0	0	0	DIH	PE			FDOT
						page 11		0	0	2,523		0	CM	ROW			
								0	0	475		0	DDR	ROW			
								0	0	197 <u>2,319</u>		0	DIH	ROW ROW			
							1,645	1	0	5,514		<u>0</u>	<u>DS</u> Total	KOW	12,850	20,010	
							1,010	•	•						12,000	20,010	
2394962	SR 423/434/	Shader Rd.	SR 424/Edgewater Dr.	1.85	New 6-Lane Road & Flyover at US 441	Tech. Rep. 3		16	0	0	0	0	ACSA	DSB			FDOT
	John Young Pkwy. Ext.				rtyover at 03 441	page 11		219	0	0	0	0	DDR <u>DIH</u>	DSB DSB			
							86,749	<u>10</u> 245	0	<u>0</u> 0	0	0	Total	D3B	0	86,994	
2394963	SR 423/John Young	SR 50	Shader Rd.	2.28	Widen to 6 Lanes	Tech. Rep. 3		3	0	0	0	0	DIH	PE			FDOT
	Pkwy.					page 11		0	281	316	5,922	0	DDR	ROW			
	•							0	11	23			DIH	ROW			
								0	0	5,900	0	0	DS	ROW			
								<u>130</u>	<u>0</u>	<u>0</u>	<u>0</u>	<u>0</u>	DDR	ENV			
							2,622	133	292	6,239	5,942	0	Total		14,340	29,568	
2395352	SR 50	E Ramps of Florida's Turnpike	Avalon Rd.	1.27	Widen to 6 Lanes	Tech. Rep. 3		39	0	0	0	0	DDR	CST			FDOT
						page 36		9	0	0	0	0	DIH	CST			
								<u>15</u>	<u>0</u>	0	0	<u>0</u>	<u>DS</u>	CST			
							16,003	63	0	0	0	0	Total		0	16,066	
2395353	SR 50	SR 429/Western Expy.	E of West Oaks Mall	2.56	Widen to 6 Lanes	Tech. Rep. 3		5	0	0	0	0	DIH	PE			FDOT
						page 11		121	0	0	0	0	DIH	ROW			
								0	5,000	0		0	LF	RRU			
								0	600 2,525	0	_	0	SA CM	RRU CST			
								0	3,463	0	_	Ŭ	DDR	CST			
								0	7,186	0	_	0	DS	CST			
								0	448	0	0	0	LF	CST			
								0	9,450	0	0	0	LFP	CST			
								<u>0</u>	<u>15,325</u>	<u>0</u>	_	<u>0</u>	<u>SA</u>	CST			
							19,128	126	43,997	0	87	0	Total		0	63,338	

Orange County

FDOT			Project Description				Historic Cost			13/14-2017 ct Status ar (\$000's)				Estimated Future	Total	
Financial							Prior to			,				Cost After	Project	
Management	Project Name or			Length		2030 LRTP	2013/14					Funding	Project	2017/18	Cost	Responsible
Number	Designation	From	То	(Miles)	Work Description	Reference	(\$000's)	2013/14	2014/15 2015/16	2016/17	2017/18	Sources	Phases	(\$000's)	(\$000's)	Agency
2395354	SR 50	Good Homes Rd.	Pine Hills Rd.	3.63	Widen to 6 Lanes	Tech. Rep. 3		276	0 0	0	0	DIH	ROW			
						page 36		4,374	0 0	0	0	SIB1	ROW			
								1,577	0 (0	0	LF	RRU			
								6,902		,	0	SIB1	RRU			
								3	0 0	,	0	DIH LF	CST CST			
								2 22		,	0	SIB1	CST			
							47,175	2 <u>3</u> 13,157	0 0		_	Total	C31	0	60,332	
							47,173				Ŭ				00,332	
2395355	SR 50	E of West Oaks Mall	W of Good Homes Rd.	0.45	Widen to 6 Lanes	Tech. Rep. 3		21				LF	RRU			FDOT
						page 11		134		,	0	DDR	CST			
								772	0 0	,	0	DIH	CST			
								307		,	0	DS	CST CST			
							15,609	1,240	0 0		0	<u>LF</u> Total	CST	0	16,849	
							15,009	1,240	0 0	, ,	U	Total			10,049	
4071433	SR 482/Sand Lake Rd.	Turkey Lake Rd.	Presidents Dr.	3.70	Widen to 6 Lanes	Tech. Rep. 3		2	0 0	0	0	DIH	PE			FDOT
						page 11		4	0 0	,	0	DDR	ROW			
								19	0 0	,	0	DIH	ROW			
								26		,	0	EB	ROW			
								1,643	0 0	<u> </u>	0	HPP	ROW			
							26.404	<u>545</u>	0 0		0	TIMP	ROW	0	20, 420	l
							26,181	2,239		, 0	U	Total		ı v	28,420	
4071434	SR 482/Sand Lake Rd.	W of Turkey Lake Rd.	Universal Blvd.	0.67	Widen to 6 Lanes	Tech. Rep. 3		10	0 (0	0	DIH	PE			FDOT
						page 11		385		,	0	DS	PE			
								0	0 376		0	DDR	RRU			
								0	0 3,175		0	LF	RRU			
								0	0 997		24		CST			
								0	0 79		0	DIH	CST			
								0	0 8,835		0	DS	CST			
							_	395	0 515 0 13,977		<u>0</u> 24	<u>SA</u> Total	CST	0	14,396	
							0	395	0 13,977	U	24	Total		ı u	14,396	

Orange County

FDOT			Project Description			_	Historic Cost				13/14-2017 ct Status an (\$000's)				Estimated Future	Total	
Financial Management Number	Project Name or Designation	From	То	Length (Miles)	Work Description	2030 LRTP Reference	Prior to 2013/14 (\$000's)	2013/14	2014/15	2015/16	2016/17	2017/18	Funding Sources	Project Phases	Cost After 2017/18 (\$000's)	Project Cost (\$000's)	Responsible Agency
4071435	SR 482/Sand Lake Rd.	Universal Blvd.	W of John Young Pkwy.	2.13	Widen to 6 Lanes	Tech. Rep. 3 page 11	0	0 0 0 0 0 0 0	10 652 0 0 0 0 0	0 0 0 0 0 0 0	0 0 0 0 0 0	0 0 100 10,500 2,449 10,665 7,306 6,510 37,530	DIH DS DS LF CM DDR DS SA Total	PE PE RRU RRU CST CST CST	0	38,192	FDOT
4071436	John Young Pkwy.	at SR 482/Sand Lake Rd.		2.07	Flyover	Tech. Rep. 3 page 11	1	19 0 0 0 19	0 0 0 0 <u>0</u>	0 6,962 7,420 <u>9,595</u> 23,977	0 0 0 0		DIH CIGP DDR LFP Total	PE CST CST CST	0	24,045	FDOT/ Orange Co.
4109831	SR 50	W of Avalon Rd.	SR 429/Western Expy.	3.06	Widen to 6 Lanes	Tech. Rep. 3 page 36	35,952	<u>1</u>	<u>0</u> 0	<u>0</u> 0	_	<u>0</u> 0	<u>DIH</u> Total	ROW	0	35,953	FDOT
4154681	SR 423/Lee Rd.	Adanson St.	US 441	4.93	Lighting	Overview page 27	0	<u>182</u> 182		<u>0</u> 0		<u>0</u> 0	DDR Total	CST	0	182	FDOT
4167241	SR 50	Countywide		27.69	Advanced ROW Acquisition	Tech. Rep. 3 page 11	48,563	3,455 875 <u>27,062</u> 31,392	0 <u>3,432</u>	0 0 <u>0</u> 0	0 <u>0</u>	0 0 <u>0</u> 0	DDR DIH <u>DS</u> Total	ROW ROW ROW	0	97,122	FDOT
4197741	Church St.	Division Ave.	Tampa Ave.	1.25	Streetscaping	Overview page 27	15,234	3 <u>67</u> 70		0 <u>0</u> 0	<u>0</u>	0 <u>0</u> 0	EB <u>HPP</u> Total	CST CST	0	15,304	FDOT
4200861	Good Homes Rd.	SR 408	N of SR 50	0.52	Widen to 4 Lanes	Tech. Rep. 3 page 35	6,141	319 478 <u>708</u> 1,505	0 <u>0</u>	0 0 <u>0</u> 0	0 <u>0</u>	0 0 <u>0</u> 0	LF LF <u>LF</u> Total	ROW RRU CST	0	7,646	Orange Co.
4213171	SR 482/Sand Lake Rd.	over Skylake Canal		0.02	Bridge Repair/Rehabilitation	Overview page 27	304	4 <u>5</u>		<u>0</u> 0		<u>0</u> 0	<u>DIH</u> Total	CST	0	349	FDOT
4220091	SR 438/Silver Star Rd.	Hiawassee Rd.	Princeton St.	2.55	Resurfacing	Overview page 27	2,689	4	<u>0</u> 0	<u>0</u> 0	_	<u>0</u> 0	<u>DIH</u> Total	CST	0	2,693	FDOT

Orange County

FDOT			Project Description				Historic Cost			013/14-201 ect Status a (\$000's)				Estimated Future	Total	
Financial Management Number	Project Name or Designation	From	То	Length (Miles)	Work Description	2030 LRTP Reference	Prior to 2013/14 (\$000's)	2013/14	2014/15 2015/1	6 2016/17	2017/18	Funding Sources	Project Phases	Cost After 2017/18 (\$000's)	Project Cost (\$000's)	Responsible Agency
4220101	SR 438/Silver Star Rd.	SR 500/US 441	E of Smith St./Coolidge Ave.	0.29	Resurfacing	Overview page 27	356	<u>5</u> 5	<u>0</u> 0	<u>0</u> <u>0</u> 0	0 0	<u>DIH</u> Total	CST	0	361	FDOT
4220482	SR 436	Old Cheney Hwy.	Orange/Seminole Co. Line	3.21	Drainage Improvements	Overview page 27	493	9 <u>39</u> 48		0 0 0 0	0 0 0 0	DIH <u>DIH</u> Total	PE CST	0	541	FDOT
4233531	SR 426/Fairbanks Ave.	I-4	SR 15/600/US 17/92	1.05	Resurfacing	Overview page 27	6,306	1 <u>119</u> 120		0 0 0 0	0 0 0 0	DIH <u>DIH</u> Total	PE CST	0	6,426	FDOT
4233561	SR 423/John Young Pkwy./Lee Rd.	SR 50	Wymore Rd.	5.45	Resurfacing	Overview page 27	3,955	48 48	<u>0</u> o	<u>0</u> <u>0</u>	<u>0</u> <u>0</u>	<u>DIH</u> Total	CST	0	4,003	FDOT
4242171	SR 414/Maitland Blvd.	1-4	Maitland Ave.	1.39	Widen to 6 Lanes	Tech. Rep. 3 page 11	814	2 29 <u>1,650</u> 1,681	<u>0</u>	0 0 0 0 0 0 0 0 0 0 0 0 0 0 0 0 0 0 0	0 0 0 0 0	DIH DIH <u>DS</u> Total	PD&E PE PE	6,000	8,495	FDOT
4245731	SR 528/Beachline Expy.	SR 520	Orange/Brevard Co. Line	4.92	Guardrail	Overview page 27	1,375	1	<u>0</u> 0	<u>0</u> <u>0</u>	<u>0</u> <u>0</u>	DIH Total	PE	0	1,376	Orange Co.
4246271	SR 436	SR 50	Orange/Seminole Co. Line	3.66	Lighting	Overview page 27	717	380 <u>5</u> 385	<u>0</u>	0 0 0 0	0 0 0 0	DDR <u>DIH</u> Total	CST CST	0	1,102	Orange Co.
4248981	SR 551/Goldenrod Rd.	SR 552/Curry Ford Rd.	N of SR 408	1.94	Resurfacing	Overview page 27	524	9 1,968 151 68 905 212 3,313	0 0 0 0 0 0 0	0 0 0 0 0 0 0 0 0 0 0 0 0 0 0 0 0 0 0	0 0 0 0 0 0 0 0 0 0 0 0 0 0 0 0 0 0 0	DIH CM DDR DIH HSP SA Total	PE CST CST CST CST CST	0	3,837	FDOT
4248991	SR 424/Edgewater Dr.	S of Par St.	S of SR 434/Forest City Rd.	2.56	Resurfacing	Overview page 27	132	14 <u>3</u> 17	<u>0</u>	0 0 0 0	0 0 0 0	DIH <u>SA</u> Total	PE CST	0	149	FDOT
4272261	SR 530/US 192	Lake/Orange Co. Line	Orange/Osceola Co. Line	1.73	Resurfacing	Overview page 27	244	<u>8</u>	<u>0</u> 0	<u>0</u> <u>0</u> <u>0</u>	<u>0</u> <u>0</u>	<u>DIH</u> Total	PE	0	252	FDOT

Orange County

FDOT			Project Description				Historic Cost			13/14-2017 ct Status aı (\$000's)				Estimated Future	Total	
Financial							Prior to			(\$000 \$)				Cost After	Project	
Management	Project Name or			Length		2030 LRTP	2013/14					Funding	Project	2017/18	Cost	Responsible
Number	Designation	From	То	(Miles)	Work Description	Reference	(\$000's)	2013/14	2014/15 2015/16	2016/17	2017/18	Sources	Phases	(\$000's)	(\$000's)	Agency
4272281	SR 500/US 441	34th St.	SR 50	3.12	Resurfacing	Overview		494		<u> </u>	0	DDR	CST			FDOT
						page 27	6,150	<u>235</u> 729		-	0 0	<u>DIH</u> Total	CST	0	6,879	
4275641	SR 482/Sand Lake Rd.	over SR 435/Kirkman Rd.		0.04	Bridge Repair/Rehabilitation	Overview	·	5	0 0) 0	0	DIH	PE			FDOT
					. 3	page 27	5	5	0 0	-1	0	Total		0	10	
4288771	SR 482/Sand Lake Rd.	SR 527/Orange Ave.	W of SR 528	1.23	Resurfacing	Overview		1	0 0	<u> </u>	0	DIH	PE			FDOT
						page 27		1,229	0 0	,	0	DDR	CST CST			
							194	<u>36</u> 1,266	0 0 0 0	_	0 0	<u>DIH</u> Total	CST	0	1,460	
4289331	SR 482/Sand Lake Rd.	at CSX Rail Line		0.10	Improve Railroad Crossing	Overview		<u>4</u>	<u>o</u> <u>o</u>	0 0	0	DIH	CST			FDOT
						page 27	211	4	0 0	0	0	Total		0	215	
4289341	SR 15/Anderson St.	E of Mills Ave.	W of Hampton St.	0.47	Resurfacing	Overview		9	0 0	<u> </u>	<u>'</u> "	DIH	PE			FDOT
						page 27		82 13	0 0	,	0 0	DDR DIH	CST CST			
								<u>457</u>	0 0	0	0	<u>SA</u>	CST			
							109	561	0 0	0	0	Total		0	670	
4294821	SR 551/Goldenrod Rd.	over Cranestrand Canal		0.01	Bridge Repair/Rehabilitation	Overview		14	0 0	0	0	DIH	PE			FDOT
						page 27		3	0 0	<u> </u>	0	BRRP <u>DIH</u>	CST CST			
							84	<u>2</u> 20	0 0	-	0 0	Total	CST	0	104	
4294951	Republic Dr.	over I-4		0.15	Replace Pedestrian Fence	Overview		2	0 0	0	0	DIH	PE			FDOT
						page 27		55	0 0	,	0	BRRP	CST			
							128	<u>60</u> 117	0 0 0 0		0 0	<u>DIH</u> Total	CST	0	245	
4295681	SR 426/Fairbanks Ave.	W of Ward Ave.	W or Capen Ave.	0.20	Drainage Improvements	Overview		<u>17</u>	0 0) 0	0	DIH	CST			FDOT
		5				page 27	58		0 0		0	Total		0	75	
4295701	SR 15/Conway Rd.	Hoffner Ave.	Michigan Ave.	2.27	Drainage Improvements	Overview		<u>61</u>	<u>o</u> <u>c</u>		0	DIH	CST			FDOT
						page 27	466	61	0 0	0	0	Total		0	527	

Orange County

FDOT			Project Description				Historic Cost				13/14-2017 ct Status an (\$000's)				Estimated Future	Total	
Financial Management Number	Project Name or Designation	From	То	Length (Miles)	Work Description	2030 LRTP Reference	Prior to 2013/14 (\$000's)	2013/14	2014/15 2	2015/16	2016/17	2017/18	Funding Sources	Project Phases	Cost After 2017/18 (\$000's)	Project Cost (\$000's)	Responsible Agency
4306652	SR 500/US 441	W of Willow St.	Lake/Orange Co. Line	3.87	Pave Shoulders	Overview page 27	99	4 31 53 <u>665</u> 753		0 0 0 <u>0</u> 0	0 <u>0</u>	0 0 0 <u>0</u>	DIH DDR DIH <u>HSP</u> Total	PE CST CST CST	0	852	FDOT
4306691	US 17/92	S of SR 423/Lee Rd.	S of Lake Ave.	0.90	Rigid Pavement Rehab.	Overview page 27	1	160 9 0 0 169	0 1,428 <u>67</u>	0 0 0 <u>0</u> 0	0 0 <u>0</u>	0 0 0 <u>0</u>	DDR DIH DDR <u>DIH</u> Total	PE PE CST CST	0	1,665	FDOT
4306711	SR 536	W of I-4	SR 535	2.03	Resurfacing	Overview page 27	168	3 0 <u>0</u> 3	0 3,197 <u>67</u> 3,264	0 0 <u>0</u> 0	0 <u>0</u>	0 0 <u>0</u> 0	DIH DDR <u>DIH</u> Total	PE CST CST	0	3,435	FDOT
4306731	SR 50	Corner School Dr.	SR 520	3.60	Resurfacing (Amendment - April 2014)	Overview page 27	262	11 0 0 0 <u>0</u>	0 5 6,040 <u>67</u> 6,112	0 0 0 <u>0</u> 0	0 0 <u>0</u>	0 0 0 <u>0</u>	DIH DDR NHRE <u>SA</u> Total	PE CST CST CST	0	6,385	FDOT
4306732	SR 50	St. Anne St.	Orange/Brevard Co. Line	3.61	Resurfacing	Overview page 27	216	10 0 0 0 150 160	1,843 5 2,478 <u>0</u>	0 0 0 0 0	0 0 0 0	0 0 0 0 0	DIH DDR DS SA <u>DS</u> Total	PE CST CST CST ENV	0	4,702	FDOT
4307571	SR 527/Orange Ave.	S of Annie St.	N of Annie St.	0.14	Resurfacing	Overview page 27	554	2 <u>62</u> 64	0 <u>0</u> 0	0 <u>0</u> 0	<u>0</u>	0 <u>0</u> 0	DIH <u>DIH</u> Total	PE CST	0	618	FDOT
4309421	SR 50 & SR 520	Countywide		24.01	Signing/Pavement Markings	Overview page 27	54	6 35 112 <u>754</u> 907		0 0 0 <u>0</u> 0	0	0 0 0 <u>0</u>	DIH DDR DIH <u>HSP</u> Total	PE CST CST CST	0	961	FDOT

Orange County

FDOT Financial			Project Description				Historic Cost Prior to				13/14-2017 ct Status an (\$000's)				Estimated Future Cost After	Total Project	
Management Number	Project Name or Designation	From	То	Length (Miles)	Work Description	2030 LRTP Reference	2013/14 (\$000's)	2013/14	2014/15	2015/16	2016/17	2017/18	Funding Sources	Project Phases	2017/18 (\$000's)	Cost (\$000's)	Responsible Agency
4311631 SIS Project	SR 429/Wekiva Pkwy.	N of US 441	N of Ponkan Rd.	2.13	New Road Construction	Tech. Rep. 3 page 28	7	<u>2</u> 2	<u>0</u>	<u>0</u> 0	_	<u>0</u> 0	<u>DIH</u> Total	PE	ТВО	ТВД	FDOT
4311632 SIS Project	SR 429/Wekiva Pkwy.	N of Ponkan Rd.	N of Kelly Park Rd.	2.38	New Road Construction	Tech. Rep. 3 page 28	1	<u>2</u> 2	. <u>0</u>	<u>0</u> 0	_	<u>0</u> 0	<u>DIH</u> Total	PE	ТВО	ТВО	FDOT
4311633 SIS Project	SR 429/Wekiva Pkwy.	N of Kelly Park Rd.	CR 535/Mt. Plymouth Rd.	2.96	New Road Construction	Tech. Rep. 3 page 28	0	<u>3</u>	<u>0</u> o	<u>0</u> 0		<u>0</u> 0	<u>DIH</u> Total	PE	ТВО	ТВД	FDOT
4311634 SIS Project	SR 46/Wekiva Pkwy.	Lake/Orange Co. Line	System Interchange with SR 429	0.78	New Road Construction/ Realignment	Tech. Rep. 3 page 28	0	<u>3</u>	<u>0</u> o	<u>0</u> 0		<u>0</u> 0	<u>DIH</u> Total	PE	ТВО	ТВД	OOCEA
4311635 SIS Project	SR 429/Wekiva Pkwy.	Morris Access Rd.	Lake/Orange Co. Line	0.70	New Road Construction	Tech. Rep. 3 page 28	3,993	5 6,270 300 <u>43</u> 6,618	0 0 0	0 0 0 <u>0</u>	0 0 <u>0</u>	0 0 0 0 0	DIH DS DS <u>DIH</u> Total	PE ROW ENV DSB	0	10,611	FDOT
4319891	Various State Roads			14.42	Drainage Improvements	Overview page 27	0	0 <u>0</u> 0	192 2,298 2,490	0 <u>0</u> 0	<u>0</u>	0 <u>0</u> 0	DIH <u>DS</u> Total	CST CST	0	2,490	FDOT
4324021	SR 500/US 441	S of Spring Blvd.	CR 437A/Central Ave.	3.89	Resurfacing	Overview page 27	34	166 0 0 0 166	0 0 0 0	0 437 11 <u>5,832</u> 6,280	0 0 <u>0</u>	0 0 0 0 0	DIH DIH DS <u>SA</u> Total	PE CST CST CST	0	6,480	FDOT
4324071	SR 50	US 17/92	Shine Ave.	2.00	Resurfacing	Overview page 27	0	337 7 0 0 0 0 0 344	0 0 0 0 0 0	0 0 12 8 270 2,557 2,847	0 0 0 0	0 0 0 0 0 0	DDR DIH NHRE DDR DIH NHRE	PE PE RRU CST CST CST	0	3,191	FDOT
4324081	SR 423/Lee Rd.	I-4	US 17/92	1.20	Resurfacing	Overview page 27	0	229 7 0 0 236	0 0	0 1,606 <u>174</u> 1,780	0 0 <u>0</u>	0 0 0 0 0	DDR DIH DDR <u>DIH</u> Total	PE PE CST CST	0	2,016	FDOT

Orange County

FDOT Financial			Project Description				Historic Cost Prior to			13/14-2017 ct Status ar (\$000's)				Estimated Future Cost After	Total Project	
Management Number	Project Name or Designation	From	То	Length (Miles)	Work Description	2030 LRTP Reference	2013/14 (\$000's)	2013/14	2014/15 2015/16	2016/17	2017/18	Funding Sources	Project Phases	2017/18 (\$000's)	Cost (\$000's)	Responsible Agency
4330651	SR 50	Dean Rd.	Old Cheney Hwy.	7.95	Lighting	Overview page 27		10 <u>698</u>	<u>0</u> <u>0</u>	0	0 <u>0</u>	DIH <u>HSP</u>	PE CST			FDOT
							0	708	0 0	0	0	Total		0	708	
4332611	SR 520	over Outfall		0.01	Bridge Repair/Rehabilitation	Overview		5	0 0	_	0	DIH	PE			FDOT
						page 27		160	0 0		0	BRRP <u>DIH</u>	CST CST			
							1	166	0 0	_	0	Total	CST	0	167	
4334231	SR 552/Curry Ford Rd.	E of SR 436	SR 551/Goldenrod Rd.	1.29	Resurfacing	Overview		195	0 0	0	0	DDR	PE			FDOT
						page 27		10	0 0		0	DIH	PE			
								0	0 5	-	0	DDR	CST			
								0	0 69 0 <u>1,355</u>		0	DIH	CST CST			
							0	205		0	0 0	<u>DS</u> Total	C31	0	1,634	
4335381	SR 50 & SR 528	Countywide		0.07	Bridge Repair/Rehabilitation	Overview		2	0 0	0	0	DIH	PE			FDOT
						page 27		240	0 0		0	BRRP	CST			
								2	0 0	_	0	DIH	CST			
							19	5 249	0 0 0 0		<u>0</u>	<u>DS</u> Total	CST	0	268	
							19				ŭ	TOLAI		U	200	
4335951	SR 500/US 441	at SR 436		0.33	Lighting	Overview		43		-	· ·	DIH	CST			FDOT
						page 27	444	<u>79</u>			<u>0</u>	<u>DS</u>	CST			
							161	122	0 0	0	0	Total		0	283	
4336071	SR 50	over Econ River		1.08	Bridge Replacement	Overview		5	0 0	•	0	DIH	PE			FDOT
						page 27		320	0 0		0	DDR	ENV			
								0	13,858 0		0	DDR	DSB			
							614	325	134 0 13,992 0		0	<u>DIH</u> Total	DSB	0	14,931	
4337881	SR 426/Fairbanks Ave.	1-4	US 17/92	1.10	Underground Utilities	Overview		<u>10</u>	0 0	0	0	DIH	PE			FDOT
						page 27	550			_	0	Total		TBD	TBD	-
4339691	Taylor St.	at Florida Central Rail Line			Railroad Signal Safety Project	Overview		52		0	0	RHH	RRU			FDOT
						page 27		<u>115</u>		_	<u>0</u>	RHP	RRU		=	
							0	167	0 0	0	0	Total		0	167	

Orange County

			Project Description	T			Historic				13/14-2017 ct Status ar				Estimated		
FDOT Financial							Cost Prior to				(\$000's)				Future Cost After	Total Project	
Management	Project Name or			Length		2030 LRTP	2013/14						Funding	Project	2017/18	Cost	Responsible
Number	Designation	From	То	(Miles)	Work Description	Reference	(\$000's)	2013/14	2014/15	2015/16	2016/17	2017/18	Sources	Phases	(\$000's)	(\$000's)	Agency
4344191	SR 15/600/US 17/92	Railroad Bridge #750255			Bridge Repair/Rehabilitation	Overview		3	0	0	0	0	DIH	PE			FDOT
						page 27	0	20 23	<u>0</u>	<u>0</u>	0	<u>0</u>	<u>DS</u> Total	PE	TBD	ТВО	
							U	23	U		U	U	TOLAI		עפו	יסם ו	
4344241	SR 500/US 441	S of Taft Vineland Rd.	S of SR 528/Beachline Expy.	0.51	Safety/Access Management	Overview		0	290 290	0	0	<u>0</u>	HSP Tabel	PE	44 422	44 442	FDOT
					(Amendment - April 2014)	page 27	0	0	290	U	0	U	Total		11,122	11,412	
4344251	SR 436	N of SR 50	S of Old Cheney Hwy.	0.45	Safety/Access Management	Overview		0	<u>340</u>	0		<u>0</u>	<u>HSP</u>	PE			FDOT
					(Amendment - April 2014)	page 27	0	0	340	0	0	0	Total		896	1,236	
4344261	SR 482/Sand Lake Rd.	E of Golden Sky Ln.	E of Lake Gloria Blvd.	1.33	Skid Hazard Overlay	Overview		0	<u>366</u>	<u>0</u>	0	<u>0</u>	<u>HSP</u>	PE			FDOT
					(Amendment - April 2014)	page 27	0	0	366	0	0	0	Total		2,106	2,472	
4349501	SR 500/US 441	Rail Crossing #75929135			Railroad Signal Safety Project	Overview		0	<u>160</u>	0	0	<u>0</u>	RHP	CST			FDOT
					(Amendment - April 2014)	page 27	0	0	160	0	0	0	Total		0	160	
4349511	SR 423/Lee Rd.	Rail Crossing #75929103		0.02	Railroad Signal Safety Project	Overview		0	<u>379</u>	0	0	<u>0</u>	RHP	CST			FDOT
					(Amendment - April 2014)	page 27	0	0	379	0	0	0	Total		0	379	
4349521	N. Clarke Rd.	Rail Crossing #75929169		0.02	Railroad Signal Safety Project	Overview		0	<u>266</u>	0	0	<u>0</u>	RHP	CST			FDOT
					(Amendment - April 2014)	page 27	0	0	266	0	0	0	Total		0	266	
4356431	Lakeville Rd.	at Florida Central Rail Line			Railroad Signal Safety Project	Overview		203	0	0	0	<u>0</u>	<u>RHH</u>	CST			FDOT
					(Amendment - April 2014)	page 27	0	203	0	0	0	0	Total		0	203	

Osceola County

FDOT			Project Description				Historic Cost				13/14-2017 ct Status an (\$000's)				Estimated Future	Total	
Financial Management	Project Name or			Length		2030 LRTP	Prior to 2013/14						Funding	Project	Cost After 2017/18	Project Cost	Responsible
Number	Designation	From	То	(Miles)	Work Description	Reference	(\$000's)	2013/14	2014/15	2015/16	2016/17	2017/18	Sources	-	(\$000's)	(\$000's)	Agency
2396821	SR 500/US 192	Aeronautical Blvd.	Budinger/Columbia Ave.	3.97	Widen to 6 Lanes	Tech. Rep. 3		1	0	0		0	DIH	PE			FDOT
						page 11		157 716	0	0	0	0	ACSA DDR	ROW ROW			
								64	0	0	0	0	DIH	ROW			
								14	0	0	0	0	RED	ROW			
								175	0	0	0	0	SA	ROW			
								0	21,554	0	-	0	DDR	CST			
								0	335	0	_	0	DIH	CST CST			
							9,687	1,127	11,670 33,559	<u>0</u> 0		<u>0</u> 0	<u>DS</u> Total	CSI	0	44,490	
2396831	SR 500/US 192	Eastern Ave.	CR 532/Nova Rd.	3.18	Widen to 6 Lanes	Tech. Rep. 3	·			0	0	0	DIH	ROW		·	FDOT
2370031	3K 300/ 03 172	Lastern Ave.	CR 332/Nova Rd.	3.10	Wideli to o Lailes	page 11		128	0	0		0	SU	ROW			1501
								0	15,969	0	0	0	DDR	CST			
								0	160	0		0	DIH	CST			
							F 400	0 132	<u>0</u>	<u>0</u> 0		<u>0</u>	<u>DS</u>	CST	0	24.046	
							5,498		16,129				Total		U	21,846	
2397141	SR 600/US 17/92	W of Poinciana Blvd.	CR 535/Ham Brown Rd.	2.22	Widen to 4 Lanes	Tech. Rep. 3		80	0	0	0	0	DIH	PD&E			FDOT
						page 11		1,000	0	0	0	0	DDR DIH	PE PE			
								0	0	0	1	1,085		RRU			
								0	0	0	0	325	LF	RRU			
								0	0	0	0	19,237	DDR	DSB			
							- 100	0	<u>0</u>	0		<u>158</u>	<u>DIH</u>	DSB		27.222	
							5,492	1,086	0	0	0	20,805	Total		0	27,383	
4084151	Right-of-Way Activities	Countywide			Advance Right-of-Way	Tech. Rep. 3		30	0	U		0	DIH	PE			FDOT
					Acquisition	page 11		198	0	0	0	0	BNIR	ROW			
							1,253	25 253	<u>0</u>	<u>0</u>	0	<u>0</u>	<u>DIH</u> Total	ROW	0	1,506	
							1,233	233	Ü		U	U	Total			1,300	

Osceola County

			Project Description				Historic			13/14-2017 ct Status ar				Estimated		
FDOT Financial Management Number	Project Name or Designation	From	То	Length (Miles)	Work Description	2030 LRTP Reference	Cost Prior to 2013/14 (\$000's)	2013/14	2014/15 2015/16	(\$000's)	2017/18	Funding Sources	Project Phases	Future Cost After 2017/18 (\$000's)	Total Project Cost (\$000's)	Responsible Agency
4184032	John Young Pkwy.	Portage St.	SR 530/US 192	1.37	Widen to 6 Lanes	Tech. Rep. 3 page 23	3,617	13 130 341 472 186 1,747 586 267 1,326 216 0 0	0 0 0 0 0 0 0 0 0 0 0 0 0 0 0 0 0 0 0	0 0 0 0 0 0 0 0 0	<u>0</u>	DIH DS ACSA DDR DIH DS LFP SA SU S129 DDR DIH Total	PE PE ROW ROW ROW ROW ROW ROW CST CST	0	15,757	FDOT
4184033	John Young Pkwy.	Pleasant Hill Rd.	Portage St.	2.38	Widen to 6 Lanes (Amendment - April 2014)	Tech. Rep. 3 page 11	0	2,885 2,591 30 95 0 <u>0</u> 5,601	0 0 0 0 0 0 0 0 0 0 0 0 0 0 0 0 0 0 0	0 0 0 1,967 <u>30</u>	0 0 0 0	ACSA DS SA S125 DDR DIH Total	PE PE PE PE ROW ROW	40,470	48,068	FDOT
4218121	SR 500/US 441	N of US 192	N or Carroll St.	1.50	Funding Action	Tech. Rep. 3 page 23	0	0 <u>0</u> 0	0 0 0 0 0 0	1,750 <u>8,226</u> 9,976	<u>0</u>	LFP <u>LFP</u> Total	PE CST	0	9,976	FDOT
4218122	Proprtionate Share of DRI Funding				Funding Action	Tech. Rep. 3 page 23	0	<u>0</u> 0	0 0 0	2,796 2,796	<u>0</u> 0	<u>LFP</u> Total	CST	0	2,796	FDOT
4241351	SR 500/US 17/92/441	SR 500/US 192	S of Osceola Pkwy.	2.09	Project Development & Environment Study	Tech. Rep. 3 page 23	696	<u>4</u> 4	0 0 0	_	<u>0</u> 0	<u>DIH</u> Total	PD&E	0	700	FDOT
4244793	World Dr. Ramp	at US 192		0.05	Bridge Repair/Rehabilitation	Overview page 27	184	1 78 <u>35</u> 114	0 0 0 0 0 0 0 0	0 <u>0</u>	0 0 <u>0</u> 0	DIH BRRP <u>DIH</u> Total	PE CST CST	0	298	FDOT

Osceola County

FDOT Financial			Project Description			_	Historic Cost Prior to				13/14-2017 ct Status an (\$000's)				Estimated Future Cost After	Total Project	
Management Number	Project Name or Designation	From	То	Length (Miles)	Work Description	2030 LRTP Reference	2013/14 (\$000's)	2013/14	2014/15	2015/16	2016/17	2017/18	Funding Sources	Project Phases	2017/18 (\$000's)	Cost (\$000's)	Responsible Agency
4249061	SR 530/US 192	E of Bridge #920175	W of I-4	1.31	Resurfacing	Overview page 27	3,184	4 52 <u>98</u> 154	0 0 <u>0</u> 0	0 0 <u>0</u> 0	0 <u>0</u>	0 0 <u>0</u> 0	DIH DDR <u>DIH</u> Total	PE CST CST	0	3,338	FDOT
4275671	SR 530/US 192	over World Dr.		0.04	Bridge Repair/Rehabilitation	Overview page 27	16	4 <u>46</u> 50	0 <u>0</u> 0	0 <u>0</u> 0	0	0 <u>0</u> 0	DIH <u>DIH</u> Total	PE CST	0	66	FDOT
4283282	Hoagland Blvd.	N of Shingle Creek	5th St.	1.50	Widen to 4 Lanes/ Realignment	Tech. Rep. 3 page 21	0	<u>0</u> 0	<u>0</u> o	<u>11,771</u> 11,771	_	<u>0</u> 0	<u>SA</u> Total	ROW	16,120	33,779Ф	FDOT/ Osceola Co.
4283283	Hoagland Blvd.	US 17/92	N of Shingle Creek	1.50	Widen to 4 Lanes/ Realignment	Tech. Rep. 3 page 21	0	<u>0</u> 0	<u>0</u> 0	5,888 5,888		<u>0</u> 0	<u>SA</u> Total	ROW	0	5,888	FDOT/ Osceola Co.
4288671	SR 60	E of Hyatt Farms Rd.	W of Florida's Turnpike	19.84	Resurfacing	Overview page 27	259	12 4,086 371 2,978 <u>647</u> 8,094	0 0 0 0 0 <u>0</u>	0 0 0 0 <u>0</u>	0 0 0 0	0 0 0 0 0	DIH DDR DIH DS <u>NHRE</u> Total	PE CST CST CST CST	0	8,353	FDOT
4303565	SR 60				Commercial Truck Weigh Station	Overview page 27	0	0 <u>0</u> 0	24 <u>640</u> 664	0 <u>0</u> 0	0	0 <u>0</u> 0	DIH <u>DWS</u> Total	CST CST	0	664	FDOT
4321341	Osceola Pkwy. Extension				Project Development & Environment Study	Tech. Rep. 3 page 21	1,118	218 <u>5</u> 223	<u>0</u>	0 <u>0</u> 0	0	0 <u>0</u> 0	LF <u>PKYI</u> Total	PD&E PD&E	0	1,341	Osceola Co.
4321342	Boggy Creek Rd.	at SR 417 Access Road			Project Development & Environment Study	Tech. Rep. 3 page 21	918	100 <u>5</u> 105	0 <u>0</u> 0	0 <u>0</u> 0	0	0 <u>0</u> 0	LF <u>PKYI</u> Total	PD&E PD&E	0	1,023	Osceola Co.
4332041	Carroll St.	E of John Young Pkwy.	Michigan Ave.	1.50	Widen to 4 & 6 Lanes	Tech. Rep. 3 page 21	900	5 0 0 0 0 <u>0</u> 5	0 0 0 0 0 0	0 2,250 5 0 0 2,255	0 0 0 0	0 0 0 6,728 <u>5</u> 6,733	EB LFP SA LFP <u>SA</u> Total	PD&E PE PE ROW ROW	21,824	31,717	Osceola Co.

[©] The \$33.8 million total cost for the Hoagland Blvd. project includes the funding programmed for both projects 4283282 and 4283283. April 2014

Osceola County

5007			Project Description				Historic				3/14-2017/ t Status and				Estimated	-	
FDOT Financial							Cost Prior to				(\$000's)				Future Cost After	Total Project	
Management	Project Name or			Length		2030 LRTP	2013/14						Funding	Project	2017/18	Cost	Responsible
Number	Designation	From	То	(Miles)	Work Description	Reference	(\$000's)	2013/14	2014/15	2015/16	2016/17	2017/18	Sources	Phases	(\$000's)	(\$000's)	Agency
4336931	Poinciana Pkwy./	Florida's Turnpike	Pleasant Hill Rd.		Project Development &	LRTP Amend.		<u>18</u>	<u>0</u>	<u>0</u>	<u>0</u>	0	SU	PD&E			Osceola Co.
	Southport Connector				Environment Study	2/13/13	3,408	18	0	0	0	0	Total		0	3,426	
4336932	Poinciana Pkwy.	CR 54	I-4 at SR 429		Project Development &	LRTP Amend.		17	0	0	0	0	ACSU	PD&E			Osceola Co.
					Environment Study	2/13/13		<u>10</u>	<u>0</u>	<u>0</u>	<u>0</u>	<u>0</u>	<u>SU</u>	PD&E			
							3,783	27	0	0	0	0	Total		0	3,810	
4337221	Poinciana Pkwy.				New Road Construction	LRTP Amend.		20,000	0	<u>0</u>	<u>0</u>	<u>0</u>	SIB1	CST			FDOT
					(State Infrastructure	2/13/13	0	20,000	0	0	0	0	Total		0	20,000	
					Bank Loan)												

FDOT Financial			Project Description				Historic Cost Prior to			3/14-2017 t Status ar (\$000's)				Estimated Future Cost After	Total Project	
Management Number	Project Name or Designation	From	То	Length (Miles)	Work Description	2030 LRTP Reference	2013/14 (\$000's)	2013/14 2014/1	5 2015/16	2016/17	2017/18	Funding Sources	Project Phases	2017/18 (\$000's)	Cost (\$000's)	Responsible Agency
2401671	SR 434/Alafaya Tr.	McCulloch Rd.	W of Mitchell Hammock Rd.	3.22	Widen to 6 Lanes	Tech. Rep. 3 page 38	50,847	300 300	0 0 0	<u>0</u> 0	-	<u>SA</u> Total	ROW	0	51,147	FDOT
2401961	SR 15/600/US 17/92	Shepard Rd.	Lake Mary Blvd.	3.65	Widen to 6 Lanes	Tech. Rep. 3 page 11	6,924	293 57 0 37,3 0 4 350 37,8	<u>0</u>	0 0 92 <u>0</u> 92	0 0 0	DIH DDR <u>DIH</u>	ROW ROW CST CST	0	45,217	FDOT
2401962	SR 15/600/US 17/92	at Soldiers Creek Pl.		0.10	Drainage Improvements	Overview page 27	7,000	<u>2</u> 2	0 0 0	<u>0</u> 0	·		CST	0	7,002	Seminole Co.
2402001	SR 46	Lake/Seminole Co. Line	I-4	4.94	Project Development & Environment Study	Tech. Rep. 3 page 25	1,849	<u>6</u> 6	0 0 0	<u>0</u> 0	_		CST	0	1,855	FDOT
2402002 SIS Project	SR 429/46 (Wekiva Pkwy.)	Wekiva River Rd.	Orange Blvd.	3.53	New Road Construction	Tech. Rep. 3 page 28	7,831	20 10 0 1,1 0 1,2 0 1,3 0 27,0 0 0 0 0 0 0 0 0	70 0 30 0 39 25,000 0 0 0 0 0 0 0 0 0 0 0 0 0 0	0 0 0 0 0 0 0 0 0 0 0	0 0 0 0 9,776 39,971 978 15,239 33,971 17,992 19,412 137,339	DS DDR DIH DS PKED DDR DI DIH DS PKED STED WKOC Total	PE PE ROW ROW ROW CST CST CST CST CST CST CST	0	201,010	
2402004 SIS Project	SR 429/46 (Wekiva Pkwy.)	Orange Blvd.	W of I-4	2.64	New Road Construction	Tech. Rep. 3 page 28	377	23 0 1 0 1,1 0 11,8 0 23 13,12	0 21 0 0 <u>840</u>	0 0 0 0 <u>0</u>	0 0 0 0	WKOC DDR	PE ROW ROW ROW ENV	241,796	256,162	FDOT
2402162	SR 46	Mellonville Ave.	SR 415	2.64	Widen to 4 Lanes	Tech. Rep. 3 page 11	3,248	317 19 336	0 0 0 0 0 0	0 <u>0</u> 0	0	DIH	PE PE	0	3,584	FDOT

Seminole County

FDOT			Project Description				Historic Cost			13/14-2017 ct Status ar (\$000's)				Estimated Future	Total	
Financial Management Number	Project Name or Designation	From	То	Length (Miles)	Work Description	2030 LRTP Reference	Prior to 2013/14 (\$000's)	2013/14	2014/15 2015/16	2016/17	2017/18	Funding Sources	Project Phases	Cost After 2017/18 (\$000's)	Project Cost (\$000's)	Responsible Agency
2402163	SR 46	Mellonville Ave.	SR 415	2.64	ROW for Future Capacity	Tech. Rep. 3 page 11	6,256	100 <u>76</u> 176	0		0 <u>0</u> 0	DDR <u>DIH</u> Total	ROW ROW	0	6,432	FDOT
2402164	SR 46	SR 415	CR 426	4.57	Project Development & Environment Study	Tech. Rep. 3 page 11	578	<u>17</u> 17			<u>0</u> 0	<u>DIH</u> Total	PD&E	0	595	FDOT
2402165	SR 46 Detour Road	Mellonville Ave.	Brisson Ave.	0.75	Widen to 4 Lanes	Tech. Rep. 3 page 11	1,288	<u>185</u> 185			<u>0</u> 0	<u>DIH</u> Total	CST	0	1,473	FDOT
2402167	SR 46	SR 415	CR 426	7.39	Preliminary Engineering	Tech. Rep. 3 page 11	0	0 <u>0</u> 0	5,200 (100 (100 (100 (100 (100 (100 (100 (0	0 <u>0</u> 0	DDR <u>DIH</u> Total	PE PE	0	5,300	FDOT
2402333	SR 434	1-4	Rangeline Rd.	1.79	Widen to 6 Lanes	Tech. Rep. 3 page 11	44,256	8 230 8,705 155 6 15 <u>82</u> 9,201	0 0 0 0 0 0 0 0 0 0 0 0 0 0 0 0 0 0 0	0 0 0 0 0 0 0 0 0 0 0	0 0 0 0 0 0 0	DIH LF LFP TRIP DIH DS TRIP Total	PE ROW ROW CST CST CST	0	53,457	FDOT/ Seminole Co.
4044181	SR 15/600/US 17/92	at SR 436		0.50	Flyover	Tech. Rep. 3 page 11	44,887	17 1,039 25 132 6,359 3,223 1,656 128 21,268 33,847	0	0 0 0 0 0 0 0 0 0 0 0 0 0 0 0 0 0 0 0	0 0 0 0 0	DIH DDR DIH SA SU DDR LF LFP SA Total	PE ROW ROW ROW DSB DSB DSB	0	82,710	FDOT
4073551	SR 415	SR 46	Seminole/Volusia Co. Line	0.90	Widen to 4 Lanes	Tech. Rep. 3 page 11	16,415	76 10 16 <u>0</u> 102	0 (<u>29</u> (0 0	0 0 0 0 0	DDR DIH DIH <u>DS</u> Total	ROW ROW CST CST	0	16,546	FDOT

Seminole County

FDOT			Project Description				Historic Cost				13/14-2017 ct Status ar (\$000's)				Estimated Future	Total	
Financial							Prior to								Cost After	Project	
Management	Project Name or			Length		2030 LRTP	2013/14						_	Project	2017/18	Cost	Responsible
Number	Designation	From	То	(Miles)	Work Description	Reference	(\$000's)	2013/14	2014/15	2015/16	2016/17	2017/18	Sources	Phases	(\$000's)	(\$000's)	Agency
4115201	SR 436 & CR 46A	over I-4		0.05	Bridge Repair/Rehabilitation	Overview		<u>25</u> 25	<u>0</u>	0		<u>0</u>	DIH	CST			FDOT
					Red Bug Lake Rd.	page 27	129	25	0	0	0	0	Total		0	154	
4147791	SR 15/600/US 17/92	Orange/Seminole Co. Line	Lake-of-the-Woods Blvd.	1.04	Reconstruct from Rural to	Overview		<u>2</u>	<u>0</u>	0	0	<u>0</u>	DIH	PE			Seminole Co.
					Urban	page 27	23,951	2	0	0	0	0	Total		0	23,953	
4150301	SR 434	Smith St.	Franklin St.	3.00	Preliminary Engineering	Tech. Rep. 3		<u>2</u>	<u>0</u>	0	0	<u>0</u>	DIH	PE			FDOT/
						page 11	1,506	2	0	0	0	0	Total		0	1,508	Seminole Co.
4150302	SR 434	Smith St.	Franklin St.	0.40	Widen to 4 Lanes	Tech. Rep. 3		90	30	0	0	0	DDR	ROW			FDOT/Oviedo
						page 11		22	0	0	0	0	DIH	ROW			
								500	0	0	0	0	EB	ROW			
								5,233	0	0	0	0	LFP	ROW			
								523	0	0	0	0	ST10	ROW			
								140	0 5 7 27	4.754	0	0	TCSP	ROW			
							6,471	<u>0</u> 6,508	5,737 5,767	<u>1,756</u> 1, 756		0	<u>TRIP</u> Total	ROW	3,400	23,902	
4155871	SR 417 Extension	SR 417 (at I-4)	International Pkwy.	0.98	New 4-Lane Expressway	Not in				0		0	DIH	CST		,	FDOT
4133071	SIC 417 EXCENSION	3K 417 (dt 1-4)	international rawy.	0.70	New 4-Lane Expressivay	2030 LRTP	18,745	- - 4	0	0	11	0	Total	CST	0	18,749	
4402704	SR 436	Willelian Dlod	Laba Hawall Dd	4.47	Flyover at	T D 2	,		0	0	0	0		CCT		,	FDOT/
4193691	SK 430	Willshire Blvd.	Lake Howell Rd.	1.17	Red Bug Lake Rd.	Tech. Rep. 3 page 11		0	80	<u>0</u>		0	DIH <u>DDR</u>	CST CST			Seminole Co.
					ned bug Lane na	page 11	51,713	<u>o</u>	80	0		0	Total	C31	0	51,799	
							31,713					·				31,777	
4196791	CR 426	Division St.	SR 46	7.83	Pave Shoulders	Overview		<u>3</u>	<u>0</u>	<u>0</u>	· -	<u>0</u>	<u>SA</u>	CST			Seminole Co.
						page 27	7,862	3	0	0	0	0	Total		0	7,865	
4207521	Wekiva Pkwy.	Countywide			Advanced Right-of-Way	Tech. Rep. 3		4,500	0	0	0	0	BNIR	ROW			FDOT
					Acquisition	page 28		447	0	0	0	0	DDR	ROW			
								8	0	0	0	0	DIH	ROW			
								5,000	0	0	0	0	DS	ROW			
							13,005	<u>1,257</u> 11,212	<u>0</u>	<u>0</u>	0	0	<u>SA</u> Total	ROW	0	24,217	
							13,005	11,412		U	U	U	IULAI		١	24,217	

Seminole County

FDOT			Project Description				Historic Cost				13/14-2017 ct Status ar (\$000's)				Estimated Future	Total	
Financial Management Number	Project Name or Designation	From	То	Length (Miles)	Work Description	2030 LRTP Reference	Prior to 2013/14 (\$000's)	2013/14	2014/15 2	2015/16	2016/17	2017/18	Funding Sources	Project Phases	Cost After 2017/18 (\$000's)	Project Cost (\$000's)	Responsible Agency
4220151	SR 419/434	W of Jetta Pt.	N of Mitchell Hammock Rd.	3.72	Resurfacing	Overview page 27	3,724	2 35 70 155 1 1 16 279		0 0 0 0 0 0	0 0 0 0	0 0 0 0 0 0	DIH LF DDR DIH LF <u>SA</u> Total	PE RRU CST CST CST CST	0	4,003	FDOT
4220481	SR 436	Orange/Seminole Co. Line	Lake Howell Rd.	2.10	Drainage Improvements	Overview page 27	593	2 <u>52</u>	0	0 <u>0</u> 0	0	0 <u>0</u> 0	DIH <u>DIH</u> Total	PE CST	0	647	FDOT
4227081	SR 46	W of Mills Creek Bridge	SR 15/600/US 17/92	0.45	Resurfacing	Overview page 27	315	4	<u>0</u> o	<u>0</u> 0		<u>0</u> 0	<u>DIH</u> Total	CST	0	319	FDOT
4235131	SR 434	at Little Wekiva River Outfall			Drainage Improvements	Overview page 27	1,456	2 2 4	0 <u>0</u> 0	0 <u>0</u> 0	<u>0</u>	0 <u>0</u> 0	DIH <u>DIH</u> Total	PE CST	0	1,460	FDOT
4249001	SR 15/600/US 17/92	Shepard Rd.	Lake Mary Blvd.	3.49	Resurfacing	Overview page 27	2,636	<u>52</u> 52	<u>0</u>	<u>0</u> 0		<u>0</u> 0	<u>DIH</u> Total	CST	0	2,688	FDOT
4249011	SR 436	Avery Ln.	Lake Harriet Dr.	1.43	Resurfacing	Overview page 27	432	<u>8</u>	<u>0</u> o	<u>0</u> 0		<u>0</u> 0	<u>DIH</u> Total	PE	0	440	FDOT
4272591	SR 426	Pine Ave.	SR 434/Central Ave.	0.77	Resurfacing	Overview page 27	2,068	2 180 17 81 38 38 57 5 2 420	0 0 0 0 0 0 0 0 19 0	0 0 0 0 0 0 0 0 0	0 0 0 0 0 0	0 0 0 0 0 0 0 0 0	DIH DDR DIH DS LF DDR DIH DS LF Total	PE ROW ROW ROW RRU CST CST CST	0	2,507	FDOT
4274171	SR 15/600/US 17/92	Lake Mary Blvd.	Airport Blvd.	0.96	Lighting	Overview page 27	1,094	8 24 <u>29</u> 61	0 0 <u>0</u> 0	0 0 <u>0</u> 0	_	0 0 <u>0</u> 0	DIH DDR <u>DIH</u> Total	PE CST CST	0	1,155	FDOT/Sanford

Seminole County

			Project Description								13/14-2017						
							Historic			Projec	t Status an	d Cost			Estimated		
FDOT							Cost				(\$000's)				Future	Total	
Financial							Prior to								Cost After	Project	
Management	Project Name or			Length		2030 LRTP	2013/14						Funding	Project	2017/18	Cost	Responsible
Number	Designation	From	То	(Miles)	Work Description	Reference	(\$000's)	2013/14	2014/15	2015/16	2016/17	2017/18	Sources	Phases	(\$000's)	(\$000's)	Agency
4275651	SR 15/600/US 17/92	Bridge #770002		0.01	Bridge Repair/Rehabilitation	Overview		2	0	0	0	0	DIH	PE			FDOT
						page 27		<u>18</u>	<u>0</u>	<u>0</u>	<u>0</u>	<u>0</u>	DIH	CST			
							104	20	0	0	0	0	Total		0	124	
4306751	SR 419/434	SR 419	Tuskawilla Rd.	2.21	Resurfacing	Overview		78	0	0	0	0	DIH	PE			FDOT
						page 27		0	2,604	0	0	0	DDR	CST			
								<u>0</u>	<u>97</u>	<u>0</u>	<u>0</u>	<u>0</u>	DIH	CST			
							47	78	2,701	0	0	0	Total		0	2,826	
4310814	Wekiva Pkwy.	Seminole Co. Segments		6.17	Preliminary Engineering	Tech. Rep. 3		<u>8</u>	<u>0</u>	<u>0</u>	<u>0</u>	0	DIH	PE			FDOT
						page 28	2,958	8	0	0	0	0	Total		0	2,966	
4315271	SR 46	Mellonville Ave.	SR 415	2.64	Funding Action	Tech. Rep. 3		<u>0</u>	<u>0</u>	4,000	<u>0</u>	0	<u>SU</u>	CST			FDOT
					(Reserved for 4-Laning)	page 11	0	0	0	4,000		0	Total		0	4,000	

Orange County

FDOT			Project Description				Historic Cost				13/14-2017 ct Status ar (\$000's)				Estimated Future Cost After	Total	
Financial Management Number	Project Name or Designation	From	То	Length (Miles)	Work Description	2030 LRTP Reference	Prior to 2013/14 (\$000's)	2013/14	2014/15	2015/16	2016/17	2017/18	Funding Sources	Project Phases	2017/18 (\$000's)	Project Cost (\$000's)	Responsible Agency
2430171 SIS Project	Florida's Turnpike	at SR 417		2.69	New Interchange	Tech. Rep. 3 page 28	0	<u>2</u> 2	<u>0</u>	<u>0</u> 0	1 -	<u>0</u>	<u>PKYI</u> Total	PE	139,029	139,031	FTE
4060903 SIS Project	SR 528/Beachline Expy.	Milepost 5.65	Milepost 6.83	3.70	Landscaping	Overview page 27	168	<u>1</u>	<u>0</u>	<u>0</u> 0	11	<u>0</u> o	<u>PKYI</u> Total	CST	0	169	FTE
4060905 SIS Project	SR 528/Beachline Expy.	I-4	Florida's Turnpike	4.20	Widen to 6 Lanes (Amendment - Dec. 2013)	Tech. Rep. 3 page 28	0	4,066 4,066		<u>0</u> 0		<u>0</u> o	<u>PKYI</u> Total	PE	0	4,066	FTE
4061462 SIS Project	Florida's Turnpike	SR 50	Beulah Rd.	5.32	Signing/Pavement Markings	Overview page 27	265	<u>1</u>	<u>0</u>	<u>0</u> 0		<u>0</u> 0	<u>PKYI</u> Total	CST	0	266	FTE
4061481 SIS Project	Florida's Turnpike	N of Gotha Rd.	I-4	5.50	Widen to 8 Lanes	Tech. Rep. 3 page 28	128,376	<u>1</u>	<u>0</u> 0	<u>0</u> 0		<u>0</u> 0	<u>PKYI</u> Total	CST	0	128,377	FTE
4061484 SIS Project	Florida's Turnpike	Gotha Rd.	Beulah Rd.	4.05	Signing/Pavement Markings	Overview page 27	143	<u>1</u> 1	<u>0</u> 0	<u>0</u> 0	1	<u>0</u> o	<u>PKYI</u> Total	CST	0	144	FTE
4114061 SIS Project	Florida's Turnpike	Orange/Osceola Co. Line	SR 528/Beachline Expy.	5.77	Widen to 6 Lanes	Tech. Rep. 3 page 28	4,917	2 1 1 0 4	0 0 0 <u>800</u> 800	0 0 0 <u>0</u> 0	0 0 0	0 0 0 <u>0</u>	PKYI PKYI PKYI <u>PKYI</u> Total	PE ROW CST ENV	82,037	87,758	FTE
4170011 SIS Project	Florida's Turnpike	at SR 50		1.30	Modify Interchange Entrance Ramp	Overview page 27	2,919	<u>4</u> 4	<u>0</u> 0	<u>0</u> 0	· -	<u>0</u> 0	<u>PKYI</u> Total	CST	0	2,923	FTE
4193271 SIS Project	Florida's Turnpike	Countywide		24.91	Canal Protection/Guardrail	Overview page 27	6	0 <u>0</u> 0	200 <u>0</u> 200	0 <u>1,347</u> 1,347	<u>0</u>	0 <u>0</u> 0	PKYI <u>PKBD</u> Total	PE CST	0	1,553	FTE
4223302 SIS Project	SR 528/Beachline Expy.	Milepost 4.30 Milepost 6.80	Milepost 5.60 Milepost 8.10	2.80	Signing/Pavement Markings	Overview page 27	90	<u>10</u> 10	<u>0</u> 0	<u>0</u> 0		<u>0</u> o	<u>PKYI</u> Total	CST	0	100	FTE
4224183 SIS Project	Turkey Lake Service Plaza Reconstruction			0.57	Miscellaneous Construction	Overview page 27	6,385	2 1 <u>1</u> 4	0 0 <u>0</u> 0	0 0 <u>0</u> 0	0	0 0 <u>0</u> 0	PKYI PKYI <u>PKYI</u> Total	PD&E PE DSB	0	6,389	FTE
4232031 SIS Project	SR 417/Southern Connector	Milepost 2.91	Milepost 4.76	1.85	Resurfacing	Overview page 27	1,610	<u>2</u> 2	<u>0</u> 0	<u>0</u> 0	-	<u>0</u>	<u>PKYI</u> Total	CST	0	1,612	FTE

Orange County

FDOT			Project Description			_	Historic Cost		2013/14-2017 Project Status ai (\$000's)				Estimated Future	Total	
Financial Management Number	Project Name or Designation	From	То	Length (Miles)	Work Description	2030 LRTP Reference	Prior to 2013/14 (\$000's)	2013/14 2014/15	2015/16 2016/17	2017/18	Funding Sources	Project Phases	Cost After 2017/18 (\$000's)	Project Cost (\$000's)	Responsible Agency
4232032 SIS Project	SR 417/Southern Connector	Milepost 4.00	Milepost 6.20	1.80	Signing/Pavement Markings	Overview page 27	30	3 <u>0</u>		<u>0</u> 0	· · · · · · · · · · · · · · · · · · ·	CST	0	33	FTE
4232033 SIS Project	SR 417/Southern Connector	Milepost 4.00	Milepost 6.20	1.80	Guardrail Improvements	Overview page 27	128	6 0		-	<u> </u>	CST	0	134	FTE
4290184 SIS Project	Florida's Turnpike	Orange/Osceola Co. Line	SR 528/Beachline Expy.	5.55	Resurfacing	Overview page 27	0	2 (1 (3,358 432 3,361 432	0 0 0	0	PKYI PKYR	PE CST CST	0	3,793	FTE
4290185 SIS Project	Florida's Turnpike	Orange/Osceola Co. Line	SR 528/Beachline Expy.	5.55	Signing/Pavement Markings	Overview page 27	0	0 216 0 216		-		CST	0	216	FTE
4290186 SIS Project	Florida's Turnpike	Orange/Osceola Co. Line	SR 528/Beachline Expy.	5.55	Guardrail Improvements	Overview page 27	0	1 (2 239 3 239		0	PKYI <u>PKYI</u> Total	PE CST	0	242	FTE
4293261 SIS Project	Florida's Turnpike	at Orlando South Interchange		0.70	Ramp Improvement	Overview page 27	2,102	2 (1 (66 65 69 65	0 0 0 6 0 0	0	PKYI PKYI PKYI Total	PD&E PE CST	0	2,236	FTE
4293262 SIS Project	Florida's Turnpike	at Orlando South Interchange		0.70	Signing/Pavement Markings	Overview page 27	0	12 12		. <u>0</u>	PKYI Total	CST	0	12	FTE
4293311 SIS Project	Florida's Turnpike	at I-4 (northbound exit)		0.60	Ramp Widening	Overview page 27	4,631	2 (77 75 78 75	<u>0</u> <u>0</u>	0	PKYI PKYI Total	PE DSB	0	4,784	FTE
4293312 SIS Project	Florida's Turnpike	at I-4 northbound exit ramp			Signing/Pavement Markings	Overview page 27	0	0 0 33		_		CST	0	33	FTE
4293322 SIS Project	Florida's Turnpike	at I-4 southbound exit ramp			Signing/Pavement Markings	Overview page 27	0	10 10		_		CST	0	10	FTE
4299852 SIS Project	Florida's Turnpike	at Turkey Lake Service Plaza		0.57	Install Fencing & Additional Solar Panels	Overview page 27	30	1 C		_	<u> </u>	CST	0	31	FTE
4299853 SIS Project	Florida's Turnpike	at Turkey Lake Service Plaza		0.57	Greenspace at Solar Array Project	Overview page 27	0	99 99		_		CST	0	99	FTE

MetroPlan Orlando

Transportation Improvement Program

Florida's Turnpike Enterprise (FTE) Projects

Orange County

			Project Description				Historic			013/14-2017 ect Status ar				Estimated		
FDOT						1	Cost		-	(\$000's)				Future	Total	
Financial							Prior to							Cost After	Project	
Management	Project Name or			Length		2030 LRTP	2013/14					Funding	Project	2017/18	Cost	Responsible
Number	Designation	From	То	(Miles)	Work Description	Reference	(\$000's)	2013/14	2014/15 2015/16	2016/17	2017/18	Sources	Phases	(\$000's)	(\$000's)	Agency
4336351	SR 528 Eastbound	at John Young Pkwy.		0.80	Signing/Pavement Markings	Overview		2	0	0 0	0	PKYI	PE			FTE
SIS Project						page 27		1	<u>0</u>	<u>0</u>	<u>0</u>	<u>PKYI</u>	CST			
							0	3	0	0	0	Total		0	3	
4339151	Florida's Turnpike	at SR 50 & SR 429		1.10	Landscaping	Tech. Rep. 3		<u>725</u>	<u>0</u>	0 0	<u>0</u>	<u>PKYI</u>	CST			FTE
SIS Project						page 37	0	725	0	0	0	Total		0	725	

Osceola County

FDOT			Project Description				Historic Cost				13/14-2017 ct Status ar (\$000's)				Estimated Future	Total	
Financial	Drainet Name or			Langth		2030 LRTP	Prior to 2013/14						Francisco e	Project	Cost After 2017/18	Project Cost	Dogwanaible
Management Number	Project Name or Designation	From	То	Length (Miles)	Work Description	Reference	(\$000's)	2013/14	2014/15	2015/16	2016/17	2017/18	Sources		(\$000's)	(\$000's)	Responsible Agency
4034972	SR 429/Western Expy.	I-4	Sand Hill Rd.	1.87	New 4-Lane Expressway	Tech. Rep. 3		0	.,,,,,	0		<u>0</u>	<u>PKYI</u>	Payback			FTE
SIS Project						page 37	97,053	0	1,500	0	0	0	Total		0	98,553	
4114064	Florida's Turnpike	S of Osceola Pkwy.	Orange/Osceola Co. Line	0.76	Widen to 6 Lanes	Tech. Rep. 3		2	<u>0</u>	0		<u>0</u>	<u>PKYI</u>	CST			FTE
SIS Project						page 28	267	2	0	0	0	0	Total		4,087	4,356	
4193261	Florida's Turnpike	Countywide		58.73	Guardrail Improvements	Overview		<u>36</u>		0	<u>0</u>	<u>0</u>	PKBD	CST			FTE
SIS Project						page 27	7,608	36	0	0	0	0	Total		0	7,644	
4224184	Canoe Creek Service			0.56	Miscellaneous Construction	Overview		2	0	0	0	0	PKYI	PD&E			FTE
	Plaza Reconstruction					page 27		9	0	0	0	0	PKYI PKYI	ENV DSB			
							8,645	12	<u>0</u>	<u>0</u> 0	0	0	Total	D3B	0	8,657	
4232021	SR 417/Southern	Milepost 0.00	Milepost 2.91	2.91	Resurfacing	Overview	•	1	0	0	0	0	PKYI	PE		,	FTE
SIS Project	Connector Extension	milepost 0.00	Milepost 2.71	2.71	Resurracing	page 27	5,319	1	0	0	0	0	Total	12	0	5,320	112
4232022	SR 417/Southern	Milepost 0.00	Milepost 2.91	2.91	Signing/Pavement Markings	Overview	·	5	0	0	0	0	PKYR	CST			FTE
SIS Project	Connector Extension	cpssc oroc	milepose 217		J.gg/ avenuere manungs	page 27	143	5	0	0	0	0	Total		0	148	
4232023	SR 417/Southern	Milepost 0.00	Milepost 2.91	2.91	Guardrail Improvements	Overview		7	<u>0</u>	0	0	<u>0</u>	<u>PKYI</u>	CST			FTE
SIS Project	Connector Extension					page 27	532	7	0	0	0	0	Total		0	539	
4289711	SR 417/Southern			1.00	Bridge Painting	Overview		0	0	0	186	0	PKYR	PE			FTE
SIS Project	Connector Extension					page 27		0	0	0	0	28	PKYI	CST			
							6	0	. <u>0</u>	<u>0</u> 0	0 186	1,302 1,330	<u>PKYR</u> Total	CST	0	1,522	
							0	0	0		100	1,330			0	1,322	
4293521 SIS Project	Florida's Turnpike	at Milepost 205.0		0.20	Heavy Truck Turn Around	Overview page 27		2	0	0	0	0	PKYI PKYI	PE CST			FTE
SIS FIUJECT						page 27	1,996	4	0	<u>0</u> 0	0	0	Total	C31	0	2,000	
4328261	Florida's Turnpike	Milepost 216.0	Milepost 227.1	10.26	Resurfacing	Overview		2	1,142	n	n	n	PKYR	PE			FTE
SIS Project	. torida s rampine	micpose 210.0	micpose ZZ7.7	10.20	resurracing	page 27		0	0	13,860	0	<u>0</u>	<u>PKYR</u>	CST			
							0	2	1,142	13,860		0	Total		0	15,004	
4328262	Florida's Turnpike	Milepost 216.0	Milepost 227.1	10.26	Signing/Pavement Markings	Overview		0	<u>0</u>	0	228	<u>0</u>	<u>PKYI</u>	CST			FTE
SIS Project						page 27	0	0	0	0	228	0	Total		0	228	

Osceola County

FD0T			Project Description	1			Historic Cost				13/14-2017 at Status an				Estimated Future	Total	
FDOT Financial Management	Project Name or			Length		2030 LRTP	Prior to 2013/14				(\$000's)		Funding	_	Cost After 2017/18	Project Cost	Responsible
Number	Designation	From	То	(Miles)	Work Description	Reference	(\$000's)	2013/14	2014/15	2015/16	2016/17	2017/18	Sources	Phases	(\$000's)	(\$000's)	Agency
4328263	Florida's Turnpike	Milepost 216.0	Milepost 227.1	10.26	Guardrail Improvements	Overview		101	0	0	0	0	PKYI	PE			FTE
SIS Project						page 27		<u>0</u>	<u>0</u>	<u>1,183</u>	<u>0</u>	<u>0</u>	<u>PKYI</u>	CST			
							0	101	0	1,183	0	0	Total		0	1,284	
4328271	Florida's Turnpike	Milepost 239.3	Milepost 249.3	10.00	Resurfacing	Overview		2	1,224	0	0	0	PKYR	PE			FTE
SIS Project						page 27		<u>0</u>	<u>0</u>	14,965	<u>0</u>	<u>0</u>	<u>PKYR</u>	CST			
							0	2	1,224	14,965	0	0	Total		0	16,191	
4328272	Florida's Turnpike	Milepost 239.3	Milepost 249.3	10.00	Signing/Pavement Markings	Overview		<u>0</u>	<u>0</u>	<u>0</u>	<u>294</u>	<u>0</u>	<u>PKYI</u>	CST			FTE
SIS Project						page 27	0	0	0	0	294	0	Total		0	294	
4328273	Florida's Turnpike	Milepost 239.3	Milepost 249.3	10.00	Guardrail Improvements	Overview		137	0	0	0	0	PKYI	PE			FTE
SIS Project						page 27		<u>0</u>	<u>0</u>	<u>1,651</u>	<u>0</u>	<u>0</u>	<u>PKYI</u>	CST			
							0	137	0	1,651	0	0	Total		0	1,788	
4328851	Florida's Turnpike	at Three Lakes Toll Plaza		0.10	Dedicated Toll Lane	Overview		1	<u>0</u>	<u>0</u>	<u>0</u>	<u>0</u>	<u>PKYI</u>	CST			FTE
SIS Project					Conversion	page 27	147	1	0	0	0	0	Total		0	148	
4339152	Florida's Turnpike	at Kissimmee-St. Cloud		0.30	Landscaping	Overview		270	0	<u>0</u>	0	0	PKYI	CST			FTE
SIS Project	·	North Interchange				page 27	0		0	0	0	0	Total		0	270	
4339361	SR 429	at I-4		1.00	Landscaping	Overview		2	0	0	0	0	<u>PKYI</u>	PE			FTE
SIS Project						page 27	0	2	0	0	0	0	Total		TBD	TBD	
4339362	SR 417	at I-4		1.00	Landscaping	Overview		2	0	0	0	0	<u>PKYI</u>	PE			FTE
SIS Project					. •	page 27	0	2	0	0	0	0	Total		TBD	TBD	

Seminole County

FDOT Financial			Project Description				Historic Cost Prior to			Project	3/14-2017 Status an (\$000's)				Estimated Future Cost After	Total Project	
Management Number	Project Name or Designation	From	То	Length (Miles)	Work Description	2030 LRTP Reference	2013/14 (\$000's)	2013/14	2014/15	2015/16	2016/17	2017/18	Funding Sources	Project Phases	2017/18 (\$000's)	Cost (\$000's)	Responsible Agency
2402592 SIS Project	SR 417	E of Old Lake Mary Rd.	2,157' E of Rinehart Rd.	2.66	New 4-Lane Expressway	Tech. Rep. 3 page 28	56,862	2,482 2,482	2,482 2,482		2,482 2,482	2,482 2,482	<u>PKYI</u> Total	Payback	12,408	81,680	FTE
4136692 SIS Project	SR 417	Milepost 37.7	Milepost 46.3	6.90	Thermoplastic for Resurfacing	Overview page 27	172	<u>2</u> 2	<u>0</u> 0	<u>0</u> 0	<u>0</u> 0	<u>0</u> 0	<u>PKYR</u> Total	CST	0	174	FTE
4175451 SIS Project	SR 417	Orange/Seminole Co. Line	SR 434	6.40	Widen to 6 Lanes	Tech. Rep. 3 page 28	836	<u>2</u> 2	<u>0</u> 0	<u>0</u> 0	<u>0</u> 0	<u>0</u> 0	<u>PKYI</u> Total	PE	TBD	TBD	FTE
4175457 SIS Project	SR 417	at Lake Jesup Toll Plaza			Signing/Pavement Markings	Overview page 27	55	<u>2</u> 2	<u>0</u> 0	<u>0</u> o	<u>0</u> 0	<u>0</u> 0	<u>PKYI</u> Total	CST	0	57	FTE
4175458 SIS Project	SR 417	at Lake Jesup Toll Plaza		0.10	Drainage/Retention Pond Repair	Overview page 27	99	3 3	<u>0</u> 0	<u>0</u> 0	<u>0</u> 0	<u>0</u> 0	<u>PKYR</u> Total	CST	0	102	FTE
4195674 SIS Project	SR 417				Signing/Pavement Markings	Overview page 27	60	<u>4</u> 4	<u>0</u> 0	<u>0</u> 0	<u>0</u> 0	<u>0</u> 0	<u>PKYI</u> Total	CST	0	64	FTE
4276901 SIS Project	SR 417	at Aloma Ave.		0.16	Interchange Improvement	Tech. Rep. 3 page 28	1,813	2 2 1 5	0 0 <u>0</u> 0	0 0 <u>0</u> 0	0 0 <u>0</u> 0	0 0 <u>0</u> 0	PKYI PKYI <u>PKYI</u> Total	PD&E PE CST	0	1,818	FTE
4276902 SIS Project	SR 417	at Aloma Ave.			Signing/Pavement Markings	Overview page 27	0	<u>57</u> 57	<u>0</u> 0	<u>0</u> o	<u>0</u> 0	_	<u>PKYI</u> Total	CST	0	57	FTE
4290231 SIS Project	SR 417	US 17/92	1-4	5.34	Resurfacing	Overview page 27	784	1 1 6,621 6,623	0 0 <u>65</u> 65		0 0 <u>0</u> 0	0 0 <u>0</u> 0	PKYI PKYI <u>PKYR</u> Total	PE CST CST	0	7,472	FTE
4290232 SIS Project	SR 417	US 17/92	1-4	5.34	Signing/Pavement Markings	Overview page 27	0	0 <u>0</u> 0	1 <u>415</u> 416		0 <u>0</u> 0	0 <u>0</u> 0	PKYI <u>PKYI</u> Total	PE CST	0	416	FTE
4290233 SIS Project	SR 417	US 17/92	I-4	5.34	Guardrail Improvements	Overview page 27	0	1 2,115 2,116	0 <u>0</u> 0	0 <u>0</u> 0	0 <u>0</u> 0	0 <u>0</u> 0	PKYI <u>PKYI</u> Total	PE CST	0	2,116	FTE
4339363 SIS Project	SR 417	at I-4		1.95	Landscaping	Overview page 27	0	<u>2</u> 2	<u>0</u> 0	<u>0</u>	<u>0</u> 0	<u>0</u> o	<u>PKYI</u> Total	PE	TBD	TBD	FTE

III-30 April 2014

Orange County

FDOT			Project Description	1			Historic Cost				13/14-2017 ct Status an (\$000's)				Estimated Future	Total	
Financial Management Number	Project Name or Designation	From	То	Length (Miles)	Work Description	2030 LRTP Reference	Prior to 2013/14 (\$000's)	2013/14	2014/15	2015/16	2016/17	2017/18	Funding Sources	-	Cost After 2017/18 (\$000's)	Project Cost (\$000's)	Responsible Agency
4149991	SR 50	Pete Parrish Blvd.	Springdale Rd.	2.51	Traffic Signals	Tech. Rep. 5 page 46	1,092	5 <u>90</u> 95	0 <u>0</u> 0	0 <u>0</u> 0	0 <u>0</u> 0	0 <u>0</u> 0	DIH <u>DIH</u> Total	PE CST	0	1,187	FDOT/ Orlando
4172581	International Dr.	Universal Blvd.	Oak Ridge Rd.	1.44	Improve Traffic Operations	Tech. Rep. 5 page 46	8,318	<u>3</u>	<u>0</u> 0	<u>0</u> 0	<u>0</u> 0	<u>0</u> 0	<u>EB</u> Total	CST	0	8,321	Orlando
4176892	Traffic Control Devices	Countywide			Funding Set-Aside	Tech. Rep. 5 page 46	0	863 863	385 385	863 863		<u>0</u> 0	<u>SU</u> Total	CST	0	2,111	MetroPlan Orlando
4217441	SR 535	at SR 536			Intersection Improvement Proportionate Share	Tech. Rep. 5 page 46	0	<u>525</u> 525	<u>0</u> 0	<u>0</u> 0	_	<u>0</u> 0	<u>LFP</u> Total	CST	0	525	FDOT
4238561	SR 15/600/US 17/92	at Horatio Ave.		0.55	Improve Traffic Operations	Tech. Rep. 5 page 46	2,171	2 <u>184</u> 186	0 <u>0</u> 0	0 <u>0</u> 0		0 <u>0</u> 0	DIH <u>S117</u> Total	CST CST	0	2,357	Maitland
4245301	SR 500/US 441	Oak Ridge Rd.	34th St.	2.44	Improve Traffic Operations	Tech. Rep. 5 page 46	2,885	<u>7</u>	<u>0</u> 0	<u>0</u> 0	_	<u>0</u> 0	<u>DIH</u> Total	CST	0	2,892	FDOT
4270462	Traffic Signal Retiming (On-System Roads)	Countywide			Retiming of Traffic Signals	Tech. Rep. 5 page 46	1,954	488 488	488 488	488 488			<u>SU</u> Total	PE	0	4,394	FDOT
4270471	SR 500/US 441	Landstreet Rd.	Oak Ridge Rd.	2.57	Intersection Improvements	Tech. Rep. 5 page 46	2,484	1 16 99 <u>20</u> 136	0 0 0 0 <u>0</u>	0 0 0 <u>0</u>	0	0 0 0 0 0	DIH DDR DIH <u>LF</u> Total	PE CST CST CST	0	2,620	FDOT
4278512	N. Thistle Ln.	N of Old Colony Rd.	S of Mohawk Tr.	0.05	Intersection Improvements	Tech. Rep. 5 page 46	43	<u>2</u> 2	<u>0</u> 0	<u>0</u> 0	_	<u>0</u> 0	<u>EB</u> Total	CST	0	45	Maitland
4289521	SR 434/Alafaya Tr.	N of SR 50	Strategy Blvd.	2.27	Intersection Improvements	Tech. Rep. 5 page 46	33	2 147 27 <u>995</u> 1,171	0 0 0 0 0	0 0 0 <u>0</u>	0 0 <u>0</u>	0 0 0 0 0	DIH DDR DIH <u>HSP</u> Total	PE CST CST CST	0	1,204	FDOT
4296111	Fort Christman Rd.	at Wheeler Rd.		0.31	Intersection Improvements (Amendment - April 2014)	Tech. Rep. 5 page 46	134	934 <u>1</u> 935	0 <u>0</u> 0	0 <u>0</u> 0	<u>0</u>	0 <u>0</u> 0	HSP <u>SA</u> Total	CST CST	0	1,069	Orange Co.

Orange County

FDOT			Project Description				Historic Cost			13/14-2012 ect Status aı (\$000's)				Estimated Future	Total	
Financial							Prior to			(\$000 \$)				Cost After	Project	
Management	Project Name or			Length		2030 LRTP	2013/14					Funding	Project	2017/18	Cost	Responsible
Number	Designation	From	То	(Miles)	Work Description	Reference	(\$000's)	2013/14	2014/15 2015/16	2016/17	2017/18	Sources	-	(\$000's)	(\$000's)	Agency
4300271	Orange Co. Advanced Traffic Management System	Countywide			Traffic Control Devices/System	Tech. Rep. 5 page 46	5,247	<u>2</u> 2	<u>0</u> <u>0</u>	7) -	<u>0</u> 0	<u>SA</u> Total	CST	0	5,249	Orange Co.
4302011	Orlando Regional Computerized Signal System Phase 2	Citywide			Traffic Control Devices/System	Tech. Rep. 5 page 46	4,373	<u>2</u> 2	<u>0</u> 0	_	<u>0</u>	ACSU Total	CST	0	4,375	Orlando
4305691	SR 438/Silver Star Rd.	2nd St.	Silver Crest Blvd.	0.34	Intersection Improvement	Tech. Rep. 5		5 116	<u> </u>		0	DIH ACSU	PE CST			FDOT
						page 40	1,385	121		-1	0	Total	CSI	0	1,506	
4322261	SR 426	at SR 436		0.23	Improve Traffic Operations	Tech. Rep. 5		20		0	0	DIH	PE			FDOT
						page 46		175 0	64 0		0	DS DIH	PE CST			
								<u>0</u>	559	<u>C</u>	<u>0</u>	<u>DS</u>	CST			
							0	195	623	0	0	Total		0	818	
4336211	SR 414/Maitland Blvd. (westbound)	at Maitland Summit Blvd.		0.81	Add Turn Lane(s)	Tech. Rep. 5 page 47	529	<u>2</u> 2	0 0	_	0 0	<u>DIH</u> Total	PE	0	531	FDOT
4346941	SR 552/Curry Ford Rd.	at SR 436		0.10	Add Turn Lane(s)	Tech. Rep. 5		0	<u>252</u> (-	<u>0</u>	HSP	PE			Orange Co.
					(Amendment - April 2014)	page 47	0	0	252		0	Total		690	942	
4349171	SR 482/Sand Lake Rd.	at US 441 & surrounding			Traffic Control Devices/System	Tech. Rep. 5		2,639		<u>C</u>	<u>0</u>	<u>SU</u>	CST			Orange Co.
		intersections			(Amendment - Feb. 2014)	page 46	0	2,639	0 0	0	0	Total		0	2,639	
4355261	Corporate Blvd.	at Alafaya Tr.			Intersection Improvement	Tech. Rep. 5		<u>302</u>			0	<u>SU</u>	PE		202	Orange Co.
					(Amendment - Dec. 2013)	page 46	0	302	. 0	, ,	U	Total		0	302	
4355271	Powers Dr.	at North Ln.			Intersection Improvement (Amendment - Dec. 2013)	Tech. Rep. 5 page 46	0	302 302			<u>0</u>	<u>SU</u> Total	PE	0	302	Orange Co.
					,		0				U		-	0	302	
4355291	Orange Co. Advanced Traffic Management System Phase 3	Countywide			Traffic Control Devices/System (Amendment - Feb. 2014)	Tech. Rep. 5 page 46	0	3,300 3,300			0 0	<u>ACSU</u> Total	CST	0	3,300	Orange Co.
4355541	Vineland Ave.	at SR 535			Intersection Improvement	Tech. Rep. 5		302	<u>0</u> 0) (0	<u>SU</u>	PE			Orange Co.
					(Amendment - Dec. 2013)	page 46	0	302			0	Total	_	0	302	

Osceola County

			Project Description	on			Historic				13/14-2017 t Status an				Estimated		
FDOT Financial							Cost Prior to				(\$000's)	ı			Future Cost After	Total Project	
Management Number	Project Name or Designation	From	То	Length (Miles)	Work Description	2030 LRTP Reference	2013/14 (\$000's)	2013/14	2014/15	2015/16	2016/17	2017/18	Sources Sources	Project Phases	2017/18 (\$000's)	Cost (\$000's)	Responsible Agency
4172573	Osceola Co. Advanced Traffic Management System Phase 3	Countywide			Traffic Control Devices/ System	Tech. Rep. 5 page 46	3,337	<u>1</u> 1	<u>0</u> 0	<u>0</u> 0	<u>0</u> 0	<u>0</u> 0	<u>SU</u> Total	CST	0	3,338	Osceola Co.
4176893	Traffic Control Devices	Countywide			Funding Set-Aside	Tech. Rep. 5 page 46	0	<u>110</u> 110		<u>110</u> 110		<u>0</u> 0	<u>SU</u> Total	CST	0	269	MetroPlan Orlando
4183211	SR 500/US 17/92	SR 530/US 192	Donegan Ave.	1.10	Add Turn Lane(s)	Tech. Rep. 5 page 47	2,644	0 4 2,412 23 30 0 0	0 0 0 <u>0</u>	0 0 0 0 0 0	0 0 0 0 5 165 <u>1,683</u>	0 0 0 0 0	DDR DIH BNIR DIH DS DDR DIH DIS Total	PE PE ROW ROW CST CST	30	7,256	FDOT
4270463	Traffic Signal Retiming (On-System Roads)	Countywide			Retiming of Traffic Signals	Tech. Rep. 5 page 46	178	90 90	75 75	<u>75</u> 75			<u>SU</u> Total	PE	0	568	FDOT
4325931	Cypress Pkwy.	at Doverplum Ave.		0.50	Add Left Turn Lane	Tech. Rep. 5 page 47	510	<u>3</u>	<u>0</u> 0	<u>0</u> 0	<u>0</u> 0	<u>0</u> 0	<u>SU</u> Total	CST	0	513	Osceola Co.
4349161	John Young Pkwy.	at W. Oak St.			Intersection Improvement (Amendment - Dec. 2013)	Tech. Rep. 5 page 46	0	<u>452</u> 452	<u>0</u>	<u>0</u> 0	<u>0</u> 0	<u>0</u> 0	<u>SU</u> Total	PE	0	452	Kissimmee
4350791	Osceola Pkwy.	at Dyer Blvd.			Intersection Improvement (Amendment - Dec. 2013)	Tech. Rep. 5 page 46	0	<u>479</u> 479	<u>0</u>	<u>0</u> 0	<u>0</u> 0	<u>0</u> 0	<u>SU</u> Total	CST	0	479	Osceola Co.
4355281	Poinciana Blvd.	at Old Tampa Hwy.			Intersection Improvement (Amendment - Feb. 2014)	Tech. Rep. 5 page 46	0	477 1,065 1,542	0 <u>0</u> 0	0 <u>0</u> 0	0 <u>0</u> 0	0 <u>0</u>	ACSU SU Total	CST CST	0	1,542	Osceola Co.

Seminole County

			Project Description				Historic				13/14-2017 ct Status an				Estimated		
FDOT Financial							Cost Prior to		1	1	(\$000's)				Future Cost After	Total Project	
Management Number	Project Name or Designation	From	То	Length (Miles)	Work Description	2030 LRTP Reference	2013/14 (\$000's)	2013/14	2014/15	2015/16	2016/17	2017/18	Funding Sources	_	2017/18 (\$000's)	Cost (\$000's)	Responsible Agency
2402334	SR 434	at Florida Central Pkwy.		0.67	Intersection Improvement	Tech. Rep. 5 page 46		8 9 <u>1,268</u>	0	0	0	0	DIH DIH <u>LFP</u>	PE ROW ROW			Seminole Co.
							113	1,285	0	0	0	0	Total	ROW	TBD	TBD	
2402691	Congestion Mitigation	Regionwide			Projects to be Identified by Congestion Management System	Tech. Rep. 5 page 46	0	2,000 2,000	<u>0</u> 0	_			<u>SU</u> Total	CST	0	14,167	MetroPlan ' Orlando
4176891	Traffic Control Devices	Countywide			Funding Set-Aside	Tech. Rep. 5 page 46	0	916 916	209 209			<u>0</u> 0	<u>SU</u> Total	CST	0	1,403	MetroPlan Orlando
4270464	Traffic Signal Retiming (On-System Roads)	Countywide			Retiming of Traffic Signals	Tech. Rep. 5 page 46	815	<u>188</u> 188	188 188			188 188	<u>SU</u> Total	PE	0	1,755	FDOT
4295851	CR 46A	W of Georgia Ave.	E of Marshall Ave.	4.12	Intersection Improvements	Tech. Rep. 5 page 46		665	359 514	0	0	0	LFP HSP	ROW CST			Seminole Co.
							0	<u>0</u> 665	876	0 0	_	0	<u>SA</u> Total	CST	0	1,541	1
4321411	SR 46	at Jungle Rd. & Rest Haven Rd.		1.81	Add Left Turn Lane	Tech. Rep. 5 page 47	675	<u>3</u>	<u>0</u> 0	<u>0</u> 0	_	<u>0</u> 0	ACSU Total	CST	0	678	Seminole Co.
4326421	SR 434	at Winding Hollow Blvd.			Add Turn Lanes	Tech. Rep. 5 page 47	100	<u>40</u> 40	<u>0</u> 0	<u> </u>		<u>0</u> 0	<u>SU</u> Total	PE	250	390	Winter Springs
4326422	SR 434	Tuskawilla Rd.		0.04	Add Turn Lanes (Amendment - April 2014)	Tech. Rep. 5 page 47	150	<u>0</u> 0	1,102 1,102	_		<u>0</u> 0	<u>SU</u> Total	CST	0	1,252	Winter Springs
4347131	SR 46 Sanford Amtrak Station	International Pkwy.	Airport Blvd.		Improve Traffic Operations (Amendment - April 2014)	Tech. Rep. 5 page 46	0	<u>0</u> 0	1,011 1,011			<u>0</u> 0	<u>ACNP</u> Total	CST	0	1,011	Winter Springs
4347821	Mitchell Hammock Rd.	at SR 426			Add Turn Lanes (Amendment - Nov. 2013)	Tech. Rep. 5 page 47	0	<u>520</u> 520	<u>0</u> 0	<u>0</u> 0	_	<u>0</u> 0	<u>SU</u> Total	CST	0	520	Seminole Co.

MetroPlan Orlando Transportation Improvement Program **Maintenance Projects**

Orange County

FDOT	_		Project Description				Historic Cost				13/14-2017 ct Status an (\$000's)				Estimated Future	Total	
Financial							Prior to				1				Cost After	Project	
Management	Project Name or	_	_	Length		2030 LRTP	2013/14						Funding	_	2017/18	Cost	Responsible
Number	Designation	From	То	(Miles)	Work Description	Reference	(\$000's)	2013/14	2014/15	2015/16	2016/17	2017/18	Sources	Phases	(\$000's)	(\$000's)	Agency
2442961	Primary Roads MOA	within City of Apopka			Routine Maintenance	Overview		<u>77</u> 77	<u>77</u>	0	<u>0</u>	<u>0</u>	<u>D</u>	MNT			Apopka
						page 27	976	77	77	0	0	0	Total		0	1,130	
2442962	Primary Roads MOA	within City of Apopka			Routine Maintenance	Overview		0	0	<u>77</u>	<u>77</u>	<u>77</u>	<u>D</u>	MNT			Apopka
						page 27	0	0	0	77	77		Total		77	308	
2442981	Primary Roads MOA	within City of Ocoee			Routine Maintenance	Overview		0	0	<u>25</u>	<u>25</u>	<u>25</u>	D	MNT			Ocoee
	,	,				page 27	647	0	0	25		25	Total		25	747	
2448231	Joint Pond Agreement				Routine Maintenance	Overview		3	3	3	3	3	D	MNT			Orange Co.
	with Orange Co.					page 27	58	3	3	3		3	Total		3	76	J
2451551	SR 408/East-West Expy.			13.65	Bridge Inspections	Overview		99	450	0	500	0	TM11	MNT			OOCEA
2101001	510 1007 2436 West 27,py.			13.03	5. age inspections	page 27	1,923			0		0	Total	7111 (1	0	2,972	0002.
2451901	OOCEA Facilities	within Orange Co.		22.46	Routine Maintenance	Overview		2,760	2,760	2,760	2,760	2,800	TM11	MNT			OOCEA
						page 27	34,887	2,760		2,760		2,800	Total		2,800	51,527	
2453813	I-4 Lighting	within Orange Co.			Routine Maintenance	Overview		284	284	284	284	0	<u>D</u>	MNT			Orlando
						page 27	3,623	284		284		0	Total		0	4,759	Util. Comm.
4057871	Orange Co. MOA				Routine Maintenance	Overview		<u>57</u>	<u>57</u>	<u>57</u>	<u>57</u>	<u>57</u>	<u>D</u>	MNT			Orange Co.
						page 27	711	57		57		57	Total		58	1,054	
4066601	1-4	within Reedy Creek			Routine Maintenance	Overview		182	182	182	182	<u>183</u>	<u>D</u>	MNT			RCID
		Improvement District				page 27	2,102			182		183	Total		183	3,196	
4109572	1-4				Road Rangers Service Patrol	Tech. Rep. 5		500	<u>501</u>	502	<u>503</u>	<u>500</u>	SU	MNT			FDOT/LYNX
					•	page 46	4,194	500		502		500	Total		0	6,700	
4136156	Lighting Agreements	within Orange Co.			Lighting Maintenance	Overview		1,221	1,257	1,295	1,335	1,374	DDR	MNT			Orange Co./
					55	page 27	6,582			1,295			Total		0	13,064	FDOT
4168111	SR 528/Beachline Expy.				Toll Facilities Maintenance	Overview		23	0	0	0	0	TM05	MNT			FTE
	 					page 27		0	23	<u>23</u>	<u>23</u>	<u>23</u>	PKM1	MNT			
							239	23		23	23	23	Total		23	377	
4181081	Primary Roads MOA	within Orange Co.			Routine Maintenance	Overview		5,500	5,800	6,000	6,200	6,300	<u>D</u>	MNT			Orange Co.
	-	-				page 27	30,867	5,500		6,000		6,300	Total		0	60,667	-
4182321	SR 528/Beachline Expy.	Milepost 7.80	SR 520		Routine Maintenance	Overview		5	<u>5</u>	5	5	0	TM11	MNT			OOCEA
	.,	·				page 27	0	5	5	5		0	Total		0	20	

MetroPlan Orlando Transportation Improvement Program <u>Maintenance Projects</u>

Orange County

			Project Description				Historic				13/14-2017 ct Status ar				Estimated		
FDOT							Cost			,	(\$000's)				Future	Total	
Financial							Prior to				,,				Cost After	Project	
Management	Project Name or			Length		2030 LRTP	2013/14						Funding	Project	2017/18	Cost	Responsible
Number	Designation	From	То	(Miles)	Work Description	Reference	(\$000's)	2013/14	2014/15	2015/16	2016/17	2017/18	Sources	Phases	(\$000's)	(\$000's)	Agency
4182322	SR 408/East-West Expy.	W SR 50	E SR 50		Routine Maintenance	Overview		<u>5</u>	<u>5</u>	<u>5</u>	<u>5</u>	<u>5</u>	<u>TM11</u>	MNT			OOCEA
						page 27	0	5	5	5	5	5	Total		0	25	
4182323	SR 528/Airport Expy.				Routine Maintenance	Overview		1	<u>1</u>	1	1	<u>1</u>	TM11	MNT			OOCEA
						page 27	0	1	1	1	1	1	Total		0	5	
4182324	SR 417/GreeneWay	SR 536	Orange/Seminole Co. Line		Routine Maintenance	Overview		<u>5</u>	<u>5</u>	<u>5</u>	5	<u>5</u>	<u>TM11</u>	MNT			OOCEA
						page 27	10	5	5	5	5	5	Total		0	35	
4182325	SR 408/East-West Expy.				Routine Maintenance	Overview		<u>5</u>	<u>5</u>	<u>5</u>	<u>5</u>	<u>5</u>	<u>TM11</u>	MNT			OOCEA
	Extensions					page 27	0	5	5	5	5	5	Total		0	25	
4220396	Rework Shoulders/	Various Locations			Routine Maintenance	Overview		<u>512</u>	<u>0</u>	<u>0</u>	0	<u>0</u>	<u>D</u>	MNT			Orange Co./
	Ditch Repair					page 27	142	512	0	0	0	0	Total		0	654	FDOT
4220427	Performance Aesthetics	Various Locations			Routine Maintenance	Overview		<u>677</u>	<u>677</u>	<u>677</u>			<u>D</u>	MNT			Orange Co./
						page 27	0	677	677	677	677	677	Total		677	4,062	FDOT
4260221	US 441	Hunters Creek			Routine Maintenance	Overview		<u>12</u>	<u>12</u>	<u>12</u>	<u>12</u>	<u>12</u>	<u>D</u>	MNT			Orange Co.
						page 27	48	12	12	12	12	12	Total		12	120	
4289291	Pumping	Lake Bennett			Routine Maintenance	Overview		<u>83</u>	<u>83</u>	<u>85</u>	<u>85</u>	<u>85</u>	<u>D</u>	MNT			Orange Co./
						page 27	250	83	83	85	85	85	Total		85	756	FDOT
4291532	Performance Sidewalk	Various Locations			Routine Maintenance	Overview		<u>319</u>					<u>D</u>	MNT			Orange Co./
						page 27	0	319	319	319	319	319	Total		319	1,914	FDOT
4291601	Pavement Markings	Various Locations			Routine Maintenance	Overview		430	<u>430</u>	430			<u>D</u>	MNT			Orange Co./
						page 27	930	430	430	430	430	500	Total		500	3,650	FDOT
4291611	Pipe Desilt & Video	Countywide			Routine Maintenance	Overview		<u>96</u>		<u>0</u>		<u>0</u>	<u>D</u>	MNT			Orange Co./
						page 27	1,521	96	0	0	0	0	Total		0	1,617	FDOT
4291633	Performance Pavement	Various Locations			Routine Maintenance	Overview		<u>715</u>		<u>358</u>			<u>D</u>	MNT			Orange Co./
						page 27	0	715	358	358	358	358	Total		750	2,897	FDOT
4317341	Drainage Repairs	Countywide			Routine Maintenance	Overview		1,975	<u>0</u>	<u>0</u>	0	<u>0</u>	<u>D</u>	MNT			Orange Co./
						page 27	0	1,975	0	0	0	0	Total		0	1,975	FDOT

MetroPlan Orlando Transportation Improvement Program <u>Maintenance Projects</u>

Osceola County

			Project Description				Historic				3/14-2017 t Status an				Estimated		
FDOT Financial Management	Project Name or			Length		2030 LRTP	Cost Prior to 2013/14				(\$000's)		Funding	Project	Future Cost After 2017/18	Total Project Cost	Responsible
Number	Designation	From	То	(Miles)	Work Description	Reference	(\$000's)	2013/14	2014/15	2015/16	2016/17	2017/18	Sources	-	(\$000's)	(\$000's)	Agency
2443831	City of Kissimmee MOA				Routine Maintenance	Overview		<u>118</u>	<u>118</u>	<u>118</u>			<u>D</u>	MNT			Kissimmee
						page 27	1,619	118	118	118	118	118	Total		118	2,327	
2448471	Osceola Co. MOA				Routine Maintenance	Overview		<u>72</u> 72	<u>72</u>	<u>72</u>		<u>72</u>	<u>D</u>	MNT			Osceola Co.
						page 27	869	72	72	72	72	72	Total		72	1,301	
2448491	Agreement between				Routine Maintenance	Overview		<u>40</u>	44	<u>44</u>	<u>44</u> 44	<u>44</u>	<u>D</u>	MNT			Orange Co.
	Osceola & Orange Co.					page 27	427	40	44	44	44	44	Total		44	687	Osceola Co.
	& OBT Devel. Board																OBT. Devel.
4067751	City of St. Cloud MOA				Routine Maintenance	Overview		<u>11</u>	<u>11</u>	<u>11</u>	<u>11</u>	<u>11</u>	<u>D</u>	MNT			St. Cloud
						page 27	146	11	11	11	11	11	Total		11	212	
4136159	Lighting Agreements	within Osceola Co.			Lighting	Overview		<u>232</u>		<u>222</u>	<u>579</u>	<u>261</u>	DDR	MNT			Osceola Co./
						page 27	1,659	232	239	222	579	261	Total		0	3,192	FDOT
4181091	Primary Roads MOA	within Osceola Co.			Routine Maintenance	Overview		<u>600</u>		<u>650</u>	<u>675</u>		<u>D</u>	MNT			Osceola Co./
						page 27	3,407	600	625	650	675	700	Total		0	6,657	FDOT

MetroPlan Orlando Transportation Improvement Program <u>Maintenance Projects</u>

Seminole County

			Project Description	1			Historic				13/14-2017 t Status an				Estimated		
FDOT Financial							Cost Prior to				(\$000's)				Future Cost After	Total Project	
Management	Project Name or			Length		2030 LRTP	2013/14						Funding	Project	2017/18	Cost	Responsible
Number	Designation	From	То	(Miles)	Work Description	Reference	(\$000's)	2013/14	2014/15	2015/16	2016/17	2017/18	Sources	Phases	(\$000's)	(\$000's)	Agency
2445491	City of Casselberry MOA				Routine Maintenance	Overview		<u>70</u>	<u>70</u>	<u>70</u>	<u>70</u>		<u>D</u>	MNT			Casselberry
						page 27	934	70	70	70	70	70	Total		70	1,354	
2448521	Seminole Co. MOA				Routine Maintenance	Overview		<u>11</u>	<u>11</u>	<u>11</u>	<u>11</u>	<u>11</u>	<u>D</u>	MNT			Seminole Co.
						page 27	68	11	11	11		11	Total		11	134	
2448531	City of Longwood MOA				Routine Maintenance	Overview		<u>52</u>	<u>52</u>	<u>52</u>	<u>55</u>	<u>55</u>	<u>D</u>	MNT			Longwood
						page 27	636	52	52	52	55	55	Total		55	957	
2448801	City of Winter Springs				Routine Maintenance	Overview		<u>62</u>	<u>62</u>	<u>62</u>	<u>62</u>	<u>62</u>	<u>D</u>	MNT			Winter Springs
	MOA					page 27	758	62	62	62	62	62	Total		62	1,130	
4136157	Lighting Agreements	within Seminole Co.			Lighting	Overview		232	<u>224</u>	<u>231</u>	<u>243</u>	<u>250</u>	<u>DDR</u>	MNT			Seminole Co./
						page 27	1,526	232	224	231	243	250	Total		0	2,706	FDOT
4181101	Primary Roads MOA	within Seminole Co.			Routine Maintenance	Overview		3,100	3,022	2,822	2,548	2,600	<u>D</u>	MNT			Seminole Co./
						page 27	16,049	3,100	3,022	2,822	2,548	2,600	Total		0	30,141	FDOT
4220411	City of Oviedo MOA				Routine Maintenance	Overview		44	<u>44</u>	<u>44</u>	<u>44</u> 44	<u>44</u>	<u>D</u>	MNT			Oviedo
						page 27	292	44	44	44	44	44	Total		44	556	
4291632	Pavement Markings	within Seminole Co.			Routine Maintenance	Overview		<u>427</u>	<u>427</u>	<u>427</u>		<u>900</u>	<u>D</u>	MNT			Seminole Co./
						page 27	854	427	427	427	427	900	Total		450	3,912	FDOT

MetroPlan Orlando Transportation Improvement Program Fixed Capital Outlay Projects

Orange County

			Project Description	1			Historic				13/14-2017 ct Status an				Estimated		
FDOT Financial Management Number	Project Name or Designation	From	То	Length (Miles)	Work Description	2030 LRTP Reference	Cost Prior to 2013/14 (\$000's)	2013/14	2014/15	2015/16	(\$000's)		Funding Sources	Project Phases	Future Cost After 2017/18 (\$000's)	Total Project Cost (\$000's)	Responsible Agency
4175386	Florida's Turnpike Dist. Headquarters				Office Renovations	Overview page 27	379	1	<u>0</u>	<u>0</u> 0	<u>0</u> 0	<u>0</u> 0	<u>PKYI</u> Total	CST	0	380	FTE
4175387	Florida's Turnpike Dist. Headquarters				Office Renovations	Overview page 27	0	3 <u>2</u> 32	<u>0</u> o	<u>0</u> 0	<u>0</u> 0	<u>0</u> o	<u>PKYI</u> Total	CST	0	32	FTE
4180763	FDOT Orlando Office				Minor Renovations/Repairs	Overview page 27	210	<u>5</u>	<u>0</u> o	<u>0</u> 0	<u>0</u> 0	<u>0</u> o	<u>DIH</u> Total	CST	0	215	FDOT
4180768	FDOT Orlando Office				Minor Renovations/Repairs	Overview page 27	0	<u>525</u> 525	<u>0</u> o	<u>0</u> 0	<u>0</u> 0	<u>0</u> o	<u>FCO</u> Total	CST	0	525	FDOT
4223441	FDOT Orlando Office				Major Renovation Design	Overview page 27	0	<u>0</u> 0	<u>0</u> o	<u>0</u> 0	<u>552</u> 552	<u>0</u> 0	<u>FCO</u> Total	PE	0	552	FDOT
4223442	FDOT Orlando Office				Major Renovation Construction	Overview page 27	0	0 <u>0</u> 0	0 <u>0</u> 0	106 <u>0</u> 106	<u>0</u>	0 <u>26,588</u> 26,588	DIH FCO Total	DSB DSB	0	26,694	FDOT

MetroPlan Orlando Transportation Improvement Program <u>Miscellaneous Projects</u>

Orange County

	Project Description						2013/14-2017/18 Historic Project Status and Cost Estimated										
FDOT							Cost				(\$000's)				Future	Total	
Financial Management	Project Name or			Length		2030 LRTP	Prior to 2013/14						Funding	Project	Cost After 2017/18	Project Cost	Responsible
Number	Designation	From	То	(Miles)	Work Description	Reference	(\$000's)	2013/14	2014/15	2015/16	2016/17	2017/18	Sources	Phases	(\$000's)	(\$000's)	Agency
0001051	SR 528/Beachline Expy.			4.96	Toll Plaza Operations	Overview		249	229	<u>237</u>	246	<u>254</u>	T005	OPS			OOCEA
SIS Project	(East)					page 27	3,745	249	229	237	246	254	Total		0	4,960	
0001112	SR 408			13.65	Toll Plaza Operations	Overview		7,150	7,200	7,250	7,300	7,350	<u>T011</u>	OPS			OOCEA
SIS Project						page 27	73,024	7,150	7,200	7,250	7,300	7,350	Total		0	109,274	
0001118	Orlando Airport Expy.			2.19	Toll Plaza Operations	Overview		2,570	2,630	2,650	2,720	2,750	<u>T011</u>	OPS			OOCEA
SIS Project						page 27	27,754	2,570	2,630	2,650	2,720	2,750	Total		0	41,074	
4130195	Traffic Signal	Countywide			Reimbursement	Tech. Rep. 5		1,010	1,046	1,037	1,043	<u>1,074</u>	DDR	OPS			Orange Co./
	Maintenance					page 46	6,211	1,010	1,046	1,037	1,043	1,074	Total		0	11,421	FDOT
4325101	City of Orlando				Miscellaneous Construction	Not in		1,092	<u>0</u>	<u>0</u>	<u>0</u>	<u>0</u>	SED	CST			Orlando
	State ETDF Project					2030 LRTP	0	1,092	0	0	0	0	Total		0	1,092	
4325111	City of Orlando				Miscellaneous Construction	Not in		<u>51</u>	0	<u>0</u>	<u>0</u>	<u>0</u>	<u>SED</u>	CST			Orlando
	State ETDF Project					2030 LRTP	0	51	0	0	0	0	Total		0	51	
4325141	Orange County				Miscellaneous Construction	Not in		<u>347</u>	<u>0</u>	<u>0</u>	<u>0</u>	<u>0</u>	<u>SED</u>	CST			Orange Co.
	State ETDF Project					2030 LRTP	0	347	0	0	0	0	Total		0	347	

Osceola County

4130196	Traffic Signal Countywide	Reimbursement	Tech. Rep. 5		<u>157</u>	<u>163</u>	<u>163</u>	<u>163</u>	<u>170</u>	DDR	OPS			Osceola Co./
	Maintenance		page 46	928	157	163	163	163	170	Total		0	1,744	FDOT
4338741	Kissimmee SunRail	Parking Facility	Overview		3	0	0	0	0	DIH	PE			FDOT
	Parking Garage		page 27		<u>4</u>	<u>0</u>	<u>0</u>	<u>0</u>	<u>0</u>	DS	PE			
				667	7	0	0	0	0	Total		TBD	TBD	

Seminole County

4130197	Traffic Signal Countywide	Reimbursement	Tech. Rep. 5		<u>387</u>	<u>402</u>	<u>401</u>	<u>401</u>	<u>417</u>	DDR	OPS			Seminole Co./
	Maintenance		page 46	2,379	387	402	401	401	417	Total		0	4,387	FDOT
4318071	Autotrain Gateway	Project Development &	Not in		<u>10</u>	<u>0</u>	0	<u>0</u>	0	<u>ST10</u>	PD&E			FDOT
	Improvements	Environment Study	2030 LRTP	742	10	0	0	0	0	Total		0	752	

Section IV

MetroPlan Orlando Transportation Improvement Program Federal & State Funded Bicycle & Pedestrian Projects

MetroPlan Orlando Transportation Improvement Program

Federal & State Funded Bicycle & Pedestrian Projects

Orange County

FDOT			Project Description				Historic Cost			Project	3/14-201 Status a (\$000's)				Estimated Future	Total	
Financial Management Number	Project Name or Designation	From	То	Length (Miles)	Work Description	2030 LRTP Reference	Prior to 2013/14 (\$000's)	2013/14 2	2014/15	2015/16	2016/17	2017/18	Funding Sources	Project Phases	Cost After 2017/18 (\$000's)	Project Cost (\$000's)	Responsible Agency
2395051	Bicycle/Pedestrian Contingency Box	Orlando Urban Area (Orange, Osceola, & Seminole Counties)			Bike Path/Trail Projects to be Identified	Overview page 52	0	2,103 <u>0</u> 2,103	4,016 <u>0</u> 4,016	1,902	3,273 <u>0</u> 3,273	1,902	SU <u>TALU</u> Total	CST	0	28,339	MetroPlan Orlando
4218641	I-4 Pedestrian Gateway Bridge	N. Ivanhoe Blvd.	S. Ivanhoe Blvd.	0.12	Pedestrian Overpass	Overview page 52	661	<u>0</u> 0	<u>0</u> 0	186 186	<u>0</u> 0		<u>DDR</u> Total	ENV	TBD	TBD	Orlando
4256771	Lulu Creek Trail	West Orange Trail	Lake Apopka		Bike Path/Trail	Overview page 52	56	<u>2</u> 2	<u>0</u> 0	_	<u>0</u> 0		<u>SA</u> Total	CST	0	58	Winter Garden
4278511	Arapahoe Trail	Algonquin Trail	Thunderbird Trail	0.08	Sidewalk	Overview page 52	252	<u>2</u> 2	<u>0</u> 0	_	<u>0</u> 0		<u>EB</u> Total	CST	0	254	Maitland
4280461	Orlando	Citywide			Sidewalk Improvement Project	Overview page 52	2,602	68 37 <u>1,903</u> 2,008	0 0 <u>0</u> 0	0 <u>0</u>	0 0 <u>0</u> 0	0 <u>0</u>	ACSA SA <u>TALU</u> Total	CST CST CST	0	4,610	Orlando
4280471	Pine Hills Trail Ph. 2	Alhambra Dr.	Silver Star Rd.		Bike Path/Trail	Overview page 52	0	101 749 0 0 0 0	0 1,000 2,952 <u>1,505</u> 5,457	0 0 0 0	0 0 0 0 0	0 0 0 0	SE TALT SA SU <u>TALU</u> Total	PE PE CST CST CST	0	6,307	Orange Co.
4290541	SR 500/US 441	S of Gore St.	S of Central Blvd.	0.77	Sidewalk	Overview page 52	1,302	89 <u>157</u> 246	0 <u>0</u> 0	<u>0</u>	0 <u>0</u> 0	<u>0</u>	DDR <u>DIH</u> Total	CST CST	0	1,548	OBT Devel. Board
4297821	SR 520	Milepost 4.34	Orange/Brevard Co. Line	13.87	Pedestrian/Wildlife Underpass	Overview page 52	572	<u>6</u>	<u>0</u> 0	_	<u>0</u> 0		<u>DIH</u> Total	CST	0	578	FDOT
4302252	Shingle Creek Trail	Orange/Osceola Co. Line	SR 482/Sand Lake Rd.		Bike Path/Trail	Overview page 52	3,900	3 3	<u>0</u> 0	_	<u>0</u> 0		<u>SU</u> Total	PE	8,300	12,203	Orange Co.
4302253	Shingle Creek Trail	SR 482/Sand Lake Rd.	Oak Ridge Rd.		Bike Path/Trail	Overview page 52	500	1 1	<u>0</u> 0		<u>0</u> 0		<u>ACSU</u> Total	PE	3,000	3,501	Orange Co.

Transportation Improvement Program

Federal & State Funded Bicycle & Pedestrian Projects

Orange County

			Project Description	n			Historic			3/14-201 t Status a				Estimated		
FDOT Financial Management	Project Name or			Length		2030 LRTP	Cost Prior to 2013/14			(\$000's)		Funding	Project	Future Cost After 2017/18	Total Project Cost	Responsible
Number	Designation	From	То	(Miles)	Work Description	Reference	(\$000's)	2013/14 2014/1!	5 2015/16	2016/17	2017/18	Sources	Phases	(\$000's)	(\$000's)	Agency
4302254	Shingle Creek Trail	Central Florida Pkwy.	SR 528/Beachline Expy.		Bike Path/Trail	Overview page 52	0	<u>0</u> <u>0</u>	0 0	2,000 2,000		<u>TALT</u> Total	CST	0	2,000	Orange Co.
4302255	Shingle Creek Trail	SR 528/Beachline Expy.	Destination Pkwy.		Bike Path/Trail	Overview page 52	0	0 0 0 0 0 0	0 0 0 0 0 0 0	236 1,902	0 0	SA TALT <u>TALU</u> Total	CST CST CST	0	3,000	Orange Co.
4302256	Shingle Creek Trail	Destination Pkwy.	SR 482/Sand Lake Rd.		Bike Path/Trail	Overview page 52	0	0 0 0 0	263 737 0 1,000	<u>0</u>	0	SA <u>TALT</u> Total	CST CST	0	1,000	Orange Co.
4304561	SR 436	Curry Ford Rd.	Old Cheney Hwy.	2.33	Sidewalk	Overview page 52	2,677	1 (0 0	0		<u>DIH</u> Total	CST	0	2,678	Orlando
4306721	Orlando Sidewalks	Various Locations on State Roads			Sidewalks	Overview page 52	2,550	1 146 0 252 0 399 0	0 0 0 0 0 0 0	0	0 0	DIH DIH <u>HSP</u> Total	PE CST CST	0	2,949	Orlando
4315291	Brookshire Elementary School Sidewalks				Sidewalk	Overview page 52	15	0 78 0 78		_		<u>TALT</u> Total	CST	0	93	Winter Park

Transportation Improvement Program

Federal & State Funded Bicycle & Pedestrian Projects

Osceola County

FDOT Financial			Project Description	1		-	Historic Cost Prior to			3/14-201 t Status a (\$000's)	and Cost			Estimated Future Cost After	Total Project	
Management Number	Project Name or Designation	From	То	Length (Miles)	Work Description	2030 LRTP Reference	2013/14 (\$000's)	2013/14 2014/15	2015/16	2016/17	2017/18	Funding Sources	Project Phases	2017/18 (\$000's)	Cost (\$000's)	Responsible Agency
4280431	Kissimmee Trail Overpass	N of US 192	between Donegan Ave. & Columbia Ave.	0.04	Pedestrian/Wildlife Overpass	Overview page 52	5,685	3 C 5 C	0	<u>c</u>	0	SU <u>SA</u> Total	PE CST	0	5,693	Kissimmee
4302251	Shingle Creek Trail	Lake Toho City Trail	Orange/Osceola Co. Line	3.38	Bike Path/Trail	Overview page 52	2,352	2 <u>0</u>				ACSU Total	PE	6,000	8,354	Kissimmee
4302271	Toho-Valencia Path	Oak St.	Valencia Comm. College		Bike Path/Trail	Overview page 52	324	1 (<u>C</u>	_		<u>0</u>	ACSU Total	CST	0	325	Kissimmee
4302257	Shingle Creek Trail	S of US 192	Shingle Creek Park		Bike Path/Trail (Amendment - Sept. 2013)	Overview page 52	0	500 1,988 399 2,887	0 0	<u>0</u>	0	ACSU ACTU <u>TALU</u> Total	CST CST CST	0	2,887	Kissimmee
4311971	SR 600/US 17/92	Ham Brown Rd.	Orange Vista Blvd.	0.69	Sidewalk	Overview page 52	519	2 0 36 0 70 0 63 0 171 0	0 0	0 0 0	0 0	DIH DDR EB <u>SA</u> Total	PE CST CST CST	0	690	FDOT
4315281	Coral Ave.	W. Jackson St.	Carroll St.	0.07	Sidewalk	Overview page 52	6	0 62 0 62	<u>0</u>	<u>0</u>		TALT Total	CST	0	68	Osceola Co.
4315282	Brown Chapel Rd.	N of 5th St.	N of Sugar Mill Ln.	0.05	Sidewalk	Overview page 52	9	0 72 0 72	<u>0</u>			TALT Total	CST	0	81	Osceola Co.
4315283	Ventura Elementary School Sidewalks			0.91	Sidewalk	Overview page 52	19	0 127 0 127				TALT Total	CST	0	146	Osceola Co.
4329531	Underwood Ave.	Jack Brack Rd.	Carson St.	0.74	Sidewalk	Overview page 52	0	40 0 0 0 40 0	320	<u>C</u>	<u>0</u>	HSP <u>HSP</u> Total	PE CST	0	360	Osceola Co.
4330411	Pleasant Hill Elementary School Sidewalks			0.10	Sidewalk	Overview page 52	0	84 0 0 0 84 0	627	<u>c</u>	<u>0</u>	HSP <u>HSP</u> Total	PE CST	0	711	Osceola Co.

April 2014

Transportation Improvement Program

Federal & State Funded Bicycle & Pedestrian Projects

Osceola County

			Project Descrip	tion			Historic			3/14-201 t Status a	nd Cost			Estimated		
FDOT Financial							Cost Prior to			(\$000's)				Future Cost After	Total Project	
Management Number	Project Name or Designation	From	То	Length (Miles)	Work Description	2030 LRTP Reference	2013/14	2013/14 2014/1	5 2015/16	2016/17	2017/18		Project Phases	2017/18 (\$000's)	Cost (\$000's)	Responsible Agency
4330421	Boggy Creek Elementary School Sidewalks			0.71	Sidewalk	Overview page 52	0	27 <u>0</u> 27	0 0 0 <u>171</u> 0 171	0 <u>0</u> 0		HSP <u>HSP</u> Total	PE CST	0	198	Osceola Co.
4330741	Lakeview/Michigan Ave. Elementary School Sidewalks				Sidewalk	Overview page 52	0	35 <u>0</u> 35	0 0 0 <u>293</u> 0 293		-	HSP <u>HSP</u> Total	PE CST	0	328	Osceola Co.
4335511	Kissimmee Reserve for Bike & Ped Projects				Projects to be Identified	Overview page 52	0	4,026 4,02 0 39 4,026 4,42	<u>396</u>	396	<u>395</u>	SU <u>TALU</u> Total	PE PE	0	21,705	FDOT

Transportation Improvement Program

Federal & State Funded Bicycle & Pedestrian Projects

Seminole County

FDOT			Project Description	1			Historic Cost			3/14-20° t Status (\$000's	and Cost			Estimated Future	Total	
Financial							Prior to							Cost After	Project	
Management	Project Name or			Length		2030 LRTP	2013/14					Funding	Project	2017/18	Cost	Responsible
Number	Designation	From	То	(Miles)	Work Description	Reference	(\$000's)	2013/14 2014/1!	2015/16	2016/17	2017/18	Sources	Phases	(\$000's)	(\$000's)	Agency
4174611	Wirz Trail Section 1	Kewannee Trail/Wilshire Blvd.	Laurel Way		Bike Path/Trail	Overview		1 0	0 0	<u>(</u>	0	<u>SE</u>	CST			Casselberry
						page 52	1,677	1 0	0	(0	Total		0	1,678	3
4174841	SR 46 Gateway	Rinehart Rd.	Airport Blvd.	2.20	Sidewalk	Overview		4 (0 0	(0	DIH	PE			Seminole Co.
						page 52		16 0 20 0			<u>0</u>	DIH	CST			
							1,719	20 0	0	(0	Total		0	1,739)
4225722	Oakhurst St.	Virginia Ave.	Palm Springs Dr.		Sidewalk	Overview		2 ((0	SR2S	CST			Seminole Co.
						page 52	440	2 0	0	(0	Total		0	442	2
4248941	SR 15/600/US 17/92	N Side of SR 436	N of Seminole Blvd.	1.66	Sidewalk	Overview		1 9	<u>0</u>		0	<u>SU</u>	CST			Casselberry
						page 52	1,402	1 0	0	(0	Total		0	1,403	3
4249291	Seminole-Wekiva Trail	South End	Orange/Seminole Co. Line		Bike Path/Trail	Overview		9 () ((0	SA	CST			Seminole Co.
						page 52		<u>311</u> (<u>TALU</u>	CST			
							1,985	320	0	(0	Total		0	2,305	i
4258221	Avenue B	Broadway St.	Franklin St.	0.49	Sidewalk	Overview		3 (0 0			<u>SA</u>	CST			Oviedo
						page 52	712	3 0	0	(0	Total		0	715	i
4278971	SR 434/Central Ave.	Mitchell Hammock Rd.	Clonts St.	0.13	Sidewalk	Overview		<u>19</u> (<u>DIH</u>	CST			Oviedo
						page 52	405	19	0	(0	Total		0	424	l l
4278981	CR 46A/Persimmon Ave.	Southwest Rd.	W 8th St.	0.47	Sidewalk	Overview		3 () ((0	SA	CST			Sanford
						page 52		<u>400</u>			0	TALT	CST			
							80	403	0	0	0	Total		0	483	3
4278991	CR 46A	W of Club Rd.	E of Old Lake Mary Rd.	1.25	Sidewalk	Overview		0 107		(0	SA	CST			Sanford
						page 52		0 398				<u>TALU</u>	CST			
							90	0 505	5 0	0	0	Total		0	595	i
4279001	Wirz Trail Ph. 3	Winter Park Dr.	N of Magnolia Ave.		Sidewalk	Overview		<u>5</u> (<u>0</u>		0	<u>SA</u>	CST			Casselberry
						page 52	1,163	5 0	0	(0	Total		0	1,168	3
4295971	Citrus Ave., Grove Ave.,				Sidewalks	Overview		45 () ((0	EB	CST			Seminole Co.
	Bear Gulley Rd.					page 52		<u>2</u> <u>(</u>				<u>SA</u>	CST			
							294	47	0	(0	Total		0	341	


IV-6 April 2014

Transportation Improvement Program

Federal & State Funded Bicycle & Pedestrian Projects

Seminole County

			Project Description	on			Historic			3/14-201 t Status a	and Cost			Estimated		
FDOT Financial Management Number	Project Name or Designation	From	То	Length (Miles)	Work Description	2030 LRTP Reference	Cost Prior to 2013/14 (\$000's)	2013/14 2014/15	5 2015/16	(\$000's)		Funding Sources	Project Phases	Future Cost After 2017/18 (\$000's)	Total Project Cost (\$000's)	Responsible Agency
4295972	Orange Ave. & Seminole Ave.	Citrus Ave.	Grove Ave.		Sidewalk	Overview page 52	230	4 <u>Q</u>	0 0	<u>C</u>		<u>SN</u> Total	CST	0	234	Seminole Co.
4295981	Snow Hill Rd.	CR 419	Jacobs Tr.	0.40	Sidewalk	Overview page 52	50	22 (133 (133 (134 (134 (134 (134 (134 (134	0 0 0 0 0 0 0 0 0 0 0 0 0 0 0 0 0 0 0		0 0	LF SA <u>SE</u> Total	CST CST CST	0	293	Seminole Co.
4296101	Lawton Elementary School Sidewalks				Sidewalk	Overview page 52	104	3 (<u>627</u> (<u>630</u>	0 0 0 0	<u>c</u>	0	SA <u>TALT</u> Total	CST CST	0	734	Oviedo 4
4309131	Sanford Riverwalk Ph. 2	French Ave.	Monroe Ave.	1.70	Bike Path/Trail	Overview page 52	7,781	4 0	0 0	<u>C</u>		<u>SU</u> Total	CST	0	7,785	Sanford
4349141	Evans St.	CR 419/E. Broadway St.	Lockwood Blvd.		Bike Path/Trail (Amendment - April 2014)	Overview page 52	0	0 16 0 377 0 388		<u> </u>	0	ACTU TALU Total	CST CST	0	388	Oviedo



Section V

MetroPlan Orlando Transportation Improvement Program Locally Funded Highway Projects

City of Kissimmee

			Project Descript	ion			Historic			P	roject St	4-2017/18 atus and Cos	t		Estimated		
							Cost Prior to				(\$	000's)			Future	Total	
Project	Project Name or			Length		2030 LRTP	2013/14						Funding	Project	Cost After 2017/18	Project Cost	Responsible
Number	Designation	From	То	(Miles)	Work Description	Reference	(\$000's)	2013/14	2014/15	2015/16	2016/17	2017/18	Sources	Phases	(\$000's)	(\$000's)	Agency
92001	Bill Beck Blvd.	Mill Slough Rd.	Boggy Creek Rd.	0.60	New 2-Lane Construction	Tech. Rep. 3		<u>0</u>	<u>0</u>	<u>400</u>	<u>400</u>	<u>400</u>	<u>Local</u>	PE/ROW/CST			Kissimmee
						page 21	0	0	0	400	400	400	Total		0	1,200	
92003	Oak Street	US 192	Central Ave.	1.90	Widen to 4 Lanes/Realignℚ	Tech. Rep. 3		<u>1,400</u>	<u>0</u>	<u>0</u>	0	0	<u>Local</u>	PE/ROW/CST			Kissimmee
						page 21	5,090	1,400	0	0	0	0	Total		0	6,490	
92076	John Young Pkwy.	at Oak St.		0.83	Widening to accommodate	Tech. Rep. 5		<u>0</u>	1,000	<u>0</u>	0	<u>0</u>	<u>Local</u>	PE/ROW/CST			Kissimmee
					additional left lanes on Oak St.	page 47	0	0	1,000	0	0	0	Total		0	1,000	
92083	Emmett Street Improvements	Ruby Ave.	John Young Pkwy.	0.83	Resurfacing and improvements	Tech. Rep. 5		<u>0</u>	<u>400</u>	<u>0</u>	0	0	<u>Local</u>	PE/ROW/CST			Kissimmee
						page 47	0	0	400	0	0	0	Total		0	400	
92084	Various Street Improvements	n/a	n/a		No determination at this time	Tech. Rep. 5		<u>0</u>	<u>0</u>	1,000	1,000	1,000	Local	PE/ROW/CST			Kissimmee
						page 47	0	0	0	1,000	1,000	1,000	Total		0	3,000	

[•] Project includes bike lanes and sidewalks.

Orange County

			Project Description	on			Historic Cost			P	roject St	4-2017/18 atus and Co 000's)	ost		Estimated Future	Total	
Project Number	Project Name or Designation	From	То	Length (Miles)	Work Description	2030 LRTP Reference	Prior to 2013/14 (\$000's)	2013/14	2014/15	2015/16	2016/17	2017/18	Funding Sources	Project Phases	Cost After 2017/18 (\$000's)	Project Cost (\$000's)	Responsible Agency
75001	Alafaya Tr.	Mark Twain Blvd.	Innovation Way	3.70	Widen to 4 Lanes	Tech. Rep. 3 page 36	6,916	15,900 15,900	1,000 1,000	<u>0</u> 0	<u>500</u> 500	<u>0</u>	TIF/Private Total	CST	0	24,316	Orange Co.
75037	All American Blvd.	Edgewater Dr.	Forest City Rd. (SR 434)	0.70	Widen to 4 Lanes & New 4-Lane Road	Tech. Rep. 3 page 14	4,995	1,600 1,600	<u>1,600</u> 1,600	2,700 2,700	3,100 3,100	1,600 1,600	TIF/Gas Tax Total	CST	200	15,795	Orange Co.
75002	Boggy Creek Rd.	Orange/Osceola Co. Line	SR 417	1.50	Widen to 4 Lanes	Tech. Rep. 3 page 14	1,529	<u>100</u> 100	<u>0</u> 0	<u>0</u> 0	<u>0</u> o	<u>0</u>	Sales Tax/TIF Total	ROW	15,100	16,729	Orange Co.
75034	Destination Pkwy. Phase IB/IIA	Tradeshow Blvd.	East of Lake Cay	0.78	New 4-Lane Road	Tech. Rep. 3 page 14	4,743	2,900 2,900	3,900 3,900		850 850		TIF/I-Drive CRA Total	CST	0	12,393	Orange Co.
75040	Dean Rd.	University Blvd.	Orange/Seminole Co. Line	1.02	Widen to 4 Lanes	Not in LRTP	166	<u>20</u> 20			<u>0</u> o	<u>0</u>	TIF/Gas Tax Total	PE	17,200	17,386	Orange Co.
75006	Econlockhatchee Tr.	SR 50	University Blvd.	2.16	Widen to 4 Lanes	Tech. Rep. 3 page 14	0	<u>0</u> 0	<u>0</u> 0	<u>0</u>	<u>500</u>	750 750	<u>TIF</u> Total	PE	TBD	TBD	Orange Co.
75056	Econlockhatchee Tr.	SR 408	SR 50	1.44	Widen to 4 Lanes	Tech. Rep. 3 page 14	2,653	2,300 <u>5,900</u> 8,200	0 <u>1,600</u> 1,600		0 <u>300</u> 300	0 <u>0</u> 0	Gas Tax <u>Fees/TIF/Gas</u> Total	ROW CST	21,100	33,853	Orange Co.
75009	Ficquette Rd.	W of Overstreet Rd.	S of CR 535	0.40	Widen to 4 Lanes	Tech. Rep. 3 page 36	7	2,000 2,000	1,500 1,500		<u>300</u> 300	<u>0</u>	TIF/Private Total	CST	0	3,807	Orange Co.
75010	Holden Ave.	John Young Pkwy.	Orange Blossom Tr.	1.30	Widen to 4 Lanes & New 4-Lane Road	Tech. Rep. 3 page 36	3,548	7,900 7,900	5,300 5,300		6,200 6,200	400 400	TIF/SalesTax Total	ROW	0	32,648	Orange Co.
75057	Innovation Way (North)	SR 417 Ramp	1.5 Mi. E. of SR 417 Ramp	1.50	New 4-Lane Road	Not in LRTP	0	<u>0</u> 0	<u>o</u> o	<u>0</u>	<u>o</u>	<u>Φ</u>	TIF/Private Total	PE	0	Φ	Orange Co.
75058	Innovation Way (South)	Moss Park Rd.	OUC Railroad Coal Line	1.50	New 4-Lane Road	Not in LRTP	0	<u>0</u> 0	<u>0</u> 0	<u>0</u>	<u>0</u> 0	<u>0</u>	TIF/Private Total	PE	Φ	Φ	Orange Co.
75059	Innovation Way	over BeachLine Exwy.		1.06	New 4-Lane Interchange with Expressway Ramps	Not in LRTP		<u> </u>	<u> </u>	<u> </u>	<u> </u>	<u> </u>	TIF/OOCEA/ Private	PE/ROW/CST			Orange Co.
							0	0	0	0	Φ	Φ	Total		0	0	

Ф The Innovation Way projects are being funded by a developer under a road agreement. The funding amounts are not included in Orange County's Capital Improvement Program.

Orange County

			Project Descripti	ion			Historic Cost Prior to			ı	Project St	4-2017/18 atus and Co	st		Estimated Future Cost After	Total Project	
Project Number	Project Name or Designation	From	То	Length (Miles)	Work Description	2030 LRTP Reference	2012/13 (\$000's)	2013/14	2014/15	2015/16	2016/17	2017/18	Funding Sources	Project Phases	2017/18 (\$000's)	Cost (\$000's)	Responsible Agency
75013	International Dr.	S. Westwood Blvd.	N. Westwood Blvd.	2.20	Widen to 6 Lanes	Tech. Rep. 3 page 14	1,046	1,100 1,100			<u>400</u> 400		<u>I-Drive CRA</u> Total	CST	0	14,646	Orange Co.
75060	International Dr.	Destination Pkwy.	Sand Lake Rd.	2.80	Add Transit Lanes	Tech. Rep. 3 page 50	585	600 600	<u>700</u> 700	<u>0</u> 0	<u>0</u> 0	<u>0</u> 0	<u>I-Drive CRA</u> Total	PE	0	1,885	Orange Co.
75069	International Dr.	At Orange County Convention Center		0.06	Add Pedestrian Bridge	Overview page 52	139	<u>1,500</u> 1,500	3,400 3,400	4,500 4,500	<u>0</u> 0	<u>0</u> 0	I-Drive CRA Total	PE	0	9,539	Orange Co.
75044	John Young Pkwy.	over Sand Lake Rd.		2.00	New 6-Lane Interchange with Ramps	Tech. Rep. 3 page 11	0	1,700 1,700	800 800	14,000 14,000	<u>0</u> 0	_	<u>TIF</u> Total	PE/ROW	0	16,500	Orange Co.
75014	John Young Pkwy.	SR 528/Beachline Ex.	Florida's Turnpike	2.50	Widen to 6 Lanes	Tech. Rep. 3 page 36	15,585	10,700 10,700		_	<u>700</u>		TIF/CRA Total	CST	0	31,585	Orange Co.
75016	Kennedy Blvd.	Forest City Rd.	Wymore Rd.	1.80	Widen to 4 Lanes	Tech. Rep. 3 page 36	5,170	<u>400</u> 400	<u>0</u> 0		<u>0</u> 0	<u>0</u> 0	TIF/Gas Tax Total	ROW	23,100	28,670	Orange Co.
75017	Lake Underhill Rd.	Goldenrod Rd.	Chickasaw Tr.	0.50	Widen to 4 Lanes	Tech. Rep. 3 page 14	3,460	4,300 4,300			200 200		TIF/Gas Tax Total	CST	0	8,480	Orange Co.
75071	Richard T. Crotty Pkwy. (formerly East-West Rd.)	SR 436	Dean Rd.	5.07	New 4-Lane Road	Tech. Rep. 3 page 36	12,364	<u>500</u> 500		<u>0</u> 0	<u>0</u> 0	<u>0</u> 0	TIF/Gas Tax Total	PE	45,900	58,764	Orange Co.
75063	Rouse Rd.	Lake Underhill Rd.	SR 50	1.73	Widen to 4 Lanes	Tech. Rep. 3 page 35	47,735	9,000 9,000	2,700 2,700	<u>0</u> 0	600 600		Sales Tax/TIF Total	CST	0	60,035	Orange Co.
75024	Taft-Vineland Rd.	Orange Blossom Tr.	Orange Ave.	2.00	Widen to 4 Lanes	Tech. Rep. 3 page 36	2,395	1,300 <u>0</u> 1,300	<u>0</u>	6,000 <u>0</u> 6,000	3,600 <u>1,971</u> 5,571		TIF/Gas Tax <u>TIF/Gas Tax</u> Total	ROW CST	20,600	44,466	Orange Co.
75051	Texas Ave.	Oak Ridge Rd.	Holden Ave.	1.50	Widen to 4 Lanes	Tech. Rep. 3 page 36	792	200 200		<u>0</u> 0	<u>0</u> 0	<u>0</u> 0	TIF/Gas Tax Total	ROW	21,700	22,692	Orange Co.
75073	Valencia College Ln.	SR 417	Econlockhatchee Tr.	1.04	Widen to 4 Lanes	Tech. Rep. 3 page 36	4,068	900 900	4,700 4,700		<u>150</u> 150		Private/TIF/Sales Total	PE	13,900	24,318	Orange Co.
75026	Wetherbee Rd.	Balcomb Rd.	Orange Ave.	1.47	Widen to 4 Lanes & Lighting	Tech. Rep. 3 page 36	1,212	2,200 2,200		3,500 3,500	<u>500</u>		<u>Sales Tax</u> Total	CST	0	13,412	Orange Co.
75027	Wetherbee Rd.	1.7 mi. E of Landstar Blvd.	Boggy Creek Rd.	1.00	Widen to 4 Lanes & Lighting	Tech. Rep. 3 page 36	22,604	<u>40</u> 40		<u>0</u> 0	<u>400</u>		<u>TIF</u> Total	CST	0	23,044	Orange Co.

Orange County

			Project Description	n			Historic				2013/1 Project Sta	4-2017/18 atus and C			Estimated		
							Cost				(\$0	000's)			Future	Total	
Broject	Project Name or			Longth		2030 LRTP	Prior to 2012/13						Funding	Project	Cost After 2017/18	Project Cost	Responsible
Project Number	Designation	From	То	Length (Miles)	Work Description	Reference	(\$000's)	2013/14	2014/15	2015/16	2016/17	2017/18	Sources	Phases	(\$000's)	(\$000's)	Agency
75028	Wildwood Ave.	International Dr.	Palm Pkwy.	1.63	New 4-Lane Road, Bridge, &	Tech. Rep. 3		10,400		0	<u>200</u>	0	<u>TIF</u>	CST	-		Orange Co.
					Lighting	page 14	12,368	10,400	0	0	200	0	Total		0	22,968	
75035	Wildwood Ave.	Palm Pkwy.	Apopka-Vineland Rd.	1.07	New 4-Lane Road	Tech. Rep. 3		<u>0</u>	3,000	3,800		200		CST			Orange Co.
						page 18	0	0	3,000	3,800	1,000	200	Total		0	8,000	
75036	Winter Garden-Vineland Rd.	Magnolia Park Ct.	SR 429	1.50	Widen to 4 Lanes & Lighting	Tech. Rep. 3		<u>1,800</u>	<u>0</u>	<u>0</u>	<u>600</u>	<u>0</u>	TIF/Sales Tax	CST			Orange Co.
						page 14	9,722	1,800	0	0	600	0	Total		0	12,122	
75064	Woodbury Rd.	Lake Underhill Rd.	SR 50	1.50	New 4-Lane Road	Tech. Rep. 3		<u>250</u>	<u>0</u>	200	<u>0</u>	<u>0</u>	<u>TIF</u>	PE			Orange Co.
						page 36	4,261	250	0	200	0	0	Total		21,800	26,511	
75074	Caneel Bay Blvd.	Crosston Cr.	Orange/Osceola Co. Line	0.27	New 2-Lane Road	Not in LRTP		<u>0</u>	<u>0</u>	<u> </u>	<u>o</u>	<u> </u>	<u>DRI</u>	CST			Orange Co.
							Φ	Θ	Φ	Φ	0	Φ	Total		Φ	Φ	

⁽¹⁾ The Caneel Bay Blvd. project is being funded by a developer under a Development of Regional Impact (DRI). The funding amounts are not included in Orange County's Capital Improvement Program.

City of Orlando

			Project Descript	ion			Historic					4-2017/18 atus and Cost	į		Estimated		
							Cost Prior to	T-			(\$0	000's)		T	Future Cost After	Total Project	
Project Number	Project Name or Designation	From	То	Length (Miles)	Work Description	2030 LRTP Reference	2013/14 (\$000's)	2013/14	2014/15	2015/16 2016	5/17	2017/18	Funding Sources	Project Phases	2017/18 (\$000's)	Cost (\$000's)	Responsible Agency
75075	Grand National Dr./ Greenbriar Pkwy.	Oak Ridge Rd.	Sand Lake Rd.	1.70	Realign & Widen to 4 lanes ⊙	Tech. Rep. 3 page 14	1,200	1,000 1,000	<u>0</u> 0	<u>0</u> 0	<u>0</u> 0	<u>0</u> o	<u>IFT</u> Total	PE	10,000	12,200	Orlando
75076	Boggy Creek Rd.	Jetport Dr.	SR 417	6.50	Widen to 4 Lanes	Tech. Rep. 3 page 14	0	<u>150</u> 150	1,000 1,000	<u>0</u> 0	<u>0</u> 0	<u>0</u> o	<u>IFT</u> Total	PE	40,072	41,222	Orlando
75077	Augusta National Dr.	SR 15 (Hoffner Ave.)	Bent Pine Dr.	0.25	New 2 Lane Road ©	Tech. Rep. 3 page 14	200	<u>400</u> 400	1,000 1,000	<u>0</u> 0	<u>0</u> 0	<u>0</u> 0	<u>IFT</u> Total	PE/ROW	1,500	3,100	Orlando
75033	Pres Barack Obama Pkwy. (formerly Mission Rd. Ext.)	Metrowest Blvd.	Old Winter Garden Rd.	2.00	New 4-Lane Road & New 2 - Lane Road Extension ©	Tech. Rep. 3 page 14	2,000	<u>0</u> 0	<u>0</u> 0	1,000 1,000	<u>0</u> 0	<u>0</u> 0	<u>IFT</u> Total	PE/ROW	14,000	17,000	Orlando
75065	Boone Ave Extension	Anderson St.	Sylvia Ln.	0.13	New 2 Lane Road	Tech. Rep. 3 page 14	2,384	800 800	<u>0</u> 0	<u>0</u> 0	<u>0</u> 0	<u>0</u> o	<u>IFT</u> Total	PE/ROW	1,400	4,584	Orlando
75078	Hazeltine National Dr.	Goldenrod Rd.	Narcoossee Rd.	1.10	New 4-Lane Road ⊕	Tech. Rep. 3 page 14	0	<u>150</u> 150	<u>0</u> 0	<u>0</u> 0	<u>0</u> 0	<u>0</u> o	<u>IFT</u> Total	PE/ROW	2,710	2,860	Orlando
75080	Terry Ave.	Washington St.	Colonial Dr.	0.70	New 2 Lane Road ⊕	Tech. Rep. 3 page 14	0	<u>0</u> 0	<u>200</u> 200	<u>0</u> o	<u>0</u> 0	<u>0</u> o	<u>IFT</u> Total	PE/ROW	2,200	2,400	Orlando
75081	Narcoossee Rd.	Goldenrod Rd.	Lee Vista Blvd.	1.00	Widen to 4 Lanes ⊕	Tech. Rep. 3 page 14	0	6,000 6,000	<u>0</u> 0	<u>0</u> 0	<u>0</u> 0	<u>0</u> o	<u>IFT</u> Total	PE/ROW	6,000	12,000	Orlando

 $[\]Phi$ Project includes bike lanes and sidewalks.

Note: The OOCEA project list for FY 2013/14-2017/18 was not finalized by the TIP deadline due to schedule differences. As a result, this FY 2012/13-2016/17 OOCEA project list is being included in the new TIP until the FY 2013/14-2017/18 OOCEA project list is provided by the OOCEA.

MetroPlan Orlando Transportation Improvement Program Locally Funded Highway Projects

Orlando-Orange County Expressway Authority

			Project Descripti	on			Historic Cost			P	roject St	4-2017/18 atus and Cos 000's)	t		Estimated Future	Total	
Project Number	Project Name or Designation	From	То	Length (Miles)	Work Description	2030 LRTP Reference	Prior to 2011/12 (\$000's)	2012/13	2013/14	2014/15		,	Funding Sources	Project Phases	Cost After 2016/17 (\$000's)	Project Cost (\$000's)	Responsible Agency
99017 SIS Project	SR 408	Goldenrod Rd.	Chickasaw Trail	1.27	Widen to 8 Lanes	Tech. Rep. 3 page 35	28,603	5,885 5,885	_	<u>0</u> 0	<u>0</u> 0	<u>0</u> 0	<u>CF</u> Total	CST	0	34,488	OOCEA
99003 SIS Project	SR 408	Chickasaw Trail	SR 417/GreeneWay	1.21	Widen to 8 Lanes & SR 417 Interchange Improvement	Tech. Rep. 3 page 35	80,046	10,809 10,809	<u>0</u> 0	<u>0</u> 0	<u>0</u> 0	<u>0</u> 0	<u>CF</u> Total	CST	0	90,855	OOCEA
99061	Connector Rd.	Chickasaw Trail	Valencia College Ln.	0.73	New 4-Lane Roadway	Tech. Rep. 3 page 35	5,052	2,961 2,961	884 884	<u>0</u> 0	<u>0</u> 0	<u>0</u> 0	<u>CF</u> Total	CST	0	8,897	OOCEA
99074 SIS Project	SR 417/GreeneWay	SR 552/Curry Ford Rd.	Lake Underhill Rd.	2.00	Widen to 6 Lanes	Tech. Rep. 3 page 35	0	1,340 1,340	5,713 5,713	5,703 5,703	<u>0</u> 0	<u>0</u> 0	<u>CF</u> Total	PE/CST	0	12,756	OOCEA
99004 SIS Project	SR 417/GreeneWay	SR 528/Beachline Expy.	SR 552/Curry Ford Rd.	3.40	Widen to 6 Lanes	Tech. Rep. 3 page 36	23,497	<u>536</u> 536		<u>0</u> 0	<u>0</u> 0	<u>0</u> 0	<u>CF</u> Total	CST	0	24,033	OOCEA
99025 SIS Project	SR 408	Woodbury Rd.	SR 50	1.00	Improve Ramps at SR 50 (East) & SR 408 Realignment	Tech. Rep. 3 page 35	3,243	1,938 1,938	_		<u>0</u> 0	<u>0</u> 0	<u>CF</u> Total	CST	0	5,181	OOCEA
99026 SIS Project	Misc. Safety, Guardrail, Drainage & Roadway Lighting	Systemwide			Miscellaneous Upgrades	Overview page 27	3,985	<u>415</u> 415			1,900 1,900		<u>CF</u> Total	PE/CST	TBD	TBD	OOCEA
99075	SR 414	at US 441			Arch Dampening System	Overview page 27	0	342 342			<u>0</u> 0	<u>0</u> 0	<u>CF</u> Total	CST	0	342	OOCEA
99076	US 441	at Apopka Blvd.			Add Right Turn Lane	Tech. Rep. 5 page 46	0	235 235			<u>0</u> 0	<u>0</u> 0	<u>CF</u> Total	CST	0	235	OOCEA
99077 SIS Project	Plaza Signage & Lighting Improvements	Systemwide			Miscellaneous Improvements	Overview page 27	0	<u>47</u> 47	<u>0</u> 0	<u>0</u> 0	<u>0</u> 0	<u>0</u> o	<u>CF</u> Total	CST	0	47	OOCEA
99062 SIS Project	SR 408	Andes Ave.	SR 436	0.92	Landscaping	Overview page 27	1,254	<u>94</u> 94		_	<u>0</u> o	<u>0</u> 0	<u>CF</u> Total	Maintenance	0	1,348	OOCEA
99063 SIS Project	SR 408	Crystal Lake Dr.	Andes Ave.	0.92	Landscaping	Overview page 27	2,202	<u>571</u> 571		_	<u>0</u> 0	_	<u>CF</u> Total	Maintenance	0	2,773	OOCEA
99028	John Land Apopka Expy.	US 441 (west)	US 441 (east)	9.10	Right-of-Way Acquisition	Tech. Rep. 3 page 35	22,000	<u>1,500</u> 1,500	_		<u>0</u> 0	<u>0</u> 0	<u>CF</u> Total	ROW	0	23,500	OOCEA
99020	John Land Apopka Expy.	Boy Scout Rd.	SR 429/Western Expy.	0.60	New 6-Lane Expressway	Tech. Rep. 3 page 35	57,728	4,123 4,123	<u>0</u> 0		<u>0</u> 0	_	<u>CF</u> Total	CST	0	61,851	OOCEA

Orlando-Orange County Expressway Authority

			Project Descripti	ion			Historic Cost			P	roject St	4-2017/18 atus and Cos 000's)	t		Estimated Future	Total	
Project Number	Project Name or Designation	From	То	Length (Miles)	Work Description	2030 LRTP Reference	Prior to 2011/12 (\$000's)	2012/13	2013/14	2014/15		,	Funding Sources	Project Phases	Cost After 2016/17 (\$000's)	Project Cost (\$000's)	Responsible Agency
99007	John Land Apopka Expy.	at Vick Rd.			New Interchange - Phase 2	Tech. Rep. 3 page 35	2,533	1,909 1,909		<u>0</u> o	<u>0</u> 0	<u>0</u> o	<u>CF</u> Total	CST	0	5,391	OOCEA
99022	John Land Apopka Expy.	N of US 441	Boy Scout Rd.	3.03	New 6-Lane Expressway	Tech. Rep. 3 page 35	75,400	15,886 15,886		<u>0</u> o	<u>0</u> 0	<u>0</u> o	<u>CF</u> Total	CST/ Landscaping	0	92,640	OOCEA
99035 SIS Project	SR 429/Wekiva Pkwy. Section 1A	US 441 Interchange	N of Ponkan Rd.	2.30	New 4-Lane Expressway	Tech. Rep. 3 page 28	0	3,973 3,973	1,527 1,527	33,990 33,990	67,959 67,959	<u>0</u> o	<u>CF</u> Total	PE/CST	0	107,449	OOCEA
99078 SIS Project	SR 429/Wekiva Pkwy. Section 1B	N of Ponkan Rd.	N of Kelly Park Rd.	2.30	New 4-Lane Expressway	Tech. Rep. 3 page 28	0	3,295 3,295		17,651 17,651	35,279 35,279	<u>0</u> o	<u>CF</u> Total	PE/CST	0	57,492	OOCEA
99079 SIS Project	SR 429/Wekiva Pkwy. Section 2B	N of Kelly Park Rd.	E of CR 437	1.50	New 4-Lane Expressway	Tech. Rep. 3 page 28	0	3,220 3,220	3,218 3,218	<u>0</u> 0	<u>0</u> 0	<u>0</u> o	<u>CF</u> Total	PE	TBD	TBD	OOCEA
99080 SIS Project	SR 429/Wekiva Pkwy. Section 2A	E of CR 437	E of Mt. Plymouth Rd.	1.80	New 4-Lane Expressway	Tech. Rep. 3 page 28	0	<u>1,374</u> 1,374	1,376 1,376	<u>0</u> 0	<u>0</u> o	<u>0</u> o	<u>CF</u> Total	PE	TBD	TBD	OOCEA
99081 SIS Project	SR 429/Wekiva Pkwy. Section 2C	Orange/Lake Co. Line	SR 46 E of Round Lake Rd.	1.50	New 4-Lane Expressway	Tech. Rep. 3 page 28	0	<u>451</u> 451	901 901	<u>0</u> 0	<u>0</u> o	<u>0</u> o	<u>CF</u> Total	PE	TBD	TBD	OOCEA
99082 SIS Project	SR 429/Wekiva Pkwy.	US 441	E of CR 435 & NW to SR 46		New 4-Lane Expressway	Tech. Rep. 3 page 28	0	13,528 13,528		28,314 28,314	9,906 9,906	3,532 3,532	<u>CF</u> Total	ROW	TBD	TBD	OOCEA
99023 SIS Project	SR 408	at SR 417/GreeneWay		1.21	Add Additional Ramps	Tech. Rep. 3 page 35	3,711	4,142 4,142	_	<u>0</u> 0	<u>0</u> 0	<u>0</u> o	<u>CF</u> Total	PE	TBD	TBD	OOCEA
99043 SIS Project	SR 429/Western Expy.	at Schofield Rd.			Add New Interchange	Tech. Rep. 3 page 28	0	<u>0</u> 0	<u>171</u> 171	3,678 3,678	6,037 6,037		<u>CF</u> Total	PE/CST	0	9,886	OOCEA
99045 SIS Project	SR 417/GreeneWay	at Boggy Creek Rd. Ph. 2			Add System Interchange	Tech. Rep. 3 page 36	51,912	2,833 2,833		<u>0</u> 0	<u>0</u> 0	<u>0</u> o	<u>CF</u> Total	CST	0	60,392	OOCEA
99083 SIS Project	SR 417/GreeneWay	at Boggy Creek Rd. Ph. 3			Add System Interchange	Tech. Rep. 3 page 36	0	2,000 2,000		34,552 34,552	8,612 8,612	<u>0</u> o	<u>CF</u> Total	PE/CST	0	71,088	OOCEA
99046 SIS Project	SR 417/GreeneWay	at Florida's Turnpike (Partial)			Add New Interchange	Tech. Rep. 3 page 36	0	1,400 1,400		14,642 14,642	<u>0</u> 0	<u>0</u> o	<u>CF</u> Total	PE/CST	0	38,015	OOCEA
99048	John Land Apopka Expy.	at CR 437A			New Toll Plaza	Tech. Rep. 5 page 61	3,405	2,540 2,540		<u>0</u> 0	<u>0</u> 0	<u>0</u> o	<u>CF</u> Total	CST	0	5,945	OOCEA

Orlando-Orange County Expressway Authority

			Project Descript	cion			Historic Cost			F	roject St	4-2017/18 atus and Cos 000's)	st		Estimated Future	Total	
Project Number	Project Name or Designation	From	То	Length (Miles)	Work Description	2030 LRTP Reference	Prior to 2011/12 (\$000's)	2012/13	2013/14	2014/15		,	Funding Sources	Project Phases	Cost After 2016/17 (\$000's)	Project Cost (\$000's)	Responsible Agency
99015 SIS Project	SR 528/Beachline Expy.	Boggy Creek Rd.	SR 436		Convert to Express Toll Plaza & Add Lanes	Tech. Rep. 5 page 61	27,167	5,114 5,114	19,135 19,135	12,824 12,824	<u>0</u> 0	<u>0</u> 0	<u>CF</u> Total	PE/CST	0	64,240	OOCEA
99084 SIS Project	SR 528 Frontage Road Realignment	SR 436	Conway Rd.	0.36	Realign Frontage Road	Not in LRTP	0	<u>725</u> 725	<u>0</u> 0	<u>0</u> 0	<u>0</u> 0	<u>0</u> o	<u>CF</u> Total	CST	0	725	OOCEA
99049 SIS Project	Toll Collection System Upgrade & Replacement				Upgrade/Replace System	Tech. Rep. 5 page 61	14,084	480 480	<u>5,167</u> 5,167		29,390 29,390	<u>0</u> 0	<u>CF</u> Total	Upgrade/ Replace	0	78,468	OOCEA
99068	John Land Apopka Expy. ITS Components (Phase 2)				Install CCTV Cameras & Data Collection Sensors	Tech. Rep. 5 page 61	278	2,541 2,541	3,729 3,729		<u>0</u> 0	<u>0</u> 0	<u>CF</u> Total	PE/CST	0	6,548	OOCEA
99054 SIS Project	Miscellaneous ITS Projects				System Upgrades and Equipment	Tech. Rep. 5 page 61	13,695	10,762 10,762	6,100 6,100		1,515 1,515		<u>CF</u> Total	PE/CST	TBD	TBD	OOCEA
99055 SIS Project	Miscellaneous Signing	Systemwide			Signing	Overview page 27	1,000	<u>500</u> 500	<u>500</u> 500		<u>500</u> 500	<u>500</u> 500	<u>CF</u> Total	PE/CST	ТВО	TBD	OOCEA
99070 SIS Project	SR 408 Trailblazer Upgrades				Signing	Overview page 27	1,467	<u>510</u> 510			<u>0</u> 0	<u>0</u> 0	<u>CF</u> Total	PE/CST	0	1,977	OOCEA
99085 SIS Project	Toll Rate Increase Signage	Systemwide			Signing	Overview page 27	0	<u>150</u> 150	<u>0</u> 0	<u>0</u> 0	<u>0</u> 0	<u>0</u> 0	<u>CF</u> Total	CST	0	150	OOCEA
99086 SIS Project	Flourescent & Ramp Sign Upgrades	Systemwide			Signing	Overview page 27	0	153 153	<u>550</u> 550		<u>0</u> 0	<u>0</u> 0	<u>CF</u> Total	CST	0	703	OOCEA
99087 SIS Project	Guide Sign Replacement	Systemwide			Signing	Overview page 27	0	<u>92</u> 92	<u>976</u> 976		928 928	35 35	<u>CF</u> Total	CST	0	2,119	OOCEA
99088 SIS Project	SR 429/Western Expy.	Seidel Rd.	CR 535		Resurfacing	Overview page 27	0	<u>0</u> o	<u>0</u> 0	<u>0</u> 0	11,189 11,189	9,920 9,920	<u>R&R</u> Total	PE/CST	0	21,109	OOCEA
99071 SIS Project	SR 417/GreeneWay	International Dr.	Moss Park Rd.	3.50	Resurfacing	Overview page 27	0	<u>0</u> 0	<u>0</u> 0	21,951 21,951	20,589 20,589	<u>0</u> 0	<u>R&R</u> Total	PE/CST	0	42,540	OOCEA
99072 SIS Project	SR 408	Rouse Rd.	SR 50 (East)	1.30	Resurfacing	Overview page 27	2,994	1,300 1,300	<u>0</u> 0	<u>0</u>	<u>0</u> 0	<u>0</u> 0	<u>R&R</u> Total	PE/CST	0	4,294	OOCEA
99089 SIS Project	SR 408	SR 50 (West)	1-4	8.40	Resurfacing	Overview page 27	0	<u>0</u> 0	<u>0</u> 0		<u>0</u> 0	1,296 1,296	<u>R&R</u> Total	PE	TBD	TBD	OOCEA

April 2014

Orlando-Orange County Expressway Authority

			Project Descrip	tion			Historic			P		4-2017/18 atus and Cos	t		Estimated		
Project	Project Name or			Longth		2030 LRTP	Cost Prior to 2011/12				(\$	000's)	Funding	Project	Future Cost After 2016/17	Total Project Cost	Responsible
Project Number	Designation	From	То	Length (Miles)	Work Description	Reference	(\$000's)	2012/13	2013/14	2014/15	2015/16	2016/17	Sources	Phases	(\$000's)	(\$000's)	Agency
99090	SR 528/Beachline Expy.	SR 436	SR 520	20.30	Resurfacing	Overview		<u>0</u>	<u>0</u>	<u>0</u>	<u>0</u>	2,946	<u>R&R</u>	PE			OOCEA
SIS Project						page 27	0	0	0	0	0	2,946	Total		TBD	TBD	
99091	Miscellaneous Resurfacing	Systemwide			Resurfacing	Overview		<u>0</u>	<u>575</u>	<u>575</u>	<u>0</u>	<u>232</u>	<u>R&R</u>	PE/CST			OOCEA
SIS Project	Projects					page 27	0	0	575	575	0	232	Total		0	1,382	
99058	Miscellaneous Lighting,	Systemwide			Renewal/Replacement Projects	Overview		5,794	2,423	2,135	10,967	1,909	<u>R&R</u>	PE/CST			OOCEA
SIS Project	Fencing, Bridge Repair, Drainage, etc.					page 27	8,664	5,794	2,423	2,135	10,967	1,909	Total		TBD	TBD	
99059	Miscellaneous Landscape	Systemwide			Landscaping	Overview		<u>1,622</u>	<u>1,195</u>	<u>1,115</u>	1,095	1,095	<u>CF</u>	PE/CST			OOCEA
SIS Project	Projects	2,212				page 27	2,249	1,622	1,195	1,115	1,095		Total	. = 7 65 1	TBD	TBD	
99073	Goldenrod Rd.	SR 528/Beachline Expy.	Narcoossee Rd.	2.00	Resurfacing	Overview		0	<u>748</u>	7,104	0	0	<u>NSP</u>	PE/CST			OOCEA
					· ·	page 27	0	0	748	7,104	0	0	Total		0	7,852	

Osceola County

			Project Description	on			Historic			Project Sta		ost		Estimated		
							Cost Prior to			(\$0	000's)			Future Cost After	Total Project	
Project Number	Project Name or Designation	From	То	Length (Miles)	Work Description	2030 LRTP Reference	2013/14 (\$000's)	2013/14	2014/15 2015/16	2016/17	2017/18	Funding Sources	Project Phases	2017/18 (\$000's)	Cost (\$000's)	Responsible Agency
92040	Bass Rd.	US 192	Landfill Entrance	1.41	Reconstruct 2 Lane Roadway	Not in LRTP	357	<u>0</u> 0		0 0	7,860 7,860	<u>LOST</u> Total	ROW/CST	0	8,217	Osceola Co.
92041	Bill Beck Blvd.	Osceola Pkwy.	Kissimmee Charter School	0.80	New 2-Lane Road	Tech. Rep. 3 page 21	638	<u>0</u> 0			<u>0</u> 0	<u>LFS</u> Total	CST	0	8,619	Osceola Co.
92042	Boggy Creek Rd. Phase I	Osceola Pkwy.	Orange/Osceola Co. Line	1.68	Widen to 4 Lanes	Tech. Rep. 3 page 21	3,678	<u>0</u> 0		-1 -	16,180 16,180	<u>LFS</u> Total	ROW/CST	0	19,858	Osceola Co.
92043	Boggy Creek Rd. Phase II	Hilliard Isle Rd.	Osceola Pkwy.	1.40	Widen to 4 Lanes	Tech. Rep. 3 page 21	1,563	<u>0</u> 0			12,082 12,082	<u>LFS</u> Total	ROW/CST	0	13,645	Osceola Co.
92078	Buenaventura Blvd.	Osceola Pkwy.	Buttonwood Dr.	1.40	Widen to 6 Lanes	Tech. Rep. 3 page 21	0	0 <u>0</u> 0	0	0	893 <u>6,107</u> 7,000	GCOF LOST Total	PD&E ROW/CST	0	7,000	Osceola Co.
92070	Canoe Creek Rd.	Old Canoe Creek Rd.	Deer Run Rd.	1.34	Widen to 4 Lanes	Tech. Rep. 3 page 37	11	<u>0</u> 0		0 0	18,674 18,674	<u>LFS</u> Total	PE/ROW/CST	0	18,685	Osceola Co.
92079	Carroll St.	John Young Pkwy.	Michigan St.	1.51	Widen to 4 Lanes	Tech. Rep. 3 page 21	351	900 <u>0</u> 900	<u>0</u>	3,540	0 <u>5,310</u> 5,310	GCOF <u>GCOF</u> Total	PE ROW/CST	0	10,101	Osceola Co.
92077	Goodman Rd.	Sand Mine Rd.	Tri-County Rd.	3.12	2-Lane Paving/Realignment	Tech. Rep. 3 page 21	806	<u>0</u> 0			<u>0</u> 0	<u>LFS</u> Total	ROW/CST	0	25,306	Osceola Co.
92080	Hoagland Blvd.	US 17/92	5th St.	2.61	Widen to 4 Lanes/Realignment	Tech. Rep. 3 page 21	7,704	<u>0</u> 0		47,503 47,503	<u>0</u> 0	<u>LOST</u> Total	ROW/CST	0	55,207	Osceola Co.
92071	Neptune Road Phase II	Partin Settlement Rd.	Old Canoe Creek Rd.	3.49	Widen to 4 Lanes	Tech. Rep. 3 page 37	1,783	<u>0</u> 0	0 0	64,257 64,257	<u>5</u> 0	<u>LFS</u> Total	PE/ROW/CST	0	66,040	Osceola Co.
92072	Neptune Road Phase III	Old Canoe Creek Rd.	US 192/441	0.49	Widen to 4 Lanes	Tech. Rep. 3 page 37	411	<u>0</u> 0		9,082 9,082	<u>0</u> 0	<u>LFS</u> Total	ROW/CST	0	9,493	Osceola Co.
92073	Old Canoe Creek Rd.	Kissimmee Park Rd.	Canoe Creek Rd.	2.23	Widen to 4 Lanes	Tech. Rep. 3 page 37	1,934	<u>0</u> 0		26,939 26,939	<u>0</u> 0	<u>LFS</u> Total	ROW/CST	0	28,873	Osceola Co.

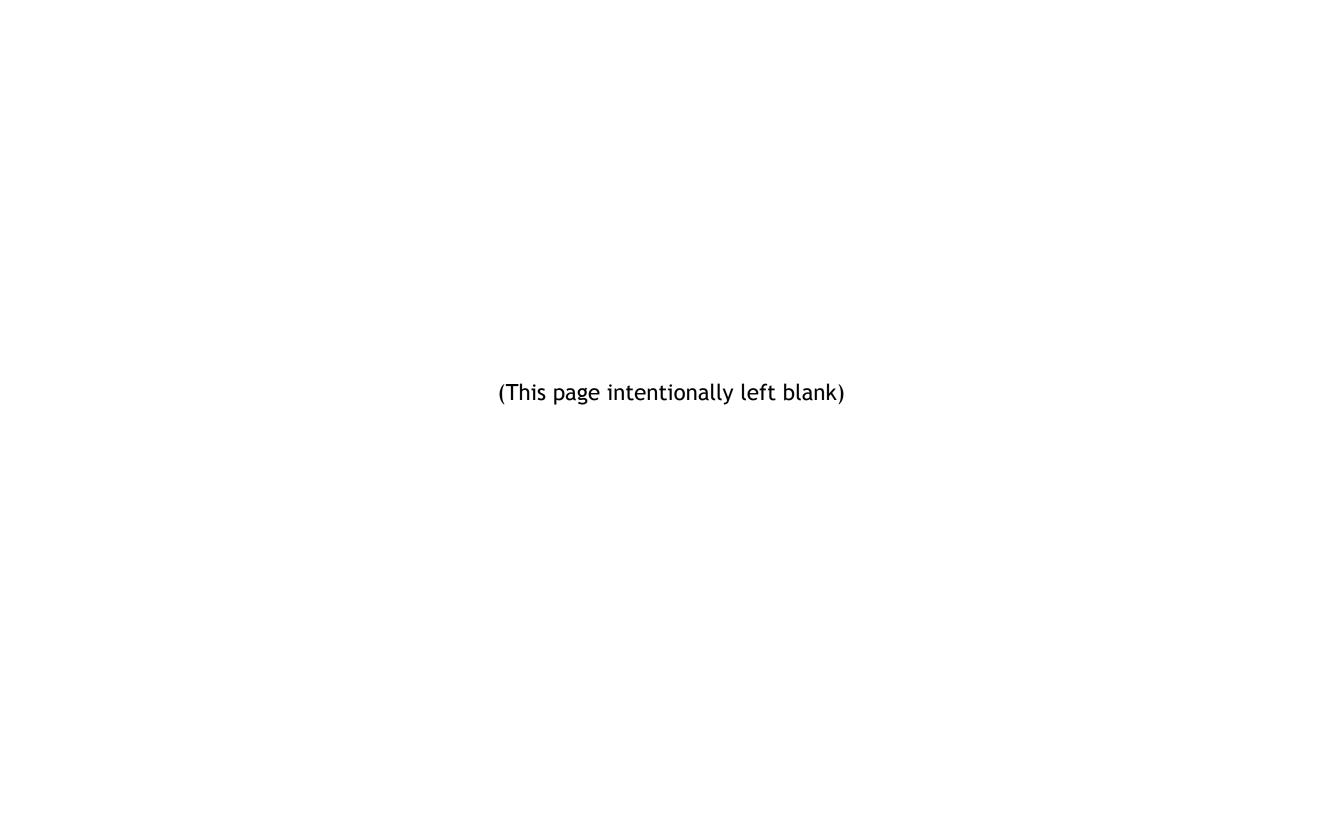
Note: All projects include sidewalks and non-designated bike lanes with the exception of the Goodman Road project.

Osceola County

					Historic			i		4-2017/18 atus and Cos	t		Estimated				
							Cost Prior to				(\$	000's)			Future Cost After	Total Project	
Project	Project Name or			Length		2030 LRTP	2013/14						Funding	Project	2017/18	Cost	Responsible
Number	Designation	From	То	(Miles)	Work Description	Reference	(\$000's)	2013/14	2014/15	2015/16	2016/17	2017/18	Sources	Phases	(\$000's)	(\$000's)	Agency
92085	Osceola Parkway Phase II	Buenaventura Blvd.	Boggy Creek Rd	2.70	Widen to 4 Lanes	Tech. Rep. 3		<u>5,606</u>			0	<u>0</u>	<u>LFS</u>	ROW/CST			Osceola Co.
						page 37	1,850	5,606	10,988	5,831	0	0	Total		0	24,275	
92081	Pleasant Hill Rd.	at US 17/92			Intersection Improvement	Tech. Rep. 5		<u>0</u>	0	<u>0</u>	17,300	0	<u>LFS</u>	PE/ROW/CST			Osceola Co.
						page 46	248	0	0	0	17,300	0	Total		0	17,548	
92082	Poinciana Blvd. Phase IV	Pleasant Hill Rd.	Crescent Lakes Way	5.80	Widen to 4 Lanes	Tech. Rep. 3		<u>0</u>	5,000	<u>0</u>	0	<u>0</u>	LOST	PE			Osceola Co.
						page 21	0	0	5,000	0	0	0	Total		0	5,000	
92064	Shady Ln.	Partin Settlement Rd.	US 192	0.55	Widen to 5 Lanes	Tech. Rep. 3		0	0	300	0	0	LFS	PE			Osceola Co.
						page 21		<u>0</u>	<u>0</u>	<u>0</u>	<u>0</u>	<u>14,756</u>	<u>LFS</u>	ROW/CST			
							631	0	0	300	0	14,756	Total		0	15,687	
92075	Simpson Rd.	US 192/441	Florida's Turnpike	0.43	Widen to 4 Lanes	Tech. Rep. 3		<u>0</u>	<u>0</u>	<u>0</u>	0	8,259	<u>LFS</u>	ROW/CST			Osceola Co.
						page 37	1,203	0	0	0	0	8,259	Total		0	9,462	
92033	Sinclair Rd.	Goodman Rd.	Tradition Blvd.	1.40	New 4-Lane Road	Tech. Rep. 3		<u>0</u>	<u>0</u>	<u>0</u>	2,300	<u>0</u>	<u>LFS</u>	ROW/CST			Osceola Co.
						page 37	801	0	0	0	2,300	0	Total		0	3,101	
92067	Southport Connector	Cypress Pkwy.	Canoe Creek Rd.	13.00	New 4-Lane Limited Access	Tech. Rep. 3		<u>0</u>	<u>0</u>	1,800	0	3,500	LOST	PD&E/PE			Osceola Co.
					Roadway	page 28	505	0	0	1,800	0	3,500	Total		TBD	TBD	

			Project Descripti	on			Historic				2013/1 Project Sta	4-2017/18 atus and C			Estimated		
Project Number	Project Name or Designation	From	То	Length (Miles)	Work Description	2030 LRTP Reference	Cost Prior to 2013/14 (\$000's)	2013/14	2014/15	2015/16	, ,	2017/18	Funding Sources	Project Phases	Future Cost After 2017/18 (\$000's)	Total Project Cost (\$000's)	Responsible Agency
77003	Dean Rd.	Orange/Seminole Co. Line	SR 426	1.10	Widen to 4 Lanes ⊕	Tech. Rep. 3 page 25	5,205	6,260 6,260	<u>0</u> 0	<u>0</u> 0	<u>0</u> 0	<u>0</u> 0	OCST Total	CST	0	11,465	Seminole Co.
77005	Wymore Rd.	Orange/Seminole Co. Line	SR 436	1.30	Widen to 4 Lanes ⊕	Not in LRTP	3,131	<u>0</u> 0	8,351 8,351	<u>0</u> 0	<u>0</u> 0	<u>0</u> 0	LOGT/RIF/OCST Total	CST	0	11,482	Seminole Co.
77006	New Oxford Rd.	SR 436	US 17/92	1.00	Widen to 4 Lanes & Roadway Extension ⊕	Not in LRTP	1,000	6,200 <u>0</u> 6,200	0 4,500 4,500	0 <u>0</u> 0	0 <u>0</u> 0	0 <u>0</u> 0	OCST <u>OCST</u> Total	ROW CST	0	11,700	Seminole Co.
77007	SR 46A/W. 25th St.	W of Club Rd.	E of Hartwell Ave.		Safety/Stormwater Improvements/ Widen Road/Add Turn Lanes/ Curb & Gutter	Tech. Rep. 5 page 46	1,560	650 <u>0</u> 650	0 <u>864</u> 864	0 <u>0</u> 0	0 <u>0</u> 0	0 <u>0</u> 0	OCST <u>LAP/OCST</u> Total	ROW CST	0	3,074	Seminole Co.
77008	CR 419	at Lockwood Blvd.			Intersection Improvements	Tech. Rep. 5 page 46	125	290 290	<u>0</u> 0	<u>0</u> 0	<u>0</u> 0	<u>0</u> 0	OCST Total	CST	0	415	Seminole Co.
77009	CR 46A	Orange Blvd.	Rinehart Rd.	1.00	Widen to 6 Lanes ⊕	Tech. Rep. 3 page 25	0	1,270 1,270	<u>0</u> 0	<u>0</u> 0	<u>0</u> 0	<u>0</u> 0	<u>RIF</u> Total	PE	TBD	TBD	Seminole Co.

 $[\]ensuremath{\Phi}$ Project includes bicycle lanes and sidewalk facilities.



Section VI

MetroPlan Orlando Transportation Improvement Program Aviation Projects

Greater Orlando Aviation Authority

FDOT Financial Management Number	Airport/Responsible Agency	Project Description	2030 LRTP Reference	Historic Cost Prior to 2013/14 (\$000's)	2013/14		2013/14 ject Status 2015/16		000s)	Funding Sources	Estimated Future Cost After 2017/18 (\$000's)	Total Project Cost (\$000's)	Consistent with Airport Master Plans?
4183181	Orlando International Airport/	Interim Widening of South Access Rd.	Overview		0	7,515	0	0	0	DIS			Yes
SIS Project	Greater Orlando Aviation Authority		page 65		0	1,678	0	0	0	DPTO			
				0	<u>0</u> 0	3,064 12,257	<u>0</u>	0 0	<u>0</u> 0	<u>LF</u> Total	0	12,257	
4298821	Orlando International Airport/	Runway 18R/36L Rehabilitation	Overview		1,240	0	0	0	0	DDR			Yes
SIS Project	Greater Orlando Aviation Authority		page 65		198	0	0	0	0	DPTO			
					8,625	0	0	0	0	FAA			
				703	<u>1,437</u> 11,500	<u>0</u> 0	<u>0</u> 0	0 0	<u>0</u> 0	<u>LF</u> Total	0	12,203	
4312011	Orlando International Airport/	Dowden Rd. Extension	Overview		0	0	0	0	15,000	GMR			Yes
SIS Project	Greater Orlando Aviation Authority		page 65		<u>0</u>	<u>0</u>	<u>0</u>	0	<u>15,000</u>	<u>LF</u>			
				0	0	0	0	0	30,000	Total	0	30,000	
4315871	Orlando Executive Airport/	Aviation Preservation Project	Overview		385	454	158			DDR			Yes
	Greater Orlando Aviation Authority		page 65		2	251	790	845		DPTO			
				470	<u>386</u> 773	<u>706</u> 1,411	948 1,896	903 1, 807		<u>LF</u> Total	0	8,357	
				470			·	,			Ů	0,337	
4315881 SIS Project	Orlando International Airport/ Greater Orlando Aviation Authority	Terminal Improvements	Overview		1,860 26	1,515 766	2,344	2,163	2,115 0	DDR DPTO			Yes
SIS Project	Greater Ortalido Aviation Authority		page 65		18	766	0	0	0	DPTO			
					1,878	<u>2,281</u>	2,344	<u>2,163</u>	·	<u>LF</u>			
				90	· · · · · · · · · · · · · · · · · · ·	4,562		4,326		Total	0	21,678	
4315891	Orlando International Airport/	Security Improvements	Overview		500	0	0	500	500	DDR			Yes
SIS Project	Greater Orlando Aviation Authority		page 65		5	500	500	0	0	DPTO			
				100	<u>500</u> 1, 005	<u>500</u> 1,000	500 1,000	500 1,000		<u>LF</u> Total		5,105	
				100	1,005	1,000	1,000	1,000	1,000	TOLAL		5,105	

VI-2 April 2014

Greater Orlando Aviation Authority

FDOT Financial Management Number	Airport/Responsible Agency	Project Description	2030 LRTP Reference	Historic Cost Prior to 2013/14 (\$000's)	2013/14		ject Status	<u> </u>	000s)	Funding Sources	Estimated Future Cost After 2017/18 (\$000's)	Total Project Cost (\$000's)	Consistent with Airport Master Plans?
4315971 SIS Project	Orlando International Airport/ Greater Orlando Aviation Authority	Baggage Inspection System Pods C & D	Overview page 65	20,102	5,600 <u>5,600</u> 11,200	5,800 <u>5,800</u> 11,600	<u>6,000</u>	5,800 <u>5,800</u> 11,600	5,850 <u>5,850</u> 11,700	DDR <u>LF</u> Total	0	78,202	Yes
4328201 SIS Project	Orlando International Airport/ Greater Orlando Aviation Authority	Aviation Safety Project	Overview page 65	1,252	<u>14</u> 14	<u>0</u> 0	<u>0</u> 0	<u>0</u> 0	<u>0</u> 0	DPTO Total	0	1,266	Yes
4336201 SIS Project	Orlando International Airport/ Greater Orlando Aviation Authority	FAA Airfield Improvements	Overview page 65	0	1,853 0 <u>1,852</u> 3,705	2,923 177 <u>3,100</u> 6,200	0 <u>3,200</u>	3,000 0 <u>3,000</u> 6,000	0 <u>3,000</u>	DDR DPTO <u>LF</u> Total	0	28,305	Yes

Kissimmee Gateway Airport

FDOT Financial				Historic Cost Prior to		Pro	2013/14 ject Status	4-2017/18 s & Cost (\$	000s)		Estimated Future Cost After	Total Project	Consistent with
Management Number	Airport/Responsible Agency	Project Description	2030 LRTP Reference	2013/14 (\$000's)	2013/14	2014/15	2015/16	2016/17	2017/18	Funding Sources	2017/18 (\$000's)	Cost (\$000's)	Airport Master Plans?
4184871 SIS Project	Kissimmee Gateway Airport/ City of Kissimmee	Rehab Runway 6-24	Overview page 65	0	2,520 140 <u>140</u> 2,800	0 0 <u>0</u> 0	0 <u>0</u>	0 0 <u>0</u> 0	0 0 <u>0</u> 0	FAA DPTO <u>LF</u> Total	0	2,800	Yes
4184881 SIS Project	Kissimmee Gateway Airport/ City of Kissimmee	Reconfigure Vault Control for Air Traffic Control Tower	Overview page 65	0	240① 60① 300	0 <u>0</u> 0	<u>0</u>	0 <u>0</u> 0	0 <u>0</u> 0	DPTO <u>LF</u> Total	0	300	Yes
4184911 SIS Project	Kissimmee Gateway Airport/ City of Kissimmee	Aviation Safety Project	Overview page 65	0	0 470 <u>470</u> 940	0 784 <u>784</u> 1,568	852 <u>938</u>	252 395 <u>646</u> 1,293	1,100 <u>1,100</u>	DDR DPTO <u>LF</u> Total	0	7,877	Yes
4315561 SIS Project	Kissimmee Gateway Airport/ City of Kissimmee	Extend Runway 6 & Taxiway B Design	Overview page 65	0	0 <u>0</u> 0	0 <u>0</u> 0	0 <u>0</u> 0	400 400 800	0 <u>0</u> 0	DDR <u>LF</u> Total	0	800	Yes
4315571 SIS Project	Kissimmee Gateway Airport/ City of Kissimmee	Rehab Taxiways C & A Construction	Overview page 65	0	0 0 <u>0</u> 0	0 0 <u>0</u> 0	3,600 200 <u>200</u> 4,000	0 0 <u>0</u> 0	0 0 <u>0</u> 0	FAA DPTO <u>LF</u> Total	0	4,000	Yes
4315581 SIS Project	Kissimmee Gateway Airport/ City of Kissimmee	Rehab Taxiways C & A Design	Overview page 65	0	0 <u>0</u> 0	120 <u>30</u> 150	<u>0</u>	0 <u>0</u> 0	0 <u>0</u> 0	DPTO <u>LF</u> Total	0	150	Yes

① These funds are shown as programmed in FDOT's Five Year Work Program. The Kissimmee Gateway Airport's Joint Automated Capital Improvement Program (JACIP) shows that project #4184881 is being deleted as a separate project, since it will be included in the construction of a control tower and potentially be funded 90% FAA AIP funding.

Kissimmee Gateway Airport

FDOT Financial				Historic Cost Prior to		Pro	2013/14 ject Status	4-2017/18 s & Cost (\$	000s)		Estimated Future Cost After	Total Project	Consistent with
Management Number	Airport/Responsible Agency	Project Description	2030 LRTP Reference	2013/14 (\$000's)	2013/14	2014/15	2015/16	2016/17	2017/18	Funding Sources	2017/18 (\$000's)	Cost (\$000's)	Airport Master Plans?
Candidate KGA - 52 SIS Project	Kissimmee Gateway Airport/ City of Kissimmee	Reconstruct Taxiway B & Construct Taxiway B Apron - Construction	Overview page 65	0	855 23 <u>23</u> 901	0 0 <u>0</u> 0	0 <u>0</u>	0 0 <u>0</u> 0	0 0 <u>0</u> 0	FAA FDOT <u>LF</u> Total	0	901	Yes
Candidate KGA - 1 SIS Project	Kissimmee Gateway Airport/ City of Kissimmee	Entry Road Beautification	Overview page 65	0	<u>10</u> 10	10 10			<u>0</u> 0	<u>LF</u> Total	0	40	Yes
Candidate KGA - 5 SIS Project	Kissimmee Gateway Airport/ City of Kissimmee	Marathon Flight School Obstruction Removal	Overview page 65	0	570 15 <u>15</u> 600	0 <u>0</u>	0 <u>0</u>	0 0 <u>0</u> 0	0 0 <u>0</u> 0	FAA FDOT <u>LF</u> Total	0	600	Yes
Candidate KGA - 7 SIS Project	Kissimmee Gateway Airport/ City of Kissimmee	Taxiway D Capacity Enhancements Hold Apron - Design	Overview page 65	0	80 <u>20</u> 100	<u>0</u>	<u>0</u>	0 <u>0</u> 0	0 <u>0</u> 0	FDOT <u>LF</u> Total	0	100	Yes
Candidate KGA - 37 SIS Project	Kissimmee Gateway Airport/ City of Kissimmee	Clearspan Hangar Auto Access & Parking	Overview page 65	0	75 <u>75</u> 1 50	<u>0</u>	<u>0</u>	0 <u>0</u> 0	0 <u>0</u> 0	FDOT <u>LF</u> Total	0	150	Yes
Candidate KGA - 38 SIS Project	Kissimmee Gateway Airport/ City of Kissimmee	Connector Taxiways D-1, A-5, I & North Ramps - Construction	Overview page 65	0	1,995 53 <u>53</u> 2,101	0 0 <u>0</u> 0	0 <u>0</u>	0 0 <u>0</u> 0	0 0 <u>0</u> 0	FAA FDOT <u>LF</u> Total	0	2,101	Yes

① Projects shown as "Candidate" are not currently programmed in FDOT's Five Year Work Program, but are included in the Kissimmee Gateway Airport's Joint Automated Capital Improvement Program (JACIP).

Kissimmee Gateway Airport

FDOT Financial Management			2030 LRTP	Historic Cost Prior to 2013/14		Pro		4-2017/18 s & Cost (\$000s)	Funding	Estimated Future Cost After 2017/18	Total Project Cost	Consistent with Airport
Number	Airport/Responsible Agency	Project Description	Reference	(\$000's)	2013/14	2014/15	2015/16	2016/17 2017/18	_	(\$000's)	(\$000's)	Master Plans?
Candidate	Kissimmee Gateway Airport/	Rehab Edge Lighting & Signage for	Overview		616	0	0	0 0	FAA			Yes
KGA - 39	City of Kissimmee	Runway 15-33 - Construction	page 65		16	0	0	0 0	FDOT			
SIS Project				_	<u>16</u>	<u>0</u>	0	0 0	<u>LF</u>			
				0	648	0	0	0 0	Total	0	648	
Candidate	Kissimmee Gateway Airport/	Airfield Maintenance Equipment	Overview		<u>132</u>	0	0	<u>0</u> <u>0</u>	<u>LF</u>			Yes
KGA - 40	City of Kissimmee		page 65	0	132	0	0	0 0	Total	0	132	
SIS Project												
Candidate	Kissimmee Gateway Airport/	Taxiway D Capacity Enhancements	Overview		0	380	0	0 0	FAA			Yes
KGA - 41	City of Kissimmee	Hold Apron - Construction	page 65		0	10	0	0 0	FDOT			
SIS Project					<u>0</u>	<u>10</u>		<u>o</u> <u>o</u>	<u>LF</u>			
				0	0	400	0	0 0	Total	0	400	
Candidate	Kissimmee Gateway Airport/	Construct Executive Clearspan	Overview		0	650	0	0 0	FDOT			Yes
KGA - 8	City of Kissimmee	Hangar - TBD	page 65		<u>0</u>	<u>650</u>		<u>o</u> <u>o</u>	<u>LF</u>			
SIS Project				0	0	1,300	0	0 0	Total	0	1,300	
Candidate	Kissimmee Gateway Airport/	Rehab Runway 6/24 & MIRLS	Overview		0	1,995	0	0 0	FAA			Yes
KGA - 42	City of Kissimmee	Construction	page 65		0	53	0	0 0	FDOT			
SIS Project					<u>0</u>	<u>53</u>		<u>0</u> <u>0</u>	<u>LF</u>			
				0	0	2,101	0	0 0	Total	0	2,101	
Candidate	Kissimmee Gateway Airport/	Rehab Terminal Building	Overview		0	240	0	0 0	FAA			Yes
KGA - 43	City of Kissimmee		page 65		<u>0</u>	<u>60</u>	0	<u>0</u> <u>0</u>	<u>LF</u>			
SIS Project				0	0	300	0	0 0	Total	0	300	

Kissimmee Gateway Airport

FDOT Financial				Historic Cost Prior to		Pro	2013/14 ject Status	4-2017/18 s & Cost (\$	000s)		Estimated Future Cost After	Total Project	Consistent with
Management Number	Airport/Responsible Agency	Project Description	2030 LRTP Reference	2013/14 (\$000's)	2013/14	2014/15	2015/16	2016/17	2017/18	Funding Sources	2017/18 (\$000's)	Cost (\$000's)	Airport Master Plans?
Candidate KGA - 44 SIS Project	Kissimmee Gateway Airport/ City of Kissimmee	Rehab Edge Lighting & Signage for Runway 15/33 - Design	Overview page 65	0	0 <u>0</u> 0	120 <u>30</u> 150	<u>0</u>	0 <u>0</u> 0	0 <u>0</u> 0	FDOT <u>LF</u> Total	0	150	Yes
Candidate KGA - 45 SIS Project	Kissimmee Gateway Airport/ City of Kissimmee	Rehab Existing Pavement	Overview page 65	0	0 0 <u>0</u> 0	285 8 <u>8</u> 301	0 0 <u>0</u> 0	0 0 <u>0</u> 0	0 0 <u>0</u> 0	FAA FDOT <u>LF</u> Total	0	301	Yes
Candidate KGA - 46 SIS Project	Kissimmee Gateway Airport/ City of Kissimmee	Rehab Pavement & Lighting for Runway 6/24 - Design	Overview page 65	0	0 <u>0</u> 0	120 <u>30</u> 150	<u>0</u>	0 <u>0</u> 0	0 <u>0</u> 0	FDOT <u>LF</u> Total	0	150	Yes
Candidate KGA - 18 SIS Project	Kissimmee Gateway Airport/ City of Kissimmee	Rehab Taxiways C and A from Runway 15 - Construction	Overview page 65	0	0 0 <u>0</u> 0	0 0 <u>0</u> 0	100 <u>100</u>	0 0 <u>0</u> 0	0 0 <u>0</u> 0	FAA FDOT <u>LF</u> Total	0	301	Yes
Candidate KGA - 47 SIS Project	Kissimmee Gateway Airport/ City of Kissimmee	Heliport - Design	Overview page 65	0	0 <u>0</u> 0	0 <u>0</u> 0	4	0 <u>0</u> 0	0 <u>0</u> 0	FDOT <u>LF</u> Total	0	21	Yes
Candidate KGA - 48 SIS Project	Kissimmee Gateway Airport/ City of Kissimmee	Rehab Edge Lighting & Signage for Runway 15/33 - Construction	Overview page 65	0	0 0 <u>0</u> 0	0 0 <u>0</u> 0	618 16 <u>16</u> 650		0 0 <u>0</u> 0	FAA FDOT <u>LF</u> Total	0	650	Yes

Kissimmee Gateway Airport

FDOT Financial Management Number	Airport/Responsible Agency	Project Description	2030 LRTP Reference	Historic Cost Prior to 2013/14 (\$000's)	2013/14		ject Status	4-2017/18 s & Cost (\$ 2016/17	000s)	Funding Sources	Estimated Future Cost After 2017/18 (\$000's)	Total Project Cost (\$000's)	Consistent with Airport Master Plans?
Candidate	Kissimmee Gateway Airport/	Rehab Pavement & Lighting for	Overview		0	0	0	1,995	0	FAA			Yes
KGA - 49	City of Kissimmee	Runway 6/24 - Construction	page 65		0	0	0	53	0	FDOT			
SIS Project					<u>0</u>	<u>0</u>	<u>0</u>	<u>53</u>	<u>0</u>	<u>LF</u>			
				0	0	0	0	2,101	0	Total	0	2,101	
Candidate	Kissimmee Gateway Airport/	Airport Master Plan Update	Overview		0	0	0	238	0	FAA			Yes
KGA - 50	City of Kissimmee	(AMP MP2)	page 65		0	0	0	6	0	FDOT			
SIS Project					<u>0</u>	<u>0</u>	<u>0</u>	<u>6</u>	<u>0</u>	<u>LF</u>			
				0	0	0	0	250	0	Total	0	250	
Candidate	Kissimmee Gateway Airport/	Heliport - Construction	Overview		0	0	0	131	0	FAA			Yes
KGA - 51	City of Kissimmee		page 65		<u>0</u>	<u>0</u>	<u>0</u>	<u>3</u>	<u>0</u>	<u>FDOT</u>			
SIS Project				0	0	0	0	134	0	Total	0	134	

Orlando Sanford International Airport

FDOT Financial				Historic Cost Prior to		Pro		4-2017/18 s & Cost (\$	000s)		Estimated Future Cost After	Total Project	Consistent with
Management Number	Airport/Responsible Agency	Project Description	2030 LRTP Reference	2013/14 (\$000's)	2013/14	2014/15	2015/16	2016/17	2017/18	Funding Sources	2017/18 (\$000's)	Cost (\$000's)	Airport Master Plans?
4052011	Orlando Sanford International Airport/	Design & Construct Taxiway Alpha	Overview		5,850	0	0	0	0	FAA			Yes
SIS Project	Sanford Airport Authority	Phase 2 between Taxiway A3 &	page 65		325	0	0	0	0	DPTO			
		Runway 18-36			<u>325</u>	<u>0</u>	0	0	<u>0</u>	<u>LF</u> .			
				0	6,500	0	0	0	0	Total	0	6,500	
4098071	Orlando Sanford International Airport/	Expand Terminal Building	Overview		0	1,000	1,000	0	0	DDR			Yes
SIS Project	Sanford Airport Authority		page 65		<u>0</u>	<u>1,000</u>	<u>1,000</u>	<u>0</u>	<u>0</u>	<u>LF</u>			
				0	0	2,000	2,000	0	0	Total	0	4,000	
4098081	Orlando Sanford International Airport/	Construct Parking Garage (Phase 2)	Overview		850 ①	1,811①	1,801①	912 ①	1,800®	DDR			Yes
SIS Project	Sanford Airport Authority		page 65		<u>966@</u>	<u>1,811@</u>	<u>1,801@</u>	<u>912@</u>		<u>LF</u>			
				0	1,816	3,622	3,602	1,824	3,600	Total	0	14,464	
4144531	Orlando Sanford International Airport/	Construct Taxiway F	Overview		0	0	0	5,000	0	FAA			Yes
SIS Project	Sanford Airport Authority		page 65		0	0	0	300	0	DDR			
					<u>0</u>	<u>0</u>	<u>0</u>	<u>300</u>	<u>0</u>	<u>LF</u>			
				0	0	0	0	5,600	0	Total	0	5,600	
4144541	Orlando Sanford International Airport/	Taxiway Improvements	Overview		5,850	0	0	0	0	FAA			Yes
SIS Project	Sanford Airport Authority		page 65		325	0	0	0	0	DPTO			
					<u>325</u>	<u>0</u>	0	0	<u>0</u>	<u>LF</u>			
				0	6,500	0	0	0	0	Total	0	6,500	
4315981	Orlando Sanford International Airport/	Construct Taxiway T	Overview		0	0	0	5,500	0	FAA			Yes
SIS Project	Sanford Airport Authority		page 65		0	0	0	310	0	DDR			
					<u>0</u>	<u>0</u>	0	<u>310</u>	<u>0</u>	<u>LF</u>			
				0	0	0	0	6,120	0	Total	0	6,120	

① These funds are shown as programmed in FDOT's Five Year Work Program for project #4098081. The Sanford Airport Authority's Joint Automated Capital Improvement Program (JACIP) shows \$7,000,000 each in state and local funds allocated in FY 2016/17.

Orlando Sanford International Airport

FDOT Financial				Historic Cost Prior to		Pro	2013/14 ject Status	4-2017/18 s & Cost (\$		Estimated Future Cost After	Total Project	Consistent with	
Management Number	Airport/Responsible Agency	Project Description	2030 LRTP Reference	2013/14 (\$000's)	2013/14	2014/15	2015/16	2016/17	2017/18	Funding Sources	2017/18 (\$000's)	Cost (\$000's)	Airport Master Plans?
4315991 SIS Project	Orlando Sanford International Airport/ Sanford Airport Authority	Rehab West Ramp & Apron	Overview page 65		5,850 325 <u>325</u>	0 0 <u>0</u>	0 <u>0</u>	0 0 <u>0</u>	0 0 <u>0</u>	FAA DDR <u>LF</u>			Yes
				0	6,500		_	0	0	Total	0	6,500	
4316001 SIS Project	Orlando Sanford International Airport/ Sanford Airport Authority	Discretionary Capacity Airport Improvement Project	Overview page 65		715 96 <u>811</u>	100 57 <u>157</u>	50	0	1,133 0 <u>1,133</u>	DDR DPTO <u>LF</u>			Yes
				790	1,622		284	2,258	2,266	Total	0	7,534	
4332781 SIS Project	Orlando Sanford International Airport/ Sanford Airport Authority	Extend Runway 18-36 - Construction	Overview page 65		0 <u>0</u>	0 <u>0</u>	0 <u>0</u>	0 <u>0</u>	4,400① 4,400①	GMR <u>LF</u>			Yes
				0	0	0	0	0	8,800	Total	0	8,800	
Candidate@ SIS Project OSIA - 58	Orlando Sanford International Airport/ Sanford Airport Authority	Construct (2) 20,000-Gallon Fuel Storage Tanks, Dispensing Devices & Back-up Generator	Overview page 65	0	135 <u>135</u> 270	<u>0</u>	<u>0</u>	0 <u>0</u> 0	0 <u>0</u> 0	FDOT <u>LF</u> Total	0	270	Yes
Candidate SIS Project OSIA - 20	Orlando Sanford International Airport/ Sanford Airport Authority	Design & Construct Law Enforcement Firearms Training Facility	Overview page 65	0	1,050 <u>1,050</u> 2,100	0 <u>0</u> 0	<u>0</u>	0 <u>0</u> 0	0 <u>0</u> 0	FDOT <u>LF</u> Total	0	2,100	Yes
Candidate SIS Project OSIA - 33	Orlando Sanford International Airport/ Sanford Airport Authority	TSA Passenger Screening Information Display System	Overview page 65	0	<u>8</u>	<u>0</u> 0	<u>0</u> 0	<u>0</u> 0	<u>0</u> 0	<u>FDOT</u> Total	0	8	Yes

① These funds are shown as programmed in FDOT's Five Year Work Program for project #4332781. The Sanford Airport Authority's Joint Automated Capital Improvement Program (JACIP) shows \$8,000,000 in FAA funds and \$400,000 each in state and local funds allocated in FY 2016/17.

² Projects shown as "Candidate" are not currently programmed in FDOT's Five Year Work Program, but are included in the Sanford Airport Authority's Joint Automated Capital Improvement Program (JACIP).

Orlando Sanford International Airport

FDOT Financial Management Number	Airport/Responsible Agency	Project Description	2030 LRTP Reference	Historic Cost Prior to 2013/14 (\$000's)			ject Statu	4-2017/18 s & Cost (\$0 2016/17	·	Funding Sources	Estimated Future Cost After 2017/18 (\$000's)	Total Project Cost (\$000's)	Consistent with Airport Master Plans?
Candidate SIS Project OSIA - 9	Orlando Sanford International Airport/ Sanford Airport Authority	Improve Airport Entrance near Airport Blvd. & Mellonville Ave.	Overview page 65	0	300 300	<u>0</u> 0	<u>0</u> 0	<u>0</u> o	<u>0</u> 0	<u>LF</u> Total	0	300	Yes
Candidate SIS Project OSIA - 43	Orlando Sanford International Airport/ Sanford Airport Authority	Install Artificial Turf on SFB Primary Air Carrier Runway to Minimize Wildlife Intrusion	Overview page 65	0	3,000 407 <u>80</u> 3,487	3,000 80 <u>80</u> 3,160	80 <u>80</u>	3,000 80 <u>80</u> 3,160	0 0 <u>0</u> 0	FAA FDOT <u>LF</u> Total	0	12,967	Yes
Candidate SIS Project OSIA - 30	Orlando Sanford International Airport/ Sanford Airport Authority	Replace Terminal Building Passenger Loading Bridges	Overview page 65	0	1,300 1,300	1,300 1,300	. —		1,300 1,300	<u>LF</u> Total	0	6,500	Yes
Candidate SIS Project OSIA - 46	Orlando Sanford International Airport/ Sanford Airport Authority	Replace Airfield Incandescent Lighting with LED Illumination	Overview page 65	0	1,400 0 <u>78</u> 1,478	0 78 <u>78</u> 156	0	0 0 <u>0</u> 0	0 0 <u>0</u> 0	FAA FDOT <u>LF</u> Total	0	1,634	Yes
Candidate SIS Project OSIA - 59	Orlando Sanford International Airport/ Sanford Airport Authority	Widen Airport Blvd. from Red Cleveland Blvd. to Mellonville Ave.	Overview page 65	0	2,878 2,878 5,756	0 <u>0</u> 0	0 <u>0</u> 0	0 <u>0</u> 0	0 <u>0</u> 0	FDOT <u>LF</u> Total	0	5,756	Yes
Candidate SIS Project OSIA - 42	Orlando Sanford International Airport/ Sanford Airport Authority	Rehab Southwest Ramp & Apron (Phase 2)	Overview page 65	0	7,000 389 <u>389</u> 7,778	0 0 <u>0</u> 0	0 0 <u>0</u> 0	0 0 <u>0</u> 0	0 0 <u>0</u> 0	FAA FDOT <u>LF</u> Total	0	7,778	Yes
Candidate SIS Project OSIA - 60	Orlando Sanford International Airport/ Sanford Airport Authority	Purchase Ramp Sweeper Truck	Overview page 65	0	120 <u>120</u> 240	0 <u>0</u> 0	0 <u>0</u> 0	0 <u>0</u> 0	0 <u>0</u> 0	FDOT <u>LF</u> Total	0	240	Yes

Orlando Sanford International Airport

FDOT Financial				Historic Cost Prior to		Pro	2013/14 ject Status	4-2017/18 s & Cost (\$	000s)		Estimated Future Cost After	Total Project	Consistent with
Management Number	Airport/Responsible Agency	Project Description	2030 LRTP Reference	2013/14 (\$000's)	2013/14	2014/15	2015/16	2016/17	2017/18	Funding Sources	2017/18 (\$000's)	Cost (\$000's)	Airport Master Plans?
Candidate	Orlando Sanford International Airport/	Construct Apron & Ramp in Northside	Overview		0	2,875	0	0	0	FAA			Yes
SIS Project	Sanford Airport Authority	Aviation Complex (Phase 2)	page 65		0	160	0	0	0	FDOT			
OSIA - 68®					<u>0</u>	<u>160</u>	<u>0</u>	<u>0</u>	<u>0</u>	<u>LF</u>			
				0	0	3,195	0	0	0	Total	0	3,195	
Candidate	Orlando Sanford International Airport/	Design/Construct Large Commercial	Overview		0	3,500	0	0	0	FDOT			Yes
SIS Project	Sanford Airport Authority	Maintenance Hanger/Reservation	page 65		<u>0</u>	<u>3,500</u>	<u>0</u>	<u>0</u>	<u>0</u>	<u>LF</u>			
OSIA - 63		Center		0	0	7,000	0	0	0	Total	0	7,000	
Candidate	Orlando Sanford International Airport/	Design & Construct Chemical Storage/	Overview		0	500	0	0	0	FDOT			Yes
SIS Project	Sanford Airport Authority	Equipment Maintenance Building	page 65		<u>0</u>	<u>500</u>	<u>0</u>	<u>0</u>	<u>0</u>	<u>LF</u>			
OSIA - 11				0	0	1,000	0	0	0	Total	0	1,000	
Candidate	Orlando Sanford International Airport/	Construct Access Road for Northside	Overview		0	630	0	0	0	FAA			Yes
SIS Project	Sanford Airport Authority	Aviation Complex (Phase 1)	page 65		0	35		0	0	FDOT			
OSIA - 12					<u>0</u>	<u>35</u>		<u>0</u>	<u>0</u>	<u>LF</u>			
				0	0	700	0	0	0	Total	0	700	
Candidate	Orlando Sanford International Airport/	Construct New Airfield Electrial Vault	Overview		0	1,425	0	0	0	FAA			Yes
SIS Project	Sanford Airport Authority		page 65		0	38	0	0	0	FDOT			
OSIA - 51					<u>0</u>	<u>38</u>	<u>0</u>	<u>0</u>	<u>0</u>	<u>LF</u>			
				0	0	1,501	0	0	0	Total	0	1,501	
Candidate	Orlando Sanford International Airport/	Extend Computerized Access Control	Overview		0	1,400	0	0	0	FAA			Yes
SIS Project	Sanford Airport Authority	System to Remainder of Fenced	page 65		0	80	0	0	0	FDOT			
OSIA - 4		Perimeter			<u>0</u>	<u>80</u>	<u>0</u>	<u>0</u>	0	<u>LF</u>			
				0	0	1,560	0	0	0	Total	0	1,560	

① The OSIA - 68 project had the Financial Management number of 4208461 in the Five Year Work Program and TIP in previous years. However, this project is not funded in the FY 2013/14-2017/18 Five Year Work Program and TIP and is therefore shown as an unfunded candidate project.

Orlando Sanford International Airport

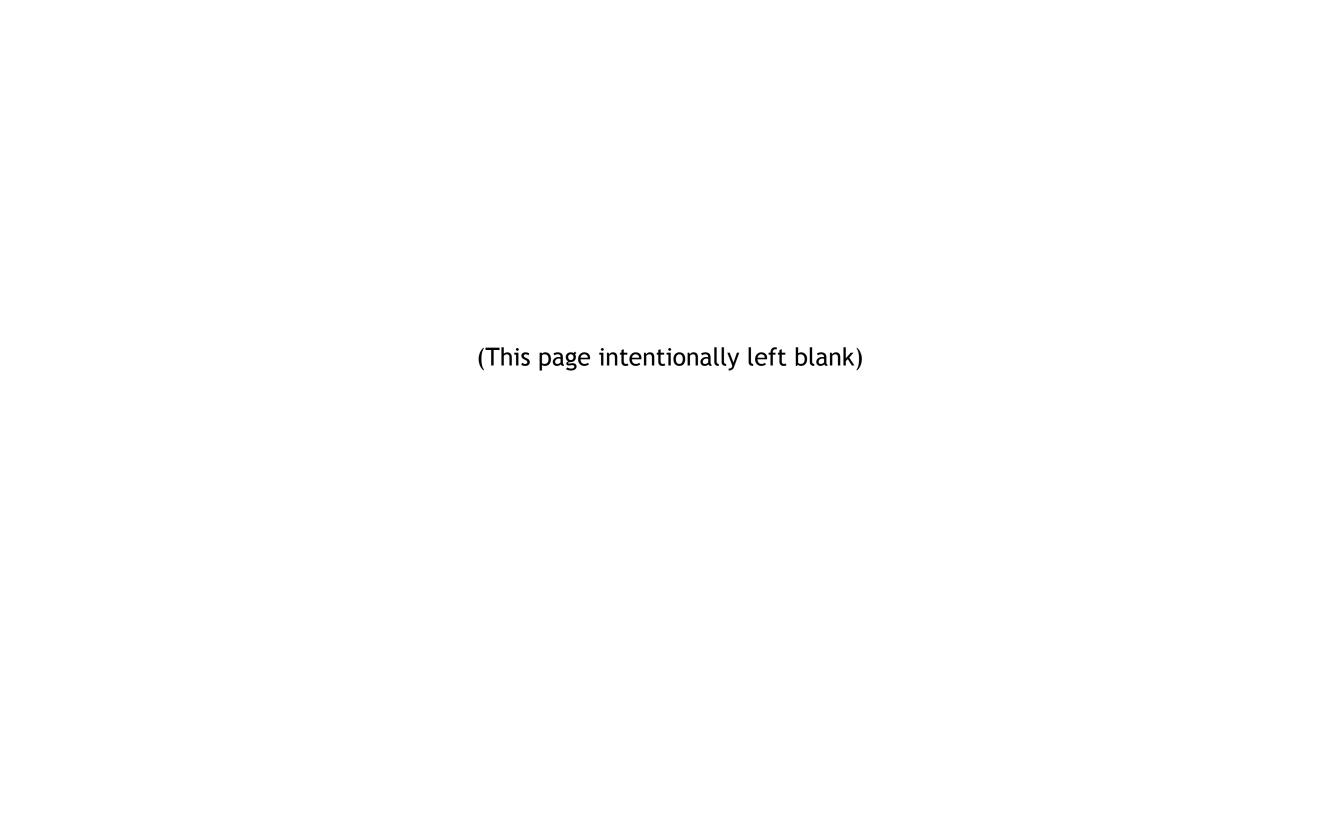
FDOT Financial				Historic Cost Prior to		Pro	2013/14 ject Status	4-2017/18 s & Cost (\$	Estimated Future Cost After	Total Project	Consistent with		
Management Number	Airport/Responsible Agency	Project Description	2030 LRTP Reference	2013/14 (\$000's)	2013/14	2014/15	2015/16	2016/17	2017/18	Funding Sources	2017/18 (\$000's)	Cost (\$000's)	Airport Master Plans?
Candidate SIS Project OSIA - 36	Orlando Sanford International Airport/ Sanford Airport Authority	Purchase & Install Automated Vehicle Identifier System	Overview page 65	0	0 <u>0</u> 0	150 <u>150</u> 300	<u>0</u>	0 <u>0</u> 0	0 <u>0</u> 0	FDOT <u>LF</u> Total	0	300	Yes
Candidate SIS Project OSIA - 44	Orlando Sanford International Airport/ Sanford Airport Authority	Design & Construct "Cell Phone" Parking Lot	Overview page 65	0	0 <u>0</u> 0	150 <u>150</u> 300	<u>0</u>	0 <u>0</u> 0	0 <u>0</u> 0	FDOT <u>LF</u> Total	0	300	Yes
Candidate SIS Project OSIA - 61	Orlando Sanford International Airport/ Sanford Airport Authority	Widen Airport Blvd. from Mellonville Ave. to CR 427	Overview page 65	0	0 <u>0</u> 0	2,453 <u>818</u> 3,271		0 <u>0</u> 0	0 <u>0</u> 0	FDOT <u>LF</u> Total	0	3,271	Yes
Candidate SIS Project OSIA - 62	Orlando Sanford International Airport/ Sanford Airport Authority	Extend Runway 18-36 - Design	Overview page 65	0	0 0 <u>0</u> 0	1,125 55 <u>55</u> 1,235	0 <u>0</u>	0 0 <u>0</u> 0	0 0 <u>0</u> 0	FAA FDOT <u>LF</u> Total	0	1,235	Yes
Candidate SIS Project OSIA - 52	Orlando Sanford International Airport/ Sanford Airport Authority	Relocate Taxiway Bravo west of Funway 18/36 & Taxiway Kilo	Overview page 65	0	0 0 <u>0</u> 0	0 0 <u>0</u> 0	7,000 184 <u>184</u> 7,368	0 0 <u>0</u> 0	0 0 <u>0</u> 0	FAA FDOT <u>LF</u> Total	0	7,368	Yes
Candidate SIS Project OSIA - 71	Orlando Sanford International Airport/ Sanford Airport Authority	Construct Taxiway Alpha (Phase 4)	Overview page 65	0	0 0 <u>0</u> 0	0 0 <u>0</u> 0	389 <u>389</u>	0 0 <u>0</u> 0	0 0 <u>0</u> 0	FAA FDOT <u>LF</u> Total	0	7,778	Yes

Orlando Sanford International Airport

FDOT Financial Management			2030 LRTP	Historic Cost Prior to 2013/14		Pro	2013/14 ject Status	4-2017/18 s & Cost (\$	Funding	Estimated Future Cost After 2017/18	Total Project Cost	Consistent with Airport	
Number	Airport/Responsible Agency	Project Description	Reference	(\$000's)	2013/14	2014/15	2015/16	2016/17	2017/18	Sources	(\$000's)	(\$000's)	Master Plans?
Candidate SIS Project	Orlando Sanford International Airport/ Sanford Airport Authority	Relocate Taxiway K	Overview page 65		0	0	2,790 155		0	FAA FDOT			Yes
OSIA - 64	Samora Amport Additiontly		page 03			0	155 155	0	<u>0</u>	LF			
				0	0	0		0	0	Total	0	3,100	
Candidate	Orlando Sanford International Airport/	Extend Taxiway Charlie	Overview		0	0	1,500	0	0	FAA			Yes
SIS Project	Sanford Airport Authority	to ARFF Station	page 65		0	0	39	0	0	FDOT			
OSIA - 54				0	0	0 0	39 1,578	0	0	<u>LF</u>	0	4 570	
				U	U	U		U	U	Total	U	1,578	
Candidate	Orlando Sanford International Airport/	Rehab Southwest Ramp & Apron	Overview		0	0	.,	0	0				Yes
SIS Project	Sanford Airport Authority	(Phase 3)	page 65		0	0	389	0	0	FDOT			
OSIA - 67				0	<u>v</u>	0	389 7,778	0	0	<u>LF</u> Total	0	7,778	
							ĺ					7,770	
Candidate SIS Project	Orlando Sanford International Airport/ Sanford Airport Authority	Extend Runway 18-36 - Acquire Land	Overview page 65		0	0	4,000 200	0	0	FAA FDOT			Yes
OSIA - 65	Samora Amport Authority		page 03			0	200	0	<u>0</u>	LF			
00				0	0	0		0	0	Total	0	4,400	
Candidate	Orlando Sanford International Airport/	Construct Taxiway Alpha (Phase 4)	Overview		0	0	0	4,950	0	FAA			Yes
SIS Project	Sanford Airport Authority		page 65		0	0	0	275	0	FDOT			
OSIA - 53					0	0	0	<u>275</u>	<u>0</u>	<u>LF</u>			
				0	0	0	0	5,500	0	Total	0	5,500	
Candidate	Orlando Sanford International Airport/	Replace Airfield Signs Affected by	Overview		0	0	0	1,035					Yes
SIS Project	Sanford Airport Authority	Change in Runway Magnetic Heading	page 65		0	0	0	58	0	FDOT			
OSIA - 50				0	0	0 0	0	58 1,151	0	<u>LF</u> Total	0	1,151	
								1,151		IULAI	١	1,131	

Orlando Sanford International Airport

FDOT Financial				Historic Cost Prior to		Pro	2013/14 ject Status	1-2017/18 s & Cost (\$			Estimated Future Cost After	Total Project	Consistent with
Management			2030 LRTP	2013/14						Funding	2017/18	Cost	Airport
Number	Airport/Responsible Agency	Project Description	Reference	(\$000's)	2013/14	2014/15	2015/16	2016/17	2017/18	Sources	(\$000's)	(\$000's)	Master Plans?
Candidate	Orlando Sanford International Airport/	Acquire Land with 65 DNL Contours	Overview		0	0	0	0	7,469	FAA			Yes
SIS Project	Sanford Airport Authority	from Approved 2004 NEM (Phase 8)	page 65		0	0	0	0	197	FDOT			
OSIA - 69					<u>0</u>	<u>0</u>	<u>0</u>	<u>0</u>	<u>197</u>	<u>LF</u>			
				0	0	0	0	0	7,863	Total	0	7,863	
Candidate	Orlando Sanford International Airport/	Extend Runway 9C-27C from Existing	Overview		0	0	0	0	4,275	FAA			Yes
SIS Project	Sanford Airport Authority	3,578 Feet to 5,000 Feet	page 65		0	0	0	0	238	FDOT			
OSIA - 70					<u>0</u>	<u>0</u>	<u>0</u>	<u>0</u>	<u>238</u>	<u>LF</u>			
				0	0	0	0	0	4,751	Total	0	4,751	



Section VII

MetroPlan Orlando Transportation Improvement Program Transit Projects

FDOT Financial			Historic Cost Prior to				13/14-2017 Status & Cos			Estimated Future Cost After	Total Project		Consistent with Transit
Management Number	Project Description	2030 LRTP Reference	2013/14 (\$000's)	2013/14	2014/15	2015/16	2016/17	2017/18	Funding Sources	2017/18 (\$000's)	Cost (\$000's)	Responsible Agency	Development Plan?
2465421	Community Circulator Service Point Route Deviation - Altamonte Springs/Casselberry/ Maitland/Longwood FlexBus	Tech. Rep. 3 page 50	3,000	1,000 1,000	<u>500</u> 500	<u>500</u> 500	<u>0</u> 0	<u>0</u> 0	<u>LF</u> Total	0	5,000	CFRTA/LYNX	Yes
2465431	Purchase Vehicles & Related Equipment	Tech. Rep. 3 page 50	50,727	<u>15,437</u> 15,437	<u>0</u> o	<u>0</u> 0	<u>0</u> 0	<u>0</u> o	<u>FTA</u> Total	0	66,164	CFRTA/LYNX	Yes
2465441	Third Operating Base - Site Selection, Design & Construction	Tech. Rep. 3 page 50	975	12,000 <u>3,000</u> 15,000	12,000 3,000 1 5,000	0 <u>0</u> 0	0 <u>0</u> 0	0 <u>0</u> 0	FTA <u>LF</u> Total	0	30,975	CFRTA/LYNX	Yes
2465561	Fourth Operating Base Northern Facility Design & Construction	Tech. Rep. 3 page 50	0	800 <u>200</u> 1,000	0 <u>0</u> 0	0 <u>0</u> 0	0 <u>0</u> 0	0 <u>0</u> 0	FTA <u>LF</u> Total	0	1,000	CFRTA/LYNX	Yes
2465721	Transit Centers, Super Stops, Passenger Amenities, Transit Enhancements	Tech. Rep. 3 page 50	23,500	12,000 <u>1,227</u> 13,227	3,000 <u>750</u> 3,750	3,000 <u>750</u> 3,750	3,000 <u>750</u> 3,750	0 <u>0</u> 0	FTA <u>LF</u> Total	0	47,977	CFRTA/LYNX	Yes
2465722	Transit Centers, Super Stops, Passenger Amenities, Transit Enhancements	Tech. Rep. 3 page 50	0	3,000 <u>750</u> 3,750	0 <u>0</u> 0	0 <u>0</u> 0	0 <u>0</u> 0	0 <u>0</u> 0	FTA <u>LF</u> Total	0	3,750	CFRTA/LYNX	Yes
2465941	Purchase Commuter Vans	Tech. Rep. 3 page 50	11,897	4,272 <u>1,068</u> 5,340	1,068 <u>267</u> 1,335	1,068 <u>267</u> 1,335	0 <u>0</u> 0	0 <u>0</u> 0	FTA <u>LF</u> Total	0	19,907	CFRTA/LYNX	Yes
2465942	Purchase Commuter Vans	Tech. Rep. 3 page 50	0	1,068 <u>267</u> 1,335	0 <u>0</u> 0	0 <u>0</u> 0	0 <u>0</u> 0	0 <u>0</u> 0	FTA <u>LF</u> Total	0	1,335	CFRTA/LYNX	Yes
2465951	Facility Improvements/Equipment	Tech. Rep. 3 page 50	11,079	4,000 <u>800</u> 4,800	1,000 <u>200</u> 1,200	1,000 <u>200</u> 1,200	0 <u>0</u> 0	0 <u>0</u> 0	FTA <u>LF</u> Total	0	18,279	CFRTA/LYNX	Yes

FDOT Financial Management Number	Project Description	2030 LRTP Reference	Historic Cost Prior to 2013/14 (\$000's)	2013/14	2014/15		13/14-2017 Status & Cos 2016/17		Funding Sources	Estimated Future Cost After 2017/18 (\$000's)	Total Project Cost (\$000's)	Responsible Agency	Consistent with Transit Development Plan?
2465952	Facility Improvements/Equipment	Tech. Rep. 3 page 50	0	1,000 <u>200</u> 1,200	0 <u>0</u> 0	0 <u>0</u> 0	0 <u>0</u> 0	0 <u>0</u> 0	FTA <u>LF</u> Total	0	1,200	CFRTA/LYNX	Yes
2465981	Capital Cost of Contracting	Tech. Rep. 3 page 50	1,200	<u>100</u> 100	<u>100</u> 100	100 100	<u>0</u> 0	<u>0</u> 0	<u>FTA</u> Total	0	1,500	CFRTA/LYNX	Yes
4069301	Osceola Corridor Study - US 192 Corridor from West of Kissimmee to Attractions Area Alternative Analysis & Construction	Tech. Rep. 7 page 86	2,000	1,000 1,000	<u>0</u> 0	<u>0</u> 0	<u>0</u> o	<u>0</u> 0	<u>LF</u> Total	0	3,000	CFRTA/LYNX	Yes
4147491	Associated Capital Maintenance & Support Equipment	Tech. Rep. 3 page 50	17,558	22,000 <u>7,000</u> 29,000	10,000 <u>2,500</u> 12,500	10,000 2,500 12,500	0 <u>0</u> 0	0 <u>0</u> 0	FTA <u>LF</u> Total	0	71,558	CFRTA/LYNX	Yes
4147492	Associated Capital Maintenance & Support Equipment	Tech. Rep. 3 page 50	0	10,000 <u>2,500</u> 12,500	0 <u>0</u> 0	0 <u>0</u> 0	0 <u>0</u> 0	0 <u>0</u> 0	FTA <u>LF</u> Total	0	12,500	CFRTA/LYNX	Yes
4152591	Regional Transit System Modeling Study	Tech. Rep. 3 page 50	1,825	15 64 <u>8</u> 87	0 0 <u>0</u> 0	0 0 <u>0</u> 0	0 0 <u>0</u> 0	0 0 <u>0</u> 0	DDR DPTO <u>DS</u> Total	0	1,912	CFRTA/LYNX	Yes
4212091	New Freedom Program	Tech. Rep. 3 page 50	6,230	800 800 1,600	0 <u>0</u> 0	0 <u>0</u> 0	0 <u>0</u> 0	0 <u>0</u> 0	FTA <u>LF</u> Total	0	7,830	CFRTA/LYNX	Yes
4224301	MetroPlan Orlando - Public Transportation Planning Studies Support	Overview page 6	1,579	65 518 <u>65</u> 648	65 518 <u>65</u> 648	65 518 <u>65</u> 648	0 0 <u>0</u> 0	0 0 <u>0</u> 0	DPTO DU <u>LF</u> Total	0	3,523	MetroPlan Orlando	Yes

FDOT Financial			Historic Cost Prior to				13/14-2017 Status & Cos			Estimated Future Cost After	Total Project		Consistent with Transit
Management Number	Project Description	2030 LRTP Reference	2013/14 (\$000's)	2013/14	2014/15	2015/16	2016/17	2017/18	Funding Sources	2017/18 (\$000's)	Cost (\$000's)	Responsible Agency	Development Plan?
4241181	Section 5311 Operating Assistance	Tech. Rep. 3		605	635	667	700	0	DU			CFRTA/LYNX	Yes
		page 50		<u>605</u>	<u>635</u>	<u>667</u>	<u>700</u>	<u>0</u>	<u>LF</u>				
			991	1,210	1,270	1,334	1,400	0	Total	0	6,205		
4242531	Intelligent Transportation System Enhancements	Tech. Rep. 3		<u>3,500</u>	3,750	<u>3,750</u>	<u>0</u>	<u>0</u>	<u>FTA</u>			CFRTA/LYNX	Yes
		page 50	6,313	3,500	3,750	3,750	0	0	Total	0	17,313		
4242532	Intelligent Transportation System Enhancements	Tech. Rep. 3		3,250	0	0	0	0	FTA			CFRTA/LYNX	Yes
		page 50		<u>813</u>	<u>0</u>	<u>0</u>	<u>0</u>	<u>0</u>	<u>LF</u>				
			0	4,063	0	0	0	0	Total	0	4,063		
4242541	Security Training	Tech. Rep. 3		<u>2,500</u>	<u>2,500</u>	<u>2,500</u>	<u>0</u>	<u>0</u>	<u>LF</u>			CFRTA/LYNX	Yes
		page 50	5,516	2,500	2,500	2,500	0	0	Total	0	13,016		
4242551	LYMMO Upgrade	Tech. Rep. 3		<u>400</u>	<u>400</u>	<u>400</u>	<u>0</u>	<u>0</u>	FTA			CFRTA/LYNX	Yes
		page 50	1,040	400	400	400	0	0	Total	0	2,240		
4242553	LYMMO Upgrade	Tech. Rep. 3		400	0	0	0	0	FTA			FDOT	Yes
		page 50		<u>100</u>	<u>0</u>	<u>0</u>	<u>0</u>	<u>0</u>	<u>LF</u>				
			0	500	0	0	0	0	Total	0	500		
4247831	Operating Assistance Block Grant	Tech. Rep. 3		1,417	1,445	1,532	1,253	0	DDR			CFRTA/LYNX	Yes
		page 50		8,427	8,503	8,694	8,694	0	DPTO				
				1,000	1,000	1,000	1,000	0	FTA				
			105,933	99,406 110,250	103,383 114,331	103,383 114,609	103,383 114,330	<u>0</u> 0	<u>LF</u> Total	0	559,453		
			ŕ			114,009	114,330	•		0	557,455		
4251471	Commuter Assistance/Car Share Program	Tech. Rep. 3		165	165	0	0	0	DDR			FDOT	Yes
		page 50	3,450	<u>606</u> 771	<u>750</u> 915	<u>915</u> 915	<u>915</u> 915	943 943	<u>DPTO</u> Total	0	7,909		
			·							U	7,909		
4254421	Capital for Buses & Equipment	Tech. Rep. 3		6,423	6,551	6,948	5,681	5,844	FTAT			CFRTA/LYNX	Yes
	(SU Set-Aside from MetroPlan Orlando)	page 50		1,606	1,445	1,737	1,420	1,169	LF				
			0	6,423 14,452	6,551 14,547	6,948 15,633	<u>5,681</u> 12,782	5,844 12,857	<u>SU</u> Total	0	70,271		
			U	14,452	14,54/	13,033	12,702	12,057	i Otal		70,271		

FDOT Financial			Historic Cost Prior to				13/14-2017 Status & Cos			Estimated Future Cost After	Total Project		Consistent with Transit
Management Number	Project Description	2030 LRTP Reference	2013/14 (\$000's)	2013/14	2014/15	2015/16	2016/17	2017/18	Funding Sources	2017/18 (\$000's)	Cost (\$000's)	Responsible Agency	Development Plan?
4284321	Purchase Transit Coaches (Seminole Co. Funding Share)	Tech. Rep. 3 page 50	0	1,500 <u>375</u> 1,875	<u>0</u>	0 <u>0</u> 0	0 <u>0</u> 0	0 <u>0</u> 0	FTA <u>LF</u> Total	0	1,875	CFRTA/LYNX	Yes
4284331	LYNX Central Station Improvements (Seminole Co. Funding Share)	Tech. Rep. 3 page 50	0	550 <u>138</u> 688	<u>0</u>	0 <u>0</u> 0	0 <u>0</u> 0	0 <u>0</u> 0	FTA <u>LF</u> Total	0	688	CFRTA/LYNX	Yes
4314051	MetroPlan Orlando - Public Transportation Planning Studies Support	Overview page 6	0	0 0 <u>0</u> 0	0 0 <u>0</u> 0	0 0 <u>0</u> 0	65 518 <u>65</u> 648	67 533 <u>67</u> 667	DPTO DU <u>LF</u> Total	0	1,315	MetroPlan Orlando	Yes
4333061	Operating Assistance Block Grant	Tech. Rep. 3 page 50	0	0 0 0 0 0	0 0 0 <u>0</u>	0 0 0 0 0	0 0 0 <u>0</u>	1,289 8,955 1,000 <u>103,383</u> 114,627	DDR DPTO FTA <u>LF</u> Total	0	114,627	CFRTA/LYNX	Yes
4333091	Rural Transportation - Section 5311	Tech. Rep. 3 page 50	0	0 <u>0</u> 0	0 <u>0</u> 0	0 <u>0</u> 0	0 <u>0</u> o	735 <u>735</u> 1,470	DU <u>LF</u> Total	0	1,470	CFRTA/LYNX	Yes
4333131	Transit Service Demonstration	Tech. Rep. 3 page 50	0	355 <u>355</u> 710	0 <u>0</u> 0	0 <u>0</u> 0	0 <u>0</u> o	0 <u>0</u> 0	DPTO <u>LF</u> Total	0	710	CFRTA/LYNX	Yes
4333141	Downtown Orlando to Medical City Express	Tech. Rep. 3 page 50	0	282 282 564	0 <u>0</u> 0	0 <u>0</u> 0	0 <u>0</u> 0	0 <u>0</u> 0	DPTO <u>LF</u> Total	0	564	CFRTA/LYNX	Yes
4333401	Purchase 40 Paratransit Vehicles	Tech. Rep. 3 page 50	0	3,360 <u>840</u> 4,200	0 <u>0</u> 0	0 <u>0</u> 0	0 <u>0</u> 0	0 <u>0</u> 0	FTA <u>LF</u> Total	0	4,200	CFRTA/LYNX	Yes

VII-5 April 2014

FDOT Financial			Historic Cost Prior to				013/14-2017 Status & Co			Estimated Future Cost After	Total Project		Consistent with Transit
Management		2030 LRTP	2013/14						Funding	2017/18	Cost	Responsible	Development
Number	Project Description	Reference	(\$000's)	2013/14	2014/15	2015/16	2016/17	2017/18	Sources	(\$000's)	(\$000's)	Agency	Plan?
4337451	FlexBus Demonstration - Operations	Tech. Rep. 3		780	0	0	0	0	DPTO			Altamonte Springs,	Yes
		page 50		<u>780</u>	<u>0</u>	<u>0</u>	<u>0</u>	<u>0</u>	<u>LF</u>			Casselberry,	
			0	1,560	0	0	0	0	Total	0	1,560	Longwood, Maitland	
4357121	Section 5339 Capital Grant	Tech. Rep. 3		2,619	0	0	0	0	FTA			CFRTA/LYNX	Yes
	(Amendment - April 2014)	page 50		<u>655</u>	<u>0</u>	<u>0</u>	<u>0</u>	<u>0</u>	<u>LF</u>				
			0	3,274	0	0	0	0	Total	0	3,274		

(Orange, Osceola, Seminole & Volusia Counties)(1)

FDOT Financial Management Number	Project Description	2030 LRTP Reference	Historic Cost Prior to 2013/14 (\$000's)	2013/14	2014/15	Project S		7/18 ost (\$000s) 2017/18	Funding Sources	Project Phases	Estimated Future Cost After 2017/18 (\$000's)	Total Project Cost (\$000's)	Responsible Agency	Consistent with Transit Development Plan?
4129942	Central Florida Commuter Rail System (SunRail)	Tech. Rep. 3		0	0	1,000	1,000	1,000	DPTO	PD&E			FDOT	Yes
SIS Project	Intermodal Hub Capacity Project	page 51		1,010	1,000	0	0	0	DS	PD&E				
	Contamination Assessment & Remediation			2,000	2,200	1,200	1,200	2,200	DPTO	PE				
				124	0	1,000	1,000	0	DS	PE				
				4,289	0	0	0	0	DFTA	PE				
				2,145	0	0	0	0	DIS	PE				
				2,145	0	0	0	0	LF	PE				
				<u>30</u>	<u>0</u>	<u>0</u>	<u>0</u>	<u>0</u>	DIH	PE				
			77,404	11,743	3,200	3,200	3,200	3,200	Total		3,200	105,147		
4129943	Central Florida Commuter Rail System (SunRail)	Tech. Rep. 3		6	0	0	0	0	DIH	PE			FDOT	Yes
SIS Project	Design/Build Stations - Contract Incentive	page 51		2,753	0	0	0	0	DFTA	CST				
				903	0	0	0	0	LF	CST				
				3,834	0	0	0	0	NSTP	CST				
				<u>99</u>	<u>0</u>	<u>0</u>	<u>0</u>	<u>0</u>	<u>DIH</u>	CST				
			57,244	7,595	0	0	0	0	Total		0	64,839		

⁽¹⁾ The total SunRail project funding for all the counties affected by the project are shown in the MetroPlan Orlando TIP and are not broken out by county, at the request of FDOT. The same funding amounts will also be shown in the Volusia County MPO's TIP.

(Orange, Osceola, Seminole & Volusia Counties)

FDOT Financial Management		2030 LRTP	Historic Cost Prior to 2013/14			Project		ost (\$000s) Funding	Project	Estimated Future Cost After 2017/18	Total Project Cost	Responsible	Consistent with Transit Development
Number	Project Description	Reference	(\$000's)	2013/14	2014/15	2015/16	2016/17	2017/18	Sources	Phases	(\$000's)	(\$000's)	Agency	Plan?
4129944	Central Florida Commuter Rail System (SunRail)	Tech. Rep. 3		1,572	0	0	0	0	DFTA	ENV			FDOT	Yes
SIS Project	Construct Fixed Guideway Improvements - Phase 1	page 51		785	0	0	0	0	LF	ENV				
				785	0	0	0	0	NSTP	ENV				
				6	0	0	0	0	DS	ENV				
				10,164		0	0	0	DFTA	ROW				
				4,768		0	0	0	LF	ROW				
				7,214		0	0	0	NSTP	ROW				
				135	0	0	0	0	DS	ROW				
				50	0	0	0	0	DIH	ROW				
				6,329		0	0	0	DFTA	CST				
				3,215	0	0	0	0	LF	CST				
				2,114	0	0	0	0	NSTP	CST				
				4,733	0	0	0	0	DS	CST				
				438	0	0	0	0	DDR	CST				
				673	0	0	0	0	DPTO	CST				
				72	0	0	0	0	DIS	CST				
				11	0	0	0	0	GMR	CST				
				5	0	0	0	0	DIH	CST				
				814	0	0	0	0	DIS	OPS				
				<u>51</u>	<u>0</u>	<u>0</u>	<u>0</u>	<u>0</u>	<u>NSTP</u>	OPS				
			286,341	43,934	0	0	0	0	Total		0	330,275		
4129946	Central Florida Commuter Rail System (SunRail)	Tech. Rep. 3		2,435	0	0	0	0	DFTA	CST			FDOT	Yes
SIS Project	Manufacture Locomotives, Cab Cars, & Coaches	page 51		1,217	0	0	0	0	LF	CST				
				<u>1,217</u>	<u>0</u>	0	<u>0</u>	<u>0</u>	<u>NSTP</u>	CST				
			65,959	4,869	0	0	О	0	Total		0	70,828		
4129947	Central Florida Commuter Rail System (SunRail)	Tech. Rep. 3		1,157	0	0	0	0	DIH	CST			FDOT	Yes
SIS Project	Positive Train Control - Phase 1	page 51		<u>13,001</u>	<u>0</u>	0	<u>0</u>	<u>0</u>	<u>DPTO</u>	CST				
			0	14,158	0	О	0	0	Total		0	14,158		

(Orange, Osceola, Seminole & Volusia Counties)

FDOT Financial			Historic Cost Prior to				13/14-201 Status & C	17/18 ost (\$000s)		Estimated Future Cost After	Total Project		Consistent with Transit
Management Number	Project Description	2030 LRTP Reference	2013/14 (\$000's)	2013/14	2014/15	2015/16	2016/17	2017/18	Funding Sources	Project Phases	2017/18 (\$000's)	Cost (\$000's)	Responsible Agency	Development Plan?
4129948	Central Florida Commuter Rail System (SunRail)	Tech. Rep. 3		60	0	0	0	0	D	OPS			FDOT	Yes
SIS Project	Operations & Maintenance	page 51		0	0	4,028	4,485	4,610	DFTA	OPS				
				0	1,511	0	8,926	8,146	DI	OPS				
				5,709	0	8,475	0	0	DIS	OPS				
				125	7,647	0	0	0	DPTO	OPS				
				1,983	1,000	0	0	0	DS	OPS				
				7,762	9,346	-	13,121	14,491	LF	OPS				
				4,097	3,000	3,000	3,000	3,000	DPTO	CAP				
				4,903	<u>0</u>	<u>0</u>	<u>0</u>	<u>0</u>	<u>DS</u>	CAP				
			11,369	24,639	22,504	27,168	29,532	30,247	Total		28,981	174,440		
4205616	Central Florida Commuter Rail System (SunRail)	Tech. Rep. 3		156	13,000	0	0	0	DFTA	CST			FDOT	Yes
	Design/Build/Maintain Contract, Vehicle Contract,	page 51		1	0	0	0	0	DPTO	CST				
	Stations Contract			155	0	0	0	0	DS	CST				
				1,298	4,800	0	0	0	LF	CST				
				<u>0</u>	<u>6,900</u>	<u>0</u>	<u>0</u>	<u>0</u>	<u>NSTP</u>	CST				
			23,078	1,610	24,700	0	0	0	Total		0	49,388		
4234469	Central Florida Commuter Rail System (SunRail)	Tech. Rep. 3		73,689	0	0	0	0	DFTA	DSB			FDOT	Yes
SIS Project	Construct Fixed Guideway Improvements - Phase 2	page 51		4,618	0	0	0	0	DIS	DSB				
	from Sand Lake Rd. to Poinciana Blvd.			40,545	0	0	0	0	LF	DSB				
				37,494	0	0	0	0	NSTP	DSB				
				<u>132</u>	<u>0</u>	<u>0</u>	<u>0</u>	<u>0</u>	<u>DIH</u>	DSB				
			111,341	156,478	0	0	0	0	Total		0	267,819		
4259391	Central Florida Commuter Rail System (SunRail)	Tech. Rep. 3		5,000	<u>0</u>	0	0	<u>0</u>	<u>DS</u>	OPS			FDOT	Yes
SIS Project	Self Insurance Retention Fund	page 51	0	5,000	0	0	0	0	Total		0	5,000		

(Orange, Osceola, Seminole & Volusia Counties)

FDOT Financial Management Number	Project Description	2030 LRTP Reference	Historic Cost Prior to 2013/14 (\$000's)	2013/14	2014/15	Project :	13/14-201 Status & Co 2016/17	ost (\$000s)	Funding Sources	Project Phases	Estimated Future Cost After 2017/18 (\$000's)	Total Project Cost (\$000's)	Responsible Agency	Consistent with Transit Development Plan?
4259841	Central Florida Commuter Rail System (SunRail)	Tech. Rep. 3		0	0	0	1,471	0	DI	OPS			FDOT	Yes
SIS Project	Operations & Maintenance	page 51		3,957	0	2,465	0	0	DIS	OPS				
				<u>335</u>	<u>0</u>	<u>0</u>	<u>0</u>	<u>0</u>	<u>DPTO</u>	OPS				
			0	4,292	0	2,465	1,471	0	Total		0	8,228		
4284561	Central Florida Commuter Rail System (SunRail)	Tech. Rep. 3		<u>350</u>	<u>350</u>	<u>350</u>	<u>350</u>	<u>350</u>	<u>D</u>	ADM			FDOT	Yes
SIS Project	In-House Overhead	page 51	838	350	350	350	350	350	Total		350	2,938		
4292142	US 441 Corridor (Orange Blossom Express)	Tech. Rep. 3		117	0	0	0	0	DDR	PLN			FDOT	Yes
	Alternative Analysis	page 85		39	0	0	0	0	LF	PLN				
				0	1,500	0	0	0	DDR	PD&E				
			0.50	<u>0</u>	<u>500</u>	0	0	0	<u>LF</u>	PD&E		2.004		
			850	156	2,000	0	0	0	Total		0	3,006		
4292151	OIA/Innovation Way/Medical City Connector	Tech. Rep. 3		7	0	0	0	0	DDR	PLN			FDOT	Yes
	Alternative Analysis	page 60		3	0	0	0	0	LF	PLN				
				37	0	0	0	0	DIH	PD&E				
				0	3,000	0	0	0	DDR	PD&E				
			1,700	<u>∪</u> 47	<u>1,000</u> 4,000	<u> </u>	<u> </u>	<u>U</u>	<u>LF</u> Total	PD&E	0	5,747		
			1,700		4,000		· ·	J			Ů	3,747		
4331661	SunRail Feeder Bus Service in Orange, Osceola	Tech. Rep. 3		283	0	498	512	526	DIS	OPS			LYNX	Yes
	& Seminole Co.	page 51		<u>0</u>	<u>486</u>	0	0	0	DPTO	OPS	_ , .			
			0	283	486	498	512	526	Total		541	2,846		
4337231	Central Florida Commuter Rail System (SunRail)	Tech. Rep. 3		22,182	0	<u>0</u>	0	0	SIB1	CST			FDOT	Yes
SIS Project	Rail Capacity Project - Osceola Co.	page 51	0	22,182	0	0	0	0	Total		0	22,182		

Section VIII

MetroPlan Orlando Transportation Improvement Program Transportation Disadvantaged Projects

MetroPlan Orlando Transportation Improvement Program Transportation Disadvantaged Projects

FDOT Financial Management Number	Project Description	2030 LRTP Reference	Historic Cost Prior to 2013/14 (\$000's)	2013/14			4-2017/18 is & Cost (\$ 2016/17	000s) 2017/18	Funding Sources	Estimated Future Cost After 2017/18 (\$000's)	Total Project Cost (\$000's)	Responsible Agency
2485311	Trip and Equipment Grant	Overview page 3	39,258	411 3,698 4,109		0 <u>0</u> 0	0 <u>0</u> 0	0 <u>0</u> 0	TDTF	0		Transportation Disadvantaged Commission
2485312	Local Coordinating Board Planning Grant	Overview page 3	995	<u>97</u> 97	<u>0</u> 0	<u>0</u> 0	<u>0</u> 0	<u>0</u> 0		0	1,092	Transportation Disadvantaged Commission

Section X

MetroPlan Orlando Transportation Improvement Program Transportation Planning Projects

MetroPlan Orlando Transportation Improvement Program Transportation Planning Projects

FDOT Financial			Funding Prior to				013/14-20 Status & (17/18 Cost (\$000	s)		Est. Funding After	Total	
Management Number	Project Description	2030 LRTP Reference	2013/14 (\$000's)	2013/14	2014/15	2015/16	2016/17	2017/18	Funding Sources	Project Phases	2017/18 (\$000's)	Funding (\$000's)	Responsible Agency
4179611	MetroPlan Orlando Transportation Planning	Overview page 6	5,766	1,349 1,349			1,348 1,348			PLN	0	12,507	MetroPlan Orlando

April 2014

Section X

MetroPlan Orlando Transportation Improvement Program FY 2018/19-2029/30 Prioritized Project List

This section contains the unfunded highway, bicycle and pedestrian, and transit projects or project phases that are included in the FY 2018/19-2029/30 Prioritized Project List, which was approved by the MetroPlan Orlando Board on September 11, 2013. This list of projects will be used by the Florida Department of Transportation in developing their FY 2014/15-2018/19 Five Year Work Program. The Five Year Work Program will then be used by MetroPlan Orlando staff to prepare the FY 2014/15-2018/19 TIP in 2014. The process of developing the Prioritized Project List is described in more detail in the TIP Executive Summary beginning on page I-3.

Highway Projects

National Highway System (NH) Funded Projects

Priority Number/ County	FDOT Financial Management Number	Project Name or Designation	From	То	Length (Miles)	Work Description	Latest Project Phase Funded	Project Phase(s) Remaining Unfunded	Estimated Remaining Cost (Present-Day)
1 Orange Co./ Seminole Co.	4321931	I-4	W of SR 435/Kirkman Rd.	E of SR 434	21.10	Ultimate Configuration for General Use & Managed Lanes	Partial CST 2014/15®	Remaining CST	\$349,000,000
2 Orange Co.	2424847	I-4	S of SR 528/Beachline Expy.	W of SR 435/Kirkman Rd.	3.90	Ultimate Configuration for General Use & Managed Lanes	Partial PE 2015/16	Remaining PE/ ROW/CST	\$224,500,000
3 Seminole Co.	2425924	I-4	E of SR 434	Seminole/Volusia Co. Line	10.30	Ultimate Configuration for General Use & Managed Lanes	Partial PE 2015/16	Remaining PE/ ROW/CST	\$455,000,000
4 Orange Co.	2424848	I-4	Orange/Osceola Co. Line	W of SR 528/Beachline Expy.	5.80	Ultimate Configuration for General Use & Managed Lanes	Partial PE 2015/16	Remaining PE/ ROW/CST	\$301,200,000
5 Osceola Co.	4314561	I-4	2.8 mi. S of Polk/Osceola Co. Line	Orange/Osceola Co. Line	10.65	Ultimate Configuration for General Use & Managed Lanes	Partial PE 2015/16	Remaining PE/ ROW/CST	\$70,930,000

① The ultimate configuration of I-4 from west of Kirkman Road to east of SR 434 is being funded with a combination of federal, state, OOCEA and Turnpike funds, along with toll revenues from the managed lanes. The toll revenues will provide the majority of the project's funding, and the managed lanes will be operated and maintained by a private concessionaire through a public/private partnership. The concessionaire will be selected in 2014 and construction of the project is expected to begin in early 2015 and take approximately 6 years.

MetroPlan Orlando FY 2018/19-2029/30 Prioritized Project List Highway Projects

Surface Transportation Program (SU/DDR) Funds

Priority Number/ County	FDOT Financial Management Number	Project Name or Designation	From	То	Length (Miles)	Work Description	Latest Project Phase Funded	Project Phase(s) Remaining Unfunded	Estimated Remaining Cost (Present-Day)
1 Sanford	2402163	SR 46	Mellonville Ave.	SR 415	2.64	Widen to 4 Lanes	Partial CST 2015/16	Remaining CST	\$25,000,000
2 Orange Co./ Orlando	2394221 2394963	SR 434/Forest City Rd. SR 423/John Young Pkwy.	Edgewater Dr. SR 50	Orange/Seminole Co. Line Shader Rd.	2.09 2.20	Widen to 6 Lanes Widen to 6 Lanes	ROW 2015/16 ROW 2015/16	CST CST	\$12,850,000 \$14,340,000
3 Longwood		SR 434 SR 434	at CR 427 Range Line Rd.	US 17/92	2.10	Improve Intersection/ Multimodal/Context Sensitive Improvements®		PE/ROW/CST PE/ROW/CST	\$10,000,000 \$14,000,000
4 Kissimmee	4283282	Hoagland Blvd. Phase 2	US 17/92	5th St.	2.57	Widen to 4 Lanes/Realign	ROW 2015/16	CST	\$24,600,000
5 Maitland	4242171	SR 414/Maitland Blvd.	1-4	Maitland Ave.	1.39	Widen to 6 Lanes	PE 2013/14	ROW/CST	To be determined
6 Oviedo	4150302	SR 434 SR 426/CR 419 CR 419	Smith St. Pine Ave. Avenue B	Franklin St. Avenue B W of Lockwood Blvd.	0.40 1.30 1.70	Widen to 4 Lanes - Phase 1 Widen to 4 Lanes - Phase 2 Widen to 4 Lanes - Phase 3	Partial CST 2015/16 Partial ROW 2012/13 PD&E completed	Remaining CST Remaining ROW/CST PE/ROW/CST	\$3,400,000 \$37,900,000 \$13,700,000
7 Orange Co.	2392037	SR 50	E. Old Cheney Hwy.	SR 520	5.50	Widen to 6 Lanes	PE 2017/18	ROW/CST	\$22,300,000

Multimodal/Context Sensitive improvements are non-capacity projects designed to improve traffic flow on constrained roadways without adding lanes. These projects can include such improvements as bicycle & pedestrian facilities (bike lanes, wider sidewalks, etc.), transit improvements (bus rapid transit/BRT, designated transit lanes, bus bays and shelters, etc.) as well as minor intersection improvements, landscaping and drainage improvements.

Surface Transportation Program (SU/DDR) Funds

Priority Number/ Jurisdiction	FDOT Financial Management Number	Project Name or Designation	From	То	Length (Miles)	Work Description	Latest Project Phase Funded	Project Phase Remaining Unfunded	Estimated Remaining Cost (Present-Day)
8 Orange Co.		SR 527/Orange Ave.	SR 482/Sand Lake Rd.	SR 15/Hoffner Ave.	1.80	Multimodal/Context Sensitive Improvements	Feasibility Study underway	PE/CST	\$1,275,000 (PE only) ①
9 Orange Co.		SR 434/Alafaya Tr.	SR 50	McCulloch Rd.	3.00	Multimodal/Context Sensitive Improvements	Feasibility Study underway	PE/CST	\$2,347,500 (PE only)
10 Winter Park	4084291	SR 15/600/US 17/92 & Lee Rd. Extension	Norfolk Ave. SR 15/600/US 17/92/	Monroe St. Denning Dr.	2.00 0.25	Construct medians/improve intersections/extend road	PD&E completed	PE/ROW/CST	\$16,000,000
11 Seminole Co.	2402164	SR 46	SR 415	CR 426	7.50	Safety Improvements - Phase 1 Widen to 4 Lanes - Phase 2	 PD&E underway	PE/CST PE/ROW/CST	\$2,000,000 \$65,000,000
12 Osceola Co./ Kissimmee	4184033	John Young Pkwy.	Pleasant Hill Rd.	Portage St.	2.20	Widen to 6 Lanes	ROW 2016/17	CST	\$38,500,000
13 Orange Co.		SR 535 SR 535	Orange/Osceola Co. Line SR 536/World Center Dr.	SR 536/World Center Dr.	2.00 1.50	Widen to 6 Lanes Widen to 8 Lanes		PD&E/PE/ ROW/CST	\$2,390,000 (PD&E only)
14 Ocoee		SR 438/Silver Star Rd.	SR 429	Bluford Ave.	0.90	Widen to 4 Lanes		PD&E/PE/ ROW/CST	\$890,000 (PD&E only)
15 Orlando		SR 527/Orange Ave.	Pineloch Ave.	Anderson St.	1.80	Multimodal/Context Sensitive Improvements	Feasibility Study underway	PE/CST	\$2,000,000 (PE only)
16 Seminole Co./ Casselberry		SR 436	US 17/92	Wilshire Dr.	1.00	Widen to 8 Lanes/ Multimodal/Context Sensitive Improvements		PD&E/PE/ ROW/CST	\$750,000 (PD&E only)

① Priorities 8 and 9 and 13 through 46 were originally in a separate list of candidate projects for state funds for PD&E and design phases. Therefore, the original cost estimates for these projects were for the PD&E and/or design phases only and are the only cost estimates for these projects that are currently available. The full cost estimates for these projects will also include the right-of-way (if applicable) and construction phases, and these full cost estimates will be shown on this list once they have been provided by the local jurisdictions. Once the full cost estimates for these projects have been provided, the projects may eventually be reprioritized in order to maximize funding equity among the three counties. Priorities 8 and 9 were originally ranked at 18 and 19 and were moved to a higher ranking at Orange County's request in order to expedite the projects receiving funding for design once the feasibility studies for the projects have been completed.

April 2014 X-4

Highway Projects

MetroPlan Orlando FY 2018/19-2029/30 Prioritized Project List Highway Projects

Surface Transportation Program (SU/DDR) Funds

Priority Number/ Jurisdiction	FDOT Financial Management Number	Project Name or Designation	From	То	Length (Miles)	Work Description	Latest Project Phase Funded	Project Phase Remaining Unfunded	Estimated Remaining Cost (Present-Day)
17 Alt. Springs		SR 436	Newburyport Ave.	CR 427/Ronald Reagan Blvd.	0.12	Intersection Improvements		PE/ROW/CST	\$250,000 (PE only)
18 Seminole Co.		SR 434	SR 417	Mitchell Hammock Rd.	3.60	Widen to 4 Lanes		PD&E/PE/ ROW/CST	\$1,500,000 (PD&E only)
19 Osceola Co.		US 17/92	at Pleasant Hill Rd.			Intersection Improvements - Potential flyover & crossover diverted left turn lanes		PD&E/PE/ ROW/CST	\$1,000,000 (PD&E only)
20 Sanford		US 17/92	SR 417	SR 46/1st St.	2.80	Multimodal/Context Sensitive Improvements		PE/CST	\$1,500,000 (PE only)
21 Orange Co./ Orlando		SR 436	Orlando International Airport	Orange/Seminole Co. Line	11.00	Multimodal/Context Sensitive Improvements (to include BRT)		PD&E/PE/ ROW/CST	\$2,500,000 (PD&E only)
22 Orlando		SR 527/Orange Ave.	SR 50	Princeton St.	1.30	Multimodal/Context Sensitive Improvements		PE/CST	\$1,000,000 (PE only)
23 Orlando		US 17/92	SR 50	Princeton St.	1.20	Multimodal/Context Sensitive Improvements		PE/CST	\$750,000 (PE only)
24 Orange Co.		SR 15/Conway Rd.	at Gatlin Ave.			Add Turn Lanes		PD&E/PE/ ROW/CST	\$500,000 (PD&E/PE only)
25 Alt. Springs		SR 436	I-4	US 17/92	3.00	Multimodal/Context Sensitive Improvements		PE/CST	\$1,500,000 (PE only)
26 Orange Co.		SR 424/Edgewater Dr.	at SR 426/Fairbanks Ave.			Add Turn Lanes		PD&E/PE/ ROW/CST	\$500,000 (PD&E/PE only)
27 Orange Co.		SR 500/US 441	at Piedmont Wekiva Rd.			Add Turn Lanes		PD&E/PE/ ROW/CST	\$500,000 (PD&E/PE only)

X-5

April 2014

MetroPlan Orlando FY 2018/19-2029/30 Prioritized Project List <u>Highway Projects</u>

Surface Transportation Program (SU/DDR) Funds

Priority Number/ Jurisdiction	FDOT Financial Management Number	Project Name or Designation	From	То	Length (Miles)	Work Description	Latest Project Phase Funded	Project Phase Remaining Unfunded	Estimated Remaining Cost (Present-Day)
28 Orange Co.		SR 551/Goldenrod Rd.	SR 408	SR 50	2.00	Multimodal/Context Sensitive Improvements		PE/CST	\$1,432,500 (PE only)
29 Orlando		SR 50	Orange Ave.	Bumby Ave.	1.50	Multimodal/Context Sensitive Improvements		PE/CST	\$1,500,000 (PE only)
30 Orange Co.		SR 424/Edgewater Dr.	at SR 423/Lee Rd.			Add Turn Lanes		PD&E/PE/ ROW/CST	\$500,000 (PD&E/PE only)
31 Longwood		US 17/92	Shepard Rd.	Dog Track Rd.	2.50	Multimodal/Context Sensitive Improvements		PE/CST	\$1,500,000 (PE only)
32 Orange Co./ Orlando		SR 436	Orlando International Airport	Orange/Seminole Co. Line	11.00	Multimodal/Context Sensitive Improvements (to include BRT)		PD&E/PE/ ROW/CST	\$5,400,000 (PE only)
33 Casselberry		SR 436	Wilshire Dr.	Orange/Seminole Co. Line	3.50	Multimodal/Context Sensitive Improvements		PD&E/PE/ ROW/CST	\$2,250,000 (PD&E/PE only)
34 Orange Co.		SR 426/Aloma Ave.	SR 436	Orange/Seminole Co. Line	1.50	Multimodal/Context Sensitive Improvements		PE/CST	\$1,185,000 (PE only)
35 Orange Co.		SR 482/Sand Lake Rd.	SR 500/US 441	SR 527/Orange Ave.	2.30	Multimodal/Context Sensitive Improvements		PE/CST	\$1,695,000 (PE only)
36 Orlando		SR 50	Bumby Ave.	Old Cheney Hwy.	1.90	Multimodal/Context Sensitive Improvements		PE/CST	\$1,500,000 (PE only)
37 Orlando		SR 500/US 441	I-4	SR 50	3.00	Multimodal/Context Sensitive Improvements		PE/CST	\$500,000 (PE only)
38 Orange Co.		SR 423/Lee Rd.	at I-4			Add Turn Lanes		PD&E/PE/ ROW/CST	\$500,000 (PD&E/PE only)

MetroPlan Orlando FY 2018/19-2029/30 Prioritized Project List <u>Highway Projects</u>

Surface Transportation Program (SU/DDR) Funds

Priority Number/ Jurisdiction	FDOT Financial Management Number	Project Name or Designation	From	То	Length (Miles)	Work Description	Latest Project Phase Funded	Project Phase Remaining Unfunded	Estimated Remaining Cost (Present-Day)
39		SR 435/Kirkman Rd.	SR 482/Sand Lake Rd.	SR 50	7.00	Multimodal/Context		PE/CST	\$500,000
Orlando						Sensitive Improvements			(PE only)
40		SR 434	Maitland Blvd.	SR 436	2.00	Multimodal/Context		PE/CST	\$750,000
Alt. Springs						Sensitive Improvements			(PE only)
41		US 17/92	Lake Mary Blvd	SR 417	1.00	Widen to 6 Lanes		PD&E/PE/	\$500,000
Seminole Co.								ROW/CST	(PD&E only)
42		SR 500/US 441	at Plymouth Sorrento Rd.			Add Turn Lanes		PD&E/PE/	\$500,000
Orange Co.								ROW/CST	(PD&E/PE only)
43		SR 50	N. Tampa Ave.	Hughey Ave.	1.40	Multimodal/Context		PE/CST	\$750,000
Orlando						Sensitive Improvements			(PE only)
44		SR 500/US 441	SR 50	Clarcona-Ocoee Rd.	4.80	Convert roadway segment		PE/CST	\$750,000
Orlando						from rural to urban			(PE only)
45		SR 50	SR 435/Kirkman Rd.	N. Tampa Ave.	3.10	Multimodal/Context		PE/CST	\$500,000
Orlando						Sensitive Improvements			(PE only)
46		SR 434	SR 436	Montgomery Rd	2.50	Widen to 6 Lanes		PD&E/PE/	\$1,000,000
Seminole Co.								ROW/CST	(PD&E only)
47		SR 500/US 441	US 192	Osceola Pkwy.	2.25	Multimodal/Context		PE/CST	\$1,000,000
Osceola Co.						Sensitive Improvements			(PE only)

MetroPlan Orlando FY 2018/19-2029/30 Prioritized Project List Management & Operations Projects

Priority Number	Jurisdiction	Project Name or Designation	From	То	Length (Miles)	Work Description	Latest Project Phase Funded	Project Phase(s) Remaining Unfunded	Estimated Remaining Cost (Present-Day)
	Orange Co. Osceola Co. Seminole Co.	Traffic Signal Coordination	Regionwide			Coordinate traffic signal timing on various corridors	PE underway	CST	\$650,000
12	Orange Co.	Orange County Adaptive Signal System	US 441/SR 482 near Florida Mall			Deployment of adaptive signal control system		CST	\$1,500,000
2	Winter Springs	SR 434	at Winding Hollow Blvd.			Right turn deceleration lane	PE 2012/13	ROW/CST	\$250,000
3	Edgewood	Orange Ave.	Gatlin Ave.	Holden Ave.	0.10	Intersection enhancement	PE 2012/13	ROW/CST	\$425,000
4	Altamonte Springs	Maitland Blvd. (westbound)	Maitland Summit Blvd.	SR 434 off-ramp	0.50	Add auxiliary lane	PE 2012/13	ROW CST	\$500,000 \$1,500,000
5	Kissimmee	John Young Pkwy.	at Oak St.			Intersection rechannelization		ROW CST	\$400,000 \$1,500,000
63	Seminole Co.	SR 426	at Mitchell Hammock Rd.			Intersection improvements		CST	\$425,000
73	Osceola Co.	Osceola Pkwy.	at Dyer Blvd.			Add westbound left turn lane, northbound right turn lane, & signal		CST	\$400,000
8	Orange Co.	Vineland Ave.	at SR 535			Intersection improvements		PE CST	\$500,000 \$1,500,000
9	Orange Co.	Corporate Blvd.	at Alafaya Tr.			Intersection improvements		PE CST	\$200,000 \$500,000

The traffic signal coordination project is a high-priority project that will need to be funded in the near future. The TTC recommended including this project at the top of the M&O list without a priority number since this is an ongoing project from year to year.

X-8

April 2014

② The Orange County Adoptive Signal System project had been included in the FY 2016/17-2029/30 PPL and it was assumed that the project would be funded in the TIP, so the project was not included in the FY 2017/18-2029/30 PPL. However, the project was never funded in the TIP, and, as a result, the project has been reinstated in the FY 2018/19-2029/30 PPL and moved to the #1 priority on the M&O list so it will be next in line for funding.

⁽³⁾ It is anticipated that, in the near future, priorities #6 and 7 will be funded through construction in FY 2013/14 in the Five Year Work Program/TIP. Once this funding is programmed, these projects can be removed from the PPL and the projects ranked lower on the list will be able to move up.

MetroPlan Orlando FY 2018/19-2029/30 Prioritized Project List Management & Operations Projects

Priority Number	Jurisdiction	Project Name or Designation	From	То	Length (Miles)	Work Description	Latest Project Phase Funded	Project Phase(s) Remaining Unfunded	Estimated Remaining Cost (Present-Day)
10	Orange Co.	Charlin Pkwy.	at Fort Jefferson Blvd. Connector Road			Intersection improvements		PE CST	\$250,000 \$400,000
11	Orange Co.	Powers Dr.	at North Ln.			Intersection improvements		PE CST	\$200,000 \$500,000
12	Orlando	Citywide Pedestrian Traffic Signals	throughout City of Orlando			ADA Traffic Signal System Improvement (including audible pedestrian signals)		CST	\$2,500,000
13	Orange Co.	Orange County ATMS Phase 3	throughout Orange County			Expansion of ATMS		Design/Build	\$3,300,000
14	Orange Co.	Fort Christmas Rd.	at Wheeler Rd.			Intersection improvements		CST	\$1,000,000
15	Orange Co.	Wallace Rd.	at Dr. Phillips Blvd.			Intersection improvements		PE	\$200,000
16	Orange Co.	Barber Park Access Rd.	at Gatlin Ave.			Intersection improvements		PE CST	\$136,000 \$1,000,000
17	Winter Springs	SR 434	at Tuskawilla Rd.			Safety, operational, & pedestrian improvements	PE 2012/13	CST	\$500,000
18	Orlando	City of Orlando ATMS	throughout City of Orlando			System Engineering Management Plan		PE	\$200,000
19	Osceola Co.	Poinciana Blvd.	at Old Tampa Hwy.			Add southbound lane & signalization		CST	\$1,080,000
20	Seminole Co.	Fiber Expansion Project	Various Links			ITS/Fiber Project		Design/Build	\$1,100,000
21	Orlando	City of Orlando ATMS	Traffic Management Center			Upgrade TMC		Design/Build	\$300,000

MetroPlan Orlando FY 2018/19-2029/30 Prioritized Project List Management & Operations Projects

Priority Number	Jurisdiction	Project Name or Designation	From	То	Length (Miles) Work Description	Latest Project Phase Funded	Project Phase(s) Remaining Unfunded	Estimated(1) Remaining Cost (Present-Day)
22	Kissimmee	Cabinet Upgrades	City of Kissimmee - V	arious locations in	20 traffic signal cabinet		PE	\$60,000
			US 192/John Youn	g Pkwy. vicinity	upgrades		CST	\$700,000
23	Seminole Co.	CR 419	at Lockwood Blvd.		Intersection improvement		CST	\$275,000
24	Seminole Co.	SR 434	at Sand Lake Rd		Intersection improvement		CST	\$650,000
25	Orlando	City of Orlando ATMS	Throughout City of Orlando		Travel Time System		PE	\$200,000
							CST	\$500,000
26	Osceola Co.	County Adaptive Travel Time System	Various Corridors		ITS Adaptive System Equipment		PE	\$100,000
							CST	\$1,000,000
27	Osceola Co.	Cypress Pkwy.	at Pleasant Hill Rd.		Mast Arm Signal		CST	\$200,000
28	Orange Co.	Orange County ATMS Phase 4	throughout Orange County		Expansion of ATMS		Design/Build	\$3,691,000
29	Seminole Co.	Seminole County ATMS	throughout Seminole County		Expansion of ATMS		Design/Build	\$3,119,000
30	Orlando	City of Orlando ATMS	throughout City of Orlando		Expansion of ATMS		Design/Build	\$3,876,000
31	Osceola Co.	Osceola County ATMS	throughout Osceola County		Expansion of ATMS		Design/Build	\$1,313,000
32	Kissimmee	City of Kissimmee ATMS Phase 1			15 ATMS traffic signals		CST	\$2,000,000
33	Orange Co.	Waterford Lakes Pkwy.	at Lake Cypress Cir.		Intersection improvement		PE CST	\$75,000 \$150,000

Management & Operations Projects

Priority Number	Jurisdiction	Project Name or Designation	From	То	Length (Miles)	Work Description	Latest Project Phase Funded	Project Phase(s) Remaining Unfunded	Estimated(1) Remaining Cost (Present-Day)
34	Orange Co.	Woodbury Rd.	at Lake Underhill Rd.			Intersection improvement		PE	\$200,000
								CST	\$910,000
35	Orange Co.	Woodbury Rd.	at Waterford Lakes Pkwy.			Intersection improvement		PE	\$75,000
								CST	\$150,000
36	Orange Co.	Woodbury Rd.	at Golfway Blvd.			Intersection improvement		PE	\$200,000
								CST	\$480,000
37	Orange Co.	Woodbury Rd.	at SR 50			Intersection improvement		PE	\$150,000
								CST	\$360,000
38	Orange Co.	Sand Lake Rd.	at Sandpoint Blvd.			Intersection improvement		PE	\$150,000
39	Orange Co.	Curameng Dr.	at Dean Rd.			Intersection improvement		PE	\$150,000
								CST	\$500,000

Bicycle and Pedestrian Projects

Priority Number	Project Type	Project Sponsor	Project Name or Designation	From	То	Length (Miles)	Work Description	Latest Project Phase Funded	Project Phase(s) Remaining Unfunded	Estimated Remaining Cost (Present-Day)
				Projects to clo	ose gaps in the Coast-to-Co	ast Trail				
	RST	Seminole Co.	Rinehart Rd. Path	CR 46A	SR 46	0.88	Shared Use Path/Sidewalk		PE/CST	\$300,000
①	RST	Orange Co.	Pine Hills Trail Ph. 3	Clarcona-Ocoee Rd.	Orange/Seminole Co. Line	3.00	Shared Use Path		PE/ROW/CST	\$9,948,000
Φ	RST	Orange Co.	Clarcona-Ocoee Trail	Pine Hills Trail	Hiawassee Rd.	1.50	Shared Use Path		PE/ROW/CST	\$4,371,600
1	CDTC	Caminala Ca	Favort City Flamoutom Cabacl	an Camadan D	d C Wassey Dd	0.52	Cidevalle		DE /CCT	\$2.4E_000
Į.	SRTS	Seminole Co.	Forest City Elementary School	on Camden R	d. & Wessex Rd.	0.52	Sidewalks		PE/CST	\$345,090
2	SRTS	Osceola Co.	Ventura Elementary School	•	rom Boggy Creek Rd. entura Blvd.	0.79	Sidewalk		PE/CST	\$145,372
3	SRTS	Osceola Co.	Highlands Elementary School	on Green Meadow Ci	r. & N. Beaumont Ave.	0.46	Sidewalks		PE/CST	\$95,856
4	SRTS	Osceola Co.	East Lake Elementary School		rom Turnberry Reserve biscayne Rd.	0.36	Sidewalk		PE/CST	\$141,617
5	SRTS	Seminole Co.	Spring Lake Elementary School		Ave., Lynchfield Ave., nson Dr., & Trinity Ave.	1.04	Sidewalks		PE/CST	\$399,525
6	SRTS	St. Cloud	Michigan Ave. Elementary School	along 17th S	t. in St. Cloud	0.83	Sidewalk		PE/CST	\$421,756

Note: The BPAC recommends that 20% of MetroPlan Orlando's set-aside of Surface Transportation Program (SU) funds for bicycle & pedestrian projects and Transportation Alternative (TALU) funds be set aside each year for Safe Routes to School projects (#1-8). The BPAC also recommends that statewide and district-wide TALU funds be directed toward regionally significant trail projects.

① The Rinehart Road Path, Pine Hills Trail Phase 3 and Clarcona-Ocoee Trail projects will help close the gaps in the Coast-to-Coast Trail system within the MetroPlan Orlando area. As a result, the BPAC considers these to be high-priority projects, and is recommending that these projects be placed at the top of the bicycle & pedestrian section of the PPL without priority numbers, since they are candidates for special funding that could become available, and will not be competing for SU funds with the other projects on the list.

Bicycle and Pedestrian Projects

Priority Number	Project Type	Project Sponsor	Project Name or Designation	From	То	Length (Miles)	Work Description	Latest Project Phase Funded	Project Phase(s) Remaining Unfunded	Estimated Remaining Cost (Present-Day)
7	SRTS	Casselberrry	Casselberrry Elementary School		Queens Mirror Cir. & on Lost Lake Ln.	0.01	Sidewalks		PE/CST	\$85,000
8	SRTS	Osceola Co.	Koa Elementary School	on Koa St. from New Ca	astle Ave. to Laurel Ave.	0.72	Sidewalk		PE/CST	\$251,352
9a	RST	Orlando	Shingle Creek Trail Phase 2	Sand Lake Rd.	Oak Ridge Rd.	2.25	Shared Use Path	PE 2011/12	ROW/CST	\$3,000,000
9c	RST	Orange Co.	Shingle Creek Trail Phase 3b	Orange/Osceola Co. Line	Town Loop Blvd.	2.00	Shared Use Path	PE 2011/12	ROW/CST	\$4,000,000
9d	RST	Osceola Co.	Shingle Creek Trail Phase 4	Wellington Woods Cir.	Orange/Osceola Co. Line	2.60	Shared Use Path	PE 2012/13	ROW/CST	\$3,000,000
9e	RST	Kissimmee	Shingle Creek Trail Phase 5	Lake Toho City Trail	Wellington Woods Cir.	0.78	Shared Use Path	PE 2012/13	ROW/CST	\$3,000,000
10	RST	Orlando	Orlando Urban Trail	over SR 50		0.15	Pedestrian Overpass		PE/CST	\$4,000,000
11	RST	Oviedo	Florida National Scenic Trail Connections	Lockwood Road	Harrison Street	1.00	Sidewalk along Evans St., CR 419 & Reed Ave.		PE/CST	\$300,000
12	Mobility	Kissimmee	Downtown Kissimmee Streetscape Phase 1	Broadway Ave. from Ne Sproule Ave. from Chur	eptune Rd. to Ruby Ave. rch St. to Broadway Ave.	0.42	Streetscape		PE/CST	\$3,708,000
13	Mobility	Winter Park	St. Andrews Trail	Cady Way Trail	Aloma Ave.	0.50	Shared Use Path		PE/CST	\$1,800,000
14	RST	Orange Co.	West Orange Trail Phase 4	Rock Springs Rd./ Welch Rd. Intersection	Kelly Park & Wekiva Springs State Park	6.80	Shared Use Path		PE/CST	\$5,175,000
15	Mobility	Oviedo	Pine. Ave. Sidewalks			0.60	Sidewalks connecting streets & Cross Seminole Trail		PE/CST	\$308,466
16	Mobility	LYNX	LYNX Systemwide Bicycle Parking				Bike racks & lockers at various LYNX stops		PE/CST	\$269,000

X-13 April 2014

Bicycle and Pedestrian Projects

Priority Number	Project Type	Project Sponsor	Project Name or Designation	From	То	Length (Miles)	Work Description	Latest Project Phase Funded	Project Phase(s) Remaining Unfunded	Estimated Remaining Cost (Present-Day)
17	Mobility	Maitland	Maitland & Eatonville Bicycle Wayfinding				Bicycle route & wayfinding signage		PE/CST	\$252,000
18	Mobility	Orlando	Orlando Main Street District Plans	,	ege Park, Downtown 'illage, & Mills/50		Develop plans for bicycle & pedestrian improvements		PE	\$300,000
19	Mobility	Kissimmee	Central Ave. Bike & Ped Project	Martin Luther King Blvd.	Donegan Ave.	1.50	Improve bicycling & walking conditions		PE/CST	\$3,000,000
20a	Mobility	Kissimmee	Downtown Kissimmee Streetscape - Phase 2	Dakin Ave Church St. to Broadway Ave. Monument Ave Church St. to Broadway Ave.		0.15	Streetscape		PE/CST	\$2,200,000
20b	Mobility	Kissimmee	Downtown Kissimmee Streetscape - Phase 3		n st. to Broadway Ave. rch st. to Pleasant St.	0.20	Streetscape		PE/CST	\$2,200,000
21a	Mobility	Orlando	Edgewater Dr. Streetscape	Lakeview St.	Par St.	1.50	Streetscape & bicycle & pedestrian improvements		PE	\$1,000,000
21b	Mobility	Orlando	Edgewater Dr. Streetscape	Lakeview St.	Par St.	1.50	Streetscape & bicycle & pedestrian improvements		CST	\$4,000,000
22a	Mobility	Orange Co.	Orange Blossom Trail Pedestrian Enhancement Phase 2a	30th St.	Gore St.	1.40	Upgrade sidewalks; remove impediments; correct ADA violations		PE/CST	\$3,904,000

Note: Due to the high cost estimates for priorities #20, 21 and 22, the Bicycle & Pedestrian Advisory Committee (BPAC) approved the establishment of a cost cap for the bicycle & pedestrian projects in the Prioritized Project List. Based on the cap adopted by the BPAC, any new project beginning with the FY 20015/16-2029/30 List with a cost estimate greater than \$4 million will be broken into phases of not more than \$4 million per phase. As a result of this action, the original project limits of priorities #20, 21 and 22 were split into phases, and this action applies to all future projects on the list.

Bicycle and Pedestrian Projects

Priority Number	Project Type	Project Sponsor	Project Name or Designation	From	То	Length (Miles)	Work Description	Latest Project Phase Funded	Project Phase(s) Remaining Unfunded	Estimated Remaining Cost (Present-Day)
22b	Mobility	Orange Co.	Orange Blossom Trail Pedestrian Enhancement Phase 2b	Church St.	SR 50	0.90	Upgrade sidewalks; remove impediments; correct ADA violations		PE/CST	\$2,500,000
23	Mobility	Winter Springs	Town Center Sidewalks			0.93	Connector paths & sidewalks along various streets in Winter Springs Town Center		PE/CST	\$292,363
24	Mobility	Casselberry	US 17/92 to Sunset Connector			0.20	Shared Use Path		PE/CST	\$300,000
25	Mobility	Winter Springs	North Village Connectivity			1.40	Sidewalks along various streets in Winter Springs		PE/CST	\$296,204
26	Mobility	Casselberry	Southcot Dr. Sidewalk	Sunset Dr.	Lake Triplett Dr.	0.25	Sidewalk & shared lane markings		PE/CST	\$300,000
27	Mobility	Oviedo	Lake Jessup Ave. Sidewalks	Mitchell Hammock Rd.	Artesia St.	2.00	Sidewalks		PE/CST	\$193,000
28	Mobility	Kissimmee	Downtown Kissimmee Path Connector	US 192	Martin Luther King Blvd.	0.45	Shared Use Path		PE/CST	\$147,500
29	Mobility	Orlando	Citywide Pedestrian Safety Crossing Improvements		Crosswalks along . & Michigan St.		Crosswalks		PE/CST	\$300,000
30	Mobility	St. Cloud	St. Cloud Sidewalks	_	ve., Vermont Ave. nbian Ave.	1.45	Sidewalks		PE/CST	\$294,073
31	Mobility	Osceola Co.	Partin Settlement Rd. Sidewalk	Shady Ln.	Fennel Slough	0.43	Fill sidewalk gap & bridge over canal		PE/CST	\$162,500

Bicycle and Pedestrian Projects

Priority Number	Project Type	Project Sponsor	Project Name or Designation	From	То	Length (Miles)	Work Description	Latest Project Phase Funded	Project Phase(s) Remaining Unfunded	Estimated Remaining Cost (Present-Day)
32	Mobility	Longwood	Longwood East Pedestrian Corridors Segments 3 & 4	on Church Av	re. & Grant St.	0.60	Widen substandard sidewalks		PE/CST	\$210,000
33	Mobility	Longwood	Longwood South Pedestrian Corridors Segments 1 & 4	on Church Ave.	. & Warren Ave.	1.00	Widen substandard sidewalks		PE/CST	\$270,000
34	Mobility	Orlando	Orlando Southeast Trail	Medical City Area		1.40	Shared Use Path		PE/CST	\$3,000,000
35	RST	Orange Co.	Little Econ Trail Phase 3	Forsyth Rd.	SR 436	1.07	Shared Use Path with overpass at SR 436		PE/CST	\$4,000,000
36	Mobility	Casselberry	Sunset Dr. Livable Streets Improvement	Button Rd.	Oxford Rd.	1.10	Widen substandard sidewalk & add shared lane markings		PE/CST	\$1,704,555
37	Mobility	Longwood	CR 427	Orange Ave.	Bay Ave.	0.33	Widen sidewalks, on-street parking & streetscaping		PE/CST	\$650,000
38	RST	Sanford	Riverwalk Phase 3	Mangustine Ave.	Central Florida Zoo	2.35	Shared Use Path		PE/CST	\$4,000,000
39	RST	Seminole Co.	Lake Monroe Loop	along Mellonville	Ave. & Celery Rd.	3.60	Shared Use Path		PE/CST	\$3,000,000
40	Mobility	Orlando	Shingle Creek Trail Connector	along Metrowest B	Blvd. & Kirkman Rd.	0.74	Shared Use Path		PE/CST	\$300,000
41	Mobility	Longwood	Cross Seminole Trail Connector	along Grant St. from Timocuan Way to Orange Ave.		1.50	Shared Use Path & Shared Lane Markings		PE/CST	\$300,000
42	Mobility	Kissimmee	Emory Canal Trail South	John Young Pkwy.	Shingle Creek Trail	0.40	Shared Use Path		PE/CST	\$200,000
43	Mobility	Osceola Co.	International Dr.	SR 417	Gaylord Palms Hotel	0.54	Sidewalk		PE/CST	\$178,200
44	Mobility	St. Cloud	17th St.	Canoe Creek Rd.	Missouri Ave.	0.20	Sidewalk		PE/CST	\$62,694

X-16 April 2014

Bicycle and Pedestrian Projects

Priority Number	Project Type	Project Sponsor	Project Name or Designation	From	То	Length (Miles)	Work Description	Latest Project Phase Funded	Project Phase(s) Remaining Unfunded	Estimated Remaining Cost (Present-Day)
45	Mobility	Osceola Co.	Boggy Creek Rd.	Rustic Dr.	Narcoossee Rd.	0.52	Sidewalk		PE/CST	\$226,418
46	Mobility	Casselberrry	Oxford Rd./ Triplet Lake Dr.		riage Hill Dr./ Queen's Mirror Cir.	0.77	Shared Use Path & Shared Lane Markings		PE/CST	\$930,180
47	Mobility	Kissimmee	Emory Canal Trail North	Mabbette St. US 192	John Young Pkwy. Mabbette St.	1.89	Shared Use Path Bicycle Boulevard		PE/CST	\$580,200
48	RST	Orange Co.	Shingle Creek Trail Phase 3c	Town Loop Blvd.	Central Fla. Pkwy.	3.20	Shared Use Path		PE/CST	\$4,000,000
49	RST	Osceola Co.	Kissimmee-St. Cloud Connector	along C-Gate Canal from Neptune Rd. to East Lake Shore Blvd.		1.39	Shared Use Path		PE/CST	\$703,570
50	Mobility	Longwood	Florida Central Pkwy. Connector	along Fla. Central Pkwy., Bennett Dr. & Commerce Way from SR 434 to North Ln.		1.21	Sidewalk & Shared Lane Markings		PE/CST	\$800,000
51	RST	Orlando	Fill Gaps in Orlando Urban Trail	from Magnolia Ave. to Park Lake St. at Orange Ave. & from South St. to Orlando Health SunRail stop		1.28	Shared Use Path		PE/CST	\$4,000,000

Bicycle and Pedestrian Projects (Unranked)

Priority Number	Project Type	Project Sponsor	Project Name or Designation	From	То	Length (Miles)	Work Description	Latest Project Phase Funded	Project Phase(s) Remaining Unfunded	Estimated Remaining Cost (Present-Day)
	Mobility	Orlando	I-4 Pedestrian Bridge & Ivanhoe Gateway	New Hampshire St.	Ivanhoe Blvd.	0.30	Pedestrian Bridge across Lake Ivanhoe next to I-4		PE/CST	To be determined
@	Mobility	Longwood	Longwood East Pedestrian Corridors Segment 2	on Grant St. from Candyland Park to Orange Ave.		0.60	Widen substandard sidewalks		PE/CST	\$170,000
@	Mobility	Longwood	Longwood South Pedestrian Corridors Segment 2	on Church Ave. from Reiter Park to Transmission Line		1.00	Widen substandard sidewalks		PE/CST	\$230,000
②	Mobility	Longwood	Longwood South Pedestrian Corridors Segment 3	on Church Ave. & Rangeline Rd. from Transmission Line to E.E. Williamson Rd.		1.00	Widen substandard sidewalks		PE/CST	\$220,000

① The I-4 pedestrian bridge and SR 436 projects are unranked since the City of Orlando is requesting funding for the projects other than SU funds.

[®] These Longwood Pedestrian Corridor projects were added to the list as unranked by the BPAC since they did not meet the BPAC's minimum scoring requirements for prioritization but are considered to be important for linkage with the other Longwood Pedestrian Corridor projects (#32 and 33) and for their proximity to the Longwood SunRail station.

MetroPlan Orlando FY 2018/19-2029/30 Prioritized Project List Transit Projects

Project Ranking	Project Description	Estimated Remaining Cost (Present-Day)	Funding Sources	Responsible Agency	Consistent with Transit Development Plan?	Comments
1	Operating Assistance	\$1,000,000 \$478,000 \$9,038,000 \$127,300,000	DU (Sec. 5311) DS	LYNX	Yes	Fixed Route operating and ADA cost. Includes SunRail feeder service.
1	Capital Cost of Contracting	\$2,000,000	FTA Sec. 5307	LYNX	Yes	Federal assistance for the capital costs of contracting with private providers for demand-response and PickUpLine service.
1	Seniors/Individuals with Disabilities Program	\$1,500,000 \$500,000		LYNX	Yes	Enhanced mobility projects for the special needs of transit dependent populations beyond traditional public transportation and ADA complementary paratransit services.
1	Downtown Orlando Bus Rapid Transit System Expansion Project Development Phase	\$3,200,000	FTA Sec. 5309 Candidate Private, LF	LYNX/Orlando	Yes	North/South expansion of the Lymmo system in downtown Orlando. LPA adopted in 2012. Phase includes NEPA, Preliminary Engineering - survey, station areas, typical sections.
2	Purchase 44 Transit Coaches (including associated equipment and styling)	\$11,992,000 \$6,538,000 \$4,366,000		LYNX	Yes	New buses for replacement of retired buses and service expansion. Includes 60' buses.
2	Purchase 40 Commuter Vans	\$1,068,000 \$267,000	FTA Sec. 5307/5309 Cand. LF	LYNX	Yes	New vans for replacement of retired vans and service expansion.
2	Facility Improvements/Equipment	\$2,000,000 \$500,000		LYNX	Yes	Capital expenditures for upgrades to operating and administrative facilities. This includes the cost of depreciation of vehicles and maintenance facilities provided by private contractors for public transportation service during the contract period.
3	Associated Capital Maintenance and Support Equipment	\$13,000,000 \$3,250,000		LYNX	Yes	Associated support equipment needed to service and maintain the bus fleet.
4	Passenger Amenities	\$2,000,000	FTA, LF, Private	LYNX	Yes	Shelters, signs, benches, trash receptacles and kiosks throughout the region.

MetroPlan Orlando FY 2018/19-2029/30 Prioritized Project List Transit Projects

Project Ranking	Project Description	Estimated Remaining Cost (Present-Day)	Funding Sources	Responsible Agency	Consistent with Transit Development Plan?	Comments
4	Downtown Orlando Bus Rapid Transit System Expansion Construction Phase	\$32,000,000	To be determined	LYNX/Orlando	Yes	North/South expansion of the Lymmo system in downtown Orlando.
5	Corridor Express Service	\$500,000	LF, Private, FDOT Cand.	LYNX	Yes	Expanded express bus service along major corridors in the region. The corridors to be determined by 2012/13 corridor studies & Comprehensive Operations Analysis.
5	Community Circulator Service Point.Route Deviation	\$500,000	LF, Private FDOT / FTA	LYNX	Yes	Neighborhood/sub-regional bus service with the ability to deviate from a fixed route to accommodate customers, low-density areas & as feeders to workforce corridors in Vision 2030.
5	Bus Expansion Operational COA Enhancements	\$26,086,000	LF Candidate	LYNX	Yes	Funds to improve fixed route transit services as determined by the LYNX Comprehensive Operational Analysis.
5	SunRail Essential Buses (27)	\$11,039,000	FTA, LF, FDOT Candidate	LYNX	Yes	Commuter buses essential to support access to SunRail (within 3 miles of SunRail stations). These are replacement buses needed beyond what will be funded by SunRail.
5	SR 436 Corridor Premium Transit (BRT, LRT, etc) Alternatives Analysis Phase	\$1,500,000	FTA, FDOT, LF Candidate	LYNX	yes	Based on alternatives analysis study of potential forms of mobility, ie. BRT, LRT, etc., in the SR 436 corridor from Apopka to Orlando International Airport.
6	Marketing and Consumer Information	\$500,000	LF, Private FTA Sec. 5307	LYNX	Yes	Expanded customer information and marketing of transit services.
6	Intelligent Transportation Systems/ Customer Information Systems/ Travel Planning	\$3,250,000	LF, Private FDOT/FTA	LYNX	Yes	Continued implementation of capital equipment and software to support and implement new ITS initiatives.
7	Transit Centers/Super Stops	\$1,650,000 \$413,000		LYNX	Yes	Facilities to accommodate cross town bus routes and connection points for local and regional service.
8	Park-and-Ride Facilities	\$600,000	LF, Private	LYNX	Yes	Site selection, acquisition and construction of Park-&-Ride lot(s) for expanded express bus service.

MetroPlan Orlando FY 2018/19-2029/30 Prioritized Project List Transit Projects

Project Ranking	Project Description	Estimated Remaining Cost (Present-Day)	Funding Sources	Responsible Agency	Consistent with Transit Development Plan?	Comments
8	Kissimmee Intermodal Center	\$1,800,000	FDOT, LF	FDOT/Kissimmee/ Osceola Co.	Yes	Construction of parking garage.
8Ф	ITS Enhanced Circulator - Flex Bus Construction (Infrastructure)	\$3,783,000	Local/Private/Federal	Altamonte Springs Casselberry Longwood Maitland LYNX		Expansion of FlexBus within the 4-city service area beyond the 26 stations included in the demonstration project. Infrastructure would include shelters, kiosks, and GIS equipment for the buses.
8Ф	ITS Enhanced Circulator - Flex Bus Operations	\$3,648,580	Local/Private/FDOT/ Other Service Revenues	Altamonte Springs Casselberry Longwood Maitland		Operation of expansion of FlexBus service within the 4-city service area. Cost is estimated net annual cost using adjusted costs developed for initial service.
9	Innovation Way/Lake Nona/ Medical City/Osceola Co. NE Dist. LRT Corridor Engineering/Construction	To be determined	FDOT, LF, Private FDOT, FTA Cand.	FDOT	Yes	Alternative Analysis update, design and initial construction of the proposed leg of the LRT system from International Drive to the Innovation Way/Lake Nona/Medical City/Osceola Co. NE District corridor. Subject to availability of funding. PD&E funded in 2014/15.
9	US 441 Corridor	To be determined	FDOT, LF, Private FDOT, FTA Cand.	FDOT		Alternatives Analysis for potential commuter rail service in the US 441 corridor from downtown Orlando to Tavares and Eustis in Lake Co. PD&E funded in 2014/15.
9	Livable/Sustainable Development Support	\$500,000	FTA Sec. 5309	LYNX	Yes	Facility and customer enhancements and innovative services customized to address activity center needs. Projects to be determined.
9	East Colonial Corridor Premium Transit (BRT, LRT, etc)	\$20,000,000	FTA, FDOT, LF Candidate	LYNX		Based on alternatives analysis study of potential forms of mobility, ie. BRT, LRT, etc., in the SR 50 corridor from downtown Orlando to east of Alafaya Trail.

① No additional federal or state funding will be committed to the FlexBus project (beyond what has already been programmed for the demonstration project in the FY 2013/14-2017/18 TIP) without the review and approval of the MetroPlan Orlando Board.

April 2014 X-21

MetroPlan Orlando FY 2018/19-2029/30 Prioritized Project List Transit Projects

Project Ranking	Project Description	Estimated Remaining Cost (Present-Day)	Funding Sources	Responsible Agency	Consistent with Transit Development Plan?	Comments
9	West Colonial Corridor Premium Transit (BRT, LRT, etc)	\$20,000,000	FTA, FDOT, LF Candidate	LYNX	Yes	Based on alternatives analysis study in the SR 50 corridor from downtown Orlando to the Ocoee/Winter Garden area.
10	SR 436 Corridor Premium Transit (BRT, LRT, etc) Design/Construction Phases	\$15,000,000	FTA, FDOT, LF Candidate	LYNX	yes	Based on alternatives analysis study of potential forms of mobility, ie. BRT, LRT, etc., in the SR 436 corridor from Apopka to Orlando International Airport.
10	Kissimmee Corridor Premium Transit (BRT, LRT, etc)	\$12,000,000	FTA, FDOT, LF	LYNX	Yes	Based on alternatives analysis study in the US 441 corridor from SR 528 to south of US 192.
10	I-Drive Area Fixed Transit Circulator System Study	To be determined	FTA LF, Private	Orange Co.	Yes	Study to evaluate potential technologies that can be utilized in implementing a circulator transportation system in the vicinity of the Orange Co. Convention Center.
10	International Drive Area Intermodal Station	\$15,000,000	FTA/FDOT/LF	LYNX/Orange Co.	Yes	Design and construction of an intermodal station at International Drive and Canadian Court on property owned by Orange Co.
10	LRT from SR 528 to Central Pkwy. System Construction and Fixed Guideway Operating Costs	\$1,046,900,000	FTA, FDOT, LF	FDOT	Yes	Costs related to construction and operation of 20-miles of LRT from Altamonte Springs to Orlando to the Orange Co. Convention Center.
10	Fourth Operating Base - Phase II PE, Construction, Equipment	\$12,000,000 \$3,000,000	FTA Sec. 5309 Candidate LF	LYNX	Yes	Costs related to construction of satellite operating and maintenance base in the northern part of LYNX's service area.
10	US 192 BRT from Main St. in Kissimmee to Walt Disney World	\$5,000,000 (PE only)	To be determined	Osceola Co.	Yes	New BRT on US 192 from Main Street to Disney. Alternatives Analysis will be underway in a few months.
11	Kissimmee Circulator Service - Streetcar	\$1,500,000 (PE only)	To be determined	Kissimmee	Yes	New streetcar running from proposed SunRail stop location in Kissimmee and back.
12	South Corridor Alternatives Analysis Study	\$1,500,000	FTA, FDOT, LF	LYNX	Yes	Alternatives analysis study in the I-4 corridor from Central Florida Pkwy. to US 192 (also known as the Attractions Corridor).

April 2014 X-22

Section XI

MetroPlan Orlando Transportation Improvement Program Abbreviations & Acronyms

Abbreviations and Acronyms

Funding Codes - Federal:

AC Advanced construction funds for federally funded projects; combined with other federal funding

codes (Examples: ACIM, ACNH, ACSE, ACSU, etc.)

CM Federal Congestion Mitigation funds

DFTA FHWA funds transferred to FTA

DU FTA pass-through funds

EB Federal Equity Bonus funds

FAA Federal Aviation Administration funds

FCO Federal Fixed Capital Outlay funds

FTA Federal Transit Administration funds

FTAT FHWA Transfer to FTA

HPP Federal SAFETEA-LU High Priority Project funds

HRRR Federal High Risk Rural Road funds

HSP Federal Highway Safety Program funds

IM Federal Interstate Maintenance funds

NH Federal National Highway System funds for principal arterials

PL Federal planning funds

RED Federal redistribution of funds

RHH Federal Rail-Highway Crossings Hazard funds

SA Federal Surface Transportation Program funds with no population restrictions

SE Federal Surface Transportation Program Enhancement funds, which may be used for

bicycle/pedestrian projects, landscaping, historical preservation, etc.

SN Federal Surface Transportation Program funds - mandatory non-urban

SP Federal Railroad Protective Device funds

SR Federal Railroad Hazard Elimination funds

SR2E Federal Safe Routes to School funds - either infrastructure or non-infrastructure

SR2S Federal Safe Routes to School Infrastructure funds

SU Federal Surface Transportation Program funds for urban areas with a population of over 200,000

which may be used for highway, transit or bicycle/pedestrian projects at the discretion of the MPO

TALT/TALU Federal Transportation Alternative Funds

TIMP Federal Transportation Improvement funds

Funding Codes - State:

BRP State Bridge Replacement funds

BRRP State Bridge Repair and Rehabilitation Program funds

CIGP State County Incentive Grant Program funds

D Unrestricted State Primary funds

DDR State District Dedicated Revenue funds

DDRF State District Dedicated Revenue matching funds

DEMW State Environmental Mitigation funds - Wetlands

DI State Inter/Intrastate Highway funds

DIH State Designated In-House funds

DIRS State funds for advanced acquisition of intrastate corridors

DIS State funds for projects on Strategic Intermodal System (SIS) facilities

DPTO State Public Transportation Office funds

DS State Primary funds for highways and public transit

DSB5 State funds for Beachline Expressway

GMR State General Revenue funds for projects on Strategic Intermodal System (SIS) facilities

LF Local funds used for federal/state funded projects

LFF Local funds for matching the federal allocation

LFP Local funds for participating

PKBD Turnpike District Master Bond fund

PKLF Local support for Turnpike District projects

PKYI Turnpike District funding for new turnpike facility improvements

PKYR Turnpike District funding for rehabilitation/resurfacing, correcting deficiencies of existing facilities

RBRP Reimbursable State Bridge Replacement funds

SIB1 State Infrastructure Bank funds

TDDR State Transportation Disadvantage funds - DDR use

TDTF State Transportation Disadvantage Trust Fund

TO05 Toll Operations - Beachline Expy. (east)

TO11 Toll Operations - OOCEA System

TM11 State maintenance funds for Orlando-Orange County Expressway Authority facilities

TRIP State Transportation Regional Incentive Program funds which require a 50% funding match from

local governments and operating agencies

Funding Codes - Local:

CF Construction Funds (Orlando-Orange County Expressway Authority)

CGTF Constitutional Gas Tax funds (Osceola County)

CRA Community Redevelop Agency fund (Orange County)

Gas Tax Local Option Gas Tax funds (Orange County)

GCOF General Capital Outlay funds (Osceola County)

IFT Transportation Impact Fees (City of Orlando)

LAP Local Agency Program

LFS Local funding sources (Osceola County)

LOGT Local Option Gas Tax (Seminole County)

LOST Local Option Sales Tax (Osceola County)

NSP Non-System Project funds (Orlando-Orange County Expressway Authority)

OCST One-cent Sales Tax (Seminole County)

OF Other Funds (City of Orlando)

RIF Road Impact Fees (Seminole County)

R&R Renewal & Replacement funds (Orlando-Orange County Expressway Authority)

TIF Transportation Impact Fees (Orange & Osceola Counties); Tax Increment Financing (City of

Orlando)

TIFCF Transportation Impact Fee Capital Fund (Osceola County)

Project Phase Abbreviations:

CST Construction -- highway project phase

DSB Design/build

ENV Environmental Mitigation - FDOT highway project phase pertaining to filing permits with the St.

Johns Water Management District and the Florida Department of Environmental Protection

regarding the acquisition of environmentally sensitive land for highway improvements.

INC Incentive funds paid to contractors by FDOT for early project completion

MISC Miscellaneous

MNT Maintenance

OPS Operations

PD&E Project Development and Environment Study -- the project phase scheduled prior to preliminary

engineering for highway projects

PE Preliminary Engineering (design) -- highway project phase

PLN Planning

RCA Roadway Conceptual Analysis (Orange County)

ROW Right-of-Way Acquisition

RRU Relocation of Railroad Utilities

Agency and Committee Abbreviations:

BPAC Bicycle/Pedestrian Advisory Committee

CAC Citizens' Advisory Committee

CFRTA Central Florida Regional Transportation Authority (operates under the name LYNX)

FAA Federal Aviation Administration

FDOT Florida Department of Transportation

FHWA Federal Highway Administration

FTA Federal Transit Administration

GOAA Greater Orlando Aviation Authority

MAC Municipal Advisory Committee

MPO Metropolitan Planning Organization

OOCEA Orlando-Orange County Expressway Authority

TDLCB Transportation Disadvantaged Local Coordinating Board

TTC Transportation Technical Committee

Miscellaneous Abbreviations:

AA Alternatives Analysis

CMS Congestion Management System - projects that improve the traffic flow on existing roadways

without adding lanes to the roadways. May include such projects as intersection improvements,

adding turn lanes, etc.

CR County Road

DEIS Draft Environmental Impact Statement

ETDM Efficient Transportation Decision Making - a state program designed to initiate the social and

environmental review of major highway and rail projects at an earlier stage than was done

previously in order to alleviate potential conflicts before a project goes into production

FEIS Final Environmental Impact Statement

HOV High-Occupancy Vehicle -- special lanes on a limited access freeway set aside for vehicles with two or more occupants during morning and afternoon peak travel times ITS Intelligent Transportation System -- a system of safety and congestion management devices being utilized on I-4. Consists of surveillance cameras used by the Florida Highway Patrol to locate and clear accidents, etc., as well as electronic signs that notify drivers of traffic conditions. MAP-21 Moving Ahead for Progress in the 21st Century - Federal transportation bill signed into law in 2012 **OUATS** Orlando Urban Area Transportation Study -- the formal transportation planning process of the Orlando Urban area MPO SIS Transportation facilities considered by FDOT to be essential to Florida's economy, such as limited access freeways, major commercial airports, rail lines and stations, bus terminals, intermodal centers, waterways, seaports and spaceports State Road SR TIP Transportation Improvement Program