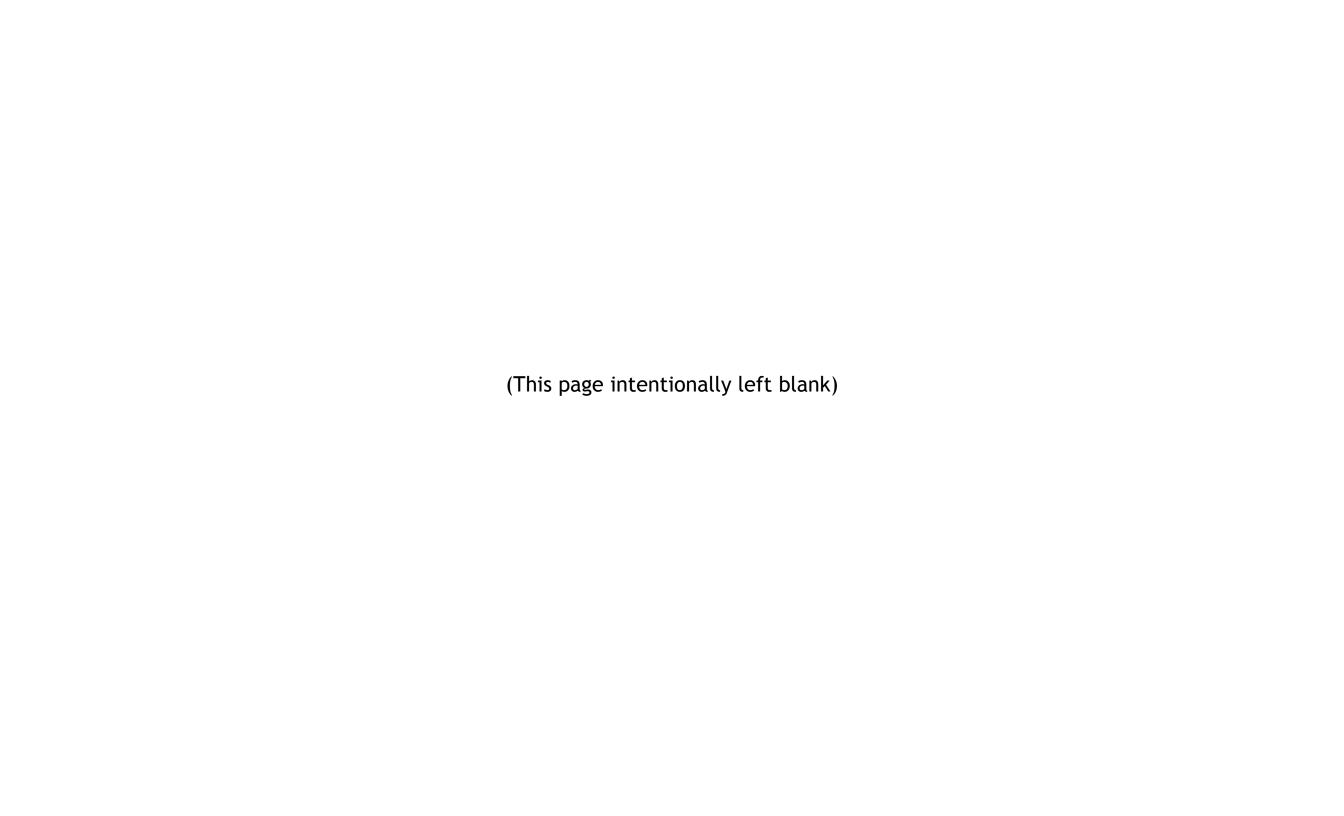
FY 2013/14 - 2017/18 Orlando Urban Area Transportation Improvement Program



Adopted July 10, 2013 (Updated September 2013)



FY 2013/14 - 2017/18

Orlando Urban Area

Transportation Improvement Program

Prepared By

MetroPlan Orlando

Adopted by the MetroPlan Orlando Board on July 10, 2013

(Updated September 2013)

This report was prepared under the FY 2012/13 Orlando Urban Area Unified Planning Work Program Element 1.3.2. It was financed by a grant through the U.S. Department of Transportation in conjunction with the Florida Department of Transportation and local governments of the Orlando Urban Area.

This data was developed for use by MetroPlan Orlando for planning purposes. MetroPlan Orlando is not liable for any direct, indirect, special, incidental or consequential damages (such as, but not limited to damages for loss of profits, business, savings or data) related to the use of this product or data, or its interpretation. This information is publicly available, and is provided with no warranty or promises of any kind whatsoever, expressed or implied, including warranties for merchantability or fitness for a particular purpose. While every effort is made to confirm the accuracy of the data and any analytical methods used to develop the data, no assurance of accuracy can be or is given. By using this data in any way, the User is acknowledging this limitation, and is agreeing to use the data at his or her own risk.



metroplan orlando

A REGIONAL TRANSPORTATION PARTNERSHIP

CERTIFICATION

STATE OF FLORIDA

COUNTY OF ORANGE

w

I HEREBY CERTIFY that the foregoing is a true and correct copy of Resolution No.13-15 approved in a regular meeting of the MetroPlan Orlando Board on July 10, 2013. The original copy of this document is on file in the Administrative Offices of MetroPlan Orlando, 315 East Robinson Street, Suite 355, Orlando, Florida.

IN WITNESS WHEREOF, I have hereunto set my hand and official seal of the MetroPlan Orlando Board, this 10th day of July, 2013.

By:

Lena E. Tolliver, Sr. Board Services Coordinator Board Services and Recording Secretary





metroplan orlando

A REGIONAL TRANSPORTATION PARTNERSHIP

RESOLUTION NO. 13-15

SUBJECT: ENDORSEMENT OF FY 2013/14-2017/18 TRANSPORTATION IMPROVEMENT PROGRAM

WHEREAS, MetroPlan Orlando is the organization designated by the Governor as being responsible, together with the State, for carrying out the provisions of 23 U.S.C. 134, as provided in 23 U.S.C. 104 (f) (3), and capable of meeting the requirements of Section 3 (a) (2) and (e) (1), and 4 (a), and 5 (9) (1) and (1) of the Federal Transit Act 49 U.S.C. 1602 (a) (2) and (e) (1), 1603 (a) and 1604 (9) (1) and (1); and

WHEREAS, the Transportation Improvement Program, including the annual element, shall be endorsed annually by the MetroPlan Orlando Board and submitted (1) to the Governor and the Federal Transit Administrator and (2) through the State to the Federal Highway Administrator as provided in 23 U.S.C. 450.316;

NOW, THEREFORE, BE IT RESOLVED by the MetroPlan Orlando Board that the FY 2013/14-2017/18 Orlando Urban Area Transportation Improvement Program is hereby endorsed as an accurate representation of the area's priorities as developed through a continuing, comprehensive planning process carried on cooperatively by the State and local communities in accordance with the provisions of 23 U.S.C. 134.

PASSED AND DULY ADOPTED this 10th day of July, 2013.

CERTIFICATE

The undersigned duly qualified and acting Chairman of the MetroPlan Orlando Board certifies that the foregoing is a true and correct copy of a Resolution adopted at a legally convened meeting of the MetroPlan Orlando Board.

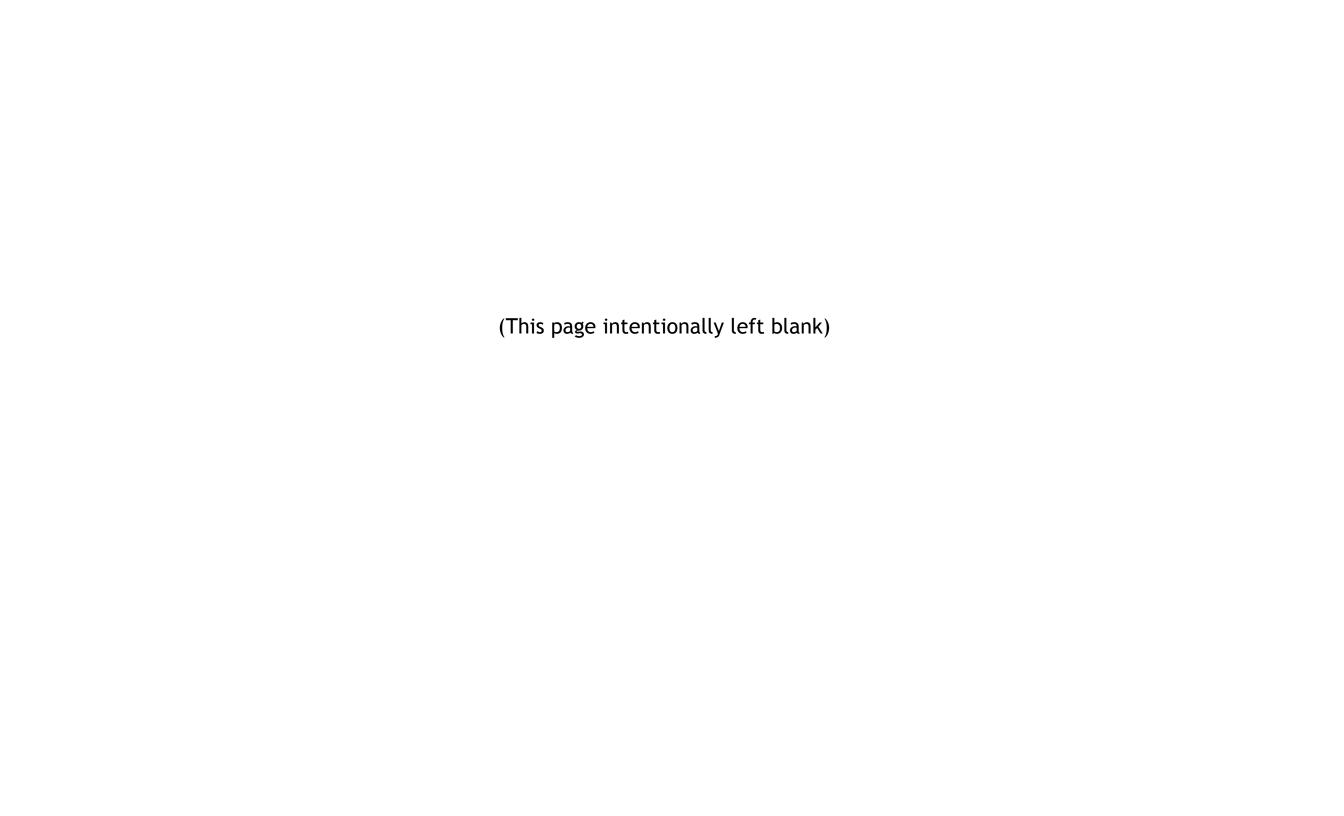
Honorable paisy W. Lynum, Chairman

Attest:

Lena E. Tolliver, Senior Board Services Coordinator and Recording Secretary

Table of Contents

Section Number		Page Number
I	Executive Summary	I-1
II	Financial Summary	II-1
III	Federal & State Funded Highway Projects	III-1
IV	Federal & State Funded Bicycle & Pedestrian Projects	IV-1
V	Locally Funded Highway Projects	V-1
VI	Aviation Projects	VI-1
VII	Transit Projects	VII-1
VIII	Transportation Disadvantaged Projects	VIII-1
IX	Transportation Planning Projects	IX-1
Χ	Abbreviations & Acronyms	X-1



Section I

MetroPlan Orlando Transportation Improvement Program Executive Summary

Executive Summary

I. Purpose of the TIP

The purpose of MetroPlan Orlando's Transportation Improvement Program (TIP) is to identify all federal and state funded transportation projects that have been scheduled for implementation in the Orlando Urban Area (Orange, Seminole and Osceola Counties) during the FY 2013/14-2017/18 time period. The projects listed in the TIP include improvements to the area's highway, transit, and aviation systems. Rail projects are also included. All regionally significant projects requiring FHWA or FTA approval are included in the TIP. Some locally funded projects are included as well, for information purposes, and the local governments and agencies in the area are contacted each year to obtain this information. The TIP also identifies the transportation disadvantaged projects, as well as the bicycle and pedestrian facilities, sidewalks, and other enhancement projects scheduled during this time period. The TIP has been prepared in accordance with Title 23 CFR Part 450 and Title 49 CFR Part 613.

II. Financial Plan

The TIP is financially constrained for each year in accordance with Title 23 CFR Part 450.324 (e and h). The federal and State-funded projects contained in the TIP are taken from the FDOT Five Year Work Program, which is financially constrained. The projects within the TIP are financially feasible, and the federally funded projects identified in the TIP can be implemented using current and proposed revenue sources based on FDOT's Tentative Five Year Work Program and locally dedicated transportation revenues.

III. Project Selection

The projects included in the TIP are priorities of MetroPlan Orlando, and have been drawn from MetroPlan Orlando's adopted Long Range Transportation Plan. The process used in prioritizing the projects is described below in Section V, and is consistent with federal requirements in 23 C.F.R. 450.330(c). These prioritized projects were approved by the MetroPlan Orlando Board in September 2012, and were forwarded to FDOT to be used in developing their FY 2013/14-2017/18 Tentative Five Year Work Program.

IV. Consistency with Other Plans

All projects included in the TIP have been drawn from MetroPlan Orlando's adopted Long Range Transportation Plan, as stated above. The TIP projects are consistent with the Florida Department of Transportation's (FDOT) Adopted Work Program. They are also consistent with the local transit authority's transit development plan, the local airport master plans, the local expressway authority's master plan, and the approved comprehensive plans of the local governments located within the Orlando Urban Area.

V. Project Priority Statement

The process of compiling each TIP begins with the development of the Prioritized Project List (PPL) the previous year. This document, which is updated each year, contains a list of unfunded highway, transit, and bicycle and pedestrian projects that have been prioritized for funding based on the criteria that are described in detail below. The FY 2017/18-2029/30 PPL, which was adopted by MetroPlan Orlando in September 2012, was used by FDOT in developing the FY 2013/14-2017/18 Tentative Five Year Work Program based on the priority of the projects. That Five Year Work Program was then used to develop this TIP.

Highway Projects

In preparing the highway section of the FY 2017/18-2029/30 PPL, the MetroPlan Orlando Board and its subsidiary committees developed a list of unfunded major highway projects that have been prioritized for funding based on their potential to help relieve traffic congestion in the area. The first list includes improvements to I-4 that are to be funded with Federal National Highway System (NHS) funds. The main project list includes improvements to several major state road arterials within the urban area. MetroPlan Orlando has determined that these projects can be implemented in a timelier manner if FDOT combines Federal Surface Transportation Program (SU) and State District Dedicated Revenue (DDR) funds in programming these projects.

A list of Management and Operations (M&O) projects is included in the list. These projects utilize such methods as intersection and traffic signal improvements to alleviate traffic congestion on a roadway without adding lanes. The M&O category includes projects related to incident management, Transportation Demand Management, and other management and operations activities. In addition, FDOT has targeted about \$30 million a year in state funds that are to be used for Project Development and Environment (PD&E) studies and design phases for new highway projects on the state road system in the MetroPlan Orlando area, and a list of candidate projects for these funds has been added to the PPL. These projects include traditional road widening projects, intersection improvements, and multimodal projects that utilize bicycle & pedestrian and transit facilities to improve traffic flow on constrained roadways without adding lanes.

The highway projects in the PPL were ranked based on the consideration of the following criteria:

- The ratio of the projected traffic volume versus the existing carrying capacity for each roadway that is proposed for improvement, with those roadways that are the most over-capacity generally having the highest rankings.
- The status of the right-of-way acquisition for a highway project, with those projects for which the right-of-way acquisition is already funded generally having a higher ranking.
- The functional classification of a roadway that is proposed for improvement; i.e. freeway/expressway, major arterial, minor arterial, etc., with the roadways having the higher functional classification generally being given a higher ranking.

Bicycle and Pedestrian Projects

The list of bicycle and pedestrian projects included in the PPL was prepared by MetroPlan Orlando's Bicycle and Pedestrian Advisory Committee based on the following criteria:

Expected facility usage

- Direct connection to transit
- Inclusion in local government bicycle plans
- Linkage with other bikeway facilities
- Connectivity to road network
- Bicycle & pedestrian Level of Service
- Readiness of project for construction

Transit Projects

The list of transit projects included in the PPL was prepared by LYNX based on the projects that are currently programmed in LYNX's Transportation Development Plan for FY 2017/18. LYNX staff ranked these projects by priority based on consideration of the following criteria:

- Basic service and program funding
- Service development projects
- Capital bus replacement/repair/maintenance
- Customer amenities
- Additional capital non-basic service related
- Systems development (ITS technology, etc.)
- Studies all levels (DEIS, etc)

Funding Allocation

For the purpose of the FY 2017/18-2029/30 PPL, MetroPlan Orlando's policy was to set aside \$500,000 a year in SU funds for the Road Ranger program. The remaining SU funding allocation for the transportation improvements will be allocated for FY 2017/18 based on a percentage split of 34% for highway projects, 31% for transit projects, 20% for Management and Operations projects, and 15% for bicycle and pedestrian projects.

As stated earlier, the projects included in the TIP are consistent with FDOT's Five Year Work Program, and are financially feasible based on the availability of the funds in each funding category. These projects represent the project priorities established by MetroPlan Orlando. The list of transportation projects in the PPL is reevaluated annually by the MetroPlan Orlando Board and its advisory committees.

VI. Regionally Significant Projects

The list of federal and state-funded highway projects considered by MetroPlan Orlando to be of regionally significant size and scope, along with their implementation status, is shown beginning on page I-12. In addition, the implementation of the projects contained in the TIP is monitored in reports published by FDOT on a quarterly basis.

VII. Previous Conforming Projects

This does not apply. The Orlando Urban Area is currently in attainment for all air pollutants, and has been since before the 1990 Clean Air Act Amendments were enacted.

VIII. Public Involvement

MetroPlan Orlando has a Citizens' Advisory Committee (CAC) that meets on a monthly basis. The members of the CAC are private citizens with an interest in the transportation issues affecting the area. These individuals receive information on transportation issues from the MetroPlan Orlando staff and other agencies, and provide input to the local governing bodies regarding these issues. The CAC assists the MetroPlan Orlando Board in developing transportation-related goals and objectives for shaping the urban environment, and also conducts public information programs. The meetings of the MetroPlan Orlando Board and its advisory committees are all open to the public, and provide opportunities for public comments. In addition, public hearings are held during the development of the Long Range Transportation Plan to give private citizens an opportunity to provide input on the Plan before it is approved by the MetroPlan Orlando Board. MetroPlan Orlando's public information process also includes such activities as publishing a transportation annual report, holding periodic news conferences and public hearings on transportation issues, and publishing transportation-related newsletters.

In regard to public involvement as related to the TIP, the TIP is reviewed and approved by the CAC, the Transportation Technical Committee (TTC), the Bicycle and Pedestrian Advisory Committee (BPAC), the Municipal Advisory Committee (MAC), and the MetroPlan Orlando Board at meetings that are open to the public. On June 24, 2013, the FY 2013/14-2017/18 TIP was presented at a public hearing before being adopted by the MetroPlan Orlando Board. The draft TIP was also made available on MetroPlan Orlando's web site. This meets the public hearing requirements of 49 U.S.C. Section 5307(c), and the public notice of public involvement activities and the time established for public review and comment on the TIP satisfies the program of projects requirements of the Federal Transit Administration's Urbanized Area Formula Program. In addition, FDOT presents the Five Year Work Program at a public hearing before the Work Program is adopted.

IX. Certification

The latest federal certification review of the transportation planning process in the Orlando Urban Area by FHWA and FTA was conducted in January 2011. It is anticipated that MetroPlan Orlando's next federal certification review will occur in 2015. The latest annual FDOT certification review for MetroPlan Orlando was conducted in February 2013.

X. Management and Operations

MetroPlan Orlando has included a Management and Operations (M&O) component in the Year 2030 Long Range Transportation Plan, which was adopted in August 2009. M&O projects are designed to get the greatest efficiency out of the existing transportation network. M&O strategies include such techniques as freeway ramp metering, frontage roads, parking management, freeway lane restrictions, and lane pricing. Other strategies include Intelligent Transportation System (ITS) techniques such as computerized traffic signals and advanced traveler information systems, as well as intersection improvements. The M&O strategies are being incorporated into the TIP as they become scheduled for implementation. As mentioned previously, a list of M&O projects is included each year in the PPL.

XI. Transportation Disadvantaged Services

As required under Chapter 427.015 of the Florida Statutes, MetroPlan Orlando serves as the designated official planning agency in coordinating transportation services for the transportation disadvantaged in Orange, Osceola and Seminole Counties.

XII. Amending the TIP

This TIP can be amended at any time during the year in which it is adopted. MetroPlan Orlando uses the criteria for amending the TIP included in the FDOT Metropolitan Planning Organization Program Management Manual. Under these criteria, the TIP must be amended if:

- The change adds new individual projects to the current TIP;
- The change affects air quality conformity;
- The change adversely impacts financial constraints;
- The change results in major scope changes; and/or
- The change removes or deletes an individually listed project from the TIP.

All amendments to the TIP are presented to MetroPlan Orlando's advisory committees for their recommendations, and to the Board for final approval. Once TIP amendments are approved by the MetroPlan Orlando Board, the amendments are incorporated into the adopted TIP shown on MetroPlan Orlando's web site, and the Board resolutions documenting the approval of the amendments are sent to FDOT staff.

In the case where a TIP amendment must be approved prior to the next MetroPlan Orlando Board meeting in order for the amended project to receive funding, the MetroPlan Orlando Board Chairman is authorized to approve the amendment and sign the corresponding resolution on behalf of the Board without having to call an emergency meeting of the Board. The Chairman's approval of the amendment will then be ratified at the next regularly scheduled Board meeting. This authorization was originally adopted by the MetroPlan Orlando Board on February 11, 2009 in order to enable the Chairman to approve amending the TIP to include a list of candidate projects for American Recovery and Reinvestment Act (ARRA) funds by the appropriate deadline. Since then, this authorization has been applied to other emergency TIP amendments as necessary.

During the TIP amendment process, members of the general public are provided opportunities to address their concerns about the requested amendments. At each advisory committee meeting or Board meeting where a TIP amendment is being requested, the meeting agenda includes a time for comments from the public on any action items on the agenda. Concerns about TIP amendments may be addressed at that time. If an individual has a concern about a TIP amendment but is unable to attend MetroPlan Orlando's regularly scheduled committee or Board meeting where the amendment will be acted on, that individual may send his or her comments to MetroPlan Orlando prior to the meeting through email or by phone. These comments will be entered into the meeting record for consideration by the committee or Board at the time they take action on the amendment.

XIII. TIP Format

In order to meet the federal requirements in 23 CFR 450.324(e)(2) for MPOs to show the total costs of the projects in their TIPs, MetroPlan Orlando's TIP is now formatted to include costs prior to, within, and beyond the five-year timeframe of the TIP. As a result, the spreadsheets in the TIP include the historic costs for each project prior to FY 2013/14 (if applicable), the funding programmed during the FY 2013/14-2017/18 timeframe of the TIP, and estimates of any future costs after FY 2017/18 (if applicable). These figures are added to show the total cost of the project.

The historic, current and future cost figures are provided by the Florida Department of Transportation for the federal and state funded projects and by local governments and agencies for locally funded projects. For those projects for which the historic or future costs are not known, the spaces for the historic or future and total cost figures are shown as "TBD" (to be determined).

Each project in the TIP that is specifically listed in the MetroPlan Orlando's 2030 Long Range Transportation Plan (LRTP) has a reference showing the LRTP page that provides the information necessary to locate the full project cost estimate and/or additional details regarding the project in the LRTP. The link to the LRTP is http://www.metroplanorlando.com/plans/long-range-transportation-plan/.

Some projects in the TIP have no specific reference in the LRTP and the LRTP designation in the TIP for those projects is shown as "Not in LRTP".

The projects in the TIP include projects on the Strategic Intermodal System (SIS). The SIS is a network of high priority transportation facilities which include interstate highways, major toll roads and other designated highways, as well as the state's largest and most significant commercial service airports, deepwater seaports, freight rail terminals, passenger rail and intercity bus terminals, rail corridors, waterways and the spaceport. Each project on the SIS will have a SIS identifier (*SIS Project*) in the far-left column on the TIP spreadsheet on which the project is located.

XIV. Federal Obligated Funds

In order to meet federal requirements for MPOs, MetroPlan Orlando annually publishes a list of transportation projects for which federal funds were obligated during the preceding federal fiscal year (October 1st through September 30th). The information for the FY 2011/12 document can be found at this link: http://www.metroplanorlando.com/files/view/federally_funded_transportation_projects_fy_2011_12.pdf

Transportation Improvement Program

Federal & State Funded Regionally Significant Highway Projects

Interstate Projects

Project <u>Number</u>	<u>Project Name</u>	<u>From</u>	<u>To</u>	Work Description	TIP Page #	Changes from FY 2012/13-2016/17 TIP
Orange County						
2424841	1-4	Kirkman Rd.	Orange/Seminole Co. Line	Project Manager Oversight	III-2	No change
2424847	I-4	S of SR 528/Beachline Expy.	SW of SR 435/Kirkman Rd.	Add 4 Managed Lanes	III-2	No change
2424848	1-4	Orange/Osceola Co. Line	S of SR 528/Beachline Expy.	Add 4 Managed Lanes	III-2	No change
Osceola County						
4314561	1-4	Polk/Osceola Co. Line	Orange/Osceola Co. Line	Add 4 Managed Lanes	III-3	No change
Seminole County						
2425924	1-4	1.0 mi. N of SR 434	Seminole/Volusia Co. Line	Add 4 Managed Lanes	III-3	No change
Orange & Seminole	Counties					
4321931	1-4	W of SR 435/Kirkman Rd.	E of SR 434	Add 4 Managed Lanes	III-3	PE added for 2013/14; construction added for 2014/15-2017/18
			State Hig	hway Projects		
Orange County						
2392033	SR 50	E of SR 417	Dean Rd.	Widen to 6 Lanes	III-4	No change
2392034	SR 50	Dean Rd.	E of Old Cheney Hwy.	Widen to 6 Lanes	III-4	No change
2392037	SR 50	E. Old Cheney Hwy.	SR 520	Widen to 6 Lanes	III-4	PE deferred from 2015/16 to 2017/18

Transportation Improvement Program

Federal & State Funded Regionally Significant Highway Projects

State Highway Projects

Project	Danie at Name	F	т.	Wards Danamintian	TID D #	Changes from
Number Orange County	<u>Project Name</u>	<u>From</u>	<u>To</u>	Work Description	TIP Page #	FY 2012/13-2016/17 TIP
or ange county						
2392663/2392664	SR 15/Hoffner Ave.	N of Lee Vista Blvd.	Conway Rd.	Widen to 4 Lanes	III-4	Construction added for 2016/17
2392665	SR 15/Narcoossee Rd.	Goldenrod Rd.	N of Lee Vista Blvd.	Widen to 4 Lanes	III-4	No change
2394221	SR 434/Forest City Rd.	SR 424/Edgewater Dr.	Orange/Seminole Co. Line	Widen to 6 Lanes	III-4	No change
2394962	John Young Pkwy. Ext.	Shader Rd.	SR 424/Edgewater Dr.	New 6-Lane Road	III-4	No change
2394963	SR 423/John Young Pkwy.	SR 50	Shader Rd.	Widen to 6 Lanes	III-4	No change
2395352	SR 50	E Ramps of Florida's Turnpike	Avalon Rd.	Widen to 6 Lanes	III-5	No change
2395353	SR 50	SR 429/Western Expy.	E of West Oaks Mall	Widen to 6 Lanes	III-5	No change
2395355	SR 50	E of West Oaks Mall	Good Home Rd.	Widen to 6 Lanes	III-5	Construction underway
4071434	SR 482/Sand Lake Rd.	Turkey Lake Rd.	Universal Blvd.	Widen to 6 Lanes	III-5	No change
4071435	SR 482/Sand Lake Rd.	Universal Blvd.	W of John Young Pkwy.	Widen to 6 Lanes	III-5	Construction deferred from 2015/16 to 2017/18
4071436	John Young Pkwy.	at SR 482/Sand Lake Rd.		Flyover	III-6	Construction fully funded in 2015/16
4242171	SR 414/Maitland Blvd.	I-4	Maitland Ave.	Widen to 6 Lanes	III-6	No change
4311635	SR 429/Wekiva Pkwy.	Morris Access Rd,	Lake/Orange Co. Line	New Road Construction	III-7	Construction underway
4336071	SR 50	over Econ River		Bridge Replacement	III-8	New Project

Transportation Improvement Program

Federal & State Funded Regionally Significant Highway Projects

State Highway Projects


Project <u>Number</u>	<u>Project Name</u>	<u>From</u>	<u>To</u>	Work Description	TIP Page #	Changes from <u>FY 2012/13-2016/17 TIP</u>
Osceola County						
2396821	US 192	Aeronautical Blvd.	Buddinger/Columbia Ave.	Widen to 6 Lanes	III-9	No change
2396831	US 192	Eastern Ave.	CR 532/Nova Rd.	Widen to 6 Lanes	III-9	No change
4184032	John Young Pkwy.	Portage St.	SR 530/US 192	Widen to 6 Lanes	III-9	ROW advanced from 2015/16 to 2014/15
4184033	John Young Pkwy.	Pleasant Hill Rd.	Portage St.	Widen to 6 Lanes	III-9	ROW added for 2016/17
4283282/4283283	Hoagland Blvd.	US 17/92	5th St.	Widen to 4 Lanes/Realign	III-10	No change
4332041	Carroll St.	E of John Young Pkwy.	Michigan Ave.	Widen to 4 & 6 Lanes	III-10	ROW added for 2017/18
4337221	Poinciana Pkwy.			New Road Construction (State Infrastructure Bank Loan)	III-10	New Project
Seminole County						
2401961	US 17/92	Shepard Rd.	Lake Mary Blvd.	Widen to 6 Lanes	III-11	Construction moved from 2016/17 to 2014/15
2402002	SR 429/46 (Wekiva Pkwy.)	Wekiva River Rd.	Orange Blvd.	New Road Construction	III-11	ROW added for 2014/15 & 2015/16; construction added for 2017/18
2402004	SR 429/46 (Wekiva Pkwy.)	Orange Blvd.	W of I-4	New Road Construction	III-11	ROW added for 2014/15
2402167	SR 46	SR 415	CR 426	Widen to 4 Lanes	III-11	No change
2402333	SR 434	I-4	Rangeline Rd.	Widen to 6 Lanes	III-11	No change
4044181	US 17/92	at SR 436		Grade Separated Interchange	III-12	No change

Transportation Improvement Program

Federal & State Funded Regionally Significant Highway Projects

State Highway Projects

Project <u>Number</u> Seminole County	<u>Project Name</u>	<u>From</u>	<u>To</u>	Work Description	TIP Page #	Changes from <u>FY 2012/13-2016/17 TIP</u>
4073551	SR 415	SR 46	Seminole/Volusia Co. Line	Widen to 4 Lanes	III-12	No change
4150302	SR 426/CR 419	at SR 434		Widen to 4 Lanes	III-12	No change
4193691	SR 436	at Red Bug Lake Rd.		Grade Separated Interchange	III-12	Construction underway
4315271	SR 46	Mellonville Ave.	SR 415	Widen to 4 Lanes	III-12	No change
			Turnpi	ike Projects		
Orange County						
4114061	Florida's Turnpike	Orange/Osceola Co. Line	SR 528/Beachline Expy.	Widen to 6 Lanes	III-13	No change



Section II

MetroPlan Orlando
Transportation Improvement Program
Financial Summary by
Funding Categories (\$000's)

MetroPlan Orlando Transportation Improvement Program

Financial Summary by Funding Categories (\$000's)

Funding Category (Funding Code)	2013/14	2014/15	2015/16	2016/17	2017/18	Totals
Federal Funding Categories						
Advance Construction Interstate Maintenance (ACIM)	4 = 4=				•	4.5.45
Orange Co.	4,545	0	0	0	0	4,545
Advance Construction Principal Arterials (ACNP)						
Orange Co.	12,387	134,260	363,760	111,928	202,173	824,508
Osceola Co.	0	1,870	2,920	0	0	4,790
Seminole Co.	4,483	1,950	3,110	0	0	9,543
Total	16,870	138,080	369,790	111,928	202,173	838,841
Congestion Mitigation (CM)						
Orange Co.	2,314	2,523	2,523	0	2,523	9,883
Pass-Through Funds from FTA (DFTA)						
Region (SunRail)	68,884	0	4,028	4,485	4,610	82,007
State Primary/Federal Reimbursement (DU)						
Orange Co.	1,122	1,153	1,184	1,218	1,268	5,945
Federal Aviation Administration (FAA)						
Orange Co.	8,625	0	0	0	0	8,625
Osceola Co.	2,520	0	3,600	0	0	6,120
Seminole Co.	17,550	0	0	10,500	0	28,050
Total	28,695	0	3,600	10,500	0	42,795
Federal Transit Administration (FTA)						
Orange Co.	32,068	32,318	20,318	4,000	1,000	89,704
FHWA Transfer to FTA (FTAT)						
Orange Co.	6,423	6,551	6,948	5,681	5,844	31,447
September 2013		II-2				

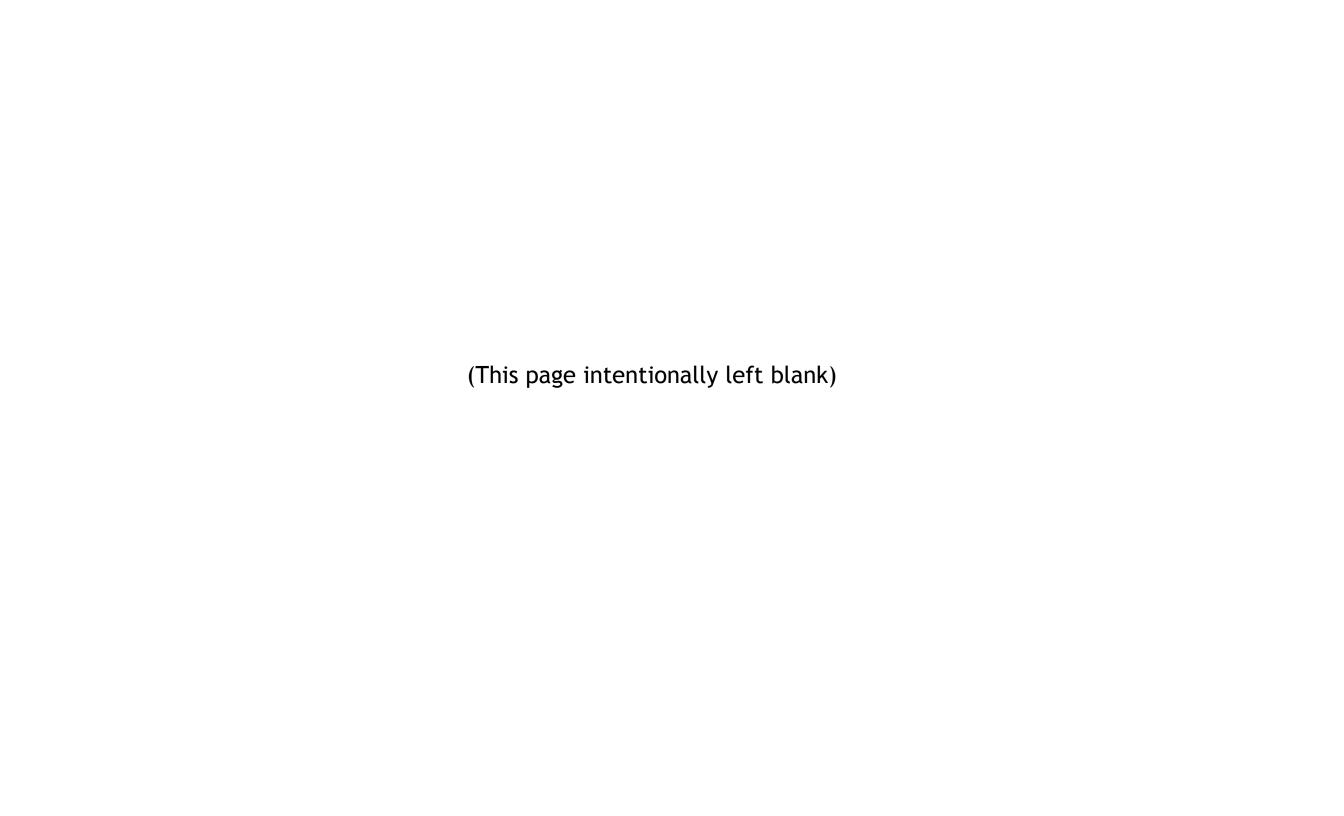
Funding Category (Funding Code)	2013/14	2014/15	2015/16	2016/17	2017/18	Totals
Federal Funding Categories (cont'd)						
Highway Safety Program (HSP)						
Orange Co.	4,767	11,000	11,000	11,000	11,000	48,767
Osceola Co.	186	0	1,411	0	0	1,597
Seminole Co.	0	514	´ 0	0	0	514
Total	4,953	11,514	12,411	11,000	11,000	50,878
National Highway Performance Program (NHPP, NHRE)						
Orange Co.	0	5,504	2,464	0	0	7,968
New Starts Transit Program (NSTP)						
Region (SunRail)	35,708	0	0	0	0	35,708
Planning (PL)						
Orange Co.	1,349	1,348	1,348	1,348	1,348	6,741
STP, Any Area (SA)						
Orange Co.	818	19,472	5,301	862	6,707	33,160
Osceola Co.	0	0	20,874	0	5	20,879
Seminole Co.	21,420	110	0	30	0	21,560
Total	22,238	19,582	26,175	892	6,712	<i>7</i> 5,599
STP over 200,000 Pop. (SU)						
Orange Co.	8,948	12,420	14,706	9,945	16,069	62,088
Osceola Co.	4,211	4,148	4,210	4,099	4,099	20,767
Seminole Co.	10,229	6,812	4,465	9,334	3,208	34,048
Total	23,388	23,380	23,381	23,378	23,376	116,903
Transportation Alternative Program (TALT, TALU)						
Orange Co.	2,603	1,583	2,639	4,138	1,902	12,865
Osceola Co.	396	657	396	396	395	2,240
Seminole Co.	1,027	398	0	0	0	1,425
Total	4,026	2,638	3,035	4,534	2,297	16,530
Total Federal Funds						
Orange Co.	85,969	228,132	432,191	150,120	249,834	1,146,246
Osceola Co.	7,313	6,675	33,411	4,495	4,499	56,393
Seminole Co.	54,709	9,784	7,575	19,864	3,208	95,140
Region (SunRail)	104,592	0	4,028	4,485	4,610	117,715
Total	252,583	244,591	477,205	178,964	262,151	1,415,494
September 2013		II-3				

Funding Category (Funding Code)	2013/14	2014/15	2015/16	2016/17	2017/18	Totals
State Funding Categories						
State Bond Funds (BNBR, BNCA, BNDS, BNIR, BNPK)						
Orange Co.	20,000	0	0	0	0	20,000
Bridge Repair and Rehabilitation (BRP, BRRP, RBRP)						
Orange Co.	591	0	0	0	0	591
County Incentive Grant Program (CIGP)						
Orange Co.	0	0	7,173	0	25	7,198
Seminole Co.	0	0	417	0	0	417
Total	0	0	7,590	0	25	7,615
Unrestricted State Primary (D)						
Orange Co.	9,183	11,404	11,670	11,935	11,889	56,081
Osceola Co.	841	870	895	920	945	4,471
Seminole Co.	3,766	3,688	3,488	3,217	2,842	17,001
Region (SunRail)	410	350	350	350	350	1,810
Total	14,200	16,312	16,403	16,422	16,026	79,363
District Dedicated Revenue (DDR, DDRF)						
Orange Co.	35,252	69,579	71,473	66,220	41,415	283,939
Osceola Co.	8,622	37,137	482	3,396	21,174	70,811
Seminole Co.	7,071	54,352	4,501	3,394	13,671	82,989
Total	50,945	161,068	76,456	73,010	76,260	437,739
Inter/Intrastate Highway (DI)						
Seminole Co.	0	0	0	0	40,000	40,000
Region (SunRail)	0	1,511	0	10,398	8,146	20,055
Total	0	1,511	0	10,398	48,146	60,055
In-House Product Support (DIH)						
Orange Co.	666	8,634	1,389	241	100	11,030
Osceola Co.	595	593	331	30	162	1,711
Seminole Co.	0	2,266	195	0	1,007	3,468
Region (SunRail)	1,222	0	0	0	0	1,222
Total	2,483	11,493	1,915	271	1,269	17,431

Funding Category (Funding Code)	2013/14	2014/15	2015/16	2016/17	2017/18	Totals
State Funding Categories (cont'd)						
Strategic Intermodal System (DIS)						
Orange Co.	283	7,808	498	512	526	9,627
Osceola Co.	0	0	0	1,746	0	1,746
Region (SunRail)	13,807	0	10,941	0	0	24,748
Total	14,090	7,808	11,439	2,258	526	36,121
State Public Transportation Office (DPTO)						
Orange Co.	10,656	13,178	10,964	10,519	9,964	55,281
Osceola Co.	850	904	1,052	395	1,100	4,301
Seminole Co.	746	57	50	0	0	853
Region (SunRail)	18,001	12,847	5,200	5,200	6,200	47,448
Total	30,253	26,986	17,266	16,114	17,264	107,883
Primary Highways and PTO (DS)						
Orange Co.	67,941	7,036	50,192	0	17,784	142,953
Osceola Co.	5,816	12,022	0	210	0	18,048
Seminole Co.	5,000	7,737	0	0	15,700	28, <i>4</i> 37
Region (SunRail)	2,000	2,000	1,000	1,000	0	6,000
Total	80,757	28,795	51,192	1,210	33,484	195,438
Weighs Stations (DWS)						
Osceola Co.	0	659	0	0	0	659
Growth Management for SIS (GMR)						
Orange Co.	0	0	0	0	15,000	15,000
Seminole Co.	0	0	0	0	4,400	4,400
Total	0	0	0	0	19,400	19,400
Fixed Capital Outlay (FCO)						
Orange Co.	695	0	0	552	26,588	27,835
State Infrastructure Bank Loan (SIB1)						
Osceola Co.	42,182	0	0	0	0	42,182
Strategic Economic Corridors (STED)						
Seminole Co.	0	149,466	119,615	34,814	68,537	372,432
September 2013		II-5				

Funding Category (Funding Code)	2013/14	2014/15	2015/16	2016/17	2017/18	Totals
State Funding Categories (cont'd)						
State Toll Road/Turnpike Funds						
Orange Co.	17,168	14,562	14,288	13,570	13,193	72,781
Osceola Co.	0	4,100	32,651	874	1,370	38,995
Seminole Co.	12,402	93,969	33,646	2,482	37,482	179,981
Total	29,570	112,631	80,585	16,926	52,045	291,757
Transportation Regional Incentive Program (TRIP)						
Orange Co.	558	0	0	0	0	558
Seminole Co.	54	0	7,714	0	0	7,768
Total	612	0	7,714	0	0	8,326
Total State Funds						
Orange Co.	162,993	132,201	167,647	103,549	136,484	702,874
Osceola Co.	58,906	56,285	35,411	7,571	24,751	182,924
Seminole Co.	29,039	311,535	169,626	43,907	183,639	737,746
Region (SunRail)	35,440	16,708	17,491	16,948	14,696	101,283
Total	286,378	516,729	390,175	171,975	359,570	1,724,827
Local Funding Categories						
Local Funds for Federal/State Projects (LF, LFD, LF	F, LFP, LFR, LFRF)					
Orange Co.	148,468	146,930	136,260	118,684	218,343	768,685
Osceola Co.	670	814	3,388	13,818	8,153	26,843
Seminole Co.	4,148	2,969	2,943	2,651	7,333	20,044
Region (SunRail)	47,382	9,346	11,665	13,121	14,491	96,005
Total	200,668	160,059	154,256	148,274	248,320	911,577
Other Local Funds						
Orange Co.	243,493	276,205	257,466	46,455	3,950	827,569
Osceola Co.	7,906	17,388	9,331	204,802	95,021	334,448
Seminole Co.	14,670	13,715	0	0	0	28,385
Total	266,069	307,308	266,797	251,257	98,971	1,190,402

Funding Category (Funding Code)	2013/14	2014/15	2015/16	2016/17	2017/18	Totals
Local Funding Categories						
Total Local Funds						
Orange Co.	391,961	423,135	393,726	165,139	222,293	1,596,254
Osceola Co.	8,576	18,202	12,719	218,620	103,174	361,291
Seminole Co.	18,818	16,684	2,943	2,651	7,333	48,429
Region (SunRail)	47,382	9,346	11,665	13,121	14,491	96,005
Total	466,737	467,367	421,053	399,531	347,291	2,101,979
Total Programmed Funds	1,005,698	1,228,687	1,288,433	750,470	969,012	5,242,300
Total Non-Programmed Candidate Funds	27,359	29,390	41,143	13,606	13,914	125,412
Grand Total Funding	1,033,057	1,258,077	1,329,576	764,076	982,926	5,367,712



Section III

MetroPlan Orlando Transportation Improvement Program Federal & State Funded Highway Projects

Note: In order to meet the federal requirements for MPOs to include the total costs of the projects in their TIPs, MetroPlan Orlando's TIP is formatted to include the FY 2013/14-2017/18 cost figures, as well as the historic cost and estimated future cost of each project. For each TIP project that is also included in MetroPlan Orlando's 2030 Long Range Transportation Plan (LRTP), the project's LRTP page reference is shown in the column to the right of the project's Work Description column in the TIP. For more details on the TIP format, see page I-10 in the Executive Summary.

III-1

MetroPlan Orlando Transportation Improvement Program Interstate Highway Projects

Orange County

	Project Description						Historic			2013/14-2017/18 Project Status and Cost				Estimated			
FDOT Financial							Cost Prior to				(\$000's)				Future Cost After	Total Project	
Management Number	Project Name or Designation	From	То	Length (Miles)	Work Description	2030 LRTP Reference	2013/14 (\$000's)	2013/14	2014/15	2015/16	2016/17	2017/18	Funding Sources	_	2017/18 (\$000's)	Cost (\$000's)	Responsible Agency
2424841	I-4	W of SR 435/Kirkman Rd.	Orange/Seminole Co. Line	15.37	Metro Orlando Project	Tech. Rep. 3	· ,	5,520	520	520	520	500	ACNP	PE	, ,	, ,	FDOT
SIS Project					Manager Oversight	page 9		0	1,500	0	0	0	DDR	PE			
							28,246	20 5,540	20 2,040	<u>0</u> 520	<u>0</u> 520	<u>0</u> 500	<u>DIH</u> Total	PE	1,500	38,866	
2424847 SIS Project	I-4	S of SR 528/Beachline Expy.	W of SR 435/Kirkman Rd.	3.60	Add 4 Managed Lanes	Tech. Rep. 3	20	0	1,090 1,090	2,410 2,410		0	ACNP Total	PE	224,500	228,020	FDOT
						page 9	20	U	·			U			224,500	226,020	
2424848 SIS Project	I-4	Orange/Osceola Co. Line	W of SR 528/Beachline Expy.	5.65	Add 4 Managed Lanes	Tech. Rep. 3 page 9	20	<u>0</u> 0	<u>1,500</u> 1,500	<u>4,010</u> 4,010		<u>0</u> 0	ACNP Total	PE	301,200	306,730	FDOT
4084161	I-4 Master Plan	Countywide		24.67	Advance Right-of-Way	Tech. Rep. 3		20,000	<u>0</u>	<u>0</u>	0	<u>0</u>	BNIR	ROW			FDOT
SIS Project					Acquisition	page 9	368,069	20,000	0	0	0	0	Total		0	388,069	
4290791 SIS Project	I-4	Orange/Osceola Co. Line	E of SR 536	1.74	Resurfacing	Overview page 27	210	6,602 6,602	<u>0</u> 0	<u>0</u> 0	_	<u>0</u> 0	ACNP Total	CST	0	6,812	FDOT
4294841 SIS Project	1-4	Multiple Locations		0.07	Bridge Repair/Rehabilitation	Overview page 27	331	<u>10</u> 10	<u>0</u> 0	<u>0</u> 0	<u>0</u> 0	<u>0</u> 0	BRRP Total	CST	0	341	FDOT
4294931	I-4	at Eatonville Rd. Bridge		0.02	Bridge Repair/Rehabilitation	Overview		<u>47</u>	<u>0</u>	0	0	0	BRRP	CST			FDOT
SIS Project						page 27	395	47	0	0	0	0	Total		0	442	
4306441 SIS Project	1-4	E of SR 536	W of SR 528/Beachline Expy.	4.28	Resurfacing	Overview page 27	260	<u>0</u> 0	12,926 12,926	<u>0</u> 0	_	<u>0</u> 0	<u>ACNP</u> Total	CST	0	13,186	FDOT
4324531	1-4	SR 528/Beachline Expy.	SR 435/Kirkman Rd.	3.23	Resurfacing	Overview		265	0	0	0	0	ACNP	PE			FDOT
SIS Project						page 27	0	<u>0</u> 265	<u>0</u> 0	<u>5,150</u> 5,150		<u>0</u> 0	<u>ACNP</u> Total	CST	0	5,415	

III-2

MetroPlan Orlando Transportation Improvement Program Interstate Highway Projects Osceola County

Project Description								2013/14-2017/18 : Project Status and Cost							Estimated		
FDOT Financial							Cost Prior to	(\$000's)						Future Cost After	Total Project		
Management Number	Project Name or Designation	From	То	Length (Miles)	Work Description	2030 LRTP Reference	2013/14 (\$000's)	2013/14	2014/15	2015/16	2016/17		Funding Sources	Project Phases	2017/18 (\$000's)	Cost (\$000's)	Responsible Agency
4314561 SIS Project	I-4	Polk/Osceola Co. Line	Orange/Osceola Co. Line	7.89	Add 4 Managed Lanes	Tech. Rep. 3 page 9	10	<u>0</u> 0	1,870 1,870	2,920 2,920		<u>0</u> 0	<u>ACNH</u> Total	PE	70,930	75,730	FDOT
4324161 SIS Project	I-4	Ramps at World Dr.		4.88	Resurfacing	Overview page 27		110 0 0	0 0 0	0 11 331 <u>3,210</u>	0	0 0 0	DIH DDR DIH <u>SA</u>	PE CST CST CST			FDOT

Seminole County

2425924	I-4	E of SR 434	Seminole/Volusia Co. Line	8.99	Add 4 Managed Lanes	Tech. Rep. 3		<u>0</u>	<u>1,950</u>	3,110	<u>0</u>	<u>0</u>	<u>DIH</u>	PE			FDOT
SIS Projec						page 9	20	0	1,950	3,110	0	0	Total		455,000	460,080	
4290801	I-4	W of EE Williamson Rd.	W of Lake Mary Blvd.	2.11	Resurfacing	Overview		4,483	<u>0</u>	<u>0</u>	<u>0</u>	0	<u>ACNP</u>	CST			FDOT
SIS Projec		Overpass				page 27	117	4,483	0	0	0	0	Total		0	4,600	
SIS Projec		Overpass				page 27	117	4,483	o	0	0	0			0	4,600	

Orange & Seminole Counties

4321931	I-4	W of SR 435/Kirkman Rd.	E of SR 434	21.10	Add 4 Managed Lanes	Tech. Rep. 3		1,636	0	0	0	0	DIH	PE			FDOT
SIS Project						page 9		0	118,224	351,670	111,408	201,673	ACNP	CST			
								0	293	0	0	0	DIS	CST			
								0	10,928	0	0	0	PKYI	CST			
								0	149,466	119,615	34,814	50,000	STED	CST			
								0	3,080	3,144	3,209	3,276	D	CST			
								0	0	35,138	12,367	0	DDR	CST			
								0	0	34,476	0	12,777	DS	CST			
								0	0	0	0	75,000	LF	CST			
								<u>0</u>	11,000	11,000	11,000	11,000	HSP	CST			
							909,779	1,636	292,991	555,043	172,798	353,726	Total		4,536,868@	6,822,841	

The estimated future cost of \$4.537 billion for the I-4 ultimate project from west of Kirkman Road to east of SR 434 includes approximately \$349 million for the actual construction of the project from FY 2018/19 through FY 2020/21 and an additional \$4.188 billion in availability payments to the concessionaire to operate and maintain the facility from FY 2019/20 through FY 2053/54.

September 2013 III-3

MetroPlan Orlando Transportation Improvement Program <u>State Highway Projects</u>

Orange County

FDOT			Project Description				Historic Cost			Estimated Future Cost After	Total						
Financial Management	Project Name or			Length		2030 LRTP	Prior to 2013/14						Funding	Project	Cost After 2017/18	Project Cost	Responsible
Number	Designation	From	То	(Miles)	Work Description	Reference	(\$000's)	2013/14	2014/15	2015/16	2016/17	2017/18	Sources	-	(\$000's)	(\$000's)	Agency
2392033	SR 50	0.3 mi. E of SR 417	Dean Rd.	1.04	Widen to 6 Lanes	Tech. Rep. 3		9,000	9,000	9,000	9,000	9,000	DDR	Payback			FDOT
						page 36	69,473	9,000	9,000	9,000	9,000	9,000	Total		0	114,473	
2392034	SR 50	Dean Rd.	E. Old Cheney Hwy.	4.91	Widen to 6 Lanes	Tech. Rep. 3		21,505	0	0	0	0	LF	RRU			FDOT
						page 36		6,608 103	2,500	150 0	0	0	DDR DIH	CST CST			
								31,789	0	0	0	0	DIH	CST			
								<u>955</u>	<u>0</u>	<u>0</u>	<u>0</u>	<u>0</u>	<u>LF</u>	CST			
							6,212	60,960	2,500	150	0	0	Total		0	69,822	
2392037	SR 50	E. Old Cheney Hwy.	SR 520	5.27	Widen to 6 Lanes	Tech. Rep. 3		0	0	0	0	5,200	DDR	PE			FDOT
						page 11		<u>0</u>	<u>0</u>	<u>0</u>	<u>0</u>	<u>100</u>	DIH	PE			
							0	0	0	0	0	5,300	Total		22,300	27,600	
2392663	SR 15/Hoffner Ave.	N of Lee Vista Blvd.	W of SR 436	2.68	Widen to 4 Lanes	Tech. Rep. 3		0	0	0	17,732	0	DDR	CST			FDOT
						page 11	4 404	0	<u>0</u>	<u>0</u>	<u>165</u> 17,897	<u>0</u>	<u>DIH</u>	CST		22.222	
							4,491	0	ŭ				Total		0	22,388	
2392664	SR 15/Hoffner Ave.	W of SR 436	Conway Rd.	1.13	Widen to 4 Lanes	Tech. Rep. 3		0	· ·	0	5,956		DDR	CST			FDOT
						page 11	0	0	<u>0</u>	<u>0</u> 0	<u>56</u> 6,012		<u>DIH</u> Total	CST	0	6,012	
2392665	SR 15/Narcoossee Rd.	Lee Vista Blvd.	Goldenrod Rd.	0.96	Widen to 4 Lanes	Task Day 2		-	0	0	0	0		DOW		-,	FDOT
2372003	SK 15/Narcoossee Ka.	Lee vista biva.	dotaem od Ra.	0.70	widen to 4 Lanes	Tech. Rep. 3 page 11		558 <u>558</u>	0	<u>0</u>	0	0	LFP <u>TRIP</u>	ROW ROW			FDOT
						page	2,000		-	0	0	0	Total	110 11	0	3,116	
2394221	SR 434/Forest City Rd.	SR 424/Edgewater Dr.	Orange/Seminole Co. Line	2.09	Widen to 6 Lanes	Tech. Rep. 3		0	0	2,523	0	0	CM	ROW			FDOT
		<u>_</u>				page 11		0	0	475	0	0	DDR	ROW			
								0	0	197	0	0	DIH	ROW			
							1.636	0	0	2,319 5,514	<u>0</u>	<u>0</u>	<u>DS</u>	ROW	42.050	20,000	
							1,636		U	5,514	U	U	Total		12,850	20,000	
2394962	SR 423/434/	Shader Rd.	SR 424/Edgewater Dr.	1.85	New 6-Lane Road & Flyover at US 441	Tech. Rep. 3	04.740	270 270		<u>0</u> 0	0	<u>0</u>	DDR Tabal	DSB		04.000	FDOT
	John Young Pkwy. Ext.					page 11	86,719			_	0	ŭ	Total		0	86,989	
2394963	SR 423/John Young	SR 50	Shader Rd.	2.28	Widen to 6 Lanes	Tech. Rep. 3		0		316	5,922		DDR	ROW			FDOT
	Pkwy.					page 11		0	11 0	23 5,900	20 0	0	DIH DS	ROW ROW			
								130	0	0,750	0	0	DDR	ENV			
							2,414	1	292	6,239	5,942	ō	Total		14,340	29,357	

MetroPlan Orlando Transportation Improvement Program <u>State Highway Projects</u>

Orange County

From Males Mark Bescription Mark Bescription From From From From Males Mark Bescription Males Global Mark Bescription Males Global G			Project Description									Estimated						
Number Project Name or Designation Prom To (Miles) Work Description To (Miles) Work Desc	FDOT							Cost Prior to				(\$000's)				Future	Total	
Number Designation From To (Miles) Work Description Reference (5000's) 2012/14 2014/15 2016/17		Project Name or			Length		2030 LRTP							Funding	Project		-	Responsible
2395353 SR 50 SR 429/Western Expy.	_	•	From	То		Work Description	Reference	(\$000's)	2013/14	2014/15	2015/16	2016/17	2017/18	_	-	(\$000's)	(\$000's)	Agency
2395353 SR 50 SR 429/Western Expy.	2395352	SR 50	E Ramps of Florida's Turnpike	Avalon Rd.	1.27	Widen to 6 Lanes	-		<u>39</u>	<u>0</u>	0	<u>0</u>	<u>0</u>		CST			FDOT
Page 11 0 0 600 0 0 0 0 SA RBU 0 2.523 0 0 0 C CM CST 0 3.567 0 90 0 DRR CST 0 3.567 0 90 0 DRR CST 0 3.567 0 90 0 DR CST 0 9.735 0 0 0 0 LFP CST 0 9.735 0 0 0 0 DR CST 0 9.735 0 0 0 DR CST 0							page 36	15,960	39	0	0	0	0	Total		0	15,999	
Company Comp	2395353	SR 50	SR 429/Western Expy.	E of West Oaks Mall	2.56	Widen to 6 Lanes			0		•		0					FDOT
2395355 SR 50 E of West Oaks Mall W of Good Homes Rd. O.45 Wilden to 6 Lanes Tech. Rep. 3 page 11 16,678 S7 O 0 0 0 0 0 0 0 0 0 0 0 0 0 0 0 0 0 0							page 11		0			_	v					
Company Comp									0				U					
SR 482/Sand Lake Rd. W of John Young Pkwy. SR 482/Sand Lake Rd. Universal Blvd. W of John Young Pkwy. SR 482/Sand Lake Rd. Universal Blvd. W of John Young Pkwy. SR 482/Sand Lake Rd. Universal Blvd. W of John Young Pkwy. SR 482/Sand Lake Rd. Universal Blvd. W of John Young Pkwy. SR 482/Sand Lake Rd. Universal Blvd. W of John Young Pkwy. SR 482/Sand Lake Rd. Universal Blvd. W of John Young Pkwy. SR 482/Sand Lake Rd. Universal Blvd. W of John Young Pkwy. SR 482/Sand Lake Rd. Universal Blvd. W of John Young Pkwy. SR 482/Sand Lake Rd. Universal Blvd. W of John Young Pkwy. SR 482/Sand Lake Rd. Universal Blvd. W of John Young Pkwy. SR 482/Sand Lake Rd. Universal Blvd. W of John Young Pkwy. SR 482/Sand Lake Rd. Universal Blvd. W of John Young Pkwy. SR 482/Sand Lake Rd. Universal Blvd. W of John Young Pkwy. SR 482/Sand Lake Rd. Universal Blvd. W of John Young Pkwy. SR 482/Sand Lake Rd. Universal Blvd. W of John Young Pkwy. SR 482/Sand Lake Rd. Universal Blvd. W of John Young Pkwy. SR 482/Sand Lake Rd. Universal Blvd. W of John Young Pkwy. SR 482/Sand Lake Rd. Universal Blvd. W of John Young Pkwy. SR 482/Sand Lake Rd. Universal Blvd. W of John Young Pkwy. SR 482/Sand Lake Rd. Universal Blvd. W of John Young Pkwy. SR 482/Sand Lake Rd. Universal Blvd. W of John Young Pkwy. SR 482/Sand Lake Rd. Universal Blvd. W of John Young Pkwy. SR 482/Sand Lake Rd. Universal Blvd. W of John Young Pkwy. SR 482/Sand Lake Rd. Universal Blvd. W of John Young Pkwy. SR 482/Sand Lake Rd. Universal Blvd.									0									
2395355 SR 50 E of West Oaks Mall W of Good Homes Rd. 0.45 Widen to 6 Lanes Tech. Rep. 3 page 11 16,678 539 0 0 0 0 0 0 0 0 0									0		-	_	, i					
19,533 0 37,527 0 90 0 Total 0 57,1									0		0	0	0					
2395355 SR 50 E of West Oaks Mall W of Good Homes Rd. 0.45 Widen to 6 Lanes Tech. Rep. 3 page 11 16,678 539 0 0 0 0 Total 0 17,2									<u>0</u>				<u>0</u>	<u>SA</u>	CST			
A071434 SR 482/Sand Lake Rd. W of Turkey Lake Rd. Universal Blvd. 0.67 Widen to 6 Lanes Tech. Rep. 3 page 11 16,678 539 0 0 0 0 0 0 DIH PE PE PE PE PE PE PE P								19,533	0	37,527	0	90	0	Total		0	57,150	
4071434 SR 482/Sand Lake Rd. W of Turkey Lake Rd. Universal Blvd. 0.67 Widen to 6 Lanes Tech. Rep. 3 page 11	2395355	SR 50	E of West Oaks Mall	W of Good Homes Rd.	0.45	Widen to 6 Lanes	Tech. Rep. 3		<u>539</u>	<u>0</u>			<u>0</u>	DS	CST			FDOT
Page 11 385 0 0 0 0 0 DS PE							page 11	16,678	539	0	0	0	0	Total		0	17,217	
Mode	4071434	SR 482/Sand Lake Rd.	W of Turkey Lake Rd.	Universal Blvd.	0.67	Widen to 6 Lanes	Tech. Rep. 3				0	0	0	DIH	PE			FDOT
4071435 SR 482/Sand Lake Rd. Universal Blvd. W of John Young Pkwy. 2.13 Widen to 6 Lanes Tech. Rep. 3 page 11 0 652 0 0 0 10,500 LF RRU CST							page 11			0	-	-	v					
Mode									0	0			v					
Mode									0	0			v					
Mode									0	0								
Modern to 6 Lanes Mode									0	0			ŭ					
4071435 SR 482/Sand Lake Rd. Universal Blvd. W of John Young Pkwy. 2.13 Widen to 6 Lanes Tech. Rep. 3 page 11 0 0 0 0 0 0 0 0 0									<u>0</u>	0			0					
page 11								0	395	0			25			0	9,335	
0 0 0 100 DS RRU 0 0 0 0 10,500 LF RRU 0 0 0 0 0 2,523 CM CST 0 0 0 0 0 10,988 DDR CST 0 0 0 0 0 4,907 DS CST	4071435	SR 482/Sand Lake Rd.	Universal Blvd.	W of John Young Pkwy.	2.13	Widen to 6 Lanes	Tech. Rep. 3		0	10	0	0	0	DIH	PE			FDOT
0 0 0 10,500 LF RRU 0 0 0 0 10,500 CST 0 0 0 0 10,988 DDR CST 0 0 0 0 0 0 4,907 DS CST							page 11		0	652	0	0	v					
0 0 0 0 2,523 CM CST 0 0 0 0 10,988 DDR CST 0 0 0 0 0 4,907 DS CST									0	0	·							
0 0 0 10,988 DDR CST 0 0 0 4,907 DS CST									0	0	0	0						
0 0 0 4,907 DS CST									0	0	0	0						
									0	0	0	0						
									0	0	0	0	6,707	<u>SA</u>	CST			
								0	0	662	0	0				0	36,387	

September 2013

III-5

MetroPlan Orlando Transportation Improvement Program <u>State Highway Projects</u> Orange County

FDOT Financial			Project Description				Historic Cost			Project	3/14-2017 Status ar (\$000's)				Estimated Future Cost After	Total	
Management Number	Project Name or Designation	From	То	Length (Miles)	Work Description	2030 LRTP Reference	Prior to 2013/14 (\$000's)	2013/14 20	014/15	2015/16	2016/17	2017/18	Funding Sources	Project Phases	2017/18 (\$000's)	Project Cost (\$000's)	Responsible Agency
4071436	John Young Pkwy.	at SR 482/Sand Lake Rd.		2.07	Flyover	Tech. Rep. 3 page 11	20	0 0 <u>0</u> 0	0 0 <u>0</u> 0	7,173 7,644 <u>9,885</u> 24,702	0 0 <u>0</u> 0	<u>25</u>	DDR <u>LFP</u>	CST CST CST	0	24,772	FDOT/ Orange Co.
4167241	SR 50	Countywide		27.69	Advanced ROW Acquisition	Tech. Rep. 3 page 11	53,005	447 27,018 27,465	13,735 3,432 17,167	<u>0</u>	0 <u>0</u> 0	0	DDR <u>DS</u> Total	ROW ROW	0	97,637	FDOT
4242171	SR 414/Maitland Blvd.	1-4	Maitland Ave.	1.39	Widen to 6 Lanes	Tech. Rep. 3 page 11	783	25 <u>1,600</u> 1,625	0 <u>0</u> 0	<u>0</u>	0 <u>0</u> 0	0 <u>0</u> 0	<u>DS</u>	PE PE	TBD	TBD	FDOT
4246271	SR 436	SR 50	Orange/Seminole Co. Line	3.66	Lighting	Overview page 27	722	175 175	<u>0</u> 0		<u>0</u> 0	-		CST	0	897	Orange Co.
4248981	SR 551/Goldenrod Rd.	SR 552/Curry Ford Rd.	N of SR 408	1.94	Resurfacing	Overview page 27	570	2,314 151 68 1,035 312 3,880	0 0 0 0 0 <u>0</u>	0 0 0 0	0 0 0 0 0	0 0 0 0 0	CM DDR DIH HSP <u>SA</u> Total	CST CST CST CST CST	0	4,450	FDOT
4272281	SR 500/US 441	34th St.	SR 50	3.12	Resurfacing	Overview page 27	5,499	64 64	<u>0</u> 0	_	<u>0</u> 0	-		CST	0	5,563	FDOT
4288771	SR 482/Sand Lake Rd.	SR 527/Orange Ave.	W of SR 528	1.23	Resurfacing	Overview page 27	140	1,578 <u>36</u> 1,614	0 <u>0</u> 0	<u>0</u>	0 <u>0</u> 0	<u>0</u>	DIH	CST CST	0	1,754	FDOT
4289341	SR 15/Anderson St.	E of Mills Ave.	W of Hampton St.	0.47	Resurfacing	Overview page 27	119	82 13 <u>403</u> 498	0 0 <u>0</u> 0	0 <u>0</u>	0 0 <u>0</u>	0 0	DIH <u>SA</u>	CST CST CST	0	617	FDOT
4294951	Republic Dr.	over I-4		0.15	Bridge Repair/Rehabilitation	Overview page 27	417	34 34	<u>0</u> 0	_	<u>0</u> 0	1 -	BRRP Total	CST	0	451	FDOT
4306652	SR 500/US 441	W of Willow St.	Lake/Orange Co. Line	3.81	Pave Shoulders	Overview page 27	103	53 <u>604</u> 657	0 <u>0</u> 0	<u>0</u>	0 <u>0</u> 0	<u>0</u>	DIH <u>HSP</u> Total	CST CST	0	760	FDOT

September 2013

Orange County

FDOT			Project Description				Historic Cost				13/14-2017 ct Status ar (\$000's)				Estimated Future	Total	
Financial Management Number	Project Name or Designation	From	То	Length (Miles)	Work Description	2030 LRTP Reference	Prior to 2013/14 (\$000's)	2013/14	2014/15	2015/16	2016/17	2017/18	Funding Sources	Project Phases	Cost After 2017/18 (\$000's)	Project Cost (\$000's)	Responsible Agency
4306691	US 17/92	S of SR 423/Lee Rd.	S of Lake Ave.	0.90	Rigid Pavement Rehab.	Overview page 27	10	160 0 <u>0</u> 160	0 1,278 <u>69</u> 1,347	0 0 <u>0</u> 0	0 0	0 0 <u>0</u> 0	DDR DDR <u>DIH</u> Total	PE CST CST	0	1,517	FDOT
4306711	SR 536	W of I-4	SR 535	2.03	Resurfacing	Overview page 27	220	0 <u>0</u> 0	3,080 <u>69</u> 3,149	0 <u>0</u> 0	0	0 <u>0</u> 0	DDR <u>DIH</u> Total	CST CST	0	3,369	FDOT
4306731	SR 50	W of Sandy Creek Ln.	W of SR 520	5.22	Resurfacing	Overview page 27	306	0 0 <u>0</u> 0	5 69 <u>5,504</u> 5,578	0 0 <u>0</u> 0	0 0	0 0 <u>0</u> 0	DDR DIH <u>NHRE</u> Total	CST CST CST	0	5,884	FDOT
4306732	SR 50	St. Anne St.	Orange/Brevard Co. Line	3.61	Resurfacing	Overview page 27	377	0 0 0 <u>0</u>	1,915 69 5 <u>2,483</u> 4,472	0 0 0 <u>0</u>	0 0 0	0 0 0 0	DDR DIH DS <u>SA</u> Total	CST CST CST CST	0	4,849	FDOT
4307571	SR 527/Orange Ave.	S of Annie St.	N of Annie St.	0.14	Resurfacing	Overview page 27	639	31 31	<u>0</u> o	<u>0</u> 0		<u>0</u> 0	DDR Total	CST	0	670	FDOT
4309421	SR 50 & SR 520	Countywide		24.01	Signing/Pavement Markings	Overview page 27	60	112 <u>1,057</u> 1,169		0 <u>0</u> 0	<u>0</u>	0 <u>0</u> 0	DIH <u>HSP</u> Total	CST CST	0	1,229	FDOT
4311635 SIS Project	SR 429/Wekiva Pkwy.	Morris Access Rd.	Lake/Orange Co. Line	0.70	New Road Construction	Tech. Rep. 3 page 28	4,467	6,270 6,270	<u>0</u> o	<u>0</u> 0			<u>DS</u> Total	ROW	0	10,737	FDOT
4319891	Various State Roads			14.42	Drainage Improvements	Overview page 27	0	0 <u>0</u> 0	198 2,201 2,399	0 <u>0</u> 0	0	0 <u>0</u> 0	DIH <u>DS</u> Total	CST CST	0	2,399	FDOT
4324021	SR 500/US 441	S of Spring Blvd.	CR 437A/Central Ave.	3.89	Resurfacing	Overview page 27	40	160 0 0 <u>0</u> 160	0 0 0 0 <u>0</u>	0 451 11 <u>4,507</u> 4,969	0 0 0	0 0 0 0 0	DIH DIH DS <u>SA</u> Total	PE CST CST CST	0	5,169	FDOT

Orange County

FDOT			Project Description				Historic Cost				13/14-2017 tt Status ar (\$000's)				Estimated Future	Total	
Financial Management	Project Name or	_	_	Length	W 15	2030 LRTP	Prior to 2013/14	2042/44	2011/45	2045/44	204447	2017/18		Project	2017/18	Project Cost	Responsible
Number	Designation	From	То	(Miles)	Work Description	Reference	(\$000's)	2013/14		2015/16	2016/17	2017/18	Sources		(\$000's)	(\$000's)	Agency
4324071	SR 50	US 17/92	Shine Ave.	2.00	Resurfacing	Overview		337	0	0	0	0	DDR	PE			FDOT
						page 27		7	0	0	0	0	DIH	PE			
								0	0	12 8		0	NHRE DDR	RRU CST			
								0	0	o 278		0	DIH	CST			
								0	0	2,452		0	NHRE	CST			
							0	344	0	2,750		0	Total	CSI	0	3,094	
						_						_			_	5,57.	
4324081	SR 423/Lee Rd.	I-4	US 17/92	1.20	Resurfacing	Overview		229	0	0	0		DDR	PE			FDOT
						page 27		/	0	1,582	0	0	DIH DDR	CST CST			
								0	0	1,562 <u>179</u>		0	<u>DIH</u>	CST			
							0	_	0	1,761	0	0	Total	C31	0	1,997	
							Ů			,		ŭ			Ŭ	1,777	
4330651	SR 50	Dean Rd.	Old Cheney Hwy.	3.02	Lighting	Overview		<u>698</u>	<u>0</u>	<u>0</u>	_	-	<u>HSP</u>	CST			FDOT
					(Amendment - Sept. 2013)	page 27	0	698	0	0	0	0	Total		0	698	
4332611	SR 520	over Outfall		0.01	Bridge Repair/Rehabilitation	Overview		171	0	0	0	0	BRRP	CST			FDOT
						page 27		<u>2</u>	<u>0</u>	<u>0</u>	<u>0</u>	<u>0</u>	DIH	CST			
							6	173	0	0	0	0	Total		0	179	
4334231	SR 552/Curry Ford Rd.	E of SR 436	SR 551/Goldenrod Rd.	1.29	Resurfacing	Overview		195	0	0	0	0	DDR	PE			FDOT
	•				-	page 27		10	0	0	0	0	DIH	PE			
								0	0	5	0	0	DDR	CST			
								0	0	72		0	DIH	CST			
								<u>0</u>	<u>0</u>	1,402	<u>0</u>	<u>0</u>	DS	CST			
							0	205	0	1,479	0	0	Total		0	1,684	
4335381	SR 50 & SR 528	Countywide		0.07	Bridge Repair/Rehabilitation	Overview		329	0	0	0	0	BRRP	CST			FDOT
		,			• ,	page 27		2	0	0	0	0	DIH	CST			
								<u>5</u>	<u>0</u>	<u>0</u>	<u>0</u>	<u>0</u>	<u>DS</u>	CST			
							37	336	0	0	0	0	Total		0	373	
4336071	SR 50	over Econ River		1.08	Bridge Replacement	Overview		320	0	0	0	0	DDR	ENV			FDOT
.55557.	5 50	5,6, 25,,,,,,,			-//050 //05/000///	page 27		0	13,614	0	0	0	DDR	DSB			
						F 2		0	138	<u>0</u>	0	0	DIH	DSB			
							660	320	13,752	0	0	0	Total		0	14,732	

September 2013

III-8

FDOT			Project Description				Historic Cost				13/14-2017 ct Status an (\$000's)				Estimated Future	Total	
Financial Management Number	Project Name or Designation	From	То	Length (Miles)	Work Description	2030 LRTP Reference	Prior to 2013/14 (\$000's)	2013/14	2014/15	2015/16		2017/18	Funding Sources	Project Phases	Cost After 2017/18 (\$000's)	Project Cost (\$000's)	Responsible Agency
2396821	SR 500/US 192	Aeronautical Blvd.	Budinger/Columbia Ave.	3.97	Widen to 6 Lanes	Tech. Rep. 3 page 11	14,190	0 0 <u>0</u> 0	16,115 345 12,022 28,482	0 0 <u>0</u> 0	0 <u>120</u>	0 0 <u>0</u> 0	DDR DIH <u>DS</u> Total	CST CST CST	0	42,792	FDOT
2396831	SR 500/US 192	Eastern Ave.	CR 532/Nova Rd.	3.18	Widen to 6 Lanes	Tech. Rep. 3 page 11	8,368	0 0 <u>0</u> 0	13,907 164 0 0 14,071	0 0 <u>0</u> 0	0 <u>90</u>	0 <u>0</u>	DDR DIH <u>DS</u> Total	CST CST CST	0	22,529	FDOT
2397141	SR 600/US 17/92	W of Poinciana Blvd.	CR 535/Ham Brown Rd.	2.22	Widen to 4 Lanes	Tech. Rep. 3 page 11	5,489	1,000 5 0 0 0 0	5 0 0 0 0 0 0 0 0 0	0 0 0 0 0 0	0 0 0 0 0	0 0 1,085 325 19,658 <u>162</u> 21,230	DDR DIH DDR LF DDR DIH Total	PE PE RRU RRU CST CST	0	27,724	FDOT
4184032	John Young Pkwy.	Portage St.	SR 530/US 192	1.37	Widen to 6 Lanes	Tech. Rep. 3 page 23	6,747	1,003 130 130 48 1,823 0 0 0	0 0 0	0 0 0 0 0 0 0	0 0 0 0 29 <u>0</u>	0 0 0 0	DIH DS DIH DS DDR DDR DIH Total	PE PE ROW ROW CST	0	15,299	FDOT
4184033	John Young Pkwy.	Pleasant Hill Rd.	Portage St.	2.38	Widen to 6 Lanes	Tech. Rep. 3 page 11	0	2,600 50 0 0 2,650	0 0 0 0 0	0 0 0 <u>0</u>	0 1,967 <u>30</u>	0 0 <u>0</u>	DDR DIH DDR <u>DIH</u> Total	PE PE ROW ROW	40,470	45,117	FDOT
4218121	SR 500/US 441	N of US 192	N or Carroll St.	1.50	Funding Action	Tech. Rep. 3 page 23	0	0 <u>0</u> 0	0 0 0 0	0 <u>0</u> 0	<u>8,226</u>	0 <u>0</u> 0	LFP <u>LFP</u> Total	PE CST	0	9,976	FDOT
4218122	Proprtionate Share of DRI Funding				Funding Action	Tech. Rep. 3 page 23	0	<u>0</u> 0	<u>0</u> <u>0</u>	<u>0</u> 0		<u>0</u> 0	<u>LFP</u> Total	CST	0	2,796	FDOT

III-9

September 2013

Osceola County

Osceola County

			Project Description				Historic			Project :					Estimated		
FDOT Financial							Cost Prior to			((\$000's)				Future Cost After	Total Project	
Management Number	Project Name or Designation	From	То	Length (Miles)	Work Description	2030 LRTP Reference	2013/14 (\$000's)	2013/14 201	4/15	2015/16 2	2016/17	2017/18	Funding Sources	Project Phases	2017/18 (\$000's)	Cost (\$000's)	Responsible Agency
4283282	Hoagland Blvd.	N of Shingle Creek	5th St.	1.50	Widen to 4 Lanes/ Realignment	Tech. Rep. 3 page 21	0	<u>0</u> 0	<u>0</u> 0	11,771 11,771	<u>0</u> 0	<u>0</u>	_	ROW	16,120	33,779 ①	FDOT/ Osceola Co.
4283283	Hoagland Blvd.	US 17/92	N of Shingle Creek	1.50	Widen to 4 Lanes/ Realignment	Tech. Rep. 3 page 21	0	<u>0</u> 0	<u>0</u> 0	5,888 5,888	<u>0</u> 0	<u>0</u> 0	<u>SA</u> Total	ROW	0	5,888	FDOT/ Osceola Co.
4288671	SR 60	E of Hyatt Farms Rd.	W of Florida's Turnpike	19.84	Resurfacing	Overview page 27	255	4,597 371 3,863 8,831	0 0 <u>0</u> 0	0 0 <u>0</u> 0	0 0 <u>0</u> 0	0 0 0 0	DDR DIH <u>DS</u> Total	CST CST CST	0	9,086	FDOT
4303565	SR 60				Commercial Truck Weigh Station	Overview page 27	0	0 <u>0</u> 0	24 659 683	0 <u>0</u> 0	0 <u>0</u> 0	0 <u>0</u> 0	DIH <u>DWS</u> Total	CST CST	0	683	FDOT
4332041	Carroll St.	E of John Young Pkwy.	Michigan Ave.	1.50	Widen to 4 & 6 Lanes	Tech. Rep. 3 page 21	905	0 0 0 0 0	0 0 0 0 <u>0</u>	2,250 5 0 0 2,255	0 0 0 <u>0</u> 0	0 0 6,728 <u>5</u> 6,733	<u>SA</u>	PE PE ROW ROW	21,824	31,717	Osceola Co.
4337221	Poinciana Pkwy.				New Road Construction (State Infrastructure Bank Loan)	Amendment Approved 2/13/13	0	<u>20,000</u> 20,000	<u>0</u> 0	<u>0</u> 0	<u>0</u> 0	<u>0</u> 0	SIB1 Total	CST	0	20,000	FDOT

Φ The \$33.8 million total cost for the Hoagland Blvd. project includes the funding programmed for both projects 4283282 and 4283283.

Seminole County

			Project Description	1			Historic				13/14-2017 ct Status ar				Estimated		
FDOT Financial							Cost Prior to				(\$000's)				Future Cost After	Total Project	
Management	Project Name or			Length		2030 LRTP	2013/14						Funding	Project	2017/18	Cost	Responsible
Number	Designation	From	То	(Miles)	Work Description	Reference	(\$000's)	2013/14	2014/15	2015/16	2016/17	2017/18	Sources		(\$000's)	(\$000's)	Agency
2401961	SR 15/600/US 17/92	Shepard Rd.	Lake Mary Blvd.	3.65	Widen to 6 Lanes	Tech. Rep. 3		C	34,459	0		0	DDR	CST			FDOT
						page 11		<u> </u>	466	<u>0</u>		<u>0</u>	DIH	CST			
							6,288	0	34,925	0	94	0	Total		0	41,307	
2402002	SR 429/46	Wekiva River Rd.	Orange Blvd.	3.53	New Road Construction	Tech. Rep. 3		C	8,682	0	0	0	DDR	ROW			FDOT
SIS Project	(Wekiva Pkwy.)					page 28		0	1,270	0	0	0	DIH	ROW			
								0	6,507	0	0	0	DS	ROW			
								0	0	31,164	0	0	PKED	ROW			
								0	22,879	0	0	0	WKOC	ROW			
								0	0	0	0	10,072	DDR	CST			
									0	0	0	40,000	DI	CST			
									0	0	0	1,007	DIH	CST			
									0	0	0	15,700	DS	CST			
									0	0	0	35,000	PKED	CST			
									0	0		18,537	STED	CST			
							4 470	<u> </u>	0	<u>0</u>	_	20,000	WKOC .	CST		247 407	
							6,679	0	39,338	31,164	0	140,316	Total		0	217,497	
2402004	SR 429/46	Orange Blvd.	W of I-4	2.64	New Road Construction	Tech. Rep. 3		0	360	0	0	0	DIH	ROW			FDOT
SIS Project	(Wekiva Pkwy.)					page 28		0	1,180	0	0	0	DS	ROW			
								0	60,000	0	0	0	WKBL	ROW			
								0	8,192	0	_	0	WKOC	ROW			
								<u>0</u>	0	840		<u>0</u>	DDR	ENV			
							373	0	69,732	840	0	0	Total		248,933	319,878	
2402167	SR 46	SR 415	CR 426	7.39	Preliminary Engineering	Tech. Rep. 3		O	5,200	0	0	0	DDR	PE			FDOT
						page 11		<u> </u>	100	<u>0</u>	0	<u>0</u>	DIH	PE			
							0	0	5,300	0		0	Total		0	5,300	
2402333	SR 434	1-4	Rangeline Rd.	1.79	Widen to 6 Lanes	Tech. Rep. 3		<u>54</u>	<u>0</u>	0	0	<u>0</u>	TRIP	CST			FDOT/
						page 11	53,442		0	0	0	0	Total		0	53,496	Seminole Co.

Seminole County

FDOT			Project Description				Historic Cost				13/14-2017 ct Status ar (\$000's)				Estimated Future	Total	
Financial Management Number	Project Name or Designation	From	То	Length (Miles)	Work Description	2030 LRTP Reference	Prior to 2013/14 (\$000's)	2013/14	2014/15	2015/16	2016/17	2017/18	Funding Sources	Project Phases	Cost After 2017/18 (\$000's)	Project Cost (\$000's)	Responsible Agency
4044181	SR 15/600/US 17/92	at SR 436		0.50	Flyover	Tech. Rep. 3 page 11		200 913 7,125 3,327 1,268 128 21,268	0 6,415 0 0 0	0 0 0 0 0 0	0 0 5 0 0 30	0 0 0 0 0 0	DDR DDR SU DDR LF LFP SA	PE ROW ROW DSB DSB DSB			FDOT
4073551	SR 415	SR 46	Seminole/Volusia Co. Line	0.90	Widen to 4 Lanes	Tech. Rep. 3 page 11	46,356 16,410	34,229 <u>0</u> 0	6,415 30 30		0	0 0 0	Total DS Total	CST	0	87,035 16,440	FDOT
4150302	SR 434	Smith St.	Franklin St.	0.40	Widen to 4 Lanes	Tech. Rep. 3 page 11	12,356	0 0 0 0	0 0 0 0	417 136 195 <u>7,714</u> 8,462	0 0 <u>0</u>	0 0 0 0	CIGP DDR DIH TRIP Total	ROW ROW ROW	3,400	24,218	Oviedo
4193691	SR 436	Willshire Blvd.	Lake Howell Rd.	1.17	Flyover at Red Bug Lake Rd.	Tech. Rep. 3 page 11	51,469	<u>0</u> 0	80 80	0,402 0	<u>0</u>	0 0	DDR Total	CST	0	51,549	Seminole Co.
4207521	Wekiva Pkwy.	Countywide			Advanced Right-of-Way Acquisition	Tech. Rep. 3 page 28	18,814	5,000 5,000	<u>0</u> 0	<u>0</u> 0	_	<u>0</u> 0	<u>DS</u> Total	ROW	0	23,814	FDOT
4220151	SR 419/434	W of Jetta Pt.	N of Mitchell Hammock Rd.	3.72	Resurfacing	Overview page 27	3,503	<u>70</u> 70	<u>0</u> 0			<u>0</u> 0	DDR Total	CST	0	3,573	FDOT
4272591	SR 426	Pine Ave.	SR 434/Central Ave.	0.77	Resurfacing	Overview page 27	2,170	38 <u>0</u> 38	0 <u>20</u> 20	0 <u>0</u> 0	0	0 <u>0</u> 0	LF <u>SA</u> Total	CST CST	0	2,228	FDOT
4274171	SR 15/600/US 17/92	Lake Mary Blvd.	Airport Blvd.	0.96	Lighting	Overview page 27	595	<u>24</u> 24		<u>0</u> 0	11	<u>0</u> 0	<u>LF</u> Total	CST	0	619	FDOT/Sanford
4306751	SR 419/434	SR 419	Tuskawilla Rd.	2.21	Resurfacing	Overview page 27	125	0 <u>0</u> 0	2,394 <u>70</u> 2,464	0 <u>0</u> 0	<u>0</u>	0 <u>0</u> 0	DDR <u>DIH</u> Total	CST CST	0	2,589	FDOT
4315271	SR 46	Mellonville Ave.	SR 415	2.64	Funding Action (Reserved for 4-Laning)	Tech. Rep. 3 page 11	0	<u>0</u> o	<u>0</u> 0	4,000 4,000	_	<u>0</u> 0	<u>SU</u> Total	CST	0	4,000	FDOT

MetroPlan Orlando Transportation Improvement Program Florida's Turnpike Enterprise (FTE) Projects

Orange County

			Project Description				Historic				13/14-2017 ct Status ar				Estimated		
FDOT Financial							Cost Prior to				(\$000's)				Future Cost After	Total Project	
Management	Project Name or			Length		2030 LRTP	2013/14						Funding	Project	2017/18	Cost	Responsible
Number	Designation	From	То	(Miles)	Work Description	Reference	(\$000's)	2013/14	2014/15	2015/16	2016/17		Sources	Phases	(\$000's)	(\$000's)	Agency
4114061	Florida's Turnpike	Orange/Osceola Co. Line	SR 528/Beachline Expy.	5.77	Widen to 6 Lanes	Tech. Rep. 3		0	800	0	0	<u>0</u>	<u>PKYI</u>	ENV			FTE
SIS Project						page 28	9,269	0	800	0	0	0	Total		82,037	92,106	
4193271	Florida's Turnpike	Countywide		24.91	Canal Protection/Guardrail	Overview		0	200	0	0	0	PKYI	PE			FTE
SIS Project						page 27		<u> </u>	<u>0</u>	1,347	0	<u>0</u>	<u>PKBD</u>	CST			
							7	0	200	1,347	0	0	Total		0	1,554	
4290184	Florida's Turnpike	Orange/Osceola Co. Line	SR 528/Beachline Expy.	5.55	Resurfacing	Overview		1	0	0	0	0	PKYI	CST			FTE
SIS Project						page 27		3,909	<u>0</u>	<u>0</u>	<u>0</u>	<u>0</u>	<u>PKYI</u>	CST			
							0	3,910	0	0	0	0	Total		0	3,910	
4290185	Florida's Turnpike	Orange/Osceola Co. Line	SR 528/Beachline Expy.	5.55	Signing/Pavement Markings	Overview		0	216	<u>0</u>	0	<u>0</u>	<u>PKYI</u>	CST			FTE
SIS Project						page 27	0	0	216	0	0	0	Total		0	216	
4290186	Florida's Turnpike	Orange/Osceola Co. Line	SR 528/Beachline Expy.	5.55	Guardrail Improvements	Overview		1	0	0	0	0	PKYI	PE			FTE
SIS Project						page 27		234	<u>0</u>	<u>0</u>	<u>0</u>	<u>0</u>	<u>PKYI</u>	CST			
							0	235	0	0	0	0	Total		0	235	
4293262	Florida's Turnpike	at Orlando South		0.70	Signing/Pavement Markings	Overview		<u>12</u>	<u>0</u>	0	0	<u>0</u>	<u>PKYI</u>	CST			FTE
SIS Project		Interchange				page 27	0	12	. 0	0	0	0	Total		0	12	
4293312	Florida's Turnpike	at I-4 northbound exit ramp			Signing/Pavement Markings	Overview		0	33	0	0	<u>0</u>	<u>PKYI</u>	CST			FTE
SIS Project						page 27	0	0	33	0	0	0	Total		0	33	
4293322	Florida's Turnpike	at I-4 southbound exit ramp			Signing/Pavement Markings	Overview		10		<u>0</u>	0	<u>0</u>	<u>PKYI</u>	CST			FTE
SIS Project						page 27	0	10	0	0	0	0	Total		0	10	

MetroPlan Orlando Transportation Improvement Program Florida's Turnpike Enterprise (FTE) Projects

Osceola County

			Project Description	ı			Historic				13/14-2017 ct Status an				Estimated		
FDOT Financial Management	Project Name or			Length		2030 LRTP	Cost Prior to 2013/14				(\$000's)		Funding	Project	Future Cost After 2017/18	Total Project Cost	Responsible
Number	Designation	From	То	(Miles)	Work Description	Reference	(\$000's)	2013/14	2014/15	2015/16	2016/17		Sources	Phases	(\$000's)	(\$000's)	Agency
4034972 SIS Project	SR 429/Western Expy.	1-4	Sand Hill Rd.	1.87	New 4-Lane Expressway	Tech. Rep. 3 page 37	97,053	<u>0</u> 0	1,500 1,500	<u>0</u> 0	_	<u>0</u> 0	<u>PKYI</u> Total	Payback	0	98,553	FTE
4289711 SIS Project	SR 417/Southern Connector Extension			1.00	Bridge Painting	Overview page 27	7	0 0 <u>0</u>	0 0 <u>0</u>	0 0 <u>0</u>	186 0 <u>0</u> 186	0 29 <u>1,341</u> 1,370	PKYR PKYI PKYR Total	PE CST CST	0	1,563	FTE
4328261 SIS Project	Florida's Turnpike	Milepost 216.0	Milepost 227.1	10.26	Resurfacing	Overview page 27	0	0 <u>0</u> 0	1,142 <u>0</u> 1,142	0 14,279 14,279	0 <u>0</u>	0 <u>0</u> 0	PKYR PKYR Total	PE CST	0	15,421	FTE
4328262 SIS Project	Florida's Turnpike	Milepost 216.0	Milepost 227.1	10.26	Signing/Pavement Markings	Overview page 27	0	<u>0</u> 0	<u>0</u> 0	<u>0</u> 0	300 300	<u>0</u> o	<u>PKYI</u> Total	CST	0	300	FTE
4328263 SIS Project	Florida's Turnpike	Milepost 216.0	Milepost 227.1	10.26	Guardrail Improvements	Overview page 27	0	0 <u>0</u> 0	100 <u>0</u> 100	0 <u>1,256</u> 1,256		0 <u>0</u> 0	PKYI <u>PKYI</u> Total	PE CST	0	1,356	FTE
4328271 SIS Project	Florida's Turnpike	Milepost 239.3	Milepost 249.3	10.00	Resurfacing	Overview page 27	0	0 <u>0</u> 0	1,224 <u>0</u> 1,224	0 <u>15,416</u> 15,416		0 <u>0</u> 0	PKYR <u>PKYR</u> Total	PE CST	0	16,640	FTE
4328272 SIS Project	Florida's Turnpike	Milepost 239.3	Milepost 249.3	10.00	Signing/Pavement Markings	Overview page 27	0	<u>0</u> o	<u>0</u> 0	<u>0</u> o	388 388	<u>0</u> 0	<u>PKYI</u> Total	CST	0	388	FTE
4328273 SIS Project	Florida's Turnpike	Milepost 239.3	Milepost 249.3	10.00	Guardrail Improvements	Overview page 27	0	0	135 <u>0</u> 135	0 <u>1,700</u> 1,700		0 <u>0</u>	PKYI <u>PKYI</u> Total	PE CST	0	1,835	FTE
							U	U	133	1,700	U	U	TULAT			1,035	

MetroPlan Orlando Transportation Improvement Program Florida's Turnpike Enterprise (FTE) Projects

Seminole County

			Project Description				Historic				3/14-2017 t Status an				Estimated		
FDOT Financial Management Number	Project Name or Designation	From	То	Length (Miles)	Work Description	2030 LRTP Reference	Cost Prior to 2013/14 (\$000's)	2013/14	2014/15	2015/16	(\$000's) 2016/17	2017/18	Funding Sources	-	Future Cost After 2017/18 (\$000's)	Total Project Cost (\$000's)	Responsible Agency
2402592 SIS Project	SR 417	E of Old Lake Mary Rd.	2,157' E of Rinehart Rd.	2.66	New 4-Lane Expressway	Tech. Rep. 3 page 28	56,862	2,482	2,482 2,482	2,482 2,482	2,482 2,482		PKYI Total	Payback	12,408	81,680	FTE
4276902 SIS Project	SR 417	at Aloma Ave.			Signing/Pavement Markings	Overview page 27	0	<u>57</u> 57	<u>0</u> 0	<u>0</u> 0	<u>0</u> 0	<u>0</u> 0	<u>PKYI</u> Total	CST	0	57	FTE
4290231 SIS Project	SR 417	US 17/92	1-4	5.34	Resurfacing	Overview page 27	652	1 <u>8,303</u> 8,304	0 <u>0</u> 0	0 <u>0</u> 0	0 <u>0</u> 0	0 <u>0</u> 0	PKYI <u>PKYR</u> Total	CST CST	0	8,956	FTE
4290232 SIS Project	SR 417	US 17/92	1-4	5.34	Signing/Pavement Markings	Overview page 27	0	0 <u>0</u> 0	1 <u>415</u> 416	0 <u>0</u> 0	0 <u>0</u> 0	0 <u>0</u> 0	PKYI <u>PKYI</u> Total	PE CST	0	416	FTE
4290233 SIS Project	SR 417	US 17/92	1-4	5.34	Guardrail Improvements	Overview page 27	0	1 1,559 1,560	0 <u>0</u> 0	0 <u>0</u> 0	0 <u>0</u> 0	0 <u>0</u> 0	PKYI <u>PKYI</u> Total	PE CST	0	1,560	FTE

MetroPlan Orlando Transportation Improvement Program Management & Operations Projects

Orange County

			Project Description	1			Historic				13/14-2017 ct Status ar				Estimated		
FDOT Financial							Cost Prior to				(\$000's)				Future Cost After	Total Project	I
Management Number	Project Name or Designation	From	То	Length (Miles)	Work Description	2030 LRTP Reference	2013/14 (\$000's)	2013/14	2014/15	2015/16	2016/17	2017/18	Funding Sources	Project Phases	2017/18 (\$000's)	Cost (\$000's)	Responsible Agency
4149991	SR 50	Pete Parrish Blvd.	Springdale Rd.	2.60	Traffic Signals	Tech. Rep. 5 page 46	1,045	<u>110</u> 110	<u>0</u> 0	<u>0</u> 0	<u>0</u> 0	<u>0</u> 0	<u>DS</u> Total	CST	0	1,155	FDOT/ Orlando
4176892	Traffic Control Devices	Countywide			Funding Set-Aside	Tech. Rep. 5 page 46	0	863 863		863 863		<u>0</u> 0	<u>SU</u> Total	CST	0	2,111	MetroPlan Orlando
4270462	Traffic Signal Retiming (On-System Roads)	Countywide			Retiming of Traffic Signals	Tech. Rep. 5 page 46	1,964	488 488	488 488	488 488		488 488	<u>SU</u> Total	PE	0	4,404	FDOT
4289521	SR 434/Alafaya Tr.	N of SR 50	Strategy Blvd.	2.27	Intersection Improvements	Tech. Rep. 5 page 46		100 27 <u>1,082</u>	0 0 <u>0</u>	0 0 <u>0</u>	0 0 <u>0</u>	0 0 <u>0</u>	DDR DIH <u>HSP</u>	CST CST CST			FDOT
							30	1,209	0	0	0	0	Total		0	1,239	l
4296111	Fort Christman Rd.	at Wheeler Rd.		0.23	Intersection Improvements	Tech. Rep. 5 page 46	134	238 <u>1</u> 239	0 <u>0</u> 0	0 <u>0</u> 0	0 <u>0</u> 0	0 <u>0</u> 0	HSP <u>SA</u> Total	CST CST	0	373	Orange Co.
4322261	SR 426	at SR 436		0.23	Improve Traffic Operations	Tech. Rep. 5 page 46		10 175 0 <u>0</u>	0 66 <u>430</u>	0 0 0 <u>0</u>	0 0 0 0	0 0 0 0	DIH DS DIH <u>DS</u>	PE PE CST CST			FDOT
							10	185	496	0	0	0	Total		0	691	

MetroPlan Orlando Transportation Improvement Program Management & Operations Projects

Osceola County

			Project Description				Historic				13/14-2017 ct Status ar				Estimated		
FDOT							Cost				(\$000's)				Future	Total	
Financial Management	Project Name or			Length		2030 LRTP	Prior to 2013/14						Funding	Project	Cost After 2017/18	Project Cost	Responsible
Number	Designation	From	То	(Miles)	Work Description	Reference	(\$000's)	2013/14	2014/15	2015/16	2016/17		Sources	-	(\$000's)	(\$000's)	Agency
4176893	Traffic Control Devices	Countywide			Funding Set-Aside	Tech. Rep. 5		<u>110</u>	<u>49</u>	<u>110</u>	0	<u>0</u>	<u>SU</u>	CST			MetroPlan
						page 46	0	110	49	110	0	0	Total		0	269	Orlando
4183211	SR 500/US 17/92	SR 530/US 192	Donegan Ave.	1.10	Add Turn Lane(s)	Tech. Rep. 5		0	250	0	0	0	DDR	PE			FDOT
						page 47		0	10	0	0	0	DIH	PE			
								0	0	0	6	0	DDR	CST			
								0	<u>0</u>	0	<u>1,746</u>		DIS	CST			
							5,112	0	260	0	1,752	0	Total		0	7,124	
4270463	Traffic Signal Retiming	Countywide			Retiming of Traffic Signals	Tech. Rep. 5		<u>75</u>	<u>75</u>	<u>75</u>		<u>75</u>	<u>SU</u>	PE			FDOT
	(On-System Roads)					page 46	193	75	75	75	75	75	Total		0	568	

MetroPlan Orlando Transportation Improvement Program Management & Operations Projects

Seminole County

			Project Description								3/14-2017/				F		
FDOT Financial							Historic Cost Prior to			Projec	t Status and (\$000's)	1 Cost			Estimated Future Cost After	Total Project	
Management Number	Project Name or Designation	From	То	Length (Miles)	Work Description	2030 LRTP Reference	2013/14 (\$000's)	2013/14	2014/15 20	15/16	2016/17	2017/18	Funding Sources	Project Phases	2017/18 (\$000's)	Cost (\$000's)	Responsible Agency
2402691	Congestion Mitigation	Regionwide		(MILCS)	Projects to be Identified by	Tech. Rep. 5	(\$0003)	2,000	0	0	9,147	3,020	SU	CST	(\$000.3)	(\$000 3)	MetroPlan
	3	.5			Congestion Management System	page 46	0	2,000	ō	0	9,147	3,020	Total		0	14,167	Orlando
4176891	Traffic Control Devices	Countywide			Funding Set-Aside	Tech. Rep. 5 page 46	0	916 916	209 209	278 278	<u>0</u> 0	<u>0</u> 0	<u>SU</u> Total	CST	0	1,403	MetroPlan Orlando
4270464	Traffic Signal Retiming (On-System Roads)	Countywide			Retiming of Traffic Signals	Tech. Rep. 5 page 46	815	<u>188</u> 188	188 188	<u>188</u> 188	<u>188</u> 188	<u>188</u> 188	<u>SU</u> Total	PE	0	1,755	FDOT
4295851	CR 46A	W of Georgia Ave.	E of Marshall Ave.	4.12	Intersection Improvements	Tech. Rep. 5 page 46		0 <u>0</u>	514 <u>3</u>	0 <u>0</u>	0 <u>0</u>	0 <u>0</u>	HSP <u>SA</u>	CST CST			Seminole Co.
							488	0	514	0	0	0	Total		0	1,002	

Orange County

			Project Description				Historic				13/14-2017 ct Status an				Estimated		
FDOT Financial							Cost Prior to				(\$000's)				Future Cost After	Total Project	
Management	Project Name or			Length		2030 LRTP	2013/14						Funding	Project	2017/18	Cost	Responsible
Number	Designation	From	То	(Miles)	Work Description	Reference	(\$000's)	2013/14	2014/15	2015/16	2016/17	2017/18	Sources	Phases	(\$000's)	(\$000's)	Agency
2442961	Primary Roads MOA	within City of Apopka			Routine Maintenance	Overview		<u>77</u>	<u>77</u>	<u>0</u>		<u>0</u>	<u>D</u>	MNT			Apopka
						page 27	976	77	77	0	0	0	Total		0	1,130	
2442962	Primary Roads MOA	within City of Apopka			Routine Maintenance	Overview		<u>0</u>	<u>0</u>	<u>77</u>		<u>77</u>	<u>D</u>	MNT			Apopka
						page 27	0	0	0	77	77	77	Total		0	231	
2442981	Primary Roads MOA	within City of Ocoee			Routine Maintenance	Overview		<u>41</u>	41	<u>42</u>	<u>42</u>	42	D	MNT			Ocoee
	-					page 27	572	41	41	42			Total		0	780	
2448231	Joint Pond Agreement				Routine Maintenance	Overview		3	3	<u>3</u>	3	<u>3</u>	<u>D</u>	MNT			Orange Co.
	with Orange Co.					page 27	58	3	3	3		3	Total		0	73	
2451551	SR 408/East-West Expy.			13.65	Bridge Inspections	Overview		0	<u>450</u>	0	<u>500</u>	<u>0</u>	<u>TM11</u>	MNT			OOCEA
						page 27	2,023	0	450	0	500	0	Total		0	2,973	
2451901	OOCEA Facilities	within Orange Co.		22.46	Routine Maintenance	Overview		2,760	2,760	2,760	2,760	2,800	<u>TM11</u>	MNT			OOCEA
						page 27	34,887	2,760	2,760	2,760	2,760	2,800	Total		0	48,727	
2453813	I-4 Lighting	within Orange Co.			Routine Maintenance	Overview		<u>284</u>	<u>284</u>	<u>284</u>	284	<u>0</u>	<u>D</u>	MNT			Orlando
						page 27	3,623	284	284	284	284	0	Total		0	4,759	Util. Comm.
4057871	Orange Co. MOA				Routine Maintenance	Overview		<u>57</u>	<u>57</u>	<u>57</u>	<u>57</u>	<u>57</u>	<u>D</u>	MNT			Orange Co.
						page 27	711	57	57	57	57	57	Total		0	996	
4066601	I-4	within Reedy Creek			Routine Maintenance	Overview		<u>182</u>	<u>182</u>	<u>182</u>	<u>182</u>	<u>183</u>	<u>D</u>	MNT			RCID
		Improvement District				page 27	2,102	182	182	182	182	183	Total		0	3,013	
4109572	I-4				Road Rangers Service Patrol	Tech. Rep. 5		500	<u>501</u>	<u>502</u>	<u>503</u>	<u>500</u>	SU	MNT			FDOT/LYNX
						page 46	4,194	500	501	502	503	500	Total		0	6,700	
4136156	Lighting Agreements	within Orange Co.			Lighting Maintenance	Overview		1,221	1,257	1,295	1,335	1,374	<u>DDR</u>	MNT			Orange Co./
						page 27	6,583	1,221	1,257	1,295	1,335	1,374	Total		0	13,065	FDOT
4168111	SR 528/Beachline Expy.				Toll Facilities Maintenance	Overview		<u>23</u>		<u>23</u>			PKM1	MNT			FTE
						page 27	231	23	23	23	23	23	Total		92	438	
4181081	Primary Roads MOA	within Orange Co.			Routine Maintenance	Overview		5,500	<u>5,800</u>	6,000			<u>D</u>	MNT			Orange Co.
						page 27	31,506	5,500	5,800	6,000	6,200	6,300	Total		0	61,306	
4182321	SR 528/Beachline Expy.	Milepost 7.80	SR 520		Routine Maintenance	Overview		<u>5</u>	<u>5</u>	<u>5</u>	<u>5</u>	<u>0</u>	<u>TM11</u>	MNT			OOCEA
						page 27	10	5	5	5	5	0	Total		0	30	

Orange County

			Project Description				Historic				13/14-201 ct Status a				Estimated		
FDOT							Cost				(\$000's)				Future	Total	
Financial	Project Name or			Longth		2030 LRTP	Prior to 2013/14						Funding	Project	Cost After 2017/18	Project Cost	Responsible
Management Number	Designation	From	То	Length (Miles)	Work Description	Reference	(\$000's)	2013/14	2014/15	2015/16	2016/17	2017/18	Sources	Phases	(\$000's)	(\$000's)	Agency
	3			(Miles)	Work Description	Reference	(30003)	2013/14	2014/13	2013/10	2010/17	2017/16		riiases	(\$000 \$)	(\$000\$)	,
4182322	SR 408/East-West Expy.	W SR 50	E SR 50		Routine Maintenance	Overview		<u>5</u>	<u>5</u>	<u>5</u>	5	<u>5</u>	<u>TM11</u>	MNT			OOCEA
						page 27	10	5	5	5	5	5	Total		0	35	
4182323	SR 528/Airport Expy.				Routine Maintenance	Overview		1	<u>1</u>	<u>1</u>	1	<u>1</u>	<u>TM11</u>	MNT			OOCEA
						page 27	1	1	1	1	1	1	Total		0	6	
4182324	SR 417/GreeneWay	SR 536	Orange/Seminole Co. Line		Routine Maintenance	Overview		5	5	<u>5</u>	5	<u>5</u>	TM11	MNT			OOCEA
						page 27	20	5	5	5	5	5	Total		0	45	
4182325	SR 408/East-West Expy.				Routine Maintenance	Overview		5	5	5	5	<u>5</u>	TM11	MNT			OOCEA
	Extensions					page 27	10	5	5	5	5	5	Total		0	35	
4220396	Rework Shoulders/	Various Locations			Routine Maintenance	Overview		<u>512</u>	<u>0</u>	<u>0</u>	<u>C</u>	0	<u>D</u>	MNT			Orange Co./
	Ditch Repair					page 27	142	512	0	0	0	0	Total		0	654	FDOT
4220427	Performance Aesthetics	Various Locations			Routine Maintenance	Overview		<u>677</u>				<u>677</u>	<u>D</u>	MNT			Orange Co./
						page 27	0	677	677	677	677	677	Total		0	3,385	FDOT
4260221	US 441	Hunters Creek			Routine Maintenance	Overview		<u>12</u>	<u>12</u>	<u>12</u>	<u>12</u>	12	<u>D</u>	MNT			Orange Co.
						page 27	48		12	12	12	12	Total		25	133	
4289291	Pumping	Lake Bennett			Routine Maintenance	Overview		<u>83</u>	<u>83</u>	<u>85</u>	<u>85</u>	<u>85</u>	<u>D</u>	MNT			Orange Co./
						page 27	250	83	83	85	85	85	Total		0	671	FDOT
4291532	Performance Sidewalk	Various Locations			Routine Maintenance	Overview		319	319	319			<u>D</u>	MNT			Orange Co./
						page 27	0	319	319	319	319	319	Total		0	1,595	FDOT
4291601	Pavement Markings	Various Locations			Routine Maintenance	Overview		<u>719</u>	430				<u>D</u>	MNT			Orange Co./
						page 27	930	719	430	430	430	500	Total		0	3,439	FDOT
4291633	Performance Pavement	Various Locations			Routine Maintenance	Overview		<u>715</u>					<u>D</u>	MNT			Orange Co./
						page 27	0	715	358	358	358	358	Total		0	2,147	FDOT

Osceola County

			Project Description				Historic				13/14-2017 t Status an				Estimated		
FDOT Financial Management Number	Project Name or Designation	From	То	Length (Miles)	Work Description	2030 LRTP Reference	Cost Prior to 2013/14 (\$000's)	2013/14	2014/15	2015/16	(\$000's)	2017/18	Funding Sources	Project Phases	Future Cost After 2017/18 (\$000's)	Total Project Cost (\$000's)	Responsible Agency
2443831	City of Kissimmee MOA				Routine Maintenance	Overview page 27	1,619	<u>118</u> 118	118 118	<u>118</u> 118	<u>118</u> 118	118 118	<u>D</u> Total	MNT	0	2,209	Kissimmee
2448471	Osceola Co. MOA				Routine Maintenance	Overview page 27	869	<u>72</u> 72	<u>72</u> 72	<u>72</u> 72	<u>72</u> 72	<u>72</u> 72	<u>D</u> Total	MNT	0	1,229	Osceola Co.
2448491	Agreement between Osceola & Orange Co. & OBT Devel. Board				Routine Maintenance	Overview page 27	427	<u>40</u> 40	44 44	<u>44</u> 44	<u>44</u> 44	<u>44</u> 44	<u>D</u> Total	MNT	0	643	Orange Co. Osceola Co. OBT. Devel.
4067751	City of St. Cloud MOA				Routine Maintenance	Overview page 27	146	<u>11</u> 11	11 11	<u>11</u> 11	<u>11</u> 11	<u>11</u>	<u>D</u> Total	MNT	0	201	St. Cloud
4136159	Lighting Agreements	within Osceola Co.			Lighting	Overview page 27	1,659	232 232	239 239	222 222			<u>DDR</u> Total	MNT	0	3,192	Osceola Co./ FDOT
4181091	Primary Roads MOA	within Osceola Co.			Routine Maintenance	Overview page 27	3,692	600 600	625 625	650 650	<u>675</u> 675	<u>700</u> 700	<u>D</u> Total	MNT	0	6,942	Osceola Co./ FDOT

Seminole County

			Project Description				Historic				13/14-2017				Estimated		
FDOT							Cost			Projec	t Status an (\$000's)	a Cost			Future	Total	
Financial							Prior to				(3000 3)				Cost After	Project	
Management	Project Name or			Length		2030 LRTP	2013/14						Funding	Project	2017/18	Cost	Responsible
Number	Designation	From	То	(Miles)	Work Description	Reference	(\$000's)	2013/14	2014/15	2015/16	2016/17	2017/18	Sources		(\$000's)	(\$000's)	Agency
2445491	City of Casselberry MOA				Routine Maintenance	Overview		<u>70</u> 70	<u>70</u>	<u>70</u> 70	<u>70</u>	<u>70</u>	<u>D</u>	MNT			Casselberry
						page 27	934	70	70	70	70	70	Total		0	1,284	
2448521	Seminole Co. MOA				Routine Maintenance	Overview		<u>11</u>	<u>11</u>	<u>11</u>	<u>11</u>	<u>11</u>	<u>D</u>	MNT			Seminole Co.
						page 27	68		11	11		11	Total		0	123	
2448531	City of Longwood MOA				Routine Maintenance	Overview		<u>52</u> 52	<u>52</u>	<u>52</u>	<u>55</u> 55	<u>55</u>	<u>D</u>	MNT			Longwood
						page 27	688	52	52	52	55	55	Total		0	954	
2448801	City of Winter Springs				Routine Maintenance	Overview		<u>62</u>	<u>62</u>	<u>62</u>	<u>62</u>	<u>62</u>	<u>D</u>	MNT			Winter Springs
	MOA					page 27	758		62	62	62	62	Total		0	1,068	
4136157	Lighting Agreements	within Seminole Co.			Lighting	Overview		222	<u>224</u>	<u>231</u>	<u>243</u>	<u>250</u>	DDR	MNT			Seminole Co./
						page 27	1,526			231	243	250	Total		0	2,696	FDOT
4181101	Primary Roads MOA	within Seminole Co.			Routine Maintenance	Overview		3,100	3,022	2,822	2,548	2,600	<u>D</u>	MNT			Seminole Co./
						page 27	16,618	3,100	3,022	2,822	2,548	2,600	Total		0	30,710	FDOT
4220411	City of Oviedo MOA				Routine Maintenance	Overview		44	44	<u>44</u>	<u>44</u>	<u>44</u>	<u>D</u>	MNT			Oviedo
						page 27	292		44	44	44	44	Total		0	512	
4291632	Pavement Markings	within Seminole Co.			Routine Maintenance	Overview		<u>427</u>	<u>427</u>	<u>427</u>	<u>427</u>	<u>0</u>	<u>D</u>	MNT			Seminole Co./
						page 27	854	427	427	427	427	0	Total		0	2,562	FDOT

MetroPlan Orlando Transportation Improvement Program Fixed Capital Outlay Projects

Orange County

			Project Description				Historic		2013/14-201 Project Status a	nd Cost			Estimated		
FDOT Financial							Cost Prior to		(\$000's)				Future Cost After	Total Project	
Management	Project Name or			Length		2030 LRTP	2013/14				Funding	Project	2017/18	Cost	Responsible
Number	Designation	From	То	(Miles)	Work Description	Reference	(\$000's)	2013/14 2014/15	2015/16 2016/17	2017/18	Sources	Phases	(\$000's)	(\$000's)	Agency
4175387	Florida's Turnpike Dist.				Office Renovations	Overview		<u>227</u> <u>0</u>	<u>0</u>	0 0	<u>PKYI</u>	CST			FTE
	Headquarters					page 27	0	227 0	0	0	Total		0	227	
4180768	FDOT Orlando Office				Minor Renovations/Repairs	Overview		<u>645</u> <u>0</u>	0	0 0	FCO	CST			FDOT
						page 27	0	645 0	0	0	Total		0	645	
4223441	FDOT Orlando Office				Major Renovation Design	Overview		<u>0</u> <u>0</u>	<u>0</u> <u>55</u>	<u>2</u> <u>0</u>	FCO	PE			FDOT
						page 27	0	0 0	0 55	2 0	Total		0	552	
4223442	FDOT Orlando Office				Major Renovation	Overview		0 0	109	0 0	DIH	DSB			FDOT
					Construction	page 27		<u>0</u> <u>0</u>	<u>0</u>	26,588	<u>FCO</u>	DSB			
							0	0 0	109	26,588	Total		0	26,697	
4239643	FDOT Orlando				Minor Renovations/Repairs	Overview		<u>50</u> <u>0</u>	0	0 0	FCO	CST			FDOT
	Maintenance Office					page 27	0	50 0	0	0	Total		0	50	

MetroPlan Orlando Transportation Improvement Program Miscellaneous Projects

Orange County

			Project Description				Historic				3/14-2017 t Status an				Estimated		
FDOT							Cost				(\$000's)				Future	Total	
Financial	Donate at Name and			1		2030 LRTP	Prior to 2013/14						Francisco e	D	Cost After 2017/18	Project	D
Management Number	Project Name or Designation	From	То	Length (Miles)	Work Description	Reference	(\$000's)	2013/14	2014/15	2015/16	2016/17	2017/18	Funding Sources	Phases	(\$000's)	Cost (\$000's)	Responsible Agency
0001051	SR 528/Beachline Expy.			4.96	Toll Plaza Operations	Overview		249	229	237	246	<u>254</u>	T005	OPS			OOCEA
SIS Project	(East)					page 27	3,873	249		237	246		Total		0	5,088	
0001112	SR 408			13.65	Toll Plaza Operations	Overview		<u>7,150</u>	7,200	7,250	7,300	7,350	T011	OPS			OOCEA
SIS Project						page 27	73,024	7,150		7,250	7,300	7,350	Total		0	109,274	
0001118	Orlando Airport Expy.			2.19	Toll Plaza Operations	Overview		2,570	2,630	2,650	2,720	2,750	<u>TO11</u>	OPS			OOCEA
SIS Project						page 27	27,754	2,570	2,630	2,650	2,720	2,750	Total		0	41,074	
4130195	Traffic Signal	Countywide			Reimbursement	Tech. Rep. 5		1,007	1,046	1,037	1,043	1,074	DDR	OPS			Orange Co./
	Maintenance					page 46	6,246	1,007	1,046	1,037	1,043	1,074	Total		0	11,453	FDOT
					Osceola (County											
4130196	Traffic Signal	Countywide			Reimbursement	Tech. Rep. 5		<u>157</u>	<u>163</u>	<u>163</u>	<u>163</u>		DDR	OPS			Osceola Co./
	Maintenance					page 46	956	157	163	163	163	170	Total		0	1,772	FDOT
					Seminole	County											
4130197	Traffic Signal	Countywide			Reimbursement	Tech. Rep. 5		387		<u>401</u>	<u>401</u>		DDR	OPS			Seminole Co./
	Maintenance					page 46	2,458	387	402	401	401	417	Total		0	4,466	FDOT

III-24 September 2013

Section IV

MetroPlan Orlando Transportation Improvement Program Federal & State Funded Bicycle & Pedestrian Projects

MetroPlan Orlando

Transportation Improvement Program

Federal & State Funded Bicycle & Pedestrian Projects

Orange County

FDOT Financial Management	Project Name or		Project Description	Length		2030 LRTP	Historic Cost Prior to 2013/14				3/14-201 : Status a (\$000's)	nd Cost	Funding	Project	Estimated Future Cost After 2017/18	Total Project Cost	Responsible
Number	Designation	From	То	(Miles)	Work Description	Reference	(\$000's)	2013/14 2	014/15	2015/16	2016/17	2017/18	Sources	Phases	(\$000's)	(\$000's)	Agency
2395051	Bicycle/Pedestrian Contingency Box	Orlando Urban Area (Orange, Osceola, & Seminole Counties)			Bike Path/Trail Projects to be Identified	Overview page 52	0	675 <u>0</u> 675	1,544 <u>0</u> 1,544	1,902	0 <u>0</u> 0	1,902	SU <u>TALU</u> Total	CST	0	15,260	MetroPlan Orlando
4218641	I-4 Pedestrian Gateway Bridge	N. Ivanhoe Blvd.	S. Ivanhoe Blvd.	0.12	Pedestrian Overpass	Overview page 52	661	<u>0</u> 0	<u>0</u> 0	100	<u>0</u> 0		<u>DDR</u> Total	ENV	TBD	TBD	Orlando
4280461	Orlando	Citywide			Sidewalk Improvement Project	Overview page 52	2,605	102 1,903 2,005	0 <u>0</u> 0	0	<u>0</u>	<u>0</u>	SA <u>TALU</u> Total	CST CST	0	4,610	Orlando
4280471	Pine Hills Trail Ph. 2	Alhambra Dr.	Silver Star Rd.		Bike Path/Trail	Overview page 52	0	700 0 0 0 0 700	0 1,000 2,952 <u>1,505</u> 5,457	0 0 <u>0</u>	0 0 <u>0</u>	0 0 <u>0</u>	TALT SA SU TALU Total	PE CST CST CST	0	6,157	Orange Co.
4290541	SR 500/US 441	S of Gore St.	S of Central Blvd.	0.77	Sidewalk	Overview page 52	1,338	89 89	<u>0</u> 0	_	<u>0</u> 0		<u>SU</u> Total	CST	0	1,427	OBT Devel. Board
4302254	Shingle Creek Trail	Central Florida Pkwy.	SR 528/Beachline Expy.		Bike Path/Trail	Overview page 52	0	0 <u>0</u> 0	0 <u>0</u> 0	0	1,673 2,000 3,673	<u>0</u>	SU <u>TALT</u> Total	CST CST	0	3,673	Orange Co.
4302255	Shingle Creek Trail	SR 528/Beachline Expy.	Destination Pkwy.		Bike Path/Trail	Overview page 52	0	0 0 0 0 0	0 0 0 0 0	0 0 <u>0</u>	862 1,600 236 <u>1,902</u> 4,600	0 0 <u>0</u>	SA SU TALT <u>TALU</u> Total	CST CST CST CST	0	4,600	Orange Co.
4302256	Shingle Creek Trail	Destination Pkwy.	SR 482/Sand Lake Rd.		Bike Path/Trail	Overview page 52	0	0 0 <u>0</u> 0	0 0 <u>0</u> 0		0 0 <u>0</u> 0	0 <u>0</u>	SA SU <u>TALT</u> Total	CST CST CST	0	6,906	Orange Co.
4315291	Brookshire Elementary School Sidewalks				Sidewalk	Overview page 52	15	<u>0</u> 0	<u>78</u> 78		<u>0</u> 0	1 -	TALT Total	CST	0	93	Winter Park

MetroPlan Orlando Transportation Improvement Program

Federal & State Funded Bicycle & Pedestrian Projects

Osceola County

FDOT Financial			Project Description	on		-	Historic Cost Prior to				3/14-201 : Status a (\$000's)				Estimated Future Cost After	Total Project	
Management Number	Project Name or Designation	From	То	Length (Miles)	Work Description	2030 LRTP Reference	2013/14 (\$000's)	2013/14 20	014/15	2015/16	2016/17	2017/18	Funding Sources	Project Phases	2017/18 (\$000's)	Cost (\$000's)	Responsible Agency
4302257	Shingle Creek Trail	S of US 192	Shingle Creek Park		Bike Path/Trail (Amendment - Sept. 2013)	Overview page 52	0	500 1,988 <u>399</u> 2,887	0 0 <u>0</u> 0	0 <u>0</u>	0 0 0 0	0 <u>0</u>	ACSU ACTU <u>TALU</u> Total	CST CST CST	0	2,887	Kissimmee
4311971	SR 600/US 17/92	Ham Brown Rd.	Orange Vista Blvd.	0.69	Sidewalk	Overview page 52	519	36 36	<u>0</u> 0				DDR Total	CST	0	555	FDOT
4315281	Coral Ave.	W. Jackson St.	Carroll St.	0.07	Sidewalk	Overview page 52	6	<u>0</u> o	<u>62</u> 62				TALT Total	CST	0	68	Osceola Co.
4315282	Brown Chapel Rd.	N of 5th St.	N of Sugar Mill Ln.	0.05	Sidewalk	Overview page 52	9	<u>0</u> 0	<u>72</u> 72				TALT Total	CST	0	81	Osceola Co.
4315283	Ventura Elementary School Sidewalks			0.91	Sidewalk	Overview page 52	19	<u>0</u> 0	<u>127</u> 127				TALT Total	CST	0	146	Osceola Co.
4329531	Underwood Ave.	Jack Brack Rd.	Carson St.	0.74	Sidewalk	Overview page 52	0	40 <u>0</u> 40	0 <u>0</u> 0	U	0	-	HSP <u>HSP</u> Total	PE CST	0	360	Osceola Co.
4330411	Pleasant Hill Elementary School Sidewalks			0.10	Sidewalk	Overview page 52	0	84 <u>0</u> 84	0 <u>0</u> 0	<u>627</u>	0 <u>0</u> 0	<u>0</u>	HSP <u>HSP</u> Total	PE CST	0	711	Osceola Co.
4330421	Boggy Creek Elementary School Sidewalks			0.71	Sidewalk	Overview page 52	0	27 <u>0</u> 27	0 <u>0</u> 0	<u>171</u>	0 <u>0</u> 0	<u>0</u>	HSP <u>HSP</u> Total	PE CST	0	198	Osceola Co.
4330741	Lakeview/Michigan Ave. Elementary School Sidewalks				Sidewalk	Overview page 52	0	35 <u>0</u> 35	0 <u>0</u> 0	<u>293</u>	0 <u>0</u> 0	<u>0</u>	HSP <u>HSP</u> Total	PE CST	0	328	Osceola Co.
4335511	Kissimmee Reserve for Bike & Ped Projects				Projects to be Identified	Overview page 52	411	<u>396</u>	4,024 <u>396</u> 4,420	396	4,024 <u>396</u> 4,420	<u>395</u>	SU <u>TALU</u> Total	PE PE	0	22,512	FDOT

MetroPlan Orlando

Transportation Improvement Program

Federal & State Funded Bicycle & Pedestrian Projects

Seminole County

FDOT			Project Descriptio	n		_	Historic Cost			Project	3/14-201 : Status a (\$000's)	and Cost			Estimated Future	Total	
Financial Management	Project Name or			Length		2030 LRTP	Prior to 2013/14						Funding		2017/18	Project Cost	Responsible
Number	Designation	From	То	(Miles)	Work Description	Reference	(\$000's)	2013/14 20)14/15 2	2015/16	2016/17	2017/18	Sources	Phases	(\$000's)	(\$000's)	Agency
4278981	CR 46A/Persimmon Ave.	Southwest Rd.	W 8th St.	0.47	Sidewalk	Overview		3	0	0	C	0	SA	CST			Sanford
						page 52		<u>400</u>	<u>0</u>	<u>0</u>	<u>C</u>	<u>0</u>	TALT	CST			
							80	403	0	0	C	0	Total		0	483	3
4278991	CR 46A	W of Club Rd.	E of Old Lake Mary Rd.	1.25	Sidewalk	Overview		0	107	0	C	0	SA	CST			Sanford
						page 52		<u>0</u>	<u>398</u>	<u>0</u>	<u>C</u>	<u>0</u>	TALU	CST			
							90	0	505	0	C	0	Total		0	595	5
4295981	Snow Hill Rd.	CR 419	Jacobs Tr.	0.40	Sidewalk	Overview		<u>146</u>	<u>0</u>	<u>0</u>	<u>C</u>	0	<u>SA</u>	CST			Seminole Co.
						page 52	50	146	0	0	C	0	Total		0	196	,
4296101	Clark St.	Aulin Ave.	SR 434		Sidewalk	Overview		3	0	0	C	0	SA	CST			Oviedo
						page 52		<u>627</u>	<u>0</u>	<u>0</u>	<u>C</u>	<u>0</u>	TALT	CST			
							104	630	0	0	C	0	Total		0	734	1

Section V

MetroPlan Orlando Transportation Improvement Program Locally Funded Highway Projects

City of Kissimmee

			Project Descripti	ion			Historic			ı	2013/14 Project Sta	4-2017/18 atus and C			Estimated		
							Cost Prior to				(\$0	000's)			Future Cost After	Total Project	
Project	Project Name or			Length		2030 LRTP	2013/14						Funding	Project	2017/18	Cost	Responsible
Number	Designation	From	То	(Miles)	Work Description	Reference	(\$000's)	2013/14	2014/15	2015/16	2016/17	2017/18	Sources	Phases	(\$000's)	(\$000's)	Agency
92001	Bill Beck Blvd.	Mill Slough Rd.	Boggy Creek Rd.	0.60	New 2-Lane Construction	Tech. Rep. 3		<u>0</u>	<u>0</u>	<u>400</u>	<u>400</u>	<u>400</u>		PE/ROW/CST			Kissimmee
						page 21	0	0	0	400	400	400	Total		0	1,200	
92003	Oak Street	US 192	Central Ave.	1.90	Widen to 4 Lanes/Realign ⊕	Tech. Rep. 3		<u>1,400</u>	<u>0</u>	<u>0</u>	<u>0</u>	<u>0</u>	<u>Local</u>	PE/ROW/CST			Kissimmee
						page 21	5,090	1,400	0	0	0	0	Total		0	6,490	
92076	John Young Pkwy.	at Oak St.		0.83	Widening to accommodate	Tech. Rep. 5		0	1,000	<u>0</u>	<u>0</u>	<u>0</u>	<u>Local</u>	PE/ROW/CST			Kissimmee
					additional left lanes on Oak St.	page 47	0	0	1,000	0	0	0	Total		0	1,000	
92083	Emmett Street Improvements	Ruby Ave.	John Young Pkwy.	0.83	Resurfacing and improvements	Tech. Rep. 5		<u>0</u>	<u>400</u>	<u>0</u>	<u>0</u>	<u>0</u>	<u>Local</u>	PE/ROW/CST			Kissimmee
						page 47	0	0	400	0	0	0	Total		0	400	
92084	Various Street Improvements	n/a	n/a		No determination at this time	Tech. Rep. 5		<u>0</u>	<u>0</u>	1,000	<u>1,000</u>	1,000	<u>Local</u>	PE/ROW/CST			Kissimmee
						page 47	0	0	0	1,000	1,000	1,000	Total		0	3,000	

[•] Project includes bike lanes and sidewalks.

Orange County

			Project Description	on			Historic Cost			P	roject St	4-2017/18 atus and Co 000's)	ost		Estimated Future	Total	
Project Number	Project Name or Designation	From	То	Length (Miles)	Work Description	2030 LRTP Reference	Prior to 2013/14 (\$000's)	2013/14	2014/15	2015/16	2016/17	2017/18	Funding Sources	Project Phases	Cost After 2017/18 (\$000's)	Project Cost (\$000's)	Responsible Agency
75001	Alafaya Tr.	Mark Twain Blvd.	Innovation Way	3.70	Widen to 4 Lanes	Tech. Rep. 3 page 36	6,916	15,900 15,900	1,000 1,000	<u>0</u> 0	<u>500</u> 500	<u>0</u>	TIF/Private Total	CST	0	24,316	Orange Co.
75037	All American Blvd.	Edgewater Dr.	Forest City Rd. (SR 434)	0.70	Widen to 4 Lanes & New 4-Lane Road	Tech. Rep. 3 page 14	4,995	1,600 1,600	<u>1,600</u> 1,600	2,700 2,700	3,100 3,100	1,600 1,600	TIF/Gas Tax Total	CST	200	15,795	Orange Co.
75002	Boggy Creek Rd.	Orange/Osceola Co. Line	SR 417	1.50	Widen to 4 Lanes	Tech. Rep. 3 page 14	1,529	<u>100</u> 100	<u>0</u> 0	<u>0</u> 0	<u>0</u> o	<u>0</u>	Sales Tax/TIF Total	ROW	15,100	16,729	Orange Co.
75034	Destination Pkwy. Phase IB/IIA	Tradeshow Blvd.	East of Lake Cay	0.78	New 4-Lane Road	Tech. Rep. 3 page 14	4,743	2,900 2,900	3,900 3,900		850 850		TIF/I-Drive CRA Total	CST	0	12,393	Orange Co.
75040	Dean Rd.	University Blvd.	Orange/Seminole Co. Line	1.02	Widen to 4 Lanes	Not in LRTP	166	<u>20</u> 20			<u>0</u> o	<u>0</u>	TIF/Gas Tax Total	PE	17,200	17,386	Orange Co.
75006	Econlockhatchee Tr.	SR 50	University Blvd.	2.16	Widen to 4 Lanes	Tech. Rep. 3 page 14	0	<u>0</u> 0	<u>0</u> 0	<u>0</u>	<u>500</u>	750 750	<u>TIF</u> Total	PE	TBD	TBD	Orange Co.
75056	Econlockhatchee Tr.	SR 408	SR 50	1.44	Widen to 4 Lanes	Tech. Rep. 3 page 14	2,653	2,300 <u>5,900</u> 8,200	0 <u>1,600</u> 1,600		0 <u>300</u> 300	0 <u>0</u> 0	Gas Tax <u>Fees/TIF/Gas</u> Total	ROW CST	21,100	33,853	Orange Co.
75009	Ficquette Rd.	W of Overstreet Rd.	S of CR 535	0.40	Widen to 4 Lanes	Tech. Rep. 3 page 36	7	2,000 2,000	1,500 1,500		<u>300</u> 300	<u>0</u>	TIF/Private Total	CST	0	3,807	Orange Co.
75010	Holden Ave.	John Young Pkwy.	Orange Blossom Tr.	1.30	Widen to 4 Lanes & New 4-Lane Road	Tech. Rep. 3 page 36	3,548	7,900 7,900	5,300 5,300		6,200 6,200	400 400	TIF/SalesTax Total	ROW	0	32,648	Orange Co.
75057	Innovation Way (North)	SR 417 Ramp	1.5 Mi. E. of SR 417 Ramp	1.50	New 4-Lane Road	Not in LRTP	0	<u>0</u> 0	<u>o</u> o	<u>0</u>	<u>o</u>	<u>Φ</u>	TIF/Private Total	PE	0	Φ	Orange Co.
75058	Innovation Way (South)	Moss Park Rd.	OUC Railroad Coal Line	1.50	New 4-Lane Road	Not in LRTP	0	<u>0</u> 0	<u>0</u> 0	<u>0</u>	<u>0</u> 0	<u>0</u>	TIF/Private Total	PE	Φ	Φ	Orange Co.
75059	Innovation Way	over BeachLine Exwy.		1.06	New 4-Lane Interchange with Expressway Ramps	Not in LRTP		<u> </u>	<u> </u>	<u> </u>	<u> </u>	<u> </u>	TIF/OOCEA/ Private	PE/ROW/CST			Orange Co.
							0	0	0	0	Φ	Φ	Total		0	0	

Ф The Innovation Way projects are being funded by a developer under a road agreement. The funding amounts are not included in Orange County's Capital Improvement Program.

Orange County

			Project Descripti	on			Historic				2013/14- Project Stat	us and Co	ost		Estimated	Takal	
Project Number	Project Name or Designation	From	То	Length (Miles)	Work Description	2030 LRTP Reference	Cost Prior to 2012/13 (\$000's)	2013/14	2014/15	2015/16	2016/17	,	Funding Sources	Project Phases	Future Cost After 2017/18 (\$000's)	Total Project Cost (\$000's)	Responsible Agency
75013	International Dr.	S. Westwood Blvd.	N. Westwood Blvd.	2.20	Widen to 6 Lanes	Tech. Rep. 3 page 14	1,046	1,100 1,100	6,100 6,100	6,000 6,000	400 400	<u>0</u> 0	<u>I-Drive CRA</u> Total	CST	0	14,646	Orange Co.
75060	International Dr.	Destination Pkwy.	Sand Lake Rd.	2.80	Add Transit Lanes	Tech. Rep. 3 page 50	585	600 600	<u>700</u> 700	<u>0</u> 0	<u>0</u> 0	<u>0</u> 0	<u>I-Drive CRA</u> Total	PE	0	1,885	Orange Co.
75069	International Dr.	At Orange County Convention Center		0.06	Add Pedestrian Bridge	Overview page 52	139	1,500 1,500	3,400 3,400	4,500 4,500	<u>0</u> 0	<u>0</u> 0	<u>I-Drive CRA</u> Total	PE	0	9,539	Orange Co.
75044	John Young Pkwy.	over Sand Lake Rd.		2.00	New 6-Lane Interchange with Ramps	Tech. Rep. 3 page 11	0	1,700 1,700	800 800	14,000 14,000	<u>0</u> 0	<u>0</u> 0	<u>TIF</u> Total	PE/ROW	0	16,500	Orange Co.
75014	John Young Pkwy.	SR 528/Beachline Ex.	Florida's Turnpike	2.50	Widen to 6 Lanes	Tech. Rep. 3 page 36	15,585	10,700 10,700	4,600 4,600	<u>0</u> 0	700 700	<u>0</u> 0	<u>TIF/CRA</u> Total	CST	0	31,585	Orange Co.
75016	Kennedy Blvd.	Forest City Rd.	Wymore Rd.	1.80	Widen to 4 Lanes	Tech. Rep. 3 page 36	5,170	400 400	<u>0</u> 0	<u>0</u> 0	<u>0</u> 0	<u>0</u> 0	<u>TIF/Gas Tax</u> Total	ROW	23,100	28,670	Orange Co.
75017	Lake Underhill Rd.	Goldenrod Rd.	Chickasaw Tr.	0.50	Widen to 4 Lanes	Tech. Rep. 3 page 14	3,460	4,300 4,300	<u>520</u> 520			<u>0</u> o	TIF/Gas Tax Total	CST	0	8,480	Orange Co.
75071	Richard T. Crotty Pkwy. (formerly East-West Rd.)	SR 436	Dean Rd.	5.07	New 4-Lane Road	Tech. Rep. 3 page 36	12,364	<u>500</u> 500	<u>0</u> 0	<u>0</u> 0	<u>0</u> 0	<u>0</u> 0	<u>TIF/Gas Tax</u> Total	PE	45,900	58,764	Orange Co.
75063	Rouse Rd.	Lake Underhill Rd.	SR 50	1.73	Widen to 4 Lanes	Tech. Rep. 3 page 35	47,735	9,000 9,000	2,700 2,700	<u>0</u> 0	600 600	<u>0</u> 0	Sales Tax/TIF Total	CST	0	60,035	Orange Co.
75024	Taft-Vineland Rd.	Orange Blossom Tr.	Orange Ave.	2.00	Widen to 4 Lanes	Tech. Rep. 3 page 36	2,395	1,300 <u>0</u> 1,300	7,600 <u>0</u> 7,600	6,000 <u>0</u> 6,000	3,600 <u>1,971</u> 5,571	1,000 <u>0</u> 1,000	TIF/Gas Tax <u>TIF/Gas Tax</u> Total	ROW CST	20,600	44,466	Orange Co.
75051	Texas Ave.	Oak Ridge Rd.	Holden Ave.	1.50	Widen to 4 Lanes	Tech. Rep. 3 page 36	792	200 200	<u>0</u> 0	<u>0</u> 0	<u>0</u> 0	<u>0</u> 0	TIF/Gas Tax Total	ROW	21,700	22,692	Orange Co.
75073	Valencia College Ln.	SR 417	Econlockhatchee Tr.	1.04	Widen to 4 Lanes	Tech. Rep. 3 page 36	4,068	900 900	4,700 4,700	600 600	<u>150</u> 150	<u>0</u> 0	Private/TIF/Sales Total	PE	13,900	24,318	Orange Co.
75026	Wetherbee Rd.	Balcomb Rd.	Orange Ave.	1.47	Widen to 4 Lanes & Lighting	Tech. Rep. 3 page 36	1,212	2,200 2,200	6,000 6,000	3,500 3,500	<u>500</u> 500	<u>0</u> o	Sales Tax Total	CST	0	13,412	Orange Co.
75027	Wetherbee Rd.	1.7 mi. E of Landstar Blvd.	Boggy Creek Rd.	1.00	Widen to 4 Lanes & Lighting	Tech. Rep. 3 page 36	22,604	<u>40</u> 40	<u>0</u> 0	<u>0</u> 0	400 400	<u>0</u> 0	<u>TIF</u> Total	CST	0	23,044	Orange Co.

Orange County

			Project Description	on			Historic			ı		4-2017/18 atus and Co	st		Estimated		
							Cost				(\$	000's)			Future	Total	
Project	Project Name or			Length		2030 LRTP	Prior to 2012/13						Funding	Project	2017/18	Project Cost	Responsible
Number	Designation	From	То	(Miles)	Work Description	Reference	(\$000's)	2013/14	2014/15	2015/16	2016/17	2017/18	Sources	Phases	(\$000's)	(\$000's)	Agency
75028	Wildwood Ave.	International Dr.	Palm Pkwy.	1.63	New 4-Lane Road, Bridge, &	Tech. Rep. 3		10,400	<u>0</u>	<u>0</u>	200	<u>0</u>	<u>TIF</u>	CST			Orange Co.
					Lighting	page 14	12,368	10,400	0	0	200	0	Total		0	22,968	
75035	Wildwood Ave.	Palm Pkwy.	Apopka-Vineland Rd.	1.07	New 4-Lane Road	Tech. Rep. 3		<u>0</u>	3,000	3,800	1,000	<u>200</u>	<u>TIF</u>	CST			Orange Co.
						page 18	0	0	3,000	3,800	1,000	200	Total		0	8,000	
75036	Winter Garden-Vineland Rd.	Magnolia Park Ct.	SR 429	1.50	Widen to 4 Lanes & Lighting	Tech. Rep. 3		1,800	<u>0</u>	<u>0</u>	600	<u>0</u>	TIF/Sales Tax	CST			Orange Co.
						page 14	9,722	1,800	0	0	600	0	Total		0	12,122	
75064	Woodbury Rd.	Lake Underhill Rd.	SR 50	1.50	New 4-Lane Road	Tech. Rep. 3		<u>250</u>	<u>0</u>	<u>200</u>	0	<u>0</u>	<u>TIF</u>	PE			Orange Co.
						page 36	4,261	250	0	200	0	0	Total		21,800	26,511	
75074	Caneel Bay Blvd.	Crosston Cr.	Orange/Osceola Co. Line	0.27	New 2-Lane Road	Not in LRTP		<u>0</u>	<u>0</u>	<u> </u>	<u> </u>	<u>0</u>	<u>DRI</u>	CST			Orange Co.
							0	Φ	0	Φ	Φ	0	Total		0	Θ	

⁽¹⁾ The Caneel Bay Blvd. project is being funded by a developer under a Development of Regional Impact (DRI). The funding amounts are not included in Orange County's Capital Improvement Program.

City of Orlando

			Project Descripti	on			Historic				2013/1 Project Sta	4-2017/18 atus and C	ost		Estimated		
							Cost Prior to				(\$0	000's)			Future Cost After	Total Project	
Project Number	Project Name or Designation	From	То	Length (Miles)	Work Description	2030 LRTP Reference	2013/14 (\$000's)	2013/14	2014/15	2015/16	2016/17	2017/18	Funding Sources	Project Phases	2017/18 (\$000's)	Cost (\$000's)	Responsible Agency
75075	Grand National Dr./ Greenbriar Pkwy.	Oak Ridge Rd.	Sand Lake Rd.	1.70	Realign & Widen to 4 lanesΦ	Tech. Rep. 3 page 14	0	1,000 1,000	<u>0</u> o	<u>0</u> 0	<u>0</u> 0	<u>0</u> 0	<u>IFT</u> Total	PE	10,000	11,000	Orlando
75076	Boggy Creek Rd.	Jetport Dr.	SR 417	6.50	Widen to 4 Lanes	Tech. Rep. 3 page 14	0	150 150	1,000 1,000	<u>0</u> 0	<u>0</u> 0	<u>0</u> 0	<u>IFT</u> Total	PE	40,072	41,222	Orlando
75077	Augusta National Dr.	SR 15 (Hoffner Ave.)	Bent Pine Dr.	0.25	New 2 Lane Road ©	Tech. Rep. 3 page 14	176	400 400	1,000 1,000	<u>0</u> 0	<u>0</u> 0	<u>0</u> 0	<u>IFT</u> Total	PE/ROW	1,500	3,076	Orlando
75033	Pres Barack Obama Pkwy. (formerly Mission Rd. Ext.)	Metrowest Blvd.	Old Winter Garden Rd.	2.00	New 4-Lane Road & New 2 - Lane Road ExtensionΦ	Tech. Rep. 3 page 14	19,291	<u>0</u> o	<u>0</u> 0	1,000 1,000		<u>0</u> 0	<u>IFT</u> Total	PE/ROW	14,000	34,291	Orlando
75065	Boone Ave Extension	Anderson St.	Sylvia Ln.	0.13	New 2 Lane Road	Tech. Rep. 3 page 14	740	800 800	<u>0</u> 0	<u>0</u> 0	<u>0</u> 0	<u>0</u> 0	<u>IFT</u> Total	PE/ROW	1,400	2,940	Orlando
75078	Hazeltine National Dr.	Goldenrod Rd.	Narcoossee Rd.	1.10	New 4-Lane Road ⊕	Tech. Rep. 3 page 14	0	150 150	<u>0</u> 0	<u>0</u> 0	<u>0</u> 0	<u>0</u> 0	<u>IFT</u> Total	PE/ROW	2,710	2,860	Orlando
75080	Terry Ave.	Washington St.	Colonial Dr.	0.70	New 2 Lane Road ©	Tech. Rep. 3 page 14	0	<u>0</u> 0	200 200	<u>0</u> 0	<u>0</u> 0	<u>0</u> 0	<u>IFT</u> Total	PE/ROW	2,200	2,400	Orlando
75081	Narcoossee Rd.	Goldenrod Rd.	Lee Vista Blvd.	1.00	Widen to 4 Lanes ⊕	Tech. Rep. 3 page 14	0	6,000 6,000	<u>0</u> 0	<u>0</u> 0	<u>0</u> 0	<u>0</u> 0	<u>IFT</u> Total	PE/ROW	6,000	12,000	Orlando

[•] Project includes bike lanes and sidewalks.

Note: The OOCEA project list for FY 2013/14-2017/18 was not finalized by the TIP deadline due to schedule differences. As a result, this FY 2012/13-2016/17 OOCEA project list is being included in the new TIP until the FY 2013/14-2017/18 OOCEA project list is provided by the OOCEA.

MetroPlan Orlando Transportation Improvement Program Locally Funded Highway Projects

Orlando-Orange County Expressway Authority

			Project Description	on			Historic				2013/14-201 Project Status a	and Cos	st		Estimated		
Project	Project Name or			Length		2030 LRTP	Cost Prior to 2011/12				(\$000's))	Funding	Project	Future Cost After 2016/17	Total Project Cost	Responsible
Number	Designation	From	То	(Miles)	Work Description	Reference	(\$000's)	2012/13	2013/14	2014/15	2015/16 201	6/17	Sources	Phases	(\$000's)	(\$000's)	Agency
99017 SIS Project	SR 408	Goldenrod Rd.	Chickasaw Trail	1.27	Widen to 8 Lanes	Tech. Rep. 3 page 35	28,603	5,885 5,885	<u>0</u> 0	<u>0</u> 0	<u>0</u> 0	<u>0</u> 0	<u>CF</u> Total	CST	0	34,488	OOCEA
99003 SIS Project	SR 408	Chickasaw Trail	SR 417/GreeneWay	1.21	Widen to 8 Lanes & SR 417 Interchange Improvement	Tech. Rep. 3 page 35	80,046	10,809 10,809	<u>0</u> 0	<u>0</u> 0	_	<u>0</u> 0	<u>CF</u> Total	CST	0	90,855	OOCEA
99061	Connector Rd.	Chickasaw Trail	Valencia College Ln.	0.73	New 4-Lane Roadway	Tech. Rep. 3 page 35	5,052	2,961 2,961	884 884	<u>0</u> 0		<u>0</u> 0	<u>CF</u> Total	CST	0	8,897	OOCEA
99074 SIS Project	SR 417/GreeneWay	SR 552/Curry Ford Rd.	Lake Underhill Rd.	2.00	Widen to 6 Lanes	Tech. Rep. 3 page 35	0	1,340 1,340	5,713 5,713	5,703 5,703		<u>0</u> 0	<u>CF</u> Total	PE/CST	0	12,756	OOCEA
99004 SIS Project	SR 417/GreeneWay	SR 528/Beachline Expy.	SR 552/Curry Ford Rd.	3.40	Widen to 6 Lanes	Tech. Rep. 3 page 36	23,497	<u>536</u> 536	<u>0</u> 0	<u>0</u> 0	<u>0</u>	<u>0</u> 0	<u>CF</u> Total	CST	0	24,033	OOCEA
99025 SIS Project	SR 408	Woodbury Rd.	SR 50	1.00	Improve Ramps at SR 50 (East) & SR 408 Realignment	Tech. Rep. 3 page 35	3,243	1,938 1,938	<u>0</u> 0	<u>0</u> 0		<u>0</u> 0	<u>CF</u> Total	CST	0	5,181	OOCEA
99026 SIS Project	Misc. Safety, Guardrail, Drainage & Roadway Lighting	Systemwide			Miscellaneous Upgrades	Overview page 27	3,985	415 415	1,900 1,900	1,900 1,900		,900 , 900	<u>CF</u> Total	PE/CST	TBD	TBD	OOCEA
99075	SR 414	at US 441			Arch Dampening System	Overview page 27	0	342 342	<u>0</u> 0	<u>0</u> 0	_	<u>0</u> 0	<u>CF</u> Total	CST	0	342	OOCEA
99076	US 441	at Apopka Blvd.			Add Right Turn Lane	Tech. Rep. 5 page 46	0	235 235	<u>0</u> 0	<u>0</u> 0		<u>0</u> 0	<u>CF</u> Total	CST	0	235	OOCEA
99077 SIS Project	Plaza Signage & Lighting Improvements	Systemwide			Miscellaneous Improvements	Overview page 27	0	47 47	<u>0</u> 0	<u>0</u> 0		<u>0</u> 0	<u>CF</u> Total	CST	0	47	OOCEA
99062 SIS Project	SR 408	Andes Ave.	SR 436	0.92	Landscaping	Overview page 27	1,254	94 94	<u>0</u> 0	<u>0</u> 0		<u>0</u> 0	<u>CF</u> Total	Maintenance	0	1,348	OOCEA
99063 SIS Project	SR 408	Crystal Lake Dr.	Andes Ave.	0.92	Landscaping	Overview page 27	2,202	<u>571</u> 571	<u>0</u> 0	<u>0</u> 0		<u>0</u> 0	<u>CF</u> Total	Maintenance	0	2,773	OOCEA
99028	John Land Apopka Expy.	US 441 (west)	US 441 (east)	9.10	Right-of-Way Acquisition	Tech. Rep. 3 page 35	22,000	1,500 1,500	<u>0</u> 0	<u>0</u> 0	_	<u>0</u> 0	<u>CF</u> Total	ROW	0	23,500	OOCEA
99020	John Land Apopka Expy.	Boy Scout Rd.	SR 429/Western Expy.	0.60	New 6-Lane Expressway	Tech. Rep. 3 page 35	57,728	4,123 4,123	<u>0</u> 0	<u>0</u> 0	_	<u>0</u> 0	<u>CF</u> Total	CST	0	61,851	OOCEA

Orlando-Orange County Expressway Authority

			Project Descripti	ion			Historic Cost			Р	roject St	4-2017/18 atus and Cos 000's)	t		Estimated Future	Total	
Project Number	Project Name or Designation	From	То	Length (Miles)	Work Description	2030 LRTP Reference	Prior to 2011/12 (\$000's)	2012/13	2013/14	2014/15		,	Funding Sources	Project Phases	Cost After 2016/17 (\$000's)	Project Cost (\$000's)	Responsible Agency
99007	John Land Apopka Expy.	at Vick Rd.			New Interchange - Phase 2	Tech. Rep. 3 page 35	2,533	1,909 1,909	949 949	<u>0</u> 0	<u>0</u> 0	<u>0</u> o	<u>CF</u> Total	CST	0	5,391	OOCEA
99022	John Land Apopka Expy.	N of US 441	Boy Scout Rd.	3.03	New 6-Lane Expressway	Tech. Rep. 3 page 35	75,400	15,886 15,886	1,354 1,354	<u>0</u> 0	<u>0</u> 0	<u>0</u> 0	<u>CF</u> Total	CST/ Landscaping	0	92,640	OOCEA
99035 SIS Project	SR 429/Wekiva Pkwy. Section 1A	US 441 Interchange	N of Ponkan Rd.	2.30	New 4-Lane Expressway	Tech. Rep. 3 page 28	0	3,973 3,973	<u>1,527</u> 1,527	33,990 33,990	67,959 67,959	<u>0</u> o	<u>CF</u> Total	PE/CST	0	107,449	OOCEA
99078 SIS Project	SR 429/Wekiva Pkwy. Section 1B	N of Ponkan Rd.	N of Kelly Park Rd.	2.30	New 4-Lane Expressway	Tech. Rep. 3 page 28	0	3,295 3,295	<u>1,267</u> 1,267	17,651 17,651	35,279 35,279	<u>0</u> o	<u>CF</u> Total	PE/CST	0	57,492	OOCEA
99079 SIS Project	SR 429/Wekiva Pkwy. Section 2B	N of Kelly Park Rd.	E of CR 437	1.50	New 4-Lane Expressway	Tech. Rep. 3 page 28	0	3,220 3,220	3,218 3,218	<u>0</u> 0	<u>0</u> 0	<u>0</u> o	<u>CF</u> Total	PE	TBD	TBD	OOCEA
99080 SIS Project	SR 429/Wekiva Pkwy. Section 2A	E of CR 437	E of Mt. Plymouth Rd.	1.80	New 4-Lane Expressway	Tech. Rep. 3 page 28	0	<u>1,374</u> 1,374	1,376 1,376	<u>0</u> 0	<u>0</u> 0	<u>0</u> o	<u>CF</u> Total	PE	TBD	TBD	OOCEA
99081 SIS Project	SR 429/Wekiva Pkwy. Section 2C	Orange/Lake Co. Line	SR 46 E of Round Lake Rd.	1.50	New 4-Lane Expressway	Tech. Rep. 3 page 28	0	<u>451</u> 451	901 901	<u>0</u> 0	<u>0</u> 0	<u>0</u> o	<u>CF</u> Total	PE	TBD	TBD	OOCEA
99082 SIS Project	SR 429/Wekiva Pkwy.	US 441	E of CR 435 & NW to SR 46		New 4-Lane Expressway	Tech. Rep. 3 page 28	0	13,528 13,528	35,581 35,581	28,314 28,314	9,906 9,906	3,532 3,532	<u>CF</u> Total	ROW	TBD	TBD	OOCEA
99023 SIS Project	SR 408	at SR 417/GreeneWay		1.21	Add Additional Ramps	Tech. Rep. 3 page 35	3,711	4,142 4,142	<u>0</u> 0	<u>0</u> 0	<u>0</u> 0	<u>0</u> o	<u>CF</u> Total	PE	TBD	TBD	OOCEA
99043 SIS Project	SR 429/Western Expy.	at Schofield Rd.			Add New Interchange	Tech. Rep. 3 page 28	0	<u>0</u> 0	<u>171</u> 171	3,678 3,678	6,037 6,037	<u>0</u> o	<u>CF</u> Total	PE/CST	0	9,886	OOCEA
99045 SIS Project	SR 417/GreeneWay	at Boggy Creek Rd. Ph. 2			Add System Interchange	Tech. Rep. 3 page 36	51,912	2,833 2,833	5,647 5,647	<u>0</u> 0	<u>0</u> 0	<u>0</u> o	<u>CF</u> Total	CST	0	60,392	OOCEA
99083 SIS Project	SR 417/GreeneWay	at Boggy Creek Rd. Ph. 3			Add System Interchange	Tech. Rep. 3 page 36	0	2,000 2,000	25,924 25,92 4	34,552 34,552	8,612 8,612	<u>0</u> o	<u>CF</u> Total	PE/CST	0	71,088	OOCEA
99046 SIS Project	SR 417/GreeneWay	at Florida's Turnpike (Partial)			Add New Interchange	Tech. Rep. 3 page 36	0	<u>1,400</u> 1,400	21,973 21,973	14,642 14,642	<u>0</u> 0	<u>0</u> o	<u>CF</u> Total	PE/CST	0	38,015	OOCEA
99048	John Land Apopka Expy.	at CR 437A			New Toll Plaza	Tech. Rep. 5 page 61	3,405	2,540 2,540	<u>0</u> 0	<u>0</u> 0	<u>0</u> 0	<u>0</u> 0	<u>CF</u> Total	CST	0	5,945	OOCEA

Orlando-Orange County Expressway Authority

			Project Descript	ion			Historic Cost			P	roject St	4-2017/18 atus and Cos 000's)	st		Estimated Future	Total	
Project Number	Project Name or Designation	From	То	Length (Miles)	Work Description	2030 LRTP Reference	Prior to 2011/12 (\$000's)	2012/13	2013/14	2014/15		,	Funding Sources	Project Phases	Cost After 2016/17 (\$000's)	Project Cost (\$000's)	Responsible Agency
99015 SIS Project	SR 528/Beachline Expy.	Boggy Creek Rd.	SR 436		Convert to Express Toll Plaza & Add Lanes	Tech. Rep. 5 page 61	27,167	5,114 5,114	19,135 19,135	12,824 12,824	<u>0</u> 0	<u>0</u> 0	<u>CF</u> Total	PE/CST	0	64,240	OOCEA
99084 SIS Project	SR 528 Frontage Road Realignment	SR 436	Conway Rd.	0.36	Realign Frontage Road	Not in LRTP	0	<u>725</u> 725	<u>0</u> 0	<u>0</u> 0	<u>0</u> 0	<u>0</u> o	<u>CF</u> Total	CST	0	725	OOCEA
99049 SIS Project	Toll Collection System Upgrade & Replacement				Upgrade/Replace System	Tech. Rep. 5 page 61	14,084	480 480	<u>5,167</u> 5,167		29,390 29,390	<u>0</u> o	<u>CF</u> Total	Upgrade/ Replace	0	78,468	OOCEA
99068	John Land Apopka Expy. ITS Components (Phase 2)				Install CCTV Cameras & Data Collection Sensors	Tech. Rep. 5 page 61	278	2,541 2,541	3,729 3,729	<u>0</u> 0	<u>0</u> 0	<u>0</u> 0	<u>CF</u> Total	PE/CST	0	6,548	OOCEA
99054 SIS Project	Miscellaneous ITS Projects				System Upgrades and Equipment	Tech. Rep. 5 page 61	13,695	10,762 10,762	6,100 6,100	2,916 2,916	1,515 1,515		<u>CF</u> Total	PE/CST	TBD	TBD	OOCEA
99055 SIS Project	Miscellaneous Signing	Systemwide			Signing	Overview page 27	1,000	<u>500</u> 500	<u>500</u> 500	<u>500</u> 500	<u>500</u> 500	<u>500</u> 500	<u>CF</u> Total	PE/CST	ТВО	TBD	OOCEA
99070 SIS Project	SR 408 Trailblazer Upgrades				Signing	Overview page 27	1,467	<u>510</u> 510		<u>0</u> 0	<u>0</u> 0	<u>0</u> 0	<u>CF</u> Total	PE/CST	0	1,977	OOCEA
99085 SIS Project	Toll Rate Increase Signage	Systemwide			Signing	Overview page 27	0	<u>150</u> 150	<u>0</u> 0	<u>0</u> 0	<u>0</u> 0	<u>0</u> o	<u>CF</u> Total	CST	0	150	OOCEA
99086 SIS Project	Flourescent & Ramp Sign Upgrades	Systemwide			Signing	Overview page 27	0	<u>153</u> 153	<u>550</u> 550	<u>0</u> 0	<u>0</u> 0	<u>0</u> o	<u>CF</u> Total	CST	0	703	OOCEA
99087 SIS Project	Guide Sign Replacement	Systemwide			Signing	Overview page 27	0	<u>92</u> 92	<u>976</u> 976	<u>88</u> 88	928 928	35 35	<u>CF</u> Total	CST	0	2,119	OOCEA
99088 SIS Project	SR 429/Western Expy.	Seidel Rd.	CR 535		Resurfacing	Overview page 27	0	<u>0</u> o	<u>0</u> 0	<u>0</u> 0	11,189 11,189	9,920 9,920	<u>R&R</u> Total	PE/CST	0	21,109	OOCEA
99071 SIS Project	SR 417/GreeneWay	International Dr.	Moss Park Rd.	3.50	Resurfacing	Overview page 27	0	<u>0</u> 0	<u>0</u> 0	21,951 21,951	20,589 20,589	<u>0</u> 0	<u>R&R</u> Total	PE/CST	0	42,540	OOCEA
99072 SIS Project	SR 408	Rouse Rd.	SR 50 (East)	1.30	Resurfacing	Overview page 27	2,994	1,300 1,300	<u>0</u> 0	<u>0</u> 0	<u>0</u> 0	<u>0</u> 0	<u>R&R</u> Total	PE/CST	0	4,294	OOCEA
99089 SIS Project	SR 408	SR 50 (West)	1-4	8.40	Resurfacing	Overview page 27	0	<u>0</u> 0	<u>0</u> 0	<u>0</u> 0	<u>0</u> 0	1,296 1,296	<u>R&R</u> Total	PE	ТВО	TBD	OOCEA

Orlando-Orange County Expressway Authority

			Project Descrip	tion			Historic			P	roject St	4-2017/18 atus and Cos	t		Estimated		
							Cost Prior to				(\$)	000's)			Future Cost After	Total Project	
Project	Project Name or			Length		2030 LRTP	2011/12						Funding	Project	2016/17	Cost	Responsible
Number	Designation	From	То	(Miles)	Work Description	Reference	(\$000's)	2012/13	2013/14	2014/15	2015/16	2016/17	Sources	Phases	(\$000's)	(\$000's)	Agency
99090	SR 528/Beachline Expy.	SR 436	SR 520	20.30	Resurfacing	Overview		<u>0</u>	<u>0</u>	<u>0</u>	<u>0</u>	2,946	<u>R&R</u>	PE			OOCEA
SIS Project						page 27	0	0	0	0	0	2,946	Total		TBD	TBD	
99091	Miscellaneous Resurfacing	Systemwide			Resurfacing	Overview		<u>0</u>	<u>575</u>	<u>575</u>	<u>0</u>	232	<u>R&R</u>	PE/CST			OOCEA
SIS Project	Projects					page 27	0	0	575	575	0	232	Total		0	1,382	
99058	Miscellaneous Lighting,	Systemwide			Renewal/Replacement Projects	Overview		5,794	2,423	2,135	10,967	1,909	<u>R&R</u>	PE/CST			OOCEA
SIS Project	Fencing, Bridge Repair,					page 27	8,664	5,794	2,423	2,135	10,967	1,909	Total		TBD	TBD	
	Drainage, etc.														l		
99059	Miscellaneous Landscape	Systemwide			Landscaping	Overview		1,622	1,195	<u>1,115</u>	1,095	1,095	<u>CF</u>	PE/CST			OOCEA
SIS Project	Projects					page 27	2,249	1,622	1,195	1,115	1,095	1,095	Total		TBD	TBD	
99073	Goldenrod Rd.	SR 528/Beachline Expy.	Narcoossee Rd.	2.00	Resurfacing	Overview		<u>0</u>	748	7,104	<u>0</u>	<u>0</u>	NSP	PE/CST			OOCEA
						page 27	0	0	748	7,104	0	0	Total		0	7,852	

Osceola County

			Project Description	on			Historic				Project S	14-2017/18 tatus and Cos	st		Estimated		
Project Number	Project Name or Designation	From	То	Length (Miles)	Work Description	2030 LRTP Reference	Cost Prior to 2013/14 (\$000's)	2013/14	2014/15	2015/1	6 2016/17	2017/18	Funding Sources	Project Phases	Future Cost After 2017/18 (\$000's)	Total Project Cost (\$000's)	Responsible Agency
92040	Bass Rd.	US 192	Landfill Entrance	1.41	Reconstruct 2 Lane Roadway	Not in LRTP	357	<u>0</u> 0	<u>0</u> 0	-	0 0	7,860 7,860	<u>LOST</u> Total	ROW/CST	0	8,217	Osceola Co.
92041	Bill Beck Blvd.	Osceola Pkwy.	Kissimmee Charter School	0.80	New 2-Lane Road	Tech. Rep. 3 page 21	638	<u>0</u>	<u>0</u> 0		0 7,981 0 7,981	-	<u>LFS</u> Total	CST	0	8,619	Osceola Co.
92042	Boggy Creek Rd. Phase I	Osceola Pkwy.	Orange/Osceola Co. Line	1.68	Widen to 4 Lanes	Tech. Rep. 3 page 21	3,678	<u>0</u>	<u>0</u> 0		0 0	16,180 16,180	<u>LFS</u> Total	ROW/CST	0	19,858	Osceola Co.
92043	Boggy Creek Rd. Phase II	Hilliard Isle Rd.	Osceola Pkwy.	1.40	Widen to 4 Lanes	Tech. Rep. 3 page 21	1,563	<u>0</u> 0	<u>0</u> 0		0 0	12,082 12,082	<u>LFS</u> Total	ROW/CST	0	13,645	Osceola Co.
92078	Buenaventura Blvd.	Osceola Pkwy.	Buttonwood Dr.	1.40	Widen to 6 Lanes	Tech. Rep. 3 page 21	0	0 <u>0</u> 0	0 <u>0</u> 0		0 <u>(</u> 0 (0,107	GCOF <u>LOST</u> Total	PD&E ROW/CST	0	7,000	Osceola Co.
92070	Canoe Creek Rd.	Old Canoe Creek Rd.	Deer Run Rd.	1.34	Widen to 4 Lanes	Tech. Rep. 3 page 37	11	<u>0</u> 0	<u>0</u> 0		<u>0</u> <u>0</u>	18,674 18,674	<u>LFS</u> Total	PE/ROW/CST	0	18,685	Osceola Co.
92079	Carroll St.	John Young Pkwy.	Michigan St.	1.51	Widen to 4 Lanes	Tech. Rep. 3 page 21	351	900 <u>0</u> 900	0 <u>0</u> 0	!	0 (0 0 3,540 0 3,540	5,310	GCOF GCOF Total	PE ROW/CST	0	10,101	Osceola Co.
92077	Goodman Rd.	Sand Mine Rd.	Tri-County Rd.	3.12	2-Lane Paving/Realignment	Tech. Rep. 3 page 21	806	<u>0</u>	<u>0</u> 0		0 24,500 0 24,500		<u>LFS</u> Total	ROW/CST	0	25,306	Osceola Co.
92080	Hoagland Blvd.	US 17/92	5th St.	2.61	Widen to 4 Lanes/Realignment	Tech. Rep. 3 page 21	7,704	<u>0</u> 0	<u>0</u> 0		0 47,503 0 47,503		<u>LOST</u> Total	ROW/CST	0	55,207	Osceola Co.
92071	Neptune Road Phase II	Partin Settlement Rd.	Old Canoe Creek Rd.	3.49	Widen to 4 Lanes	Tech. Rep. 3 page 37	1,783	<u>0</u> 0	<u>0</u> 0		0 64,257 0 64,257		<u>LFS</u> Total	PE/ROW/CST	0	66,040	Osceola Co.
92072	Neptune Road Phase III	Old Canoe Creek Rd.	US 192/441	0.49	Widen to 4 Lanes	Tech. Rep. 3 page 37	411	<u>0</u> 0	<u>0</u> 0		0 9,082 0 9,082	-1 -1	<u>LFS</u> Total	ROW/CST	0	9,493	Osceola Co.
92073	Old Canoe Creek Rd.	Kissimmee Park Rd.	Canoe Creek Rd.	2.23	Widen to 4 Lanes	Tech. Rep. 3 page 37	1,934	<u>0</u> 0	<u>0</u> 0		0 26,939 0 26,939		<u>LFS</u> Total	ROW/CST	0	28,873	Osceola Co.

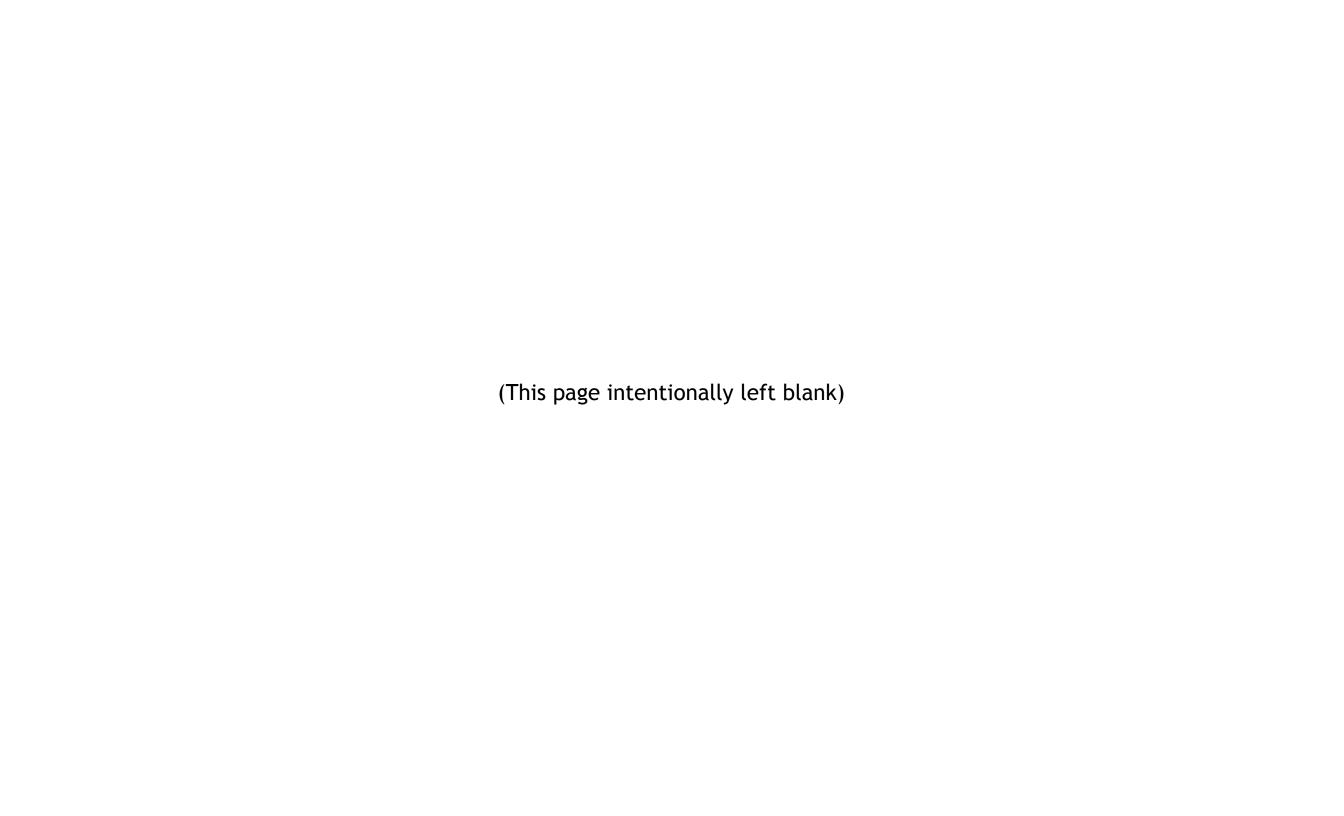
Note: All projects include sidewalks and non-designated bike lanes with the exception of the Goodman Road project.

Osceola County

			Project Descript	ion			Historic			F		4-2017/18 atus and Cos	t		Estimated		
							Cost Prior to				(\$	000's)			Future Cost After	Total Project	
Project	Project Name or			Length		2030 LRTP	2013/14						Funding	Project	2017/18	Cost	Responsible
Number	Designation	From	То	(Miles)	Work Description	Reference	(\$000's)	2013/14	2014/15	2015/16	2016/17	2017/18	Sources	Phases	(\$000's)	(\$000's)	Agency
92085	Osceola Parkway Phase II	Buenaventura Blvd.	Boggy Creek Rd	2.70	Widen to 4 Lanes	Tech. Rep. 3		5,606	10,988		0	<u>0</u>	<u>LFS</u>	ROW/CST			Osceola Co.
						page 37	1,850	5,606	10,988	5,831	0	0	Total		0	24,275	
92081	Pleasant Hill Rd.	at US 17/92			Intersection Improvement	Tech. Rep. 5		<u>0</u>	<u>0</u>	<u>0</u>	17,300	<u>0</u>	<u>LFS</u>	PE/ROW/CST			Osceola Co.
						page 46	248	0	0	0	17,300	0	Total		0	17,548	
92082	Poinciana Blvd. Phase IV	Pleasant Hill Rd.	Crescent Lakes Way	5.80	Widen to 4 Lanes	Tech. Rep. 3		<u>0</u>	5,000	<u>0</u>	<u>0</u>	0	LOST	PE			Osceola Co.
						page 21	0	0	5,000	0	0	0	Total		0	5,000	
92064	Shady Ln.	Partin Settlement Rd.	US 192	0.55	Widen to 5 Lanes	Tech. Rep. 3		0	0	300	0	0	LFS	PE			Osceola Co.
						page 21		<u>0</u>	<u>0</u>	<u>0</u>	<u>0</u>	<u>14,756</u>	<u>LFS</u>	ROW/CST			
							631	0	0	300	0	14,756	Total		0	15,687	
92075	Simpson Rd.	US 192/441	Florida's Turnpike	0.43	Widen to 4 Lanes	Tech. Rep. 3		<u>0</u>	<u>0</u>	<u>0</u>	<u>0</u>	8,259	<u>LFS</u>	ROW/CST			Osceola Co.
						page 37	1,203	0	0	0	0	8,259	Total		0	9,462	
92033	Sinclair Rd.	Goodman Rd.	Tradition Blvd.	1.40	New 4-Lane Road	Tech. Rep. 3		<u>0</u>	<u>0</u>	<u>0</u>	2,300	<u>0</u>	<u>LFS</u>	ROW/CST			Osceola Co.
						page 37	801	0	0	0	2,300	0	Total		0	3,101	
92067	Southport Connector	Cypress Pkwy.	Canoe Creek Rd.	13.00	New 4-Lane Limited Access	Tech. Rep. 3		<u>0</u>	<u>0</u>	<u>1,800</u>	<u>0</u>	3,500	LOST	PD&E/PE			Osceola Co.
					Roadway	page 28	505	0	0	1,800	0	3,500	Total		TBD	TBD	

			Project Descrip	tion			Historic Cost			Р	roject St	4-2017/18 atus and C 000's)	ost		Estimated Future	Total	
Project	Project Name or			Length		2030 LRTP	Prior to 2013/14						Funding	Project	2017/18	Project Cost	Responsible
Number	Designation	From	То	(Miles)	Work Description	Reference	(\$000's)	2013/14	2014/15	2015/16	2016/17	2017/18	Sources	Phases	(\$000's)	(\$000's)	Agency
77003	Dean Rd.	Orange/Seminole Co. Line	SR 426	1.10	Widen to 4 LanesΦ	Tech. Rep. 3		6,260	0	<u>0</u>	0	<u>0</u>	<u>OCST</u>	CST			Seminole Co.
						page 25	5,205	6,260	0	0	0	0	Total		0	11,465	
77005	Wymore Rd.	Orange/Seminole Co. Line	SR 436	1.30	Widen to 4 Lanes ⊕	Not in LRTP		<u>0</u>	<u>8,351</u>	<u>0</u>	0	<u>0</u>	LOGT/RIF/OCST	CST			Seminole Co.
							3,131	0	8,351	0	0	0	Total		0	11,482	
77006	New Oxford Rd.	SR 436	US 17/92	1.00	Widen to 4 Lanes & Roadway	Not in LRTP		6,200	0	0	0	0	OCST	ROW			Seminole Co.
					Extension ①			<u>0</u>	4,500	<u>0</u>	<u>0</u>	<u>0</u>	<u>OCST</u>	CST			
							1,000	6,200	4,500	0	0	0	Total		0	11,700	
77007	SR 46A/W. 25th St.	W of Club Rd.	E of Hartwell Ave.		Safety/Stormwater Improvements/	Tech. Rep. 5		650	0	0	0	0	OCST	ROW			Seminole Co.
					Widen Road/Add Turn Lanes/	page 46		<u>0</u>	<u>864</u>	<u>0</u>	<u>0</u>	<u>0</u>	LAP/OCST	CST			
					Curb & Gutter		1,560	650	864	0	0	0	Total		0	3,074	
77008	CR 419	at Lockwood Blvd.			Intersection Improvements	Tech. Rep. 5		<u>290</u>	<u>0</u>	<u>0</u>	0	<u>0</u>	<u>OCST</u>	CST			Seminole Co.
						page 46	125	290	0	0	0	0	Total		0	415	
77009	CR 46A	Orange Blvd.	Rinehart Rd.	1.00	Widen to 6 Lanes®	Tech. Rep. 3		1,270	<u>0</u>	0	<u>0</u>	0	<u>RIF</u>	PE			Seminole Co.
						page 25	0	1,270	0	0	0	0	Total		TBD	TBD	

 $[\]Phi$ Project includes bicycle lanes and sidewalk facilities.



Section VI

MetroPlan Orlando Transportation Improvement Program Aviation Projects

Greater Orlando Aviation Authority

FDOT Financial Management			2030 LRTP	Historic Cost Prior to 2013/14			ject Statu	4-2017/18 s & Cost (\$	000s)	Funding	Estimated Future Cost After 2017/18	Total Project Cost	Consistent with Airport
Number	Airport/Responsible Agency	Project Description	Reference	(\$000's)	2013/14	2014/15	2015/16	2016/17	2017/18	Sources	(\$000's)	(\$000's)	Master Plans?
4183181	Orlando International Airport/	Interim Widening of South Access Rd.	Overview		0	7,515	0	0	0	DIS			Yes
SIS Project	Greater Orlando Aviation Authority		page 65		0	.,		1		DPTO			
					<u>0</u>			<u>0</u>		<u>LF</u>			
				0	0	12,257	0	0	0	Total	0	12,257	
4298821	Orlando International Airport/	Runway 18R/36L Rehabilitation	Overview		1,240	0	0	0	0	DDR			Yes
SIS Project	Greater Orlando Aviation Authority		page 65		198	0	0	0	0	DPTO			
					8,625		0	0	0	FAA			
					<u>1,437</u>	_	0	0		<u>LF</u>			
				703	11,500	0	0	0	0	Total	0	12,203	
4312011	Orlando International Airport/	Dowden Rd. Extension	Overview		0	0	0	0	15,000	GMR			Yes
SIS Project	Greater Orlando Aviation Authority		page 65		<u>0</u>	<u>0</u>	<u>0</u>	<u>0</u>	<u>15,000</u>	<u>LF</u>			
				0	0	0	0	0	30,000	Total	0	30,000	
4315871	Orlando Executive Airport/	Aviation Preservation Project	Overview		385	454	158	59	1,000	DDR			Yes
	Greater Orlando Aviation Authority		page 65		0	251	790	845	0	DPTO			
					<u>385</u>			903	<u>1,000</u>	<u>LF</u>			
				470	770	1,411	1,896	1,807	2,000	Total	0	8,354	
4315881	Orlando International Airport/	Terminal Improvements	Overview		1,860	1,515	2,344	2,163	2,115	DDR			Yes
SIS Project	Greater Orlando Aviation Authority		page 65		0	766	0	0	0	DPTO			
					<u>1,860</u>	2,281	2,344	2,163	<u>2,115</u>	<u>LF</u>			
				90	3,720	4,562	4,688	4,326	4,230	Total	0	21,616	
4315891	Orlando International Airport/	Security Improvements	Overview		500	0	0	500	500	DDR			Yes
SIS Project	Greater Orlando Aviation Authority		page 65		0	500	500	0	0	DPTO			
					<u>500</u>			<u>500</u>	<u>500</u>	<u>LF</u>			
				100	1,000	1,000	1,000	1,000	1,000	Total	0	5,100	

Greater Orlando Aviation Authority

FDOT Financial				Historic Cost Prior to		Pro		1-2017/18 s & Cost (\$			Estimated Future Cost After	Total Project	Consistent with
Management	Attack of (Daniel and Mark Arrange)	Desired Description	2030 LRTP	2013/14	2042744	204.4/45	2045/46	2044/47	2047/40	Funding	2017/18	Cost	Airport
Number	Airport/Responsible Agency	Project Description	Reference	(\$000's)	2013/14	2014/15	2015/16	2016/17	201//18	Sources	(\$000's)	(\$000's)	Master Plans?
4315971	Orlando International Airport/	Baggage Inspection System	Overview		5,600	5,800	6,000	5,800	5,850	DDR			Yes
SIS Project	Greater Orlando Aviation Authority	Pods C & D	page 65		<u>5,600</u>	<u>5,800</u>	6,000	<u>5,800</u>	<u>5,850</u>	<u>LF</u>			
				20,102	11,200	11,600	12,000	11,600	11,700	Total	0	78,202	
4336201	Orlando International Airport/	FAA Airfield Improvements	Overview		1,853	2,923	3,200	3,000	3,000	DDR			Yes
SIS Project	Greater Orlando Aviation Authority		page 65		0	177	0	0	0	DPTO			
					<u>1,852</u>	3,100	3,200	3,000	3,000	<u>LF</u>			
				0	3,705	6,200	6,400	6,000	6,000	Total	0	28,305	

Kissimmee Gateway Airport

FDOT Financial				Historic Cost Prior to		Pro	2013/14 ject Status	4-2017/18 s & Cost (\$	000s)		Estimated Future Cost After	Total Project	Consistent with
Management Number	Airport/Responsible Agency	Project Description	2030 LRTP Reference	2013/14 (\$000's)	2013/14	2014/15	2015/16	2016/17	2017/18	Funding Sources	2017/18 (\$000's)	Cost (\$000's)	Airport Master Plans?
4184871 SIS Project	Kissimmee Gateway Airport/ City of Kissimmee	Rehab Runway 6-24	Overview page 65	0	2,520 140 <u>140</u> 2,800	0 <u>0</u>	0 0	0 0 <u>0</u> 0	0 0 <u>0</u> 0	FAA DPTO <u>LF</u> Total	0	2,800	Yes
4184881 SIS Project	Kissimmee Gateway Airport/ City of Kissimmee	Reconfigure Vault Control for Air Traffic Control Tower	Overview page 65	0	240① 60① 300	<u>0</u>	0	0 <u>0</u> 0	0 <u>0</u> 0	DPTO <u>LF</u> Total	0	300	Yes
4184911 SIS Project	Kissimmee Gateway Airport/ City of Kissimmee	Aviation Safety Project	Overview page 65	0	0 470 <u>470</u> 940	0 784 <u>784</u> 1,568	852 <u>938</u>	395 <u>646</u>	1,100 <u>1,100</u>	DDR DPTO <u>LF</u> Total	0	7,877	Yes
4315561 SIS Project	Kissimmee Gateway Airport/ City of Kissimmee	Extend Runway 6 & Taxiway B Design	Overview page 65	0	0 <u>0</u> 0	0 <u>0</u> 0	0 <u>0</u> 0	400 400 800	0 <u>0</u> 0	DDR <u>LF</u> Total	0	800	Yes
4315571 SIS Project	Kissimmee Gateway Airport/ City of Kissimmee	Rehab Taxiways C & A Construction	Overview page 65	0	0 0 <u>0</u> 0	0 0 <u>0</u> 0	3,600 200 <u>200</u> 4,000	0 <u>0</u>	0 0 <u>0</u> 0	FAA DPTO <u>LF</u> Total	0	4,000	Yes
4315581 SIS Project	Kissimmee Gateway Airport/ City of Kissimmee	Rehab Taxiways C & A Design	Overview page 65	0	0 <u>0</u> 0	120 <u>30</u> 150	<u>0</u>	0 <u>0</u> 0	0 <u>0</u> 0	DPTO <u>LF</u> Total	0	150	Yes

① These funds are shown as programmed in FDOT's Five Year Work Program. The Kissimmee Gateway Airport's Joint Automated Capital Improvement Program (JACIP) shows that project #4184881 is being deleted as a separate project, since it will be included in the construction of a control tower and potentially be funded 90% FAA AIP funding.

Kissimmee Gateway Airport

FDOT Financial				Historic Cost Prior to		Pro	2013/14 ject Status	4-2017/18 s & Cost (\$	000s)		Estimated Future Cost After	Total Project	Consistent with
Management Number	Airport/Responsible Agency	Project Description	2030 LRTP Reference	2013/14 (\$000's)	2013/14	2014/15	2015/16	2016/17	2017/18	Funding Sources	2017/18 (\$000's)	Cost (\$000's)	Airport Master Plans?
Candidate® KGA - 52 SIS Project	Kissimmee Gateway Airport/ City of Kissimmee	Reconstruct Taxiway B & Construct Taxiway B Apron - Construction	Overview page 65	0	855 23 <u>23</u> 90 1	0 0 <u>0</u> 0	0 <u>0</u>	0 0 <u>0</u>	0 0 <u>0</u>	FAA FDOT <u>LF</u> Total	0	901	Yes
Candidate KGA - 1 SIS Project	Kissimmee Gateway Airport/ City of Kissimmee	Entry Road Beautification	Overview page 65	0	10 10	10 10	<u>10</u>	10 10	<u>0</u> 0		0	40	Yes
Candidate KGA - 5 SIS Project	Kissimmee Gateway Airport/ City of Kissimmee	Marathon Flight School Obstruction Removal	Overview page 65	0	570 15 <u>15</u> 600	0 0 <u>0</u> 0	0 <u>0</u>	0 0 <u>0</u> 0	0 0 <u>0</u> 0	FAA FDOT <u>LF</u> Total	0	600	Yes
Candidate KGA - 7 SIS Project	Kissimmee Gateway Airport/ City of Kissimmee	Taxiway D Capacity Enhancements Hold Apron - Design	Overview page 65	0	80 <u>20</u> 100	0 <u>0</u> 0	<u>0</u>	0 <u>0</u> 0	0 <u>0</u> 0	FDOT <u>LF</u> Total	0	100	Yes
Candidate KGA - 37 SIS Project	Kissimmee Gateway Airport/ City of Kissimmee	Clearspan Hangar Auto Access & Parking	Overview page 65	0	75 <u>75</u> 150	<u>0</u>	0	0 <u>0</u> 0	0 <u>0</u> 0	FDOT <u>LF</u> Total	0	150	Yes
Candidate KGA - 38 SIS Project	Kissimmee Gateway Airport/ City of Kissimmee	Connector Taxiways D-1, A-5, I & North Ramps - Construction	Overview page 65	0	1,995 53 <u>53</u> 2,101	0 0 <u>0</u> 0	0 <u>0</u>	0 0 <u>0</u> 0	0 0 <u>0</u> 0	FDOT	0	2,101	Yes

① Projects shown as "Candidate" are not currently programmed in FDOT's Five Year Work Program, but are included in the Kissimmee Gateway Airport's Joint Automated Capital Improvement Program (JACIP).

Kissimmee Gateway Airport

FDOT Financial				Historic Cost Prior to		Pro		4-2017/18 s & Cost (\$			Estimated Future Cost After	Total Project	Consistent with
Management Number	Airport/Responsible Agency	Project Description	2030 LRTP Reference	2013/14 (\$000's)	2013/14	2014/15	2015/16	2016/17	2017/18	Funding Sources	2017/18 (\$000's)	Cost (\$000's)	Airport Master Plans?
Candidate	Kissimmee Gateway Airport/	Rehab Edge Lighting & Signage for	Overview		616	0	0	0	0	FAA			Yes
KGA - 39	City of Kissimmee	Runway 15-33 - Construction	page 65		16	-	0	0		FDOT			
SIS Project					<u>16</u>		0	0		<u>LF</u>			
				0	648	0	0	0	0	Total	0	648	
Candidate	Kissimmee Gateway Airport/	Airfield Maintenance Equipment	Overview		<u>132</u>	<u>0</u>	<u>0</u>	<u>0</u>	<u>0</u>	<u>LF</u>			Yes
KGA - 40	City of Kissimmee		page 65	0	132	0	0	0	0	Total	0	132	
SIS Project													
Candidate	Kissimmee Gateway Airport/	Taxiway D Capacity Enhancements	Overview		0	380	0	0	0	FAA			Yes
KGA - 41	City of Kissimmee	Hold Apron - Construction	page 65		0	10	0	0	0	FDOT			
SIS Project					<u>0</u>	<u>10</u>	<u>0</u>	<u>0</u>	<u>0</u>	<u>LF</u>			
				0	0	400	0	0	0	Total	0	400	
Candidate	Kissimmee Gateway Airport/	Construct Executive Clearspan	Overview		0	650	0	0	0	FDOT			Yes
KGA - 8	City of Kissimmee	Hangar - TBD	page 65		<u>0</u>	<u>650</u>		<u>0</u>	<u>0</u>	<u>LF</u>			
SIS Project				0	0	1,300	0	0	0	Total	0	1,300	
Candidate	Kissimmee Gateway Airport/	Rehab Runway 6/24 & MIRLS	Overview		0	1,995	0	0	0	FAA			Yes
KGA - 42	City of Kissimmee	Construction	page 65		0	53	0	0	0	FDOT			
SIS Project					<u>0</u>			<u>0</u>		<u>LF</u>			
				0	0	2,101	0	0	0	Total	0	2,101	
Candidate	Kissimmee Gateway Airport/	Rehab Terminal Building	Overview		0	240	0	0	0	FAA			Yes
KGA - 43	City of Kissimmee		page 65		<u>0</u>	<u>60</u>		<u>0</u>	<u>0</u>	<u>LF</u>			
SIS Project				0	0	300	0	0	0	Total	0	300	

Kissimmee Gateway Airport

FDOT Financial				Historic Cost Prior to		Pro		4-2017/18 s & Cost (\$	000s)		Estimated Future Cost After	Total Project	Consistent with
Management Number	Airport/Responsible Agency	Project Description	2030 LRTP Reference	2013/14 (\$000's)	2013/14	2014/15	2015/16	2016/17	2017/18	Funding Sources	2017/18 (\$000's)	Cost (\$000's)	Airport Master Plans?
Candidate KGA - 44 SIS Project	Kissimmee Gateway Airport/ City of Kissimmee	Rehab Edge Lighting & Signage for Runway 15/33 - Design	Overview page 65	0	0 <u>0</u> 0	120 <u>30</u> 150	<u>0</u>	0 <u>0</u> 0	0 <u>0</u> 0	FDOT <u>LF</u> Total	0	150	Yes
Candidate KGA - 45 SIS Project	Kissimmee Gateway Airport/ City of Kissimmee	Rehab Existing Pavement	Overview page 65	0	0 0 <u>0</u> 0	285 8 <u>8</u> 301	0 0 <u>0</u> 0	0 0 <u>0</u> 0	0 0 <u>0</u> 0	FAA FDOT <u>LF</u> Total	0	301	Yes
Candidate KGA - 46 SIS Project	Kissimmee Gateway Airport/ City of Kissimmee	Rehab Pavement & Lighting for Runway 6/24 - Design	Overview page 65	0	0 <u>0</u> 0	120 <u>30</u> 150	<u>0</u>	0 <u>0</u> 0	0 <u>0</u> 0	FDOT <u>LF</u> Total	0	150	Yes
Candidate KGA - 18 SIS Project	Kissimmee Gateway Airport/ City of Kissimmee	Rehab Taxiways C and A from Runway 15 - Construction	Overview page 65	0	0 0 <u>0</u> 0	0 0 <u>0</u> 0	100 <u>100</u>	0 0 <u>0</u> 0	0 0 <u>0</u> 0	FAA FDOT <u>LF</u> Total	0	301	Yes
Candidate KGA - 47 SIS Project	Kissimmee Gateway Airport/ City of Kissimmee	Heliport - Design	Overview page 65	0	0 <u>0</u> 0	0 <u>0</u> 0	4	0 <u>0</u> 0	0 <u>0</u> 0	FDOT <u>LF</u> Total	0	21	Yes
Candidate KGA - 48 SIS Project	Kissimmee Gateway Airport/ City of Kissimmee	Rehab Edge Lighting & Signage for Runway 15/33 - Construction	Overview page 65	0	0 0 <u>0</u> 0	0 0 <u>0</u> 0	618 16 <u>16</u> 650		0 0 <u>0</u> 0	FAA FDOT <u>LF</u> Total	0	650	Yes

Kissimmee Gateway Airport

FDOT Financial Management Number	Airport/Responsible Agency	Project Description	2030 LRTP Reference	Historic Cost Prior to 2013/14 (\$000's)	2013/14		ject Statu:	4-2017/18 s & Cost (\$ 2016/17	000s)	Funding Sources	Estimated Future Cost After 2017/18 (\$000's)	Total Project Cost (\$000's)	Consistent with Airport Master Plans?
Candidate	Kissimmee Gateway Airport/	Rehab Pavement & Lighting for	Overview		0	0	0	1,995	0	FAA			Yes
KGA - 49	City of Kissimmee	Runway 6/24 - Construction	page 65		0	0	0	53	0	FDOT			
SIS Project					<u>0</u>	<u>0</u>	<u>0</u>	<u>53</u>	<u>0</u>	<u>LF</u>			
				0	0	0	0	2,101	0	Total	0	2,101	
Candidate	Kissimmee Gateway Airport/	Airport Master Plan Update	Overview		0	0	0	238	0	FAA			Yes
KGA - 50	City of Kissimmee	(AMP MP2)	page 65		0	0	0	6	0	FDOT			
SIS Project					<u>0</u>	<u>0</u>	<u>0</u>	<u>6</u>	<u>0</u>	<u>LF</u>			
				0	0	0	0	250	0	Total	0	250	
Candidate	Kissimmee Gateway Airport/	Heliport - Construction	Overview		0	0	0	131	0	FAA			Yes
KGA - 51	City of Kissimmee		page 65		<u>0</u>	<u>0</u>	<u>0</u>	<u>3</u>	<u>0</u>	<u>FDOT</u>			
SIS Project				0	0	0	0	134	0	Total	0	134	

Orlando Sanford International Airport

FDOT Financial				Historic Cost Prior to		Pro		4-2017/18 s & Cost (\$	000s)		Estimated Future Cost After	Total Project	Consistent with
Management Number	Airport/Responsible Agency	Project Description	2030 LRTP Reference	2013/14 (\$000's)	2013/14	2014/15	2015/16	2016/17	2017/18	Funding Sources	2017/18 (\$000's)	Cost (\$000's)	Airport Master Plans?
4052011	Orlando Sanford International Airport/	Design & Construct Taxiway Alpha	Overview		5,850	0	0	0	0	FAA			Yes
SIS Project	Sanford Airport Authority	Phase 2 between Taxiway A3 &	page 65		325	0	0	0	0	DPTO			
		Runway 18-36			<u>325</u>	<u>0</u>	<u>0</u>	<u>0</u>	<u>0</u>	<u>LF</u>			
				0	6,500	0	0	0	0	Total	0	6,500	
4098071	Orlando Sanford International Airport/	Expand Terminal Building	Overview		0	1,000	1,000	0	0	DDR			Yes
SIS Project	Sanford Airport Authority		page 65		<u>0</u>	<u>1,000</u>	<u>1,000</u>	<u>0</u>	<u>0</u>	<u>LF</u>			
				0	0	2,000	2,000	0	0	Total	0	4,000	
4098081	Orlando Sanford International Airport/	Construct Parking Garage (Phase 2)	Overview		850 ①	1,811①	1,801@	912①	1,800@	DDR			Yes
SIS Project	Sanford Airport Authority		page 65		<u>966@</u>	<u>1,811①</u>	<u>1,801@</u>	<u>912</u>	<u>1,800@</u>	<u>LF</u>			
				0	1,816	3,622	3,602	1,824	3,600	Total	0	14,464	
4144531	Orlando Sanford International Airport/	Construct Taxiway F	Overview		0	0	0	5,000	0	FAA			Yes
SIS Project	Sanford Airport Authority		page 65		0	0	0	300	0	DDR			
					<u>0</u>	<u>0</u>	<u>0</u>	<u>300</u>	<u>0</u>	<u>LF</u>			
				0	0	0	0	5,600	0	Total	0	5,600	
4144541	Orlando Sanford International Airport/	Taxiway Improvements	Overview		5,850	0	0	0	0	FAA			Yes
SIS Project	Sanford Airport Authority		page 65		325	0	0	0	0	DPTO			
					<u>325</u>	<u>0</u>	0	0	<u>0</u>	<u>LF</u>			
				0	6,500	0	0	0	0	Total	0	5,200	
4315981	Orlando Sanford International Airport/	Construct Taxiway T	Overview		0	0	0	5,500	0	FAA			Yes
SIS Project	Sanford Airport Authority		page 65		0	0	0	310	0	DDR			
					<u>0</u>	<u>0</u>	0	<u>310</u>	<u>0</u>	<u>LF</u>			
				0	0	0	0	6,120	0	Total	0	6,120	

① These funds are shown as programmed in FDOT's Five Year Work Program for project #4098081. The Sanford Airport Authority's Joint Automated Capital Improvement Program (JACIP) shows \$7,000,000 each in state and local funds allocated in FY 2016/17.

Orlando Sanford International Airport

FDOT Financial				Historic Cost Prior to		Pro		4-2017/18 s & Cost (\$	000s)		Estimated Future Cost After	Total Project	Consistent with
Management Number	Airport/Responsible Agency	Project Description	2030 LRTP Reference	2013/14 (\$000's)	2013/14	2014/15	2015/16	2016/17	2017/18	Funding Sources	2017/18 (\$000's)	Cost (\$000's)	Airport Master Plans?
4315991 SIS Project	Orlando Sanford International Airport/ Sanford Airport Authority	Rehab West Ramp & Apron	Overview page 65	0	5,850 325 <u>325</u> 6,500	0 0 <u>0</u> 0	0 0 <u>0</u>	0 0 <u>0</u>	0 0 <u>0</u>	FAA DPTO <u>LF</u> Total	0	10,000	Yes
4316001 SIS Project	Orlando Sanford International Airport/ Sanford Airport Authority	Discretionary Capacity Airport Improvement Project	Overview page 65	790	715 96 <u>811</u>	100 57 <u>157</u> 314	92 50 <u>142</u>	0	1,133 0 1,133 2,266	DDR DPTO LF Total	0	7,534	Yes
4332781 SIS Project	Orlando Sanford International Airport/ Sanford Airport Authority	Extend Runway 18-36 - Construction	Overview page 65	0	0 <u>0</u> 0	0 <u>0</u> 0	0 <u>0</u> 0	0 <u>0</u> 0	4,400© 4,400© 8,800	GMR <u>LF</u> Total	0	8,800	Yes
Candidate@ SIS Project OSIA - 58	Orlando Sanford International Airport/ Sanford Airport Authority	Construct (2) 20,000-Gallon Fuel Storage Tanks, Dispensing Devices & Back-up Generator	Overview page 65	0	135 <u>135</u> 270	0 <u>0</u> 0	0	0 <u>0</u> 0	0 <u>0</u> 0	FDOT <u>LF</u> Total	0	270	Yes
Candidate SIS Project OSIA - 20	Orlando Sanford International Airport/ Sanford Airport Authority	Design & Construct Law Enforcement Firearms Training Facility	Overview page 65	0	1,050 <u>1,050</u> 2,100	0 <u>0</u> 0	<u>0</u>	0 <u>0</u> 0	0 <u>0</u> 0	FDOT <u>LF</u> Total	0	2,100	Yes
Candidate SIS Project OSIA - 33	Orlando Sanford International Airport/ Sanford Airport Authority	TSA Passenger Screening Information Display System	Overview page 65	0	<u>8</u>	<u>0</u> 0	<u>0</u> 0	<u>0</u> 0	<u>0</u> o	<u>FDOT</u> Total	0	8	Yes

① These funds are shown as programmed in FDOT's Five Year Work Program for project #4332781. The Sanford Airport Authority's Joint Automated Capital Improvement Program (JACIP) shows \$8,000,000 in FAA funds and \$400,000 each in state and local funds allocated in FY 2016/17.

² Projects shown as "Candidate" are not currently programmed in FDOT's Five Year Work Program, but are included in the Sanford Airport Authority's Joint Automated Capital Improvement Program (JACIP).

Orlando Sanford International Airport

FDOT Financial Management Number	Airport/Responsible Agency	Project Description	2030 LRTP Reference	Historic Cost Prior to 2013/14 (\$000's)	2013/14		2013/14 ject Status 2015/16	<u> </u>	000s)	Funding Sources	Estimated Future Cost After 2017/18 (\$000's)	Total Project Cost (\$000's)	Consistent with Airport Master Plans?
Candidate SIS Project OSIA - 9	Orlando Sanford International Airport/ Sanford Airport Authority	Improve Airport Entrance near Airport Blvd. & Mellonville Ave.	Overview page 65	0	300 300		<u>0</u>	<u>0</u> 0	<u>0</u> o	<u>LF</u> Total	0	300	Yes
Candidate SIS Project OSIA - 43	Orlando Sanford International Airport/ Sanford Airport Authority	Install Artificial Turf on SFB Primary Air Carrier Runway to Minimize Wildlife Intrusion	Overview page 65	0	3,000 407 <u>80</u> 3,487	80 <u>80</u>	80 <u>80</u>	3,000 80 <u>80</u> 3,160	0	FAA FDOT <u>LF</u> Total	0	12,967	Yes
Candidate SIS Project OSIA - 30	Orlando Sanford International Airport/ Sanford Airport Authority	Replace Terminal Building Passenger Loading Bridges	Overview page 65	0	1,300 1,300		1,300 1,300	1,300 1,300		<u>LF</u> Total	0	6,500	Yes
Candidate SIS Project OSIA - 46	Orlando Sanford International Airport/ Sanford Airport Authority	Replace Airfield Incandescent Lighting with LED Illumination	Overview page 65	0	1,400 0 <u>78</u> 1,478	78 <u>78</u>	0 <u>0</u>	0 0 <u>0</u> 0	0 0 <u>0</u> 0	FAA FDOT <u>LF</u> Total	0	1,634	Yes
Candidate SIS Project OSIA - 59	Orlando Sanford International Airport/ Sanford Airport Authority	Widen Airport Blvd. from Red Cleveland Blvd. to Mellonville Ave.	Overview page 65	0	2,878 2,878 5,756	<u>0</u>	0 <u>0</u> 0	0 <u>0</u> 0	0 <u>0</u> 0	FDOT <u>LF</u> Total	0	5,756	Yes
Candidate SIS Project OSIA - 42	Orlando Sanford International Airport/ Sanford Airport Authority	Rehab Southwest Ramp & Apron (Phase 2)	Overview page 65	0	7,000 389 <u>389</u> 7,778	0 <u>0</u>	0 <u>0</u>	0 0 <u>0</u> 0	0 0 <u>0</u> 0	FAA FDOT <u>LF</u> Total	0	7,778	Yes
Candidate SIS Project OSIA - 60	Orlando Sanford International Airport/ Sanford Airport Authority	Purchase Ramp Sweeper Truck	Overview page 65	0	120 <u>120</u> 240	<u>0</u>	0 <u>0</u> 0	0 <u>0</u> 0	0 <u>0</u> 0	FDOT <u>LF</u> Total	0	240	Yes

Orlando Sanford International Airport

FDOT Financial				Historic Cost Prior to		Pro	2013/14 ject Status	4-2017/18 s & Cost (\$	000s)		Estimated Future Cost After	Total Project	Consistent with
Management Number	Airport/Responsible Agency	Project Description	2030 LRTP Reference	2013/14 (\$000's)	2013/14	2014/15	2015/16	2016/17	2017/18	Funding Sources	2017/18 (\$000's)	Cost (\$000's)	Airport Master Plans?
Candidate	Orlando Sanford International Airport/	Construct Apron & Ramp in Northside	Overview		0	2,875	0	0	0	FAA			Yes
SIS Project	Sanford Airport Authority	Aviation Complex (Phase 2)	page 65		0	160	0	0	0	FDOT			
OSIA - 68®					<u>0</u>	<u>160</u>	<u>0</u>	<u>0</u>	<u>0</u>	<u>LF</u>			
				0	0	3,195	0	0	0	Total	0	3,195	
Candidate	Orlando Sanford International Airport/	Design/Construct Large Commercial	Overview		0	3,500	0	0	0	FDOT			Yes
SIS Project	Sanford Airport Authority	Maintenance Hanger/Reservation	page 65		<u>0</u>	<u>3,500</u>	<u>0</u>	<u>0</u>	<u>0</u>	<u>LF</u>			
OSIA - 63		Center		0	0	7,000	0	0	0	Total	0	7,000	
Candidate	Orlando Sanford International Airport/	Design & Construct Chemical Storage/	Overview		0	500	0	0	0	FDOT			Yes
SIS Project	Sanford Airport Authority	Equipment Maintenance Building	page 65		<u>0</u>	<u>500</u>	<u>0</u>	<u>0</u>	<u>0</u>	<u>LF</u>			
OSIA - 11				0	0	1,000	0	0	0	Total	0	1,000	
Candidate	Orlando Sanford International Airport/	Construct Access Road for Northside	Overview		0	630	0	0	0	FAA			Yes
SIS Project	Sanford Airport Authority	Aviation Complex (Phase 1)	page 65		0	35	0	0	0	FDOT			
OSIA - 12					<u>0</u>	<u>35</u>	<u>0</u>	<u>0</u>	<u>0</u>	<u>LF</u>			
				0	0	700	0	0	0	Total	0	700	
Candidate	Orlando Sanford International Airport/	Construct New Airfield Electrial Vault	Overview		0	1,425	0	0	0	FAA			Yes
SIS Project	Sanford Airport Authority		page 65		0	38	0	0	0	FDOT			
OSIA - 51					<u>0</u>	<u>38</u>	<u>0</u>	<u>0</u>	<u>0</u>	<u>LF</u>			
				0	0	1,501	0	0	0	Total	0	1,501	
Candidate	Orlando Sanford International Airport/	Extend Computerized Access Control	Overview		0	1,400	0	0	0	FAA			Yes
SIS Project	Sanford Airport Authority	System to Remainder of Fenced	page 65		0	80	0	0	0	FDOT			
OSIA - 4		Perimeter			<u>0</u>	<u>80</u>	<u>0</u>	<u>0</u>	<u>0</u>	<u>LF</u>			
				0	0	1,560	0	0	0	Total	0	1,560	

① The OSIA - 68 project had the Financial Management number of 4208461 in the Five Year Work Program and TIP in previous years. However, this project is not funded in the FY 2013/14-2017/18 Five Year Work Program and TIP and is therefore shown as an unfunded candidate project.

Orlando Sanford International Airport

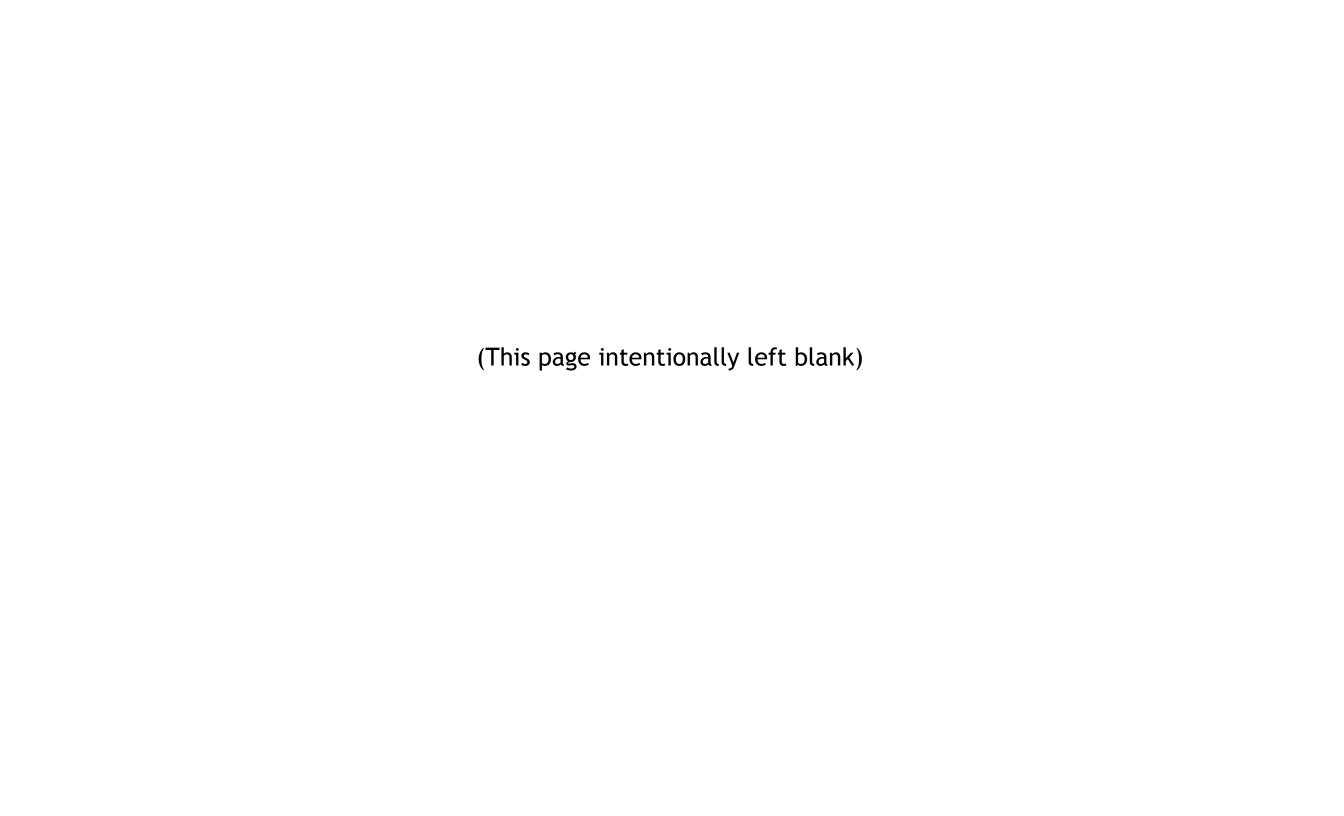
FDOT Financial				Historic Cost Prior to		Pro	2013/14 ject Status	1-2017/18 s & Cost (\$	000s)		Estimated Future Cost After	Total Project	Consistent with
Management Number	Airport/Responsible Agency	Project Description	2030 LRTP Reference	2013/14 (\$000's)	2013/14	2014/15	2015/16	2016/17	2017/18	Funding Sources	2017/18 (\$000's)	Cost (\$000's)	Airport Master Plans?
Candidate SIS Project OSIA - 36	Orlando Sanford International Airport/ Sanford Airport Authority	Purchase & Install Automated Vehicle Identifier System	Overview page 65	0	0 <u>0</u> 0	150 <u>150</u> 300	<u>0</u>	0 <u>0</u> 0	0 <u>0</u> 0	FDOT <u>LF</u> Total	0	300	Yes
Candidate SIS Project OSIA - 44	Orlando Sanford International Airport/ Sanford Airport Authority	Design & Construct "Cell Phone" Parking Lot	Overview page 65	0	0 <u>0</u> 0	150 <u>150</u> 300	0 <u>0</u>	0 <u>0</u> 0	0 <u>0</u> 0	FDOT <u>LF</u> Total	0	300	Yes
Candidate SIS Project OSIA - 61	Orlando Sanford International Airport/ Sanford Airport Authority	Widen Airport Blvd. from Mellonville Ave. to CR 427	Overview page 65	0	0 <u>0</u> 0	2,453 <u>818</u> 3,271	0 <u>0</u> 0	0 <u>0</u> 0	0 <u>0</u> 0	FDOT <u>LF</u> Total	0	3,271	Yes
Candidate SIS Project OSIA - 62	Orlando Sanford International Airport/ Sanford Airport Authority	Extend Runway 18-36 - Design	Overview page 65	0	0 0 <u>0</u> 0	1,125 55 <u>55</u> 1,235	0 <u>0</u>	0 0 <u>0</u> 0	0 0 <u>0</u> 0	FAA FDOT <u>LF</u> Total	0	1,235	Yes
Candidate SIS Project OSIA - 52	Orlando Sanford International Airport/ Sanford Airport Authority	Relocate Taxiway Bravo west of Funway 18/36 & Taxiway Kilo	Overview page 65	0	0 0 <u>0</u> 0	0 0 <u>0</u> 0	7,000 184 <u>184</u> 7,368	0 0 <u>0</u> 0	0 0 <u>0</u> 0	FAA FDOT <u>LF</u> Total	0	7,368	Yes
Candidate SIS Project OSIA - 71	Orlando Sanford International Airport/ Sanford Airport Authority	Construct Taxiway Alpha (Phase 4)	Overview page 65	0	0 0 <u>0</u> 0	0 0 <u>0</u> 0	7,000 389 <u>389</u> 7,778	0 0 <u>0</u> 0	0 0 <u>0</u>	FAA FDOT <u>LF</u> Total	0	7,778	Yes

Orlando Sanford International Airport

FDOT Financial Management			2030 LRTP	Historic Cost Prior to 2013/14		Pro	2013/14 ject Status	4-2017/18 s & Cost (\$		Funding	Estimated Future Cost After 2017/18	Total Project Cost	Consistent with Airport
Number	Airport/Responsible Agency	Project Description	Reference	(\$000's)	2013/14	2014/15	2015/16	2016/17	2017/18	Sources	(\$000's)	(\$000's)	Master Plans?
Candidate SIS Project	Orlando Sanford International Airport/ Sanford Airport Authority	Relocate Taxiway K	Overview page 65		0	0	2,790 155	0	0	FAA FDOT			Yes
OSIA - 64	Samora Amport Additiontly		page 03			0	155 155	0	<u>0</u>	LF			
				0	0	0		0		Total	0	3,100	
Candidate	Orlando Sanford International Airport/	Extend Taxiway Charlie	Overview		0	0	1,500	0	0	FAA			Yes
SIS Project	Sanford Airport Authority	to ARFF Station	page 65		0	0	39	0	0	FDOT			
OSIA - 54				0	0	0 0	39 1,578	0	0	<u>LF</u>	0	4 570	
				U	U	U	•	U	U	Total	U	1,578	
Candidate	Orlando Sanford International Airport/	Rehab Southwest Ramp & Apron	Overview		0	0	.,	0	0				Yes
SIS Project	Sanford Airport Authority	(Phase 3)	page 65		0	0	389	0	0	FDOT			
OSIA - 67				0	<u>v</u>	0	389 7,778	0	0	<u>LF</u> Total	0	7,778	
							,					7,770	
Candidate SIS Project	Orlando Sanford International Airport/ Sanford Airport Authority	Extend Runway 18-36 - Acquire Land	Overview page 65		0	0	4,000 200	0	0	FAA FDOT			Yes
OSIA - 65	Samora Amport Authority		page 03			0	200 200	0	<u>0</u>	LF			
00				0	0	0		0		Total	0	4,400	
Candidate	Orlando Sanford International Airport/	Construct Taxiway Alpha (Phase 4)	Overview		0	0	0	4,950	0	FAA			Yes
SIS Project	Sanford Airport Authority		page 65		0	0	0	275		FDOT			
OSIA - 53					0	0	0	<u>275</u>	_	<u>LF</u>			
				0	0	0	0	5,500	0	Total	0	5,500	
Candidate	Orlando Sanford International Airport/	Replace Airfield Signs Affected by	Overview		0	0	0	1,035					Yes
SIS Project	Sanford Airport Authority	Change in Runway Magnetic Heading	page 65		0	0	0	58		FDOT			
OSIA - 50				0	0	0 0	0	58 1,151		<u>LF</u> Total	0	1,151	
							U	1,151		IULAI	١	1,131	

Orlando Sanford International Airport

FDOT Financial Management Number	Airport/Responsible Agency	Project Description	2030 LRTP Reference	Historic Cost Prior to 2013/14 (\$000's)	2013/14		ject Statu:	4-2017/18 s & Cost (\$ 2016/17	000s)	Funding Sources	Estimated Future Cost After 2017/18 (\$000's)	Total Project Cost (\$000's)	Consistent with Airport Master Plans?
Candidate SIS Project OSIA - 69	Orlando Sanford International Airport/ Sanford Airport Authority	Acquire Land with 65 DNL Contours from Approved 2004 NEM (Phase 8)	Overview page 65	0	0 0 <u>0</u> 0	0 0 <u>0</u> 0	0 0 <u>0</u> 0	0 0 <u>0</u> 0	7,469 197 <u>197</u> 7,863	FAA FDOT <u>LF</u> Total	0	7,863	Yes
Candidate SIS Project OSIA - 70	Orlando Sanford International Airport/ Sanford Airport Authority	Extend Runway 9C-27C from Existing 3,578 Feet to 5,000 Feet	Overview page 65	0	0 0 <u>0</u> 0	0 0 <u>0</u> 0	0 0 <u>0</u> 0	0 0 <u>0</u> 0	4,275 238 <u>238</u> 4, 75 1	FAA FDOT <u>LF</u> Total	0	4,751	Yes



Section VII

MetroPlan Orlando Transportation Improvement Program Transit Projects

FDOT Financial			Historic Cost Prior to				13/14-2017 Status & Cos			Estimated Future Cost After	Total Project		Consistent with Transit
Management Number	Project Description	2030 LRTP Reference	2013/14 (\$000's)	2013/14	2014/15	2015/16	2016/17	2017/18	Funding Sources	2017/18 (\$000's)	Cost (\$000's)	Responsible Agency	Development Plan?
2465421	Community Circulator Service Point Route Deviation - Altamonte Springs/Casselberry/ Maitland/Longwood FlexBus	Tech. Rep. 3 page 50	3,500	<u>500</u> 500	<u>500</u> 500	<u>500</u> 500	<u>0</u> 0	<u>0</u> o	<u>LF</u> Total	0	5,000	CFRTA/LYNX	Yes
2465441	Third Operating Base - Site Selection, Design & Construction	Tech. Rep. 3 page 50	975	12,000 3,000 15,000	12,000 <u>3,000</u> 15,000	0 <u>0</u> 0	0 <u>0</u> 0	0 <u>0</u> 0	FTA <u>LF</u> Total	0	30,975	CFRTA/LYNX	Yes
2465721	Transit Centers, Super Stops, Passenger Amenities, Transit Enhancements	Tech. Rep. 3 page 50	32,977	3,000 <u>750</u> 3,750	3,000 <u>750</u> 3,750	3,000 <u>750</u> 3,750	3,000 <u>750</u> 3,750	0 <u>0</u> 0	FTA <u>LF</u> Total	0	47,977	CFRTA/LYNX	Yes
2465941	Purchase Commuter Vans	Tech. Rep. 3 page 50	15,902	1,068 <u>267</u> 1,335	1,068 <u>267</u> 1,335	1,068 <u>267</u> 1,335	0 <u>0</u> 0	0 <u>0</u> 0	FTA <u>LF</u> Total	0	19,907	CFRTA/LYNX	Yes
2465951	Facility Improvements/Equipment	Tech. Rep. 3 page 50	14,679	1,000 <u>200</u> 1,200	1,000 <u>200</u> 1,200	1,000 <u>200</u> 1,200	0 <u>0</u> 0	0 0 0	FTA <u>LF</u> Total	0	18,279	CFRTA/LYNX	Yes
2465981	Capital Cost of Contracting	Tech. Rep. 3 page 50	1,200	<u>100</u> 100	<u>100</u> 100	<u>100</u> 100	<u>0</u> 0	<u>0</u> 0	<u>FTA</u> Total	0	1,500	CFRTA/LYNX	Yes
4069301	Osceola Corridor Study - US 192 Corridor from West of Kissimmee to Attractions Area Alternative Analysis & Construction	Tech. Rep. 7 page 86	2,000	1,000 1,000	<u>0</u> 0	<u>0</u> 0	<u>0</u> 0	<u>0</u> 0	<u>LF</u> Total	0	3,000	CFRTA/LYNX	Yes
4147491	Associated Capital Maintenance & Support Equipment	Tech. Rep. 3 page 50	34,058	10,000 <u>2,500</u> 12,500	10,000 <u>2,500</u> 12,500	10,000 <u>2,500</u> 12,500	0 <u>0</u> 0	0 <u>0</u> 0	FTA <u>LF</u> Total	0	71,558	CFRTA/LYNX	Yes
4224301	MetroPlan Orlando - Public Transportation Planning Studies Support	Overview page 6	1,579	65 518 <u>65</u> 648	65 518 <u>65</u> 648	65 518 <u>65</u> 648	0 0 <u>0</u> 0	0 0 <u>0</u> 0	DPTO DU <u>LF</u> Total	0	3,523	MetroPlan Orlando	Yes

FDOT Financial Management Number	Project Description	2030 LRTP Reference	Historic Cost Prior to 2013/14 (\$000's)	2013/14	2014/15		13/14-2017 Status & Cos 2016/17		Funding Sources	Estimated Future Cost After 2017/18 (\$000's)	Total Project Cost (\$000's)	Responsible Agency	Consistent with Transit Development Plan?
·			,					2017/10		(3000 3)	(\$000 \$)	-	
4241181	Section 5311 Operating Assistance	Tech. Rep. 3		605	635	667	700	0	DU			CFRTA/LYNX	Yes
		page 50		<u>605</u>	<u>635</u>	<u>667</u>	<u>700</u>	<u>0</u>	<u>LF</u> .				
			991	1,210	1,270	1,334	1,400	0	Total	0	6,205		
4242531	Intelligent Transportation System Enhancements	Tech. Rep. 3		<u>3,500</u>	3,750	<u>3,750</u>	<u>0</u>	<u>0</u>	<u>FTA</u>			CFRTA/LYNX	Yes
		page 50	6,313	3,500	3,750	3,750	0	0	Total	0	17,313		
4242541	Security Training	Tech. Rep. 3		2,500	2,500	2,500	<u>0</u>	<u>0</u>	<u>LF</u>			CFRTA/LYNX	Yes
		page 50	5,516	2,500	2,500	2,500	0	0	Total	0	13,016		
4242551	LYMMO Upgrade	Tech. Rep. 3		400	400	<u>400</u>	<u>0</u>	0	<u>FTA</u>			CFRTA/LYNX	Yes
		page 50	1,040	400	400	400	0	0	Total	0	2,240		
4247831	Operating Assistance Block Grant	Tech. Rep. 3		1,417	1,445	1,532	1,253	0	DDR			CFRTA/LYNX	Yes
		page 50		8,427	8,503	8,694	8,694	0	DPTO				
				1,000	1,000	1,000	1,000	0	FTA				
				<u>99,406</u>	103,383	103,383	<u>103,383</u>	<u>0</u>	<u>LF</u>				
			105,933	110,250	114,331	114,609	114,330	0	Total	0	559,453		
4251471	Commuter Assistance/Car Share Program	Tech. Rep. 3		165	165	0	0	0	DDR			FDOT	Yes
		page 50		<u>550</u>	<u>750</u>	<u>915</u> 915	<u>915</u> 915	<u>943</u>	<u>DPTO</u>				
			3,450	715	915	915	915	943	Total	0	7,853		
4254421	SU Set-Aside - Capital for Buses & Equipment	Tech. Rep. 3		6,423	6,551	6,948	5,681	5,844	FTAT			CFRTA/LYNX	Yes
		page 50		1,606	1,445	1,737	1,420	1,169	LF				
				<u>6,423</u>	<u>6,551</u>	<u>6,948</u>	<u>5,681</u>	<u>5,844</u>	<u>SU</u>				
			0	14,452	14,547	15,633	12,782	12,857	Total	0	70,271		
4314051	MetroPlan Orlando - Public Transportation	Overview		0	0	0	65	67	DPTO			MetroPlan Orlando	Yes
	Planning Studies Support	page 6		0	0	0	518	533	DU				
				<u>0</u>	<u>0</u>	<u>0</u>	<u>65</u>	<u>67</u>	<u>LF</u>				
			0	0	0	0	648	667	Total	0	1,315		

FDOT Financial			Historic Cost Prior to				013/14-2017 Status & Co		Estimated Future Cost After	Total Project		Consistent with Transit	
Management Number	Project Description	2030 LRTP Reference	2013/14 (\$000's)	2013/14	2014/15	2015/16	2016/17	2017/18	Funding Sources	2017/18 (\$000's)	Cost (\$000's)	Responsible Agency	Development Plan?
·			(3000 3)	2013/14	2014/13	2013/10	2010/17			(\$0003)	(3000 3)		
4333061	Operating Assistance Block Grant	Tech. Rep. 3		0	0	0	0	1,289	DDR			CFRTA/LYNX	Yes
		page 50		0	0	0	0	8,955	DPTO				
				0	0	0	0	1,000	FTA				
			0	0	<u> </u>	<u> </u>	<u>U</u>	103,383	<u>LF</u> Total	0	114,627		
			U	U	0	U	U	114,627	IOLAI	"	114,027		
4333091	Rural Transportation - Section 5311	Tech. Rep. 3		0	0	0	0	735	DU			CFRTA/LYNX	Yes
		page 50		<u>0</u>	<u>0</u>	<u>0</u>	<u>0</u>	<u>735</u>	<u>LF</u>				
			0	0	0	0	0	1,470	Total	0	1,470		
4333131	Transit Service Demonstration	Tech. Rep. 3		355	0	0	0	0	DPTO			CFRTA/LYNX	Yes
		page 50		<u>355</u>		<u>0</u>	<u>0</u>	<u>0</u>	<u>LF</u>				
			0	710	0	0	0	0	Total	0	710		
4333141	Downtown Orlando to Medical City Express	Tech. Rep. 3		282	0	0	0	0	DPTO			CFRTA/LYNX	Yes
		page 50		<u>282</u>	<u>0</u>	<u>0</u>	<u>0</u>	<u>0</u>	<u>LF</u>				
			0	564	0	0	0	0	Total	0	564		
4337451	FlexBus Demonstration - Operations	Tech. Rep. 3		780	0	0	0	0	DPTO			Altamonte Springs,	Yes
		page 50		<u>780</u>		<u>0</u>	<u>0</u>	<u>0</u>	<u>LF</u>			Casselberry,	
			0	1,560	0	0	0	0	Total	0	1,560	Longwood, Maitland	

MetroPlan Orlando Transportation Improvement Program Commuter Rail Projects

(Orange, Osceola, Seminole & Volusia Counties)(1)

FDOT Financial Management	Droicet Description	2030 LRTP	Historic Cost Prior to 2013/14	2013/14	2014/15	Project S		ost (\$000s	Funding	Project	Estimated Future Cost After 2017/18	Total Project Cost	Responsible	Consistent with Transit Development
Number	Project Description	Reference	(\$000's)	2013/14	2014/15	2015/16	2016/1/	2017/18	Sources	Phases	(\$000's)	(\$000's)	Agency	Plan?
4129942	Central Florida Commuter Rail System (SunRail)	Tech. Rep. 3		0	0	1,000	1,000	1,000	DPTO	PD&E			FDOT	Yes
SIS Project	Intermodal Hub Capacity Project	page 51		1,000	1,000	0	0	0	DS	PD&E				
	Contamination Assessment & Remediation			2,000	2,000	1,200	1,200	2,200	DPTO	PE				
				0	0	1,000	1,000	0	DS	PE				
				<u>15</u>	<u>0</u>	<u>0</u>	<u>0</u>	<u>0</u>	<u>DIH</u>	PE				
			77,404	3,015	3,000	3,200	3,200	3,200	Total		3,200	96,219		
4129944	Central Florida Commuter Rail System (SunRail)	Tech. Rep. 3		<u>50</u>	<u>0</u>	0	0	0	DIH	ROW			FDOT	Yes
SIS Project	Construct Fixed Guideway Improvements - Phase 1	page 51	286,341	50	0	0	0	0	Total		0	286,391		
4129947	Central Florida Commuter Rail System (SunRail)	Tech. Rep. 3		1,157	0	0	0	0	DIH	CST			FDOT	Yes
SIS Project	Positive Train Control - Phase 1	page 51		13,001	<u>0</u>	<u>0</u>	<u>0</u>	<u>0</u>	<u>DPTO</u>	CST				
			0	14,158	0	0	0	0	Total		0	14,158		
4129948	Central Florida Commuter Rail System (SunRail)	Tech. Rep. 3		60	0	0	0	0	D	OPS			FDOT	Yes
SIS Project	Operations & Maintenance	page 51		0	0	4,028	4,485	4,610	DFTA	OPS				
				0	1,511	0	8,926	8,146	DI	OPS				
				5,709	0	8,475	0	0	DIS	OPS				
				0	7,647	0	0	0	DPTO	OPS				
				1,000	1,000	0	0	0	DS	OPS				
				7,762	9,346	11,665	13,121	14,491	LF	OPS				
				3,000	3,000	3,000	3,000	3,000	<u>DPTO</u>	CAP				
			11,369	17,531	22,504	27,168	29,532	30,247	Total		28,981	167,332		
4205616	Central Florida Commuter Rail System (SunRail)	Tech. Rep. 3		1,339	<u>0</u>	<u>0</u>	<u>0</u>	<u>0</u>	<u>LF</u>	CST			FDOT	Yes
	Design/Build/Maintain Contract, Vehicle Contract, Stations Contract	page 51	23,078	1,339	0	0	0	0	Total		0	24,417		

⁽¹⁾ The total SunRail project funding for all the counties affected by the project are shown in the MetroPlan Orlando TIP and are not broken out by county, at the request of FDOT. The same funding amounts will also be shown in the Volusia County MPO's TIP.

MetroPlan Orlando Transportation Improvement Program Commuter Rail Projects

(Orange, Osceola, Seminole & Volusia Counties)

FDOT Financial			Historic Cost Prior to				013/14-201 Status & C	17/18 ost (\$000s)			Estimated Future Cost After	Total Project		Consistent with Transit
Management Number	Project Description	2030 LRTP Reference	2013/14 (\$000's)	2013/14	2014/15	2015/16	2016/17	2017/18	Funding Sources	Project Phases	2017/18 (\$000's)	Cost (\$000's)	Responsible Agency	Development Plan?
4234469 SIS Project	Central Florida Commuter Rail System (SunRail) Construct Fixed Guideway Improvements - Phase 2	Tech. Rep. 3 page 51	111,341	68,884 4,140 38,281 <u>35,708</u> 147,013	0 0 0 0	0 0 0 <u>0</u> 0	0 0 0 0 0	0 0 0 <u>0</u> 0	DFTA DIS LF NSTP Total	DSB DSB DSB DSB	0	258,354	FDOT	Yes
4259841 SIS Project	Central Florida Commuter Rail System (SunRail) Operations & Maintenance	Tech. Rep. 3 page 51	335	0 <u>3,957</u> 3,957	0 <u>0</u> 0	0 2,465 2,465		0 <u>0</u> 0	DI <u>DIS</u> Total	OPS OPS	0	8,228	FDOT	Yes
4284561 SIS Project	Central Florida Commuter Rail System (SunRail) In-House Overhead	Tech. Rep. 3 page 51	838	350 350	350 350	350 350		1	<u>D</u> Total	ADM	0	2,588	FDOT	Yes
4292142	US 441 Corridor (Orange Blossom Express) Alternative Analysis	Tech. Rep. 3 page 85	850	0 <u>0</u> 0	1,500 <u>500</u> 2,000	<u>0</u>	0 <u>0</u> 0	0 <u>0</u> 0	DDR <u>LF</u> Total	PD&E PD&E	0	2,850	FDOT	Yes
4292151	OIA/Innovation Way/Medical City Connector Alternative Analysis	Tech. Rep. 3 page 60	1,700	0 <u>0</u> 0	3,000 <u>1,000</u> 4,000	0 <u>0</u> 0	0 <u>0</u> 0	0 <u>0</u> 0	DDR <u>LF</u> Total	PD&E PD&E	0	5,700	FDOT	Yes
4331661	SunRail Feeder Bus Services	Tech. Rep. 3 page 51	0	283 <u>0</u> 283	0 <u>486</u> 486	498 <u>0</u> 498	<u>0</u>	<u>0</u>	DIS <u>DPTO</u> Total	OPS OPS	1,690	3,995	LYNX	Yes
4337231 SIS Project	Central Florida Commuter Rail System (SunRail) Rail Capacity Project - Osceola Co.	Tech. Rep. 3 page 51	0	22,182 22,182	<u>0</u> 0	<u>0</u> 0	<u>0</u> 0	<u>0</u> 0	<u>SIB1</u> Total	CST	0	22,182	FDOT	Yes

Section VIII

MetroPlan Orlando Transportation Improvement Program Transportation Disadvantaged Projects

MetroPlan Orlando Transportation Improvement Program Transportation Disadvantaged Projects

FDOT Financial			Historic Cost Prior to		Pr		4-2017/18 is & Cost (\$	Estimated Future Cost After	Total Project			
Management		2030 LRTP	2013/14						Funding	2017/18	Cost	Responsible
Number	Project Description	Reference	(\$000's)	2013/14	2014/15	2015/16	2016/17	2017/18	Sources	(\$000's)	(\$000's)	Agency
2485311	Trip and Equipment Grant	Overview		411	0	0	0	0	LF			Transportation
		page 3		<u>3,698</u>	<u>0</u>	<u>0</u>	<u>0</u>	<u>0</u>	<u>TDTF</u>			Disadvantaged
			39,258	4,109	0	0	0	0	Total	0	43,367	Commission
2485312	Local Coordinating Board Planning Grant	Overview		<u>97</u>	<u>0</u>	<u>0</u>	<u>0</u>	<u>0</u>	TDTF			Transportation
		page 3	995	97	0	0	0	0	Total	0	1,092	Disadvantaged Commission

Section X

MetroPlan Orlando Transportation Improvement Program Transportation Planning Projects

September 2013

MetroPlan Orlando Transportation Improvement Program Transportation Planning Projects

FDOT Financial			Funding Prior to				013/14-20 Status & (17/18 Cost (\$000	s)		Est. Funding After	Total	
Management Number	Project Description	2030 LRTP Reference	2013/14 (\$000's)	2013/14	2014/15	2015/16	2016/17	2017/18	Funding Sources	Project Phases	2017/18 (\$000's)	Funding (\$000's)	Responsible Agency
4179611	MetroPlan Orlando Transportation Planning	Overview page 6	5,414	1,349 1,349					<u>PL</u> Total	PLN	0	12,155	MetroPlan Orlando

September 2013

Section X

MetroPlan Orlando Transportation Improvement Program Abbreviations & Acronyms

Abbreviations and Acronyms

Funding Codes - Federal:

AC Advanced construction funds for federally funded projects; combined with other federal funding

codes (Examples: ACIM, ACNH, ACSE, ACSU, etc.)

CM Federal Congestion Mitigation funds

DFTA FHWA funds transferred to FTA

DU FTA pass-through funds

EB Federal Equity Bonus funds

FAA Federal Aviation Administration funds

FCO Federal Fixed Capital Outlay funds

FTA Federal Transit Administration funds

FTAT FHWA Transfer to FTA

HPP Federal SAFETEA-LU High Priority Project funds

HRRR Federal High Risk Rural Road funds

HSP Federal Highway Safety Program funds

IM Federal Interstate Maintenance funds

IVH Federal Intelligent Vehicle Highway System funds

NH Federal National Highway System funds for principal arterials

PL Federal planning funds

RED Federal redistribution of funds

RHH Federal Rail-Highway Crossings Hazard funds

SA Federal Donor Bonus funds with no population restrictions

SE Federal Enhancement funds, which may be used for bicycle/pedestrian projects, landscaping,

historical preservation, etc.

SP Federal Railroad Protective Device funds

SR Federal Railroad Hazard Elimination funds

SR2E Federal Safe Routes to School funds - either infrastructure or non-infrastructure

SR2S Federal Safe Routes to School Infrastructure funds

SU Federal transportation funds for urban areas with a population of over 200,000 which may be used

for highway, transit or bicycle/pedestrian projects at the discretion of the MPO

TIMP Federal Transportation Improvement funds

Funding Codes - State:

BRP State Bridge Replacement funds

BRRP State Bridge Repair and Rehabilitation Program funds

CIGP State County Incentive Grant Program funds

D Unrestricted State Primary funds

DDR State District Dedicated Revenue funds

DDRF State District Dedicated Revenue matching funds

DEMW State Environmental Mitigation funds - Wetlands

DI State Inter/Intrastate Highway funds

DIH State Designated In-House funds

DIRS State funds for advanced acquisition of intrastate corridors

DIS State funds for projects on Strategic Intermodal System (SIS) facilities

DPTO State Public Transportation Office funds

DS State Primary funds for highways and public transit

DSB5 State funds for Beachline Expressway

GMR State General Revenue funds for projects on Strategic Intermodal System (SIS) facilities

LF Local funds used for federal/state funded projects

LFF Local funds for matching the federal allocation

LFP Local funds for participating

PKBD Turnpike District Master Bond fund

PKLF Local support for Turnpike District projects

PKYI Turnpike District funding for new turnpike facility improvements

PKYR Turnpike District funding for rehabilitation/resurfacing, correcting deficiencies of existing facilities

RBRP Reimbursable State Bridge Replacement funds

SIB1 State Infrastructure Bank funds

TDDR State Transportation Disadvantage funds - DDR use

TDTF State Transportation Disadvantage Trust Fund

TO05 Toll Operations - Beachline Expy. (east)

TO11 Toll Operations - OOCEA System

TM11 State maintenance funds for Orlando-Orange County Expressway Authority facilities

TRIP State Transportation Regional Incentive Program funds which require a 50% funding match from

local governments and operating agencies

Funding Codes - Local:

CF Construction Funds (Orlando-Orange County Expressway Authority)

CGTF Constitutional Gas Tax funds (Osceola County)

CRA Community Redevelop Agency fund (Orange County)

Gas Tax Local Option Gas Tax funds (Orange County)

GCOF General Capital Outlay funds (Osceola County)

IFT Transportation Impact Fees (City of Orlando)

LAP Local Agency Program

LFS Local funding sources (Osceola County)

LOGT Local Option Gas Tax (Seminole County)

LOST Local Option Sales Tax (Osceola County)

NSP Non-System Project funds (Orlando-Orange County Expressway Authority)

OCST One-cent Sales Tax (Seminole County)

OF Other Funds (City of Orlando)

RIF Road Impact Fees (Seminole County)

R&R Renewal & Replacement funds (Orlando-Orange County Expressway Authority)

TIF Transportation Impact Fees (Orange & Osceola Counties); Tax Increment Financing (City of

Orlando)

TIFCF Transportation Impact Fee Capital Fund (Osceola County)

Project Phase Abbreviations:

CST Construction -- highway project phase

DSB Design/build

ENV Environmental Mitigation - FDOT highway project phase pertaining to filing permits with the St.

Johns Water Management District and the Florida Department of Environmental Protection

regarding the acquisition of environmentally sensitive land for highway improvements.

INC Incentive funds paid to contractors by FDOT for early project completion

MISC Miscellaneous

MNT Maintenance

OPS Operations

PD&E Project Development and Environment Study -- the project phase scheduled prior to preliminary

engineering for highway projects

PE Preliminary Engineering (design) -- highway project phase

PLN Planning

RCA Roadway Conceptual Analysis (Orange County)

ROW Right-of-Way Acquisition

RRU Relocation of Railroad Utilities

Agency and Committee Abbreviations:

BPAC Bicycle/Pedestrian Advisory Committee

CAC Citizens' Advisory Committee

CFRTA Central Florida Regional Transportation Authority (operates under the name LYNX)

FAA Federal Aviation Administration

FDOT Florida Department of Transportation

FHWA Federal Highway Administration

FTA Federal Transit Administration

GOAA Greater Orlando Aviation Authority

MAC Municipal Advisory Committee

MPO Metropolitan Planning Organization

OOCEA Orlando-Orange County Expressway Authority

TDLCB Transportation Disadvantaged Local Coordinating Board

TTC Transportation Technical Committee

Miscellaneous Abbreviations:

AA Alternatives Analysis

CMS Congestion Management System - projects that improve the traffic flow on existing roadways

without adding lanes to the roadways. May include such projects as intersection improvements,

adding turn lanes, etc.

CR County Road

DEIS Draft Environmental Impact Statement

ETDM Efficient Transportation Decision Making - a state program designed to initiate the social and

environmental review of major highway and rail projects at an earlier stage than was done

previously in order to alleviate potential conflicts before a project goes into production

FEIS Final Environmental Impact Statement

HOV High-Occupancy Vehicle -- special lanes on a limited access freeway set aside for vehicles with two or more occupants during morning and afternoon peak travel times

Intelligent Transportation System -- a system of safety and congestion management devices being utilized on I-4. Consists of surveillance cameras used by the Florida Highway Patrol to locate and clear accidents, etc., as well as electronic signs that notify drivers of traffic conditions.

OUATS Orlando Urban Area Transportation Study -- the formal transportation planning process of the Orlando Urban area MPO

SAFETEA-LU Safe, Accountable, Flexible, Efficient Transportation Equity Act: A Legacy for Users - Federal transportation bill signed into law in 2005

Transportation facilities considered by FDOT to be essential to Florida's economy, such as limited access freeways, major commercial airports, rail lines and stations, bus terminals, intermodal centers, waterways, seaports and spaceports

SR State Road

TIP Transportation Improvement Program