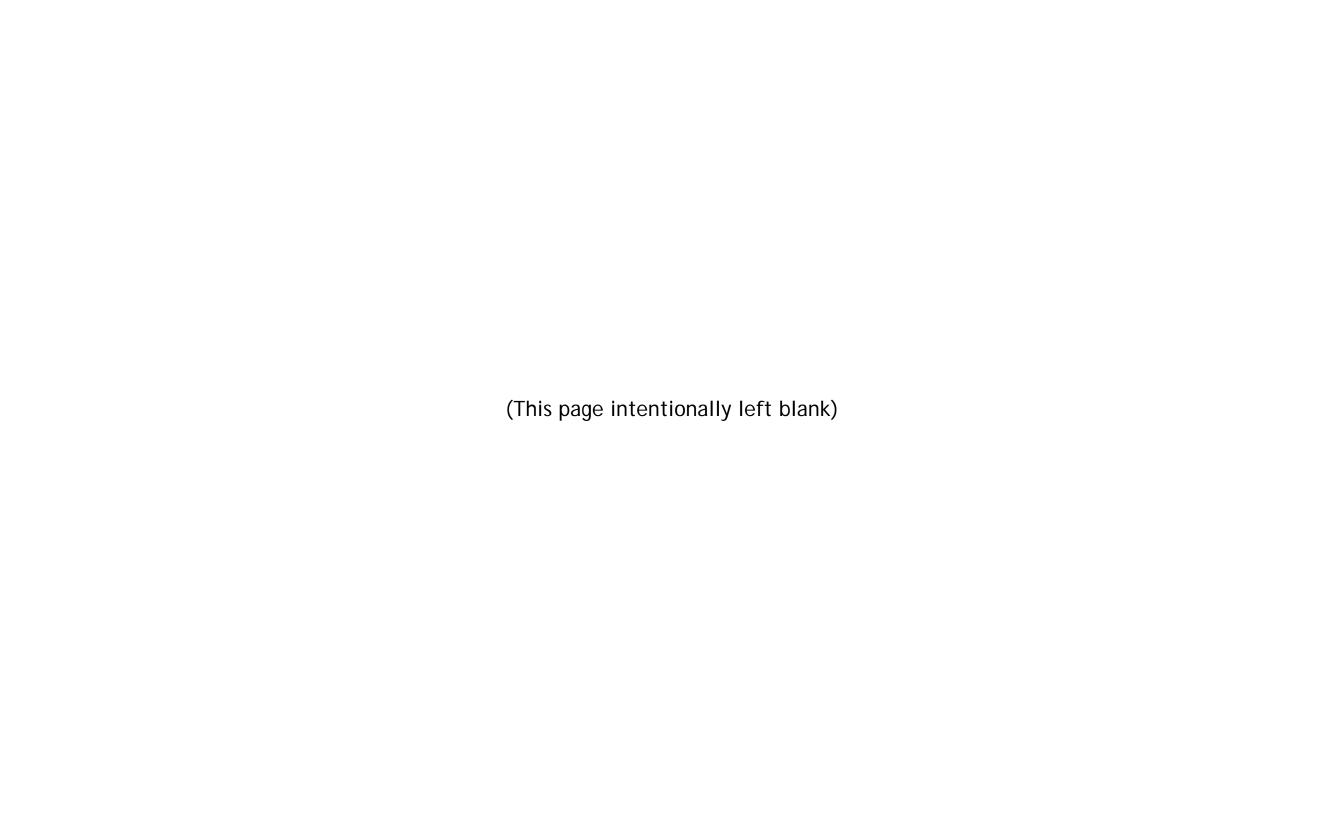
FY 2014/15 - 2018/19 Orlando Urban Area Transportation Improvement Program



Adopted July 9, 2014 (Updated March 2015)



FY 2014/15-2018/19

Orlando Urban Area

Transportation Improvement Program

Prepared By

MetroPlan Orlando

Adopted by the MetroPlan Orlando Board on July 9, 2014

(Updated March 2015)

This report was prepared under the FY 2013/14 Orlando Urban Area Unified Planning Work Program Element 1.3.2. It was financed by a grant through the U.S. Department of Transportation in conjunction with the Florida Department of Transportation and local governments of the Orlando Urban Area.

This data was developed for use by MetroPlan Orlando for planning purposes. MetroPlan Orlando is not liable for any direct, indirect, special, incidental or consequential damages (such as, but not limited to damages for loss of profits, business, savings or data) related to the use of this product or data, or its interpretation. This information is publicly available, and is provided with no warranty or promises of any kind whatsoever, expressed or implied, including warranties for merchantability or fitness for a particular purpose. While every effort is made to confirm the accuracy of the data and any analytical methods used to develop the data, no assurance of accuracy can be or is given. By using this data in any way, the User is acknowledging this limitation, and is agreeing to use the data at his or her own risk.



CERTIFICATION

STATE OF FLORIDA

S

COUNTY OF ORANGE

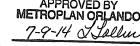
I HEREBY CERTIFY that the foregoing is a true and correct copy of Resolution No.14-14 approved in a regular meeting of the MetroPlan Orlando Board on July 9, 2014. The original copy of this document is on file in the Administrative Offices of MetroPlan Orlando, 315 East Robinson Street, Suite 355, Orlando, Florida.

IN WITNESS WHEREOF, I have hereunto set my hand and official seal of the MetroPlan Orlando Board, this <u>9th</u> day of July, 2014.

Rv.

Lena E. Tolliver, Sr. Board Services

Coordinator Board Services and Recording Secretary





RESOLUTION NO. 14-14

SUBJECT: ENDORSEMENT OF FY 2014/15-2018/19 TRANSPORTATION IMPROVEMENT PROGRAM

WHEREAS, MetroPlan Orlando is the organization designated by the Governor as being responsible, together with the State, for carrying out the provisions of 23 U.S.C. 134, as provided in 23 U.S.C. 104 (f) (3), and capable of meeting the requirements of Section 3 (a) (2) and (e) (1), and 4 (a), and 5 (9) (1) and (1) of the Federal Transit Act 49 U.S.C. 1602 (a) (2) and (e) (1), 1603 (a) and 1604 (9) (1) and (1); and

WHEREAS, the Transportation Improvement Program, including the annual element, shall be endorsed annually by the MetroPlan Orlando Board and submitted (1) to the Governor and the Federal Transit Administrator and (2) through the State to the Federal Highway Administrator as provided in 23 U.S.C. 450.316;

NOW, THEREFORE, BE IT RESOLVED by the MetroPlan Orlando Board that the FY 2014/15-2018/19 Orlando Urban Area Transportation Improvement Program is hereby endorsed as an accurate representation of the area's priorities as developed through a continuing, comprehensive planning process carried on cooperatively by the State and local communities in accordance with the provisions of 23 U.S.C. 134.

PASSED AND DULY ADOPTED this 9th day of July, 2014.

CERTIFICATE

The undersigned duly qualified and acting as Chairman of the MetroPlan Orlando Board certifies that the foregoing is a true and correct copy of a Resolution adopted at a legally convened meeting of the MetroPlan Orlando Board.

Honorable Scott Boyd, Acting as Chairman

Attest:

Lena E. Tolliver, Senior Board Services
Coordinator and Recording Secretary

Table of Contents

Section Number		Page Number
I	Executive Summary	I-1
II	Financial Summary	II-1
III	Federal & State Funded Highway Projects	III-1
IV	Federal & State Funded Bicycle & Pedestrian Projects	IV-1
V	Locally Funded Highway Projects	V-1
VI	Aviation Projects	VI-1
VII	Transit Projects	VII-1
VIII	Transportation Disadvantaged Projects	VIII-1
IX	Transportation Planning Projects	IX-1
X	FY 2019/20-2039/40 Prioritized Project List	X-1
ΧI	Abbreviations & Acronyms	XI-1

Section I

MetroPlan Orlando Transportation Improvement Program Executive Summary

Executive Summary

I. Purpose of the TIP

The purpose of MetroPlan Orlando's Transportation Improvement Program (TIP) is to identify all federal and state funded transportation projects that have been scheduled for implementation in the Orlando Urban Area (Orange, Seminole and Osceola Counties) during the FY 2014/15-2018/19 time period. The projects listed in the TIP include improvements to the area's highway, transit, and aviation systems. Rail projects are also included. All regionally significant projects requiring FHWA or FTA approval are included in the TIP. Some locally funded projects are included as well, for information purposes, and the local governments and agencies in the area are contacted each year to obtain this information. The TIP also identifies the transportation disadvantaged projects, as well as the bicycle and pedestrian facilities, sidewalks, and other enhancement projects scheduled during this time period. The TIP has been prepared in accordance with Title 23 CFR Part 450 and Title 49 CFR Part 613.

II. Financial Plan

The TIP is financially constrained for each year in accordance with Title 23 CFR Part 450.324 (e and h). The federal and State-funded projects contained in the TIP are taken from the FDOT Five Year Work Program, which is financially constrained. The projects within the TIP are financially feasible, and the federally funded projects identified in the TIP can be implemented using current and proposed revenue sources based on FDOT's Tentative Five Year Work Program and locally dedicated transportation revenues.

III. Project Selection

The projects included in the TIP are priorities of MetroPlan Orlando, and have been drawn from MetroPlan Orlando's adopted Long Range Transportation Plan. The process used in prioritizing the projects is described below in Section V, and is consistent with federal requirements in 23 C.F.R. 450.330(c). These prioritized projects were approved by the MetroPlan Orlando Board in September 2013, and were forwarded to FDOT to be used in developing their FY 2014/15-2018/19 Tentative Five Year Work Program.

IV. Consistency with Other Plans

All projects included in the TIP have been drawn from MetroPlan Orlando's adopted Long Range Transportation Plan, as stated above. The TIP projects are consistent with the Florida Department of Transportation's (FDOT) Adopted Work Program. They are also consistent with the local transit authority's transit development plan, the local airport master plans, the local expressway authority's master plan, and the approved comprehensive plans of the local governments located within the Orlando Urban Area.

V. Project Priority Statement

The process of compiling each TIP begins with the development of the Prioritized Project List (PPL) the previous year. This document, which is updated each year, contains a list of unfunded highway, transit, and bicycle and pedestrian projects that have been prioritized for funding based on the criteria that are described in detail below. The FY 2018/19-2029/30 PPL, which was adopted by MetroPlan Orlando in September 2013, was used by FDOT in developing the FY 2014/15-2018/19 Tentative Five Year Work Program based on the priority of the projects. That Five Year Work Program was then used to develop this TIP.

Highway Projects

In preparing the highway section of the FY 2018/19-2029/30 PPL, the MetroPlan Orlando Board and its subsidiary committees developed a list of unfunded major highway projects that have been prioritized for funding based on their potential to help relieve traffic congestion in the area. The first list includes improvements to I-4 that are to be funded with Federal National Highway System (NHS) funds. The main project list includes improvements to major arterials, primarily state roads, within the urban area. These projects include traditional road widening projects, as well as multimodal projects that utilize bicycle & pedestrian and transit facilities to improve traffic flow on constrained roadways without adding lanes. MetroPlan Orlando has determined that these projects can be implemented in a timelier manner if FDOT combines Federal Surface Transportation Program (SU) and State District Dedicated Revenue (DDR) funds in programming these projects.

A list of Management & Operations (M&O) projects is also included in the list. These projects utilize such methods as intersection and traffic signal improvements to alleviate traffic congestion on a roadway without adding lanes. The M&O category includes projects related to incident management, Transportation Demand Management, and other management and operations activities.

The highway projects in the PPL were ranked based on the consideration of the following criteria:

- The ratio of the projected traffic volume versus the existing carrying capacity for each roadway that is proposed for improvement, with those roadways that are the most over-capacity generally having the highest rankings.
- The status of the right-of-way acquisition for a highway project, with those projects for which the right-of-way acquisition is already funded generally having a higher ranking.
- The functional classification of a roadway that is proposed for improvement; i.e. freeway/expressway, major arterial, minor arterial, etc., with the roadways having the higher functional classification generally being given a higher ranking.

Bicycle and Pedestrian Projects

The list of bicycle and pedestrian projects included in the PPL was prepared by MetroPlan Orlando's Bicycle and Pedestrian Advisory Committee based on the following criteria:

- Expected facility usage
- Direct connection to transit
- Inclusion in local government bicycle plans
- Linkage with other bikeway facilities

- Connectivity to road network
- Bicycle & pedestrian Level of Service
- Readiness of project for construction

Transit Projects

The list of transit projects included in the PPL was prepared by LYNX based on the projects that are currently programmed in LYNX's Transportation Development Plan for FY 2018/19. LYNX staff ranked these projects by priority based on consideration of the following criteria:

- Basic service and program funding
- Service development projects
- Capital bus replacement/repair/maintenance
- Customer amenities
- Additional capital non-basic service related
- Systems development (ITS technology, etc.)
- Studies all levels (DEIS, etc)

Funding Allocation

For the purpose of the FY 2018/19-2029/30 PPL, MetroPlan Orlando's policy was to set aside \$500,000 a year in SU funds for the Road Ranger program. The remaining SU funding allocation for the transportation improvements will be allocated for FY 2018/19 based on a percentage split of 34% for highway projects, 31% for transit projects, 20% for Management and Operations projects, and 15% for bicycle and pedestrian projects.

As stated earlier, the projects included in the TIP are consistent with FDOT's Five Year Work Program, and are financially feasible based on the availability of the funds in each funding category. These projects represent the project priorities established by MetroPlan Orlando. The list of transportation projects in the PPL is reevaluated annually by the MetroPlan Orlando Board and its advisory committees.

VI. Regionally Significant Projects

The list of federal and state-funded highway projects considered by MetroPlan Orlando to be of regionally significant size and scope, along with their implementation status, is shown beginning on page I-11. In addition, the implementation of the projects contained in the TIP is monitored in reports published by FDOT on a quarterly basis.

VII. Previous Conforming Projects

This does not apply. The Orlando Urban Area is currently in attainment for all air pollutants, and has been since before the 1990 Clean Air Act Amendments were enacted.

VIII. Public Involvement

MetroPlan Orlando has a Citizens' Advisory Committee (CAC) that meets on a monthly basis. The members of the CAC are private citizens with an interest in the transportation issues affecting the area. These individuals receive information on transportation issues from the MetroPlan Orlando staff and other agencies, and provide input to the local governing bodies regarding these issues. The CAC assists the MetroPlan Orlando Board in developing transportation-related goals and objectives for shaping the urban environment, and also conducts public information programs. The meetings of the MetroPlan Orlando Board and its advisory committees are all open to the public, and provide opportunities for public comments. In addition, public hearings are held during the development of the Long Range Transportation Plan to give private citizens an opportunity to provide input on the Plan before it is approved by the MetroPlan Orlando Board. MetroPlan Orlando's public information process also includes such activities as publishing a transportation annual report, holding periodic news conferences and public hearings on transportation issues, and publishing transportation-related newsletters.

In regard to public involvement as related to the TIP, the TIP is reviewed and approved by the CAC, the Transportation Technical Committee (TTC), the Bicycle and Pedestrian Advisory Committee (BPAC), the Municipal Advisory Committee (MAC), and the MetroPlan Orlando Board at meetings that are open to the public. On June 23, 2014, the FY 2014/15-2018/19 TIP was presented at a public hearing before being adopted by the MetroPlan Orlando Board. The TIP was also made available on MetroPlan Orlando's web site. This meets the public hearing requirements of 49 U.S.C. Section 5307(c), and the public notice of public involvement activities and the time established for public review and comment on the TIP satisfies the program of projects requirements of the Federal Transit Administration's Urbanized Area Formula Program. In addition, FDOT presents the Five Year Work Program at a public hearing before the Work Program is adopted.

IX. Certification

The latest federal certification review of the transportation planning process in the Orlando Urban Area by FHWA and FTA was conducted in January 2011. It is anticipated that MetroPlan Orlando's next federal certification review will occur in 2015. The latest annual FDOT certification review for MetroPlan Orlando was conducted in February 2014.

X. Management & Operations

MetroPlan Orlando has included a Management & Operations (M&O) component in the Year 2040 Long Range Transportation Plan, which was adopted in June 2014. M&O projects are designed to get the greatest efficiency out of the existing transportation network. M&O strategies include such techniques as freeway ramp metering, frontage roads, parking management, freeway lane restrictions, and lane pricing. Other strategies include Intelligent Transportation System (ITS) techniques such as computerized traffic signals and advanced traveler information systems, as well as intersection improvements. The M&O strategies are being incorporated into the TIP as they become scheduled for implementation. As mentioned previously, a list of M&O projects is included each year in the PPL.

XI. Transportation Disadvantaged Services

As required under Chapter 427.015 of the Florida Statutes, MetroPlan Orlando serves as the designated official planning agency in coordinating transportation services for the transportation disadvantaged in Orange, Osceola and Seminole Counties.

XII. Amending the TIP

This TIP can be amended at any time during the year in which it is adopted. MetroPlan Orlando uses the criteria for amending the TIP included in the FDOT Metropolitan Planning Organization Program Management Manual. Under these criteria, the TIP must be amended if:

- The change adds new individual projects to the current TIP;
- The change affects air quality conformity;
- The change adversely impacts financial constraints;
- The change results in major scope changes; and/or
- The change removes or deletes an individually listed project from the TIP.

All amendments to the TIP are presented to MetroPlan Orlando's advisory committees for their recommendations, and to the Board for final approval. Once TIP amendments are approved by the MetroPlan Orlando Board, the amendments are incorporated into the adopted TIP shown on MetroPlan Orlando's web site, and the Board resolutions documenting the approval of the amendments are sent to FDOT staff.

In the case where a TIP amendment must be approved prior to the next MetroPlan Orlando Board meeting in order for the amended project to receive funding, the MetroPlan Orlando Board Chairman is authorized to approve the amendment and sign the corresponding resolution on behalf of the Board without having to call an emergency meeting of the Board. The Chairman's approval of the amendment will then be ratified at the next regularly scheduled Board meeting. This authorization was originally adopted by the MetroPlan Orlando Board on February 11, 2009 in order to enable the Chairman to approve amending the TIP to include a list of candidate projects for American Recovery and Reinvestment Act (ARRA) funds by the appropriate deadline. Since then, this authorization has been applied to other emergency TIP amendments as necessary.

During the TIP amendment process, members of the general public are provided opportunities to address their concerns about the requested amendments. At each advisory committee meeting or Board meeting where a TIP amendment is being requested, the meeting agenda includes a time for comments from the public on any action items on the agenda. Concerns about TIP amendments may be addressed at that time. If an individual has a concern about a TIP amendment but is unable to attend MetroPlan Orlando's regularly scheduled committee or Board meeting where the amendment will be acted on, that individual may send his or her comments to MetroPlan Orlando prior to the meeting through email or by phone. These comments will be entered into the meeting record for consideration by the committee or Board at the time they take action on the amendment.

XIII. TIP Format

In order to meet the federal requirements in 23 CFR 450.324(e)(2) for MPOs to show the total costs of the projects in their TIPs, MetroPlan Orlando's TIP is now formatted to include costs prior to, within, and beyond the five-year timeframe of the TIP. As a result, the spreadsheets in the TIP include the historic costs for each project prior to FY 2014/15 (if applicable), the funding programmed during the FY 2014/15-2018/19 timeframe of the TIP, and estimates of any future costs after FY 2018/19 (if applicable). These figures are added to show the total cost of the project.

The historic, current and future cost figures are provided by the Florida Department of Transportation for the federal and state funded projects and by local governments and agencies for locally funded projects. For those projects for which the historic or future costs are not known, the spaces for the historic or future and total cost figures are shown as "TBD" (to be determined).

Each project in the TIP that is specifically listed in the MetroPlan Orlando's 2040 Long Range Transportation Plan (LRTP) has a reference showing the LRTP page that provides the information necessary to locate the full project cost estimate and/or additional details regarding the project in the LRTP. The link to the LRTP is http://www.metroplanorlando.com/plans/long-range-transportation-plan/.

Some projects in the TIP have no specific reference in the LRTP and the LRTP designation in the TIP for those projects is shown as "Not in LRTP".

The projects in the TIP include projects on the Strategic Intermodal System (SIS). The SIS is a network of high priority transportation facilities which include interstate highways, major toll roads and other designated highways, as well as the state's largest and most significant commercial service airports, deepwater seaports, freight rail terminals, passenger rail and intercity bus terminals, rail corridors, waterways and the spaceport. Each project on the SIS will have a SIS identifier (*SIS Project*) in the far-left column on the TIP spreadsheet on which the project is located.

XIV. Federal Obligated Funds

In order to meet federal requirements for MPOs, MetroPlan Orlando annually publishes a list of transportation projects for which federal funds were obligated during the preceding federal fiscal year (October 1st through September 30th). The information for the FY 2013/14 document can be found at this link: http://www.metroplanorlando.com/files/view/federally_funded_transportation_projects_fy_2013_14.pdf.

MetroPlan Orlando Transportation Improvement Program Federal & State Funded Regionally Significant Highway Projects

Interstate Projects

Project <u>Number</u> Orange County	Project Name	<u>From</u>	<u>To</u>	Work Description	TIP Page #	Changes from FY 2013/14-2017/18 TIP
2424847	I-4	S of SR 528/Beachline Expy.	SW of SR 435/Kirkman Rd.	Add 4 Managed Lanes	III-2	No change
2424848	I-4	Orange/Osceola Co. Line	S of SR 528/Beachline Expy.	Add 4 Managed Lanes	III-2	No change
Osceola County						
4314561	I-4	Polk/Osceola Co. Line	Orange/Osceola Co. Line	Add 4 Managed Lanes	III-3	No change
Seminole County						
2425924	I-4	1.0 mi. N of SR 434	Seminole/Volusia Co. Line	Add 4 Managed Lanes	III-4	No change
Orange & Seminol	e Counties					
4321931	1-4	W of SR 435/Kirkman Rd.	E of SR 434	Add 4 Managed Lanes	III-5	Additional construction added for 2018/19
			State Hig	hway Projects		
Orange County						
2392033	SR 50	E of SR 417	Dean Rd.	Widen to 6 Lanes	III-6	No change
2392034	SR 50	Dean Rd.	E of Old Cheney Hwy.	Widen to 6 Lanes	III-6	No change
2392037	SR 50	E. Old Cheney Hwy.	Chuluota Rd.	Widen to 6 Lanes	III-6	PE advanced from 2017/18 to 2014/15; ROW added for 2018/19
2392038	SR 50	Chuluota Rd.	SR 520	Widen to 6 Lanes	III-6	PE advanced from 2017/18 to 2014/15
2392663/2392664	SR 15/Hoffner Ave.	N of Lee Vista Blvd.	Conway Rd.	Widen to 4 Lanes	III-6	Construction advanced from 2016/17 to 2014/15
2393041	SR 530/US 192	Lake/Orange Co. Line	E of Secret Lake Dr.	Widen to 6 Lanes	III-6	Construction underway
2394221	SR 434/Forest City Rd.	SR 424/Edgewater Dr.	Orange/Seminole Co. Line	Widen to 6 Lanes	III-6	No change
2394963	SR 423/John Young Pkwy.	SR 50	Shader Rd.	Widen to 6 Lanes	III-7	No change

MetroPlan Orlando Transportation Improvement Program Federal & State Funded Regionally Significant Highway Projects

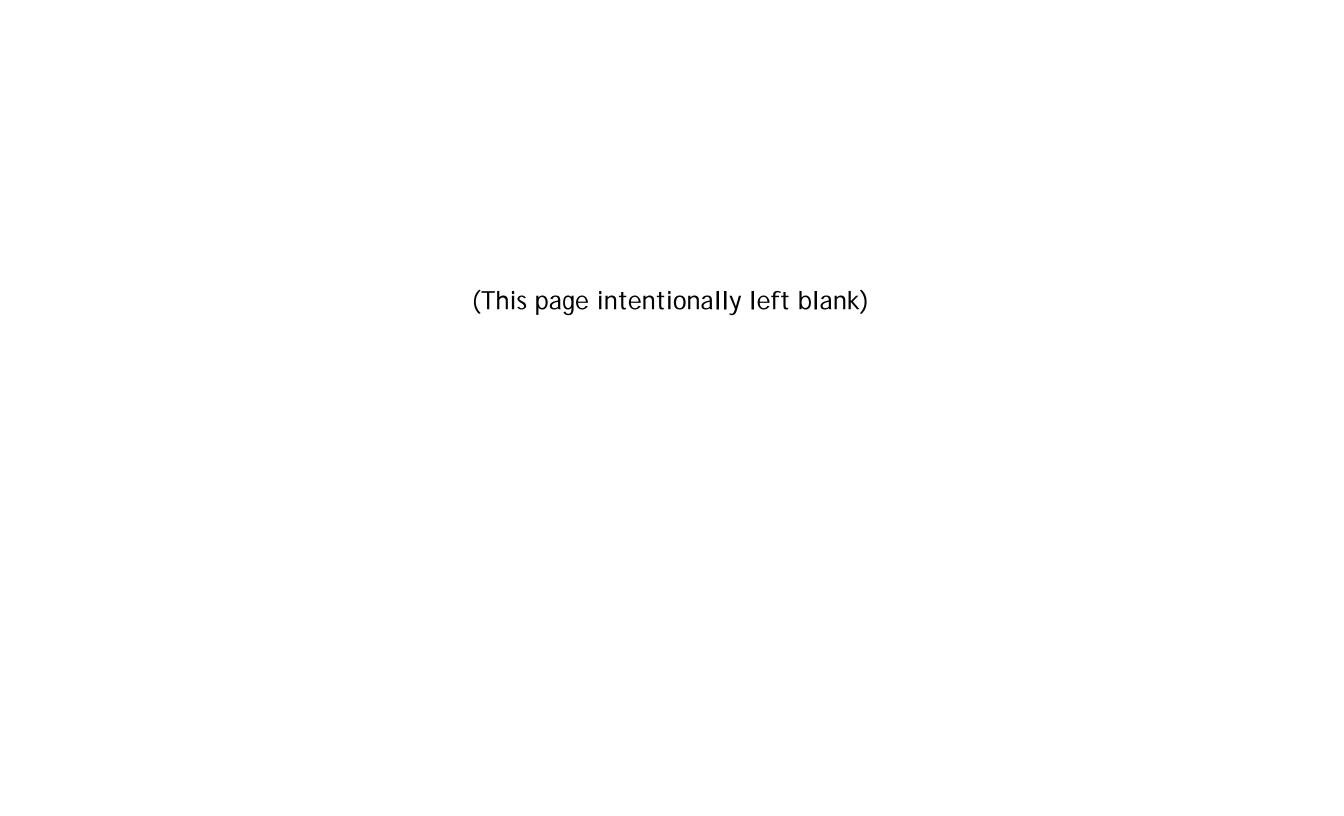
State Highway Projects

Project Number	<u>Project Name</u>	<u>From</u>	<u>To</u>	Work Description	TIP Page #	Changes from FY 2013/14-2017/18 TIP
Orange County						
2395353	SR 50	SR 429/Western Expy.	E of West Oaks Mall	Widen to 6 Lanes	III-7	No change
4071434	SR 482/Sand Lake Rd.	Turkey Lake Rd.	Universal Blvd.	Widen to 6 Lanes	III-7	No change
4071435	SR 482/Sand Lake Rd.	Universal Blvd.	W of John Young Pkwy.	Widen to 6 Lanes	III-8	No change
4071436	John Young Pkwy.	at SR 482/Sand Lake Rd.		Flyover	III-8	No change
4242171	SR 414/Maitland Blvd.	I-4	Maitland Ave.	Widen to 6 Lanes	III-9	Construction added for 2017/18
4336071	SR 50	over Econ River		Bridge Replacement	III-12	No change
Osceola County						
2396821	US 192	Aeronautical Blvd.	Buddinger/Columbia Ave.	Widen to 6 Lanes	III-13	No change
2396831	US 192	Eastern Ave.	CR 532/Nova Rd.	Widen to 6 Lanes	III-13	No change
2397141	SR 600/US 17/92	W of Poinciana Blvd.	CR 535/Ham Brown Rd.	Widen to 4 Lanes	III-13	Construction added for 2017/18
4184032	John Young Pkwy.	Portage St.	SR 530/US 192	Widen to 6 Lanes	III-13	No change
4184033	John Young Pkwy.	Pleasant Hill Rd.	Portage St.	Widen to 6 Lanes	III-14	No change
4283284/4283285	Hoagland Blvd.	US 17/92	5th St.	Widen to 4 Lanes/Realign	III-14	Construction added for 2017/18
4332041	Carroll St.	E of John Young Pkwy.	Michigan Ave.	Widen to 4 & 6 Lanes	III-15	No change
Seminole County						
2401961	US 17/92	Shepard Rd.	Lake Mary Blvd.	Widen to 6 Lanes	III-16	No change
2402002	SR 429/46 (Wekiva Pkwy.)	Wekiva River Rd.	Orange Blvd.	New Road Construction	III-16	No change
2402003	SR 46/Wekiva Pkwy.	W of Center Rd.	1-4	Widen to 6 Lanes	III-16	Design/build added for 2018/19
2402004	SR 429/46 (Wekiva Pkwy.)	Orange Blvd.	W of I-4	New Road Construction	III-16	Design/build added for 2018/19

MetroPlan Orlando Transportation Improvement Program Federal & State Funded Regionally Significant Highway Projects

State Highway Projects

Project <u>Number</u>	Project Name	<u>From</u>	<u>To</u>	Work Description	TIP Page #	Changes from <u>FY 2013/14-2017/18 TIP</u>
Seminole County						
2402162	SR 46	Mellonville Ave.	SR 415	Widen to 4 Lanes	III-17	Construction added for 2018/19
2402167	SR 46	SR 415	CR 426	Widen to 4 Lanes	III-17	No change
4044181	US 17/92	at SR 436		Grade Separated Interchange	III-17	Construction underway
4073551	SR 415	SR 46	Seminole/Volusia Co. Line	Widen to 4 Lanes	III-17	No change
4150303	SR 426/CR 419	Pine Ave.	Avenue B	Widen to 4 Lanes	III-18	Partial construction added for 2018/19
4150305	SR 434	Smith St.	Franklin St.	Widen to 4 Lanes	III-18	Construction added for 2015/16
			Turnpi	ike Projects		
2430171	Florida's Turnpike	at SR 417		New Interchange	III-20	Construction added for 2014/15
4060905	SR 528/Beachline Expy.	1-4	Florida's Turnpike	Widen to 6 Lanes	III-20	Construction added for 2014/15
4114061	Florida's Turnpike	Orange/Osceola Co. Line	SR 528/Beachline Expy.	Widen to 6 Lanes	III-20	No change
4336631	Florida's Turnpike	at Sand Lake Rd.		New Interchange	III-21	New project - PE added for 2014/15
Osceola County						
4114064	Florida's Turnpike	S of Osceola Pkwy.	Orange/Osceola Co. Line	Widen to 6 Lanes	III-23	Partial construction added for 2018/19
Seminole County						
4175451	SR 417	Orange/Seminole Co. Line	SR 434	Widen to 6 Lanes	III-25	PE added for 2018/19



Section II

MetroPlan Orlando
Transportation Improvement Program
Financial Summary by
Funding Categories (\$000's)

March 2015 ||-1

MetroPlan Orlando Transportation Improvement Program Financial Summary by Funding Categories (\$000's)

Funding Category (Funding Code)	2014/15	2015/16	2016/17	2017/18	2018/19	Totals
Federal Funding Categories						
Advance Construction Principal Arterials (ACNH, ACNP)						
Orange Co.	18,804	16,498	421	421	0	36,144
Osceola Co.	1,870	2,920	0	0	0	4,790
Seminole Co.	4,038	7,160	60	82,193	117,192	210,643
Orange & Seminole Co. (I-4 Managed Lanes)	<u>123,727</u>	<u>294,861</u>	<u>89,129</u>	<u>130,264</u>	<u>83,486</u>	<u>721,467</u>
Total	148,439	321,439	89,610	212,878	200,678	973,044
Advance Construction STP, Any Area (ACSA)						
Orange Co.	7,759	0	0	0	0	7,759
Osceola Co.	192	0	0	0	0	192
Seminole Co.	<u>23</u>	<u>0</u>	<u>0</u> 0	<u>0</u> 0	<u>0</u>	<u>23</u>
Total	7,974	0	0	0	0	7,974
Advance Construction SS, HSP (ACSS)						
Orange & Seminole Co. (I-4 Managed Lanes)	11,000	11,000	11,000	11,000	11,000	55,000
Advance Construction STP, Urban Area >200k (ACSU)						
Orange Co.	1,160	0	0	0	0	1,160
Osceola Co.	17	0	0	0	0	17
Seminole Co.	<u>2</u>	<u>0</u>	<u>0</u> 0	<u>0</u>	<u>0</u>	<u>2</u>
Total	1,179	<u>0</u> 0	Ō	<u>0</u> 0	<u>0</u> 0	1,179
Advance Construction TALT (ACTA)						
Orange Co.	10	0	0	0	0	10
Osceola Co.	<u>0</u> 10	<u>99</u> 99	<u>0</u> 0	<u>0</u> 0	<u>0</u>	<u>99</u> 109
Total	10	99	0	0	0	109
Advance Construction TALU (ACTU)						
Osceola Co.	5	0	0	0	0	5
Seminole Co.	<u>16</u>	<u>0</u>	<u>0</u>	<u>0</u>	<u>0</u>	<u>16</u> 21
Total	<u>16</u> 21	0	0	<u>0</u> 0	0	21

March 2015

Funding Category (Funding Code)	2014/15	2015/16	2016/17	2017/18	2018/19	Totals
Federal Funding Categories (cont'd)						
Congestion Mitigation (CM) Orange Co.	2,571	1,195	1,075	2,572	766	8,179
Pass-Through Funds from FTA (DFTA) Region (SunRail)	119,012	4,028	4,485	4,610	4,739	136,874
State Primary/Federal Reimbursement (DU) Orange Co.	1,396	1,184	1,218	1,268	1,305	6,371
Equity Bonus (EB) Orange Co. Osceola Co. Seminole Co. Total	464 4 <u>2</u> 470	0 0 <u>0</u> 0	0 0 <u>0</u> 0	0 0 <u>0</u> 0	0 0 <u>0</u> 0	464 4 <u>2</u> 470
Federal Aviation Administration (FAA) Orange Co. Osceola Co. Seminole Co. Total	0 100 <u>0</u> 100	0 3,600 <u>5,850</u> 9,450	0 0 <u>17,500</u> 17,500	0 0 <u>0</u> 0	313 0 <u>0</u> 313	313 3,700 <u>23,350</u> 27,363
Federal Transit Administration (FTA) Orange Co.	126,841	20,318	4,000	1,000	1,000	153,159
FHWA Transfer to FTA (FTAT) Orange Co. Seminole Co. Total	7,851 <u>2,050</u> 9,901	8,210 <u>0</u> 8,210	6,944 <u>0</u> 6,944	7,107 <u>0</u> 7,107	7,334 <u>0</u> 7,334	37,446 <u>2,050</u> 39,496
Federal High Priority Projects (HPP, FHPP) Orange Co.	1,462	253	0	0	0	1,715
Highway Safety Program (HSP) Orange Co. Osceola Co. Seminole Co. Orange & Seminole Co. (I-4 Managed Lanes) Total	1,390 3 358 <u>11,000</u> 12,751	10 293 0 11,000 11,303	4,480 993 2,719 <u>11,000</u> 19,192	174 0 0 11,000 11,174	0 0 0 <u>11,000</u> 11,000	6,054 1,289 3,077 <u>55,000</u> 65,420
March 2015		II-3				

Funding Category (Funding Code)	2014/15	2015/16	2016/17	2017/18	2018/19	Totals
Federal Funding Categories (cont'd)						
Interstate Maintenance (IM) Orange Co.	9	0	0	0	0	9
National Highway System (NH, NHAC) Orange Co. Seminole Co. Total	41 <u>201</u> 242	0 <u>0</u> 0	0 <u>0</u> 0	0 <u>0</u> 0	0 <u>0</u> 0	41 <u>201</u> 242
National Highway Performance Program (NHPP, NHRE) Orange Co. Osceola Co. Total	4,767 <u>64</u> 4,831	2,490 <u>0</u> 2,490	0 <u>0</u> 0	0 <u>0</u> 0	0 <u>0</u> 0	7,257 <u>64</u> 7,321
New Starts Transit Program (NSTP) Orange Co. Region (SunRail) Total	1,500 <u>52,009</u> 53,509	0 <u>3,500</u> 3,500	0 <u>0</u> 0	0 <u>0</u> 0	0 <u>0</u> 0	1,500 <u>55,509</u> 57,009
Planning (PL) Orange Co.	1,355	1,355	1,355	1,355	1,355	6,775
Redistribution of Funds (RED) Osceola Co.	3	0	0	0	0	3
Rail Highway Crossings (RHH, RHP) Orange Co.	805	0	0	0	0	805
STP, Any Area (SA) Orange Co. Osceola Co. Seminole Co. Total	21,304 418 <u>222</u> 21,944	6,479 17,664 <u>0</u> 24,143	862 0 <u>135</u> 997	34,300 5 <u>14,742</u> 49,047	5 0 <u>0</u> 5	62,950 18,087 <u>15,099</u> 96,136
STP Enhancement (SE) Orange Co.	1	0	0	0	0	1

March 2015 ||-4

Funding Category (Funding Code)	2014/15	2015/16	2016/17	2017/18	2018/19	Totals
Federal Funding Categories (cont'd)						
Safe Routes - (SR2E, SR2N, SR2S) Osceola Co.	0	1,118	0	0	0	1,118
STP Earmarks (ST10) Seminole Co.	89	0	0	0	0	89
STP over 200,000 Pop. (SU) Orange Co. Osceola Co. Seminole Co. Total	19,658 934 <u>2,177</u> 22,769	13,722 2,994 <u>6,358</u> 23,074	17,058 2,885 <u>3,203</u> 23,146	17,249 2,885 <u>3,208</u> 23,342	18,658 0 <u>4,732</u> 23,390	86,345 9,698 <u>19,678</u> 115,721
Transportation Alternative Program (TALT, TALU) Orange Co. Osceola Co. Seminole Co. Total	2,275 0 <u>869</u> 3,144	3,325 191 <u>0</u> 3,516	4,489 0 <u>448</u> 4,937	2,326 0 <u>0</u> 2,326	2,325 0 <u>0</u> 2,325	14,740 191 <u>1,317</u> 16,248
Transportation, Community & System Preservation (TCSP) Seminole Co.	24	0	0	0	0	24
Transportation Improvements (TIMP) Orange Co.	394	0	0	0	0	394
Value Pricing Pilot Program (VPPP) Orange Co.	108	0	0	0	0	108
Federal Funding Categories (cont'd)						
Total Federal Funds Orange Co. Osceola Co. Seminole Co. Orange & Seminole Co. (I-4 Managed Lanes) Region (SunRail) Total	221,925 3,610 10,071 145,727 171,021 552,354	75,039 28,879 19,368 316,861 <u>7,528</u> 447,675	41,902 3,878 24,065 111,129 4,485 185,459	67,772 2,890 100,143 152,264 4,610 327,679	33,061 0 121,924 105,486 4,739 265,210	439,699 39,257 275,571 831,467 192,383 1,778,377

Funding Category (Funding Code)	2014/15	2015/16	2016/17	2017/18	2018/19	Totals
State Funding Categories						
State Bond Funds (BNBR, BNCA, BNDS, BNIR, BNPK)						
Orange Co.	19,300	8,000	4,776	4,776	0	36,852
Osceola Co.	<u>278</u>	<u>0</u>	<u>0</u>	<u>0</u> <u>0</u>	<u>0</u> <u>0</u> 0	<u>278</u>
Seminole Co.	7,121	2,000	1,000		<u>0</u>	<u>10,121</u>
Total	26,699	10,000	5,776	4,776	0	47,251
Bridge Repair and Rehabilitation (BRP, BRRP, RBRP)						
Orange Co.	1,042	0	0	0	0	1,042
Osceola Co.	0	553	0	0	0	553
Seminole Co.	<u>0</u>	<u>1,671</u>	<u>0</u> 0	<u>0</u> 0	<u>0</u> 0	<u>1,671</u>
Total	1,042	2,224	0	0	0	3,266
County Incentive Grant Program (CIGP)						
Orange Co.	0	6,714	0	0	0	6,714
Osceola Co.	0	<u>0</u>	<u>0</u> 0	5,738	0	5,738
Total	<u>0</u> 0	$6,71\overline{4}$	ō	5,738	<u>0</u> 0	12,452
Unrestricted State Primary (D)						
Orange Co.	6,326	9,181	8,483	8,370	8,778	41,138
Osceola Co.	863	888	913	945	970	4,579
Seminole Co.	2,449	3,477	3,206	3,742	3,292	16,166
Orange & Seminole Co. (I-4 Managed Lanes)	3,079	3,143	3,209	3,276	3,345	16,052
Region (SunRail)	6,650	<u>350</u>	<u>350</u>	<u>350</u>	<u>350</u>	<u>8,050</u>
Total	19,367	17,039	$16,\overline{161}$	16,683	16,735	85,985
District Dedicated Revenue (DDR, DDRF)						
Orange Co.	95,483	42,954	24,686	33,807	17,827	214,757
Osceola Co.	58,792	597	3,038	21,332	2,153	85,912
Seminole Co.	48,272	6,915	25,125	31,536	27,367	139,215
Orange & Seminole Co. (I-4 Managed Lanes)	0	35,138	12,367	0	0	47,505
Region (SunRail)	488	<u>0</u>	<u>0</u>	<u>0</u>	<u>0</u>	488
Total	203,035	85,60 4	65,21 6	86,67 5	47,34 7	487, 877
Environmental Mitigation (DEM)						
Orange Co.	0	1,000	0	0	0	1,000

Funding Category (Funding Code)	2014/15	2015/16	2016/17	2017/18	2018/19	Totals
State Funding Categories (cont'd)						
Inter/Intrastate Highway (DI)						
Osceola Co.	33,000	0	0	0	0	33,000
Seminole Co.	565	0	0	0	0	565
Orange & Seminole Co. (I-4 Managed Lanes)	0	0	0	0	6,580	6,580
Region (SunRail)	<u>1,511</u>	<u>0</u> 0	10,398	<u>8,146</u>	<u>7,885</u>	<u>27,940</u>
Total	35,076	0	10,398	8,146	14,465	68,085
In-House Product Support (DIH)						
Orange Co.	4,283	370	469	0	50	5,172
Osceola Co.	1,774	87	499	160	6	2,526
Seminole Co.	1,408	673	405	1,350	1,965	5,801
Orange & Seminole Co. (I-4 Managed Lanes)	7,502	0	0	0	0	7,502
Region (SunRail)	<u>968</u>	<u>50</u>	<u>50</u>	<u>50</u>	<u>50</u>	<u>1,168</u>
Total	15,935	1,180	1,423	1,560	2,071	22,169
Strategic Intermodal System (DIS)						
Orange Co.	65,455	498	512	526	541	<i>67,532</i>
Osceola Co.	0	0	1,748	0	0	1,748
Seminole Co.	3,000	0	0	0	0	3,000
Orange & Seminole Co. (I-4 Managed Lanes)	592	300	300	300	300	1,792
Region (SunRail)	<u>6,088</u>	<u>11,723</u>	<u>803</u>	<u>825</u>	<u>849</u>	<u> 20,288</u>
Total	75,135	12,521	3,363	1,651	1,690	94,360
State Public Transportation Office (DPTO)						
Orange Co.	17,715	25,792	10,410	10,094	10,394	74,405
Osceola Co.	124	1,052	31	1,100	0	2,307
Seminole Co.	0	375	389	0	0	764
Region (SunRail)	<u> 18,335</u>	7,240	7,340	<u>7,773</u>	<u>7,870</u>	<u>48,558</u>
Total	36,174	34,459	18,170	18,967	18,264	126,034
Rest Areas (DRA)						
Seminole Co.	0	11,054	0	0	0	11,054

Funding Category (Funding Code)	2014/15	2015/16	2016/17	2017/18	2018/19	Totals
State Funding Categories (cont'd)						
Primary Highways and PTO (DS)						
Orange Co.	24,289	11,843	7,701	100	0	43,933
Osceola Co.	3,417	5	3,731	0	0	7,153
Seminole Co.	7,639	4,232	2,665	400	0	14,936
Orange & Seminole Co. (I-4 Managed Lanes)	0	34,186	0	5,727	6,800	46,713
Region (SunRail)	<u>25,385</u>	<u>1,000</u>	<u>1,000</u>	<u>0</u>	<u>0</u>	<u>27,385</u>
Total	60,730	51,266	15,097	6,227	6,800	140,120
Weighs Stations (DWS)						
Osceola Co.	592	0	0	0	0	592
Fixed Capital Outlay (FCO)						
Orange Co.	53	0	552	26,588	0	27,193
Seminole Co.	<u>250</u>	<u>0</u>	<u>0</u>	<u>0</u>	<u>0</u>	<u>250</u>
Total	303	0	552	26,588	0	27,443
Growth Management for SIS (GMR)						
Orange Co.	12,760	4,500	0	15,000	0	32,260
Seminole Co.	<u>20,000</u>	<u>0</u>	<u>0</u>	<u>4,400</u>	<u>0</u>	<u>24,400</u>
Total	32,760	4,500	0	19,400	0	56,660
State Toll Road/Turnpike Funds (PKBD, PKBR, PKED, PKYI,	PKYR, TO11)					
Orange Co.	146,876	17,270	14,118	12,939	13,394	204,597
Osceola Co.	6,607	29,200	2,389	837	5	39,038
Seminole Co.	<u>7,016</u>	<u>2,482</u>	<u>2,482</u>	<u>2,482</u>	<u>2,482</u>	<u>16,944</u>
Total	160,499	48,952	18,989	16,258	15,881	260,579
State Infrastructure Bank Loan (SIB1)						
Osceola Co.	22,182	0	0	0	0	22,182
Region (SunRail)	<u>12,402</u>	<u>0</u>	<u>0</u> 0	<u>0</u> 0	<u>0</u>	<u>12,402</u>
Total	34,584	0	0	0	0	34,584
Strategic Economic Corridors (STED)						
Seminole Co.	0	0	0	17,302	0	17,302
Orange & Seminole Co. (I-4 Managed Lanes)	<u>156,806</u>	184,923	66,093	130,708	<u>50,000</u>	<u>588,530</u>
Total	156,806	184,923	66,093	148,010	50,000	605,832
March 2015		II-8				

Funding Category (Funding Code)	2014/15	2015/16	2016/17	2017/18	2018/19	Totals
State Funding Categories (cont'd)						
Transportation Regional Incentive Program (TRIP)						
Orange Co.	52,700	55,178	0	0	0	107,878
Osceola Co.	0	0	0	3,951	0	3,951
Seminole Co.	489	<u>0</u>	<u>384</u>	<u>0</u>	4,793	<u>5,666</u>
Total	53,189	55,178	384	3,951	4,793	117,495
2012 SB1998-Trans Beachline-TP (WKBL)						
Seminole Co.	0	0	20	20	34,013	34,053
2012 SB1998-Repayment OOC Debt (WKOC)						
Seminole Co.	75	0	1,100	20,431	126,345	147,951
Total State Funds						
Orange Co.	446,282	183,300	71,707	112,200	50,984	864,473
Osceola Co.	127,629	32,382	12,349	34,063	3,134	209,557
Seminole Co.	98,284	32,879	36,776	81,663	200,257	449,859
Orange & Seminole Co. (I-4 Managed Lanes)	167,979	257,690	81,969	140,011	67,025	714,674
Region (SunRail)	71,827	20,363	19,941	17,144	17,004	146,279
Total	912,001	526,614	222,742	385,081	338,404	2,384,842
Local Empling Octooralise						
<u>Local Funding Categories</u>						
Local Funds for Federal/State Projects (LF, LFD, LFF, LFP,	LFR, LFRF)					
Orange Co.	298,826	213,426	119,000	144,211	117,669	893,132
Osceola Co.	5,854	3,336	3,579	17,843	1,100	31,712
Seminole Co.	12,984	9,909	4,900	7,778	7,780	43,351
Orange & Seminole Co. (I-4 Managed Lanes)	0	0	0	75,000	75,000	150,000
Region (SunRail)	<u>77,649</u>	<u>15,165</u>	<u>13,121</u>	<u>14,491</u>	<u>15,357</u>	<u>135,783</u>
Total	395,313	241,836	140,600	259,323	216,906	1,253,978
Other Local Funds						
Orange Co.	355,032	313,693	124,700	226,514	321,204	1,341,143
Osceola Co.	15,835	21,488	3,600	7,340	339,747	388,010
Seminole Co.	<u>14,581</u>	<u>0</u>	<u>0</u>	<u>0</u>	<u>0</u>	<u>14,581</u>
Total	385,448	335,181	128,300	233,854	660,951	1,743,734

Funding Category (Funding Code)	2014/15	2015/16	2016/17	2017/18	2018/19	Totals
Local Funding Categories (cont'd)						
Total Local Funds						
Orange Co.	651,508	527,119	243,700	370,725	438,873	2,231,925
Osceola Co.	21,689	24,824	7,179	25,183	340,847	419,722
Seminole Co.	27,565	9,909	4,900	7,778	7,780	<i>57,932</i>
Orange & Seminole Co. (I-4 Managed Lanes)	0	0	0	75,000	75,000	150,000
Region (SunRail)	<u>77,649</u>	<u> 15,165</u>	<u>13,121</u>	<u>14,491</u>	<u> 15,357</u>	<u>135,783</u>
Total	778,411	577,017	268,900	493,177	877,857	2,995,362
T. 1.10	0.044.474	4 554 007	/77 404	4 005 007	4 404 474	7.457.070
Total Programmed Funds	2,241,464	1,551,306	677,101	1,205,937	1,481,471	7,157,279
Total Non-Programmed Candidate Funds	10,401	22,608	10,713	30,269	11,261	85,252
Grand Total Funding	2,251,865	1,573,914	687,814	1,236,206	1,492,732	7,242,531

Section III

MetroPlan Orlando Transportation Improvement Program Federal & State Funded Highway Projects

Note: In order to meet the federal requirements for MPOs to include the total costs of the projects in their TIPs, MetroPlan Orlando's TIP is formatted to include the FY 2014/15-2018/19 cost figures, as well as the historic cost and estimated future cost of each project. For each TIP project that is also included in MetroPlan Orlando's 2030 Long Range Transportation Plan (LRTP), the project's LRTP page reference is shown in the column to the right of the project's Work Description column in the TIP. The page references for the currently adopted 2040 LRTP will be included in the TIP once the 2040 LRTP Technical Reports have been finalized. For more details on the TIP format, see page I-9 in the Executive Summary.

III-1

March 2015

MetroPlan Orlando Transportation Improvement Program Interstate Highway Projects Orange County

FDOT			Project Description			_	Historic Cost		2014/15-201 Project Status a (\$000's)	Estimated Future	Total		
Financial Management Number	Project Name or Designation	From	То	Length (Miles)	Work Description	2040 LRTP Reference	Prior to 2014/15 (\$000's)	2014/15 2015/16	2016/17 2017/18	Funding Project 2018/19 Sources Phases		Project Cost (\$000's)	Responsible Agency
2424843 SIS Project	1-4	S of SR 435/Kirkman Rd.	S of SR 500/US 441	5.25	Add 4 Managed Lanes/ Improve I-4/SR 435 Int.	Tech. Rep. 3 page 17	11,298	1 (0 0 DIH PE 0 Total	0	11,299	FDOT
2424844 SIS Project	1-4	S of SR 500/US 441	S of Ivanhoe Blvd.	4.07	Add 4 Managed Lanes	Tech. Rep. 3 page 17	19,949	81 81		0 0 DIH PE 0 Total	0	20,030	FDOT
2424845 SIS Project	I-4	S of Ivanhoe Blvd.	N of Kennedy Blvd.	4.88	Add 4 Managed Lanes	Tech. Rep. 3 page 17	9,819	2 40 42	0 0	0 0 DIH PE 0 0 DDR ENV 0 Total	0	9,861	FDOT
2424847 SIS Project	I-4	S of SR 528/Beachline Expy.	W of SR 435/Kirkman Rd.	3.60	Add 4 Managed Lanes	Tech. Rep. 3 page 17	29	1,090 5,910 14 0 0 1,000 1,104 6,910	0 0 0 0 0	0 0 ACNP DSB 0 0 DIH PE 0 0 DEM ENV 0 Total	224,500	232,543	FDOT
2424848 SIS Project	1-4	Orange/Osceola Co. Line	W of SR 528/Beachline Expy.	5.65	Add 4 Managed Lanes	Tech. Rep. 3 page 17	6	1,500 4,010 15 0 1,515 4,010	0 0	0 0 ACNP PE 0 0 DIH PE 0 Total	301,200	306,731	FDOT
4084161 SIS Project	I-4 Master Plan	Countywide		24.67	Advance Right-of-Way Acquisition	Tech. Rep. 3 page 17	332,839	30 (686) 686) 19,300 8,000 50 (41) (2) 22,492 8,686	421 42 4,776 4,776 0 0 0 0 0 0	0 ACNP ROW 6 0 BNIR ROW 0 0 DDR ROW 0 0 NHAC ROW 0 0 NHPP ROW	0	374,411	FDOT
4288811 SIS Project	1-4	Rio Grande Ave.	Lee Rd.	7.61	Resurfacing	Tech. Rep. 2 page 33	20	3 9 12	0 0	0 0 DIH PE 0 0 IM PE 0 Total	0	32	FDOT
4290791 SIS Project	1-4	Orange/Osceola Co. Line	E of SR 536	1.74	Resurfacing	Tech. Rep. 2 page 33	6,101	3 198 201	0 0	0 0 ACSA PE 0 0 ACNP CST 0 Total	0	6,302	FDOT
4292431 SIS Project	I-4	W of Central Florida Pkwy.	E of Central Florida Pkwy.	0.97	Lighting	Tech. Rep. 2 page 33	612	3 (0 0	0 0 DIH CST 0 Total	0	615	FDOT
4294841 SIS Project	I-4	Multiple Locations		0.07	Bridge Repair/Rehabilitation	Tech. Rep. 2 page 33	265	18 (0 0 DIH CST 0 Total	0	283	FDOT
4294931 SIS Project	I-4	at Kennedy Blvd. Bridge		0.02	Bridge Repair/Rehabilitation	Tech. Rep. 2 page 33	262	43 (0 0 DIH CST 0 Total	0	305	FDOT
4306441 SIS Project	I-4	E of SR 536	W of SR 528/Beachline Expy.	4.28	Resurfacing	Tech. Rep. 2 page 33	341	4 (12,911 (12,915 (0 0	0 0 ACNP PE 0 0 ACNP CST 0 Total	0	13,256	FDOT
4324531 SIS Project	I-4	SR 528/Beachline Expy.	SR 435/Kirkman Rd.	3.23	Resurfacing	Tech. Rep. 2 page 33	367	4 0 0 5,892 4 5,892		0 0 ACNP PE 0 0 ACNP CST 0 Total	0	6,263	FDOT

March 2015

MetroPlan Orlando Transportation Improvement Program Interstate Highway Projects Orange County

			Project Description							014/15-2018 ect Status a				Estimated		
FDOT Financial							Cost Prior to		(\$000's)						Total Project	
Management Number	Project Name or Designation	From	То	Length (Miles)	Work Description	2040 LRTP Reference	2014/15 (\$000's)		2015/16 2016/17	2017/18	2018/19	Funding Sources	-	2018/19 (\$000's)	Cost (\$000's)	Responsible Agency
4347831 SIS Project	1-4	at Central Florida Pkwy.		0.40	Drainage Improvements	Tech. Rep. 2 page 33	53	<u>5</u>	0 0	<u>0</u> <u>0</u>	. <u>0</u> 0	<u>DIH</u> Total	CST	0	58	FDOT
4364051 SIS Project	I-4	at Kennedy Blvd.		0.30	Planning for Potential Future Interchange	Tech. Rep. 2 page 33	0	5 <u>82</u> 87		0 0	0 0 0	DIH <u>DS</u> Total	PE PE	0	87	FDOT

Osceola County

4165181	I-4	US 192	Osceola Pkwy.	1.23	Construct Braided Ramp	Tech. Rep. 2		3	0	0	0	0 DIH	CST			FDOT
SIS Project						page 33	14,476	3	0	0	0	0 Tota	I	0	14,479	
4314561	I-4	Polk/Osceola Co. Line	Orange/Osceola Co. Line	7.89	Add 4 Managed Lanes	Tech. Rep. 3		1,870	2,920	0	0	0 ACN	PE			FDOT
SIS Project						page 17		<u>6</u>	<u>0</u>	<u>0</u>	<u>0</u>	<u>0</u> <u>DIH</u>	PE			
							4	1,876	2,920	0	0	0 Tota	I	70,930	75,730	
4324161	I-4	Ramps at World Dr.		4.88	Resurfacing	Tech. Rep. 2		143	0	0	0	0 DIH	PE			FDOT
SIS Project						page 33		0	0	319	0	0 DIH	CST			
								<u>O</u>	<u>0</u>	3,442	<u>0</u>	<u>0</u> <u>DS</u>	CST			
							15	143	0	3,761	0	0 Tota	I	0	3,919	
4339161	I-4	SR 417	US 192	0.42	Landscaping	Tech. Rep. 2		<u>100</u>	0	0	0	0 DIH	CST			FDOT
SIS Project						page 33	1,252	100	0	0	0	0 Tota		0	1,352	
4350521	I-4	at CR 532		1.06	Lighting	Tech. Rep. 2		0	76	0	0	0 DDF	PE			FDOT
SIS Project						page 33		0	5	0	0	0 DIH	PE			
								<u>0</u>	<u>0</u>	<u>993</u>	<u>0</u>	0 HSF	CST			
							0	0	81	993	0	0 Tota	I	0	1,074	

MetroPlan Orlando Transportation Improvement Program Interstate Highway Projects Seminole County

FDOT Financial			Project Description			_	Historic Cost Prior to				14/15-2018 ct Status ar (\$000's)				Estimated Future Cost After	Total Project	
Management Number	Project Name or Designation	From	То	Length (Miles)	Work Description	2040 LRTP Reference	2014/15 (\$000's)	2014/15	2015/16	2016/17	2017/18	2018/19	Funding Sources	Project Phases	2018/19 (\$000's)	Cost (\$000's)	Responsible Agency
2425922 SIS Project	1-4	Orange/Seminole Co. Line	0.25 mi. N of Central Pkwy.	2.54	Add 4 Managed Lanes	Tech. Rep. 3 page 17	6,446	<u>22</u> 22	. <u>0</u> 0	<u>0</u> 0		<u>0</u> 0	<u>DIH</u> Total	PE	0	6,468	FDOT
2425923 SIS Project	1-4	0.25 mi. N of Central Pkwy.	1.0 mi. N of SR 434	2.53	Add 4 Managed Lanes	Tech. Rep. 3 page 17	3,499	<u>41</u> 41	. <u>0</u> 0	<u>0</u> 0		<u>0</u> 0	NHAC Total	PE	0	3,540	FDOT
2425924 SIS Project	I-4	E of SR 434	Seminole/Volusia Co. Line	8.99	Add 4 Managed Lanes Amendment 11/12/14	Tech. Rep. 3 page 17	24	1,950 <u>16</u> 1,966	<u>0</u>	0 <u>0</u> 0		0 <u>0</u> 0	ACNP <u>DIH</u> Total	PE PE	455,000	464,040	FDOT
2427022 SIS Project	1-4	at SR 15/600/US 17/92		1.21	Reconstruct Eastbound Exit Ramp	Completed before 2010	28,474	<u>4</u>	<u>0</u>	<u>0</u> 0	<u>0</u>		<u>DIH</u> Total	ROW	0	28,478	FDOT
4075731 SIS Project	1-4	at SR 46		3.52	Improve Interchange	Tech. Rep. 3 page 17	53,726	<u>1</u> 1	<u>0</u> 0	<u>0</u> 0	<u>0</u>	<u>0</u> 0	<u>DIH</u> Total	DSB	0	53,727	FDOT
4084171 SIS Project	I-4 Master Plan	Orange/Seminole Co. Line	Seminole/Volusia Co. Line	14.14	Advance Right-of-Way Acquisition	Tech. Rep. 3 page 17	111,377	0 5,400 10 <u>160</u> 5,570	10 <u>0</u>	60 1,000 5 <u>0</u> 1,065	0 0 <u>0</u>	0 0 0 <u>0</u> 0	ACNP BNIR DIH <u>NHAC</u> Total	ROW ROW ROW	0	120,132	FDOT
4290801 SIS Project	1-4	W of EE Williamson Rd. Overpass	W of Lake Mary Blvd.	2.11	Resurfacing	Tech. Rep. 2 page 33	3,725	7 <u>1,037</u> 1,044	0 0 0	0 <u>0</u> 0		0 0 0	DIH <u>ACNP</u> Total	PE CST	0	4,769	FDOT
4344841 SIS Project	I-4	Eastbound & Westbound Rest Areas		0.41	Rest Area Amendment 2/11/15	Tech. Rep. 2 page 33	0	80 30 0 0 0 0	0 4,728 103 14,883 <u>513</u>	0 0 0 0 0 <u>920</u> 920	0 0 0 0	0 0 0 0 0 0	DDR DIH ACNP DIH DRA <u>DS</u> Total	PE PE CST CST CST CST	0	21,257	FDOT
4345231 SIS Project	I-4	at SR 436		0.01	Safety Project	Tech. Rep. 2 page 33	100	<u>10</u> 10	<u>0</u> 0	<u>0</u> 0	<u>0</u> 0	<u>0</u> 0	<u>DIH</u> Total	PE			FDOT
4350531 SIS Project	1-4	at US 17/92		0.99	Lighting	Tech. Rep. 2 page 33	0	0 0 <u>0</u> 0	94 5 <u>0</u> 99	0 0 <u>1,222</u> 1,222	0	0 0 <u>0</u> 0	DDR DIH <u>HSP</u> Total	PE PE CST	0	1,321	FDOT
4354591 SIS Project	I-4	over Orange Blvd.			Bridge Repair/Rehab	Tech. Rep. 2 page 33	0	2 50 0 0 0 0 0	10 1,661 51 <u>21</u>	0 0 0 0 0 0 0	0 0 0	0 0 0 0 0 0	DIH DS BRRP BRRP DIH <u>DS</u> Total	PE PE RRU CST CST CST	0	1,795	FDOT

MetroPlan Orlando Transportation Improvement Program Interstate Highway Projects Orange & Seminole Counties

			Project Description				Historic				4/15-2018 t Status and				Estimated		
FDOT Financial Management Number	Project Name or Designation	From	То	Length (Miles)	Work Description	2040 LRTP Reference	Cost Prior to 2014/15 (\$000's)	2014/15	2015/16	2016/17	(\$000's) 2017/18	2018/19	Funding Sources	Project Phases	Future Cost After 2018/19 (\$000's)	Total Project Cost (\$000's)	Responsible Agency
4321931 SIS Project	1-4	W of SR 435/Kirkman Rd.	E of SR 434	21.10	Add 4 Managed Lanes	Tech. Rep. 2 page 11	935,810	11,000 7,502 300 123,727 11,000 292 156,806 0 0 0 524 2,555 313,706	0 300 294,861 11,000 0 184,923 35,138 0 0 34,186 0 524 2,619	11,000 0 300 89,129 11,000 0 66,093 12,367 0 0 0 524 2,685 193,098	0 300 130,264 11,000 0 130,708 0 0 5,727 75,000 524	0 300 83,486 11,000 0 50,000 0 6,580 6,800 75,000 524 2,821	DIH DIS ACNP ACSS DIS STED DDR DI DS LF D	ADM PE PE CST	4,296,677Φ	6,928,628	FDOT

[•] The estimated future cost of \$4.297 billion for the I-4 ultimate project from west of Kirkman Road to east of SR 434 includes approximately \$387 million for the actual construction of the project from FY 2019/20 through FY 2020/21 and an additional \$3.910 billion in availability payments to the concessionaire to operate and maintain the facility from FY 2019/20 through FY 2053/54.

MetroPlan Orlando Transportation Improvement Program <u>State Highway Projects</u> Orange County

	_	Project Description									4/15-2018 t Status ar				Estimated		
FDOT Financial Management Number	Project Name or Designation	From	То	Length (Miles)	Work Description	2040 LRTP Reference	Cost Prior to 2014/15 (\$000's)	2014/15	2015/16	2016/17	(\$000's) 2017/18	2018/19	Funding Sources	Project Phases	Future Cost After 2018/19 (\$000's)	Total Project Cost (\$000's)	Responsible Agency
2392033	SR 50	0.3 mi. E of SR 417	Dean Rd.	1.04	Widen to 6 Lanes	Tech. Rep. 3 page 5	31,888	9,000 9,000	9,000 9,000		<u>7,401</u> 7,401	. <u>0</u> 0	<u>DDR</u> Total	Payback	0	66,289	FDOT
2392034	SR 50	Dean Rd.	E. Old Cheney Hwy.	4.91	Widen to 6 Lanes	Tech. Rep. 3 page 5	79,689	9 2,577 95 111 391 1,485 4,668	0 0 0 0	0 0 169 0 0 169	0 0 0 0 0 0	0 0 0 0 0 0	DIH LF DIH DS LF DDR Total	PE RRU CST CST CST INC	0	84,526	FDOT
2392037	SR 50	E. Old Cheney Hwy.	Chuluota Rd.	2.15	Widen to 6 Lanes	Tech. Rep. 3 page 18	0	3,000 50 0 <u>0</u> 3,050	0 0 0	0 0 0 <u>0</u>	0 0 0 <u>0</u> 0	0 0 2,100 <u>50</u> 2,150	DDR DIH DDR <u>DIH</u> Total	PE PE ROW ROW	22,300	27,500	FDOT
2392038	SR 50	Chuluota Rd.	SR 520	3.11	Widen to 6 Lanes	Tech. Rep. 3 page 18	0	3,700 <u>50</u> 3, 7 50	0	<u>0</u>	0 <u>0</u> 0	0 0 0	DDR <u>DIH</u> Total	PE PE	0	3,750	FDOT
2392663	SR 15/Hoffner Ave.	N of Lee Vista Blvd.	W of SR 436	2.68	Widen to 4 Lanes	Tech. Rep. 3 page 18	5,155	100 15 7,702 151 <u>11,621</u> 19,589	0 0 0 0	0 96 0 <u>0</u>	0 0 0 0	0 0 0 0 0 0	DDR DIH DDR DIH <u>DS</u> Total	PE PE CST CST CST	0	24,840	FDOT
2392664	SR 15/Hoffner Ave.	W of SR 436	Conway Rd.	1.13	Widen to 4 Lanes	Tech. Rep. 3 page 18	0	7,448 51 <u>129</u> 7,628	0 <u>0</u>	0 <u>0</u>	0	0 0	DDR DIH <u>DS</u> Total	CST CST CST	0	7,692	FDOT
2393041	SR 530/US 192	Lake/Orange Co. Line	E of Secret Lake Dr.	1.73	Widen to 6 Lanes	Tech. Rep. 3 page 18	13,127	500 56 <u>402</u> 958	0	0 0 <u>0</u> 0	0 0 <u>0</u> 0	0 0 0 0	LF DIH <u>LFP</u> Total	RRU DSB DSB	0	14,085	FDOT
2394221	SR 434/Forest City Rd.	SR 424/Edgewater Dr.	Orange/Seminole Co. Line	2.09	Widen to 6 Lanes	Tech. Rep. 3 page 18	1,684	3 0 <u>0</u> 3	0 1,195 <u>15</u> 1,210	1,075 <u>30</u>	766 <u>0</u>	766 <u>0</u>	DIH CM <u>DS</u> Total	PE ROW ROW	12,850	18,384	FDOT
2394962	SR 423/434/ John Young Pkwy. Ext.	Shader Rd.	SR 424/Edgewater Dr.	1.85	New 6-Lane Road & Flyover at US 441	Tech. Rep. 3 page 18	86,120	21 21	. <u>0</u> 0	<u>0</u> 0	<u>0</u>	<u>0</u>	DDR Total	DSB	0	86,141	FDOT

March 2015

MetroPlan Orlando Transportation Improvement Program <u>State Highway Projects</u> Orange County

		Project Description						2014/15-2018/19 storic Project Status and Cost							Estimated Future		
FDOT Financial Management Number	Project Name or Designation	From	То	Length (Miles)	Work Description	2040 LRTP Reference	Cost Prior to 2014/15 (\$000's)	2014/15	2015/16 2	2016/17	(\$000's) 2017/18	2018/19	Funding Sources	Project Phases	Future Cost After 2018/19 (\$000's)	Total Project Cost (\$000's)	Responsible Agency
2394963	SR 423/John Young Pkwy.	SR 50	Shader Rd.	2.28	Widen to 6 Lanes	Tech. Rep. 3 page 18	2,937	13 4,100 25 <u>122</u> 4,260	0 0 0 0	0 0 0 <u>0</u> 0	0 <u>0</u>	0 0 0 <u>0</u>	DIH DDR DIH <u>DDR</u> Total	PE ROW ROW ENV	14,340	21,537	FDOT
2395352	SR 50	E Ramps of Florida's Turnpike	Avalon Rd.	1.27	Widen to 6 Lanes	Tech. Rep. 3 page 5	16,047	<u>31</u> 31	<u>0</u>	<u>0</u> 0	<u>0</u> 0	<u>0</u> 0	<u>DIH</u> Total	CST	0	16,078	FDOT
2395353	SR 50	SR 429/Western Expy.	E of West Oaks Mall	2.56	Widen to 6 Lanes	Tech. Rep. 3 page 5	19,586	15 2 5,000 600 5,444 2,571 6,615 0 428 448 9,450 15,932 46,505	0 0 0 0 0 0 0 0 0	0 0 0 0 0 0 0 101 0 0 0	0 0 0 0 0 0 0 0 0	0 0 0 0 0 0 0 0 0 0 0	DDR DIH LF SA ACSA CM DDR DS EB LF LFP SA Total	PE PE RRU RRU CST	0	66,192	FDOT
2395354	SR 50	Good Homes Rd.	Pine Hills Rd.	3.63	Widen to 6 Lanes	Tech. Rep. 3 page 5	45,465	<u>1</u> 1	<u>0</u> 0	<u>0</u> 0	<u>0</u> 0	<u>0</u> 0	<u>DIH</u> Total	CST	0	45,466	FDOT
2395355	SR 50	E of West Oaks Mall	W of Good Homes Rd.	0.45	Widen to 6 Lanes	Tech. Rep. 3 page 5	16,559	18 283 518 1 4 824	0	0 0 0 0 0	0 0 0 0	0 0 0 0 0 0	LF DDR DIH DS <u>LF</u> Total	RRU CST CST CST CST	0	17,383	FDOT
4071433	SR 482/Sand Lake Rd.	Turkey Lake Rd.	Presidents Dr.	3.70	Widen to 6 Lanes	Tech. Rep. 3 page 18	26,097	6 26 1,462 <u>394</u> 1,888	0 0 0 <u>0</u>	0 0 0 0 0	0	0 0 <u>0</u>	DIH EB HPP <u>TIMP</u> Total	ROW ROW ROW	0	27,985	
4071434	SR 482/Sand Lake Rd.	W of Turkey Lake Rd.	Universal Blvd.	0.67	Widen to 6 Lanes	Tech. Rep. 3 page 18	647	16 0 0 0 0 0 0 0	0 376 3,175 6,457 1,743 253 76 12,080	0 0 0 0 0 0	0 0 0 0	0 0 0 0 0 0 0	DIH DDR LF DDR DS HPP SA Total	PE RRU RRU CST CST CST CST	25	12,768	FDOT

			Project Description				Historic			014/15-2018 ect Status ar				Estimated		
FDOT Financial Management Number	Project Name or Designation	From	То	Length (Miles)	Work Description	2040 LRTP Reference	Cost Prior to 2014/15 (\$000's)	2014/15	2015/16 2016/17	(\$000's) 2017/18	2018/19	Funding Sources	Project Phases	Future Cost After 2018/19 (\$000's)	Total Project Cost (\$000's)	Responsible Agency
4071435	SR 482/Sand Lake Rd.	Universal Blvd.	W of John Young Pkwy.	2.13	Widen to 6 Lanes	Tech. Rep. 3 page 18	7	672 33 652 0 0 0 0 0 0 0	0 0 0 0 0	0 0 0 0 0 0 0 100 0 10,500 0 1,806 0 9,826 0 0 0 0 23,656 0 45,888	0 0 0 0 0	DDR DIH DS DS LF CM DDR DS SA Total	PE PE PE RRU RRU CST CST CST CST	46	47,298	FDOT
4071436	John Young Pkwy.	at SR 482/Sand Lake Rd.		2.07	Flyover	Tech. Rep. 3 page 18	1	19 0 0 0 0 0 0	6,714 9,289 32 5,438	0 0 0 0 0 0 0 0 0 0 0 0 0 0 0 0	0 0 0 0 0 0	DIH CIGP DDR DIH DS <u>LFP</u> Total	PE CST CST CST CST CST	49	30,838	FDOT/ Orange Co.
4154681	SR 423/Lee Rd.	Adanson St.	US 441	4.93	Lighting	Tech. Rep. 2 page 33	0	<u>182</u> 182	0	0 0	<u>0</u> 0	<u>DDR</u> Total	CST	0	182	FDOT
4167241	SR 50	Countywide		27.69	Advance ROW Acquisition	Tech. Rep. 2 page 33	53,669	1,100 666 <u>3,662</u> 5,428	0 <u>0</u>	0 0 0 0 0 0 0 0	0 0 <u>0</u> 0	DDR DIH <u>DS</u> Total	ROW ROW ROW	0	59,097	FDOT
4197741	Church St.	Division Ave.	Tampa Ave.	1.25	Streetscaping	Tech. Rep. 2 page 33	15,305	<u>9</u> 9	<u>0</u>	0 0	<u>0</u> 0	<u>EB</u> Total	CST	0	15,314	FDOT
4200861	Good Homes Rd.	SR 408	N of SR 50	0.52	Widen to 4 Lanes	Tech. Rep. 3 page 5	5,948	382 <u>812</u> 1,194	<u>0</u>	0 0 0 0 0 0	0 <u>0</u> 0	LF <u>LF</u> Total	ROW CST	0	7,142	Orange Co.
4213171	SR 482/Sand Lake Rd.	over Skylake Canal		0.02	Bridge Repair/Rehabilitation	Tech. Rep. 2 page 33	304	45 45	<u>0</u> 0	0 0 0	_	<u>DIH</u> Total	CST	0	349	FDOT
4220091	SR 438/Silver Star Rd.	Hiawassee Rd.	Princeton St.	2.55	Resurfacing	Tech. Rep. 2 page 33	2,685	<u>4</u> 4	<u>0</u> 0	0 0	<u>0</u> 0	<u>DIH</u> Total	CST	0	2,689	FDOT
4220101	SR 438/Silver Star Rd.	SR 500/US 441	E of Smith St./Coolidge Ave.	0.29	Resurfacing	Tech. Rep. 2 page 33	352	<u>5</u> 5		0 0		<u>DIH</u> Total	CST	0	357	FDOT
4220482	SR 436	Old Cheney Hwy.	Orange/Seminole Co. Line	3.21	Drainage Improvements	Tech. Rep. 2 page 33	529	9 <u>32</u> 41	<u>0</u>	0 0 0 0 0 0	0 <u>0</u> 0	DIH <u>DIH</u> Total	PE CST	0	570	FDOT
4233531	SR 426/Fairbanks Ave.	I-4	SR 15/600/US 17/92	1.05	Resurfacing	Tech. Rep. 2 page 33	6,308	1 <u>116</u> 117	<u>0</u>	0 0 0 0 0 0	0 <u>0</u> 0	DIH <u>DIH</u> Total	PE CST	0	6,425	FDOT

			D 1 1 1 1 1 1 1 1 1 1 1 1 1 1 1 1 1 1 1									4.0					
FDOT			Project Description				Historic Cost		F	Project St	5-2018/ atus and 000's)				Estimated Future	Total	
Financial Management Number	Project Name or Designation	From	То	Length (Miles)	Work Description	2040 LRTP Reference	Prior to 2014/15 (\$000's)	2014/15	2015/16 2016	5/17 20	17/18	2018/19	Funding Sources	Project Phases	Cost After 2018/19 (\$000's)	Project Cost (\$000's)	Responsible Agency
4233561	SR 423/John Young Pkwy./Lee Rd.	SR 50	Wymore Rd.	5.45	Resurfacing	Tech. Rep. 2 page 33	3,933	48 48	<u>0</u>	<u>0</u> 0	<u>0</u> 0	<u>0</u> 0	<u>DIH</u> Total	CST	0	3,981	FDOT
4242171	SR 414/Maitland Blvd.	1-4	Maitland Ave.	1.39	Widen to 6 Lanes	Tech. Rep. 3 page 18	2,351	6 390 0 0 0 <u>0</u> 396	0 0 500 620 <u>0</u> 1,120	0 0 0 535 <u>0</u> 535	0 0 0 0 10,644 10,644	0 0 0 0 0 <u>0</u>	DIH DDR DS SU <u>SA</u> Total	PD&E PE PE ROW CST	0	15,046	FDOT
4246271	SR 436	SR 50	Orange/Seminole Co. Line	3.66	Lighting	Tech. Rep. 2 page 33	1,097	<u>5</u> 5	<u>0</u> 0	<u>0</u> 0	<u>0</u> 0	<u>0</u> 0	<u>DIH</u> Total	CST	0	1,102	Orange Co.
4248981	SR 551/Goldenrod Rd.	SR 552/Curry Ford Rd.	N of SR 408	1.94	Resurfacing	Tech. Rep. 2 page 33	4,025	39 58 <u>13</u> 110	0	0 0 <u>0</u> 0	0 0 <u>0</u> 0	0 0 <u>0</u> 0	DIH DIH <u>LF</u> Total	PE CST CST	0	4,135	FDOT
4248991	SR 424/Edgewater Dr.	S of Par St.	S of SR 434/Forest City Rd.	2.56	Resurfacing	Tech. Rep. 2 page 33	1,960	14 14	<u>0</u> 0	<u>0</u> 0	<u>0</u> 0	<u>0</u> 0	<u>DIH</u> Total	PE	0	1,974	FDOT
4272261	SR 530/US 192	Lake/Orange Co. Line	Orange/Osceola Co. Line	1.73	Resurfacing	Tech. Rep. 2 page 33	244	<u>8</u> 8	0	<u>0</u> 0	<u>0</u> 0	<u>0</u> 0	<u>DIH</u> Total	PE	0	252	FDOT
4272281	SR 500/US 441	34th St.	SR 50	3.12	Resurfacing	Tech. Rep. 2 page 33	7,275	211 <u>62</u> 273	0 <u>0</u> 0	0 <u>0</u> 0	0 <u>0</u> 0	0 <u>0</u> 0	DIH <u>DS</u> Total	CST CST	0	7,548	FDOT
4275641	SR 482/Sand Lake Rd.	over SR 435/Kirkman Rd.		0.04	Bridge Repair/Rehabilitation	Tech. Rep. 2 page 33	1	<u>5</u> 5	<u>0</u> 0	<u>0</u> 0	<u>0</u> 0	<u>0</u> 0	<u>DIH</u> Total	PE	0	6	FDOT
4288771	SR 482/Sand Lake Rd.	SR 527/Orange Ave.	W of SR 528	1.23	Resurfacing	Tech. Rep. 2 page 33	1,361	1 11 <u>1</u> 13	0 0 <u>0</u>	0 0 <u>0</u> 0	0 0 <u>0</u> 0	0 0 <u>0</u> 0	DIH DIH <u>DS</u> Total	PE CST CST	0	1,374	FDOT
4289331	SR 482/Sand Lake Rd.	at CSX Rail Line		0.10	Improve Railroad Crossing	Tech. Rep. 2 page 33	271	4 4	<u>0</u> 0	<u>0</u> 0	<u>0</u> 0	<u>0</u> 0	<u>DIH</u> Total	CST	0	275	FDOT
4289341	SR 15/Anderson St.	E of Mills Ave.	W of Hampton St.	0.47	Resurfacing	Tech. Rep. 2 page 33	478	6 13 <u>56</u> 7 5		0 0 <u>0</u> 0	0 0 <u>0</u> 0	0 0 <u>0</u> 0	DIH DIH <u>SA</u> Total	PE CST CST	0	553	FDOT
4294821	SR 551/Goldenrod Rd.	over Cranestrand Canal		0.01	Bridge Repair/Rehabilitation	Tech. Rep. 2 page 33	98	14 <u>3</u> 17	0 <u>0</u> 0	0 <u>0</u> 0	0 <u>0</u> 0	0 <u>0</u> 0	DIH <u>DIH</u> Total	PE CST	0	115	FDOT
4294951	Republic Dr.	over I-4		0.15	Replace Pedestrian Fence	Tech. Rep. 2 page 33	170	2 1 <u>60</u> 63	0 0 <u>0</u> 0	0 0 <u>0</u> 0	0 0 <u>0</u> 0	0 0 <u>0</u> 0	DIH BRRP <u>DIH</u> Total	PE CST CST	0	233	FDOT

FDOT			Project Description			_	Historic Cost		2014/15-201 Project Status a (\$000's)				Estimated Future	Total	
Financial Management Number	Project Name or Designation	From	То	Length (Miles)	Work Description	2040 LRTP Reference	Prior to 2014/15 (\$000's)	2014/15 2015/16	2016/17 2017/18	2018/19	Funding Sources	Project Phases	Cost After 2018/19 (\$000's)	Project Cost (\$000's)	Responsible Agency
4295701	SR 15/Conway Rd.	Hoffner Ave.	Michigan Ave.	2.27	Drainage Improvements	Tech. Rep. 2 page 33	504	61 0 61 0		0 0		CST	0	565	FDOT
4306652	SR 500/US 441	W of Willow St.	Lake/Orange Co. Line	3.87	Pave Shoulders	Tech. Rep. 2 page 33	586	3 0 51 0 54 0	0 0	0	DIH	PE CST	0	640	FDOT
4306691	US 17/92	S of SR 423/Lee Rd.	S of Lake Ave.	0.90	Rigid Pavement Rehab.	Tech. Rep. 2 page 33	290	25 0 1 0 1,456 0 71 0 1,553 0	0 0 0 0 0 0	0 0 0 0 0 0 0 0 0 0 0 0 0 0	DIH DDR <u>DIH</u>	PE PE CST CST	0	1,843	FDOT
4306711	SR 536	W of I-4	SR 535	2.03	Resurfacing	Tech. Rep. 2 page 33	212	10 0 3,403 0 80 0 3,493 0	0 0 0 0	0 0 0 0 0 0	DDR <u>DIH</u>	PE CST CST	0	3,705	FDOT
4306731	SR 50	Corner School Dr.	SR 520	3.60	Resurfacing Amendment 9/10/14	Tech. Rep. 2 page 33	294	9 0 5 0 3,909 0 151 0 4,074 0	0 0 0 0	0 0 0 0 0 0 0 0 0 0	DDR NHRE <u>SA</u>	PE CST CST CST	0	4,368	FDOT
4306732	SR 50	St. Anne St.	Orange/Brevard Co. Line	3.61	Resurfacing	Tech. Rep. 2 page 33	250	2 0 5 0 856 0 2,517 0 3,378 0	0 0 0 0 0 0	0 0 0 0 0 0 0 0 0 0	DS NHRE <u>SA</u>	PE CST CST CST	0	3,628	FDOT
4307571	SR 527/Orange Ave.	S of Annie St.	N of Annie St.	0.14	Resurfacing	Tech. Rep. 2 page 33	611	1 0 51 0 52 0	0 0	0 0 0 0		PE CST	0	663	FDOT
4309421	SR 50 & SR 520	Countywide		24.01	Signing/Pavement Markings	Tech. Rep. 2 page 33	575	5 5 0		-		PE	0	580	FDOT
4311631 SIS Project	SR 429/Wekiva Pkwy.	N of US 441	N of Ponkan Rd.	2.13	New Road Construction	Tech. Rep. 3 page 17	45	2 2 0		_		PE	TBD	TBD	FDOT
4311632 SIS Project	SR 429/Wekiva Pkwy.	N of Ponkan Rd.	N of Kelly Park Rd.	2.38	New Road Construction	Tech. Rep. 3 page 17	1	2 2 0		_		PE	TBD	TBD	FDOT
4311633 SIS Project	SR 429/Wekiva Pkwy.	N of Kelly Park Rd.	CR 535/Mt. Plymouth Rd.	2.96	New Road Construction	Tech. Rep. 3 page 17	1	2 2 0		0 0	<u>DIH</u> Total	PE	TBD	TBD	FDOT
4311634 SIS Project	SR 46/Wekiva Pkwy.	Lake/Orange Co. Line	System Interchange with SR 429	0.78	New Road Construction/ Realignment	Tech. Rep. 3 page 17	0	3 3 0		-		PE	TBD	TBD	CFX
4311635 SIS Project	SR 429/Wekiva Pkwy.	Morris Access Rd.	Lake/Orange Co. Line	0.70	New Road Construction	Tech. Rep. 3 page 17	6,833	22 0 50 0 72 0	0 0	0	PKED	DSB DSB	0	6,905	FDOT

FDOT			Project Description			_	Historic Cost				14/15-2018 ct Status ar (\$000's)				Estimated Future	Total	
Financial Management Number	Project Name or Designation	From	То	Length (Miles)	Work Description	2040 LRTP Reference	Prior to 2014/15 (\$000's)	2014/15	2015/16 20	016/17	2017/18	2018/19	Funding Sources	Project Phases	Cost After 2018/19 (\$000's)	Project Cost (\$000's)	Responsible Agency
4319891	Various State Roads			14.42	Drainage Improvements	Tech. Rep. 2 page 33	0	115 <u>2,482</u> 2,597	0 <u>0</u> 0	0 <u>0</u> 0	0 <u>0</u> 0	0 <u>0</u> 0	DIH <u>DS</u> Total	CST CST	0	2,597	FDOT
4324021	SR 500/US 441	S of Spring Blvd.	CR 437A/Central Ave.	3.89	Resurfacing	Tech. Rep. 2 page 33	90	110 0 <u>0</u> 110	0 11 <u>6,141</u> 6,152	0 0 <u>0</u> 0		0 0 <u>0</u>	DIH DS <u>SA</u> Total	PE CST CST	0	6,352	FDOT
4324022	SR 500/US 441	CR 437/Orange Ave.	N of Junction/Wesley Rd.	2.79	Resurfacing	Tech. Rep. 2 page 33	4	7 330 0 0 0 337	0 0 0 0 0	0 0 469 <u>4,549</u> 5,018	0	0 0 0 0 0	DIH DS DIH DS Total	PE PE CST CST	0	5,359	FDOT
4324071	SR 50	US 17/92	Shine Ave.	2.00	Resurfacing	Tech. Rep. 2 page 33	447	7 0 0 0 0 0	0 12 8 2,478 <u>262</u> 2,760	0 0 0 0 0 0	0 0 0 0 0 0	0 0 0 0 0 0	DIH NHRE DDR NHRE <u>SA</u> Total	PE RRU CST CST CST	0	3,214	FDOT
4324081	SR 423/Lee Rd.	1-4	US 17/92	1.20	Resurfacing	Tech. Rep. 2 page 33	257	5 0 <u>0</u> 5	0 1,556 <u>168</u> 1,724	0 0 <u>0</u> 0		0 0 <u>0</u> 0	DIH DDR <u>DIH</u> Total	PE CST CST	0	1,986	FDOT
4330651	SR 50	Dean Rd.	Old Cheney Hwy.	7.95	Lighting	Tech. Rep. 2 page 33	698	10 10	0	<u>0</u> 0	<u>0</u> 0	<u>0</u> 0		PE	0	708	FDOT
4332611	SR 520	over Outfall		0.01	Bridge Repair/Rehabilitation	Tech. Rep. 2 page 33	126	1 <u>8</u> 9	0 <u>0</u> 0	0 <u>0</u> 0	0 <u>0</u> 0	0 <u>0</u> 0	DIH <u>DIH</u> Total	PE CST	0	135	FDOT
4334231	SR 552/Curry Ford Rd.	E of SR 436	SR 551/Goldenrod Rd.	1.29	Resurfacing	Tech. Rep. 2 page 33	304	1 0 0 0 1	0 5 67 <u>1,313</u> 1,385	0 0 0 <u>0</u> 0	0 0 0 0 0	0 0 0 0 0	DIH DDR DIH DS Total	PE CST CST CST	0	1,690	FDOT
4335381	SR 50 Pile Jackets			0.07	Bridge Repair/Rehabilitation	Tech. Rep. 2 page 33	137	3 <u>3</u> 6	0 <u>0</u> 0	0 <u>0</u> 0		0 <u>0</u> 0	DIH <u>DIH</u> Total	PE CST	0	143	FDOT
4335951	SR 500/US 441	at SR 436		0.33	Lighting	Tech. Rep. 2 page 33	170	28 28	<u>0</u> 0	<u>0</u> 0	<u>0</u> 0	<u>0</u> 0	<u>DIH</u> Total	CST	0	198	FDOT

FDOT			Project Description			_	Historic Cost		2014/15-2018 Project Status aı (\$000's)				Estimated Future	Total	
Financial Management Number	Project Name or Designation	From	То	Length (Miles)	Work Description	2040 LRTP Reference	Prior to 2014/15 (\$000's)	2014/15 2015/16	2016/17 2017/18	2018/19	Funding Sources	Project Phases	Cost After 2018/19 (\$000's)	Project Cost (\$000's)	Responsible Agency
4336071	SR 50	over Econ River		1.08	Bridge Replacement	Tech. Rep. 2 page 33	1,133	10 0 13,858 0 150 0 <u>597</u> 0 14,615 0		0 0 0 0 0 0 0	DIH DS	PE DSB DSB DSB	0	15,748	FDOT
4337881	SR 426/Fairbanks Ave.	1-4	US 17/92	1.10	Underground Utilities	Tech. Rep. 2 page 33	553	7 00 11,154 00 296 00 11,457 0	0 0 0 0 0 0	0 0	DDR DS	PE RRU RRU	0	12,010	FDOT
4344191	SR 15/600/US 17/92	Railroad Bridge #750255			Bridge Repair/Rehabilitation	Tech. Rep. 2 page 33	115	1 0 856 0 47 0 904 0	0 0	0 0 0	BRRP <u>DIH</u>	PE CST CST	0	1,019	FDOT
4344241	SR 500/US 441	S of Taft Vineland Rd.	S of SR 528/Beachline Expy.	0.74	Safety/Access Management Amendment 11/12/14	Tech. Rep. 2 page 33	3	2 0 290 0 0 0 0 292 0	0 0 0 0 <u>1,083</u> <u>0</u>	0	HSP HSP	PE PE CST	0	1,378	FDOT
4344251	SR 436	N of SR 50	S of Old Cheney Hwy.	0.45	Safety/Access Management	Tech. Rep. 2 page 33	8	2 0 420 0 0 0 422 0	0 0 0 0 <u>865</u> <u>0</u>	0	HSP HSP	PE PE CST	0	1,295	FDOT
4344261	SR 482/Sand Lake Rd.	E of Golden Sky Ln.	E of Lake Gloria Blvd.	1.33	Safety/Access Management	Tech. Rep. 2 page 33	12	2 0 303 0 0 0 305 0	7	0	HSP HSP	PE PE CST	0	2,350	FDOT
4349501	SR 500/US 441	Rail Crossing #75929135			Railroad Signal Safety Project	Tech. Rep. 2 page 33	0	160 160 0		-		CST	0	160	FDOT
4349511	SR 423/Lee Rd.	at Florida Central Rail Line		0.02	Railroad Signal Safety Project	Tech. Rep. 2 page 33	0	379 379 0	0 0			CST	0	379	FDOT
4349521	N. Clarke Rd.	at Florida Central Rail Line		0.02	Railroad Signal Safety Project	Tech. Rep. 2 page 33	0	266 <u>0</u>	0 0	0	RHP Total	CST	0	266	FDOT
4350471	SR 426	Balfour Dr.	Old Howell Branch Rd.	2.23	Lighting	Tech. Rep. 2 page 33	0	236 236 0	0 0			CST	0	236	FDOT
4354021	US 17/92	Webster Ave.	Maitland Ave.	1.27	Bridge Repair/Rehab	Tech. Rep. 2 page 33	76	2 00 184 00 41 00 5 00 232 0		0 0 0 0 0 0 0 0	BRRP DIH DS	PE CST CST CST	0	308	FDOT
4354351	SR 500/US 441	at SR 423/John Young Pkwy.			Landscaping	Tech. Rep. 2 page 33	0	109 0 480 0 589 0	0 0	0	DS	CST CST	0	589	FDOT

FDOT	-		Project Description				Historic Cost			14/15-2018 ct Status ar (\$000's)				Estimated Future	Total	
Financial Management Number	Project Name or Designation	From	То	Length (Miles)	Work Description	2040 LRTP Reference	Prior to 2014/15 (\$000's)	2014/15	2015/16 2016/17	2017/18	2018/19	Funding Sources	Project Phases	Cost After 2018/19 (\$000's)	Project Cost (\$000's)	Responsible Agency
2396821	SR 500/US 192	Aeronautical Blvd.	Budinger/Columbia Ave.	3.97	Widen to 6 Lanes	Tech. Rep. 3 page 7	11,688	3 59 3 126 2,455 32,311 354 1,683 45 37,039	0 0 0 0 0 0 0 0 0 0 0 0 0 0 0 0 0 0 0		0 0 0 0 0 0 0 0	DIH DDR RED SA LF DDR DIH DS LF Total	PE ROW ROW ROW RRU CST CST CST	0	48,862	FDOT
2396831	SR 500/US 192	Eastern Ave.	CR 532/Nova Rd.	3.18	Widen to 6 Lanes	Tech. Rep. 3 page 7	5,503	2 884 17,219 170 0 16 18,291	0 0 0 0 0 0 0 0 0 0 0 0 0 0 0 0 0 0 0	0 0	0 0 0 0 0 0	DIH LF DDR DIH DS <u>LF</u> Total	ROW RRU CST CST CST CST	0	23,900	FDOT
2397141	SR 600/US 17/92	W of Poinciana Blvd.	CR 535/Ham Brown Rd.	2.22	Widen to 4 Lanes	Tech. Rep. 3 page 28	7,174	67 4 0 0 0 0 0 71	0 0 0 0 0 0 0 0 0 0 0 0 0 0 0 0 0 0 0	0 1,085 325 18,508	0 0 0	DIH DDR DDR LF DDR <u>DIH</u> Total	PD&E PE RRU RRU CST CST	0	27,315	FDOT
4084151	Right-of-Way Activities	Countywide			Advance Right-of-Way Acquisition	Tech. Rep. 2 page 33	1,252	30 18 <u>25</u> 73	0 (0	0 0	DIH BNIR <u>DIH</u> Total	PE ROW ROW	0	1,325	FDOT
4184032	John Young Pkwy.	Portage St.	SR 530/US 192	1.37	Widen to 6 Lanes	Tech. Rep. 3 page 28	6,893	1 278 123 1,478 2 2,062 6,920 156 0 37 11,057	0 0 0 0 0 0 0 0 0 0 0 0 0 0 0 0 0 0 0		0 0 0 0 0 0 0	DIH DDR DIH DS LFP LF DDR DIH DS LFF Total	PE ROW ROW ROW ROW RRU CST CST CST	0	17,998	FDOT

			Project Description				Historic				4/15-2018 t Status an				Estimated		
FDOT Financial Management Number	Project Name or Designation	From	То	Length (Miles)	Work Description	2040 LRTP Reference	Cost Prior to 2014/15 (\$000's)	2014/15	2015/16 2	2016/17	(\$000's) 2017/18	2018/19	Funding Sources	Project Phases	Future Cost After 2018/19 (\$000's)	Total Project Cost (\$000's)	Responsible Agency
4184033	John Young Pkwy.	Pleasant Hill Rd.	Portage St.	2.38	Widen to 6 Lanes	Tech. Rep. 3 page 18	5,664	2 24 11 0 0 397 434	0 0 0 20 10 <u>0</u> 30	0 0 0 1,280 20 <u>0</u> 1,300	0 0 0 1,250 8 <u>0</u> 1,258	0 0 0 575 6 <u>0</u> 581	ACSA DIH SA DDR DIH DDR Total	PE PE PE ROW ROW ENV	40,470	49,737	FDOT
4218121	SR 500/US 441	N of US 192	N or Carroll St.	1.50	Funding Action	Tech. Rep. 3 page 28	0	<u>0</u> 0	<u>0</u> 0	<u>97</u> 97	<u>0</u> 0	<u>0</u> 0	<u>LFP</u> Total	CST	0	97	FDOT
4218122	Proprtionate Share of DRI Funding				Funding Action	Tech. Rep. 3 page 28	0	<u>0</u> 0	<u>0</u> 0	2,796 2,796	<u>0</u> 0	<u>0</u> 0	<u>LFP</u> Total	CST	0	2,796	FDOT
4241351	SR 500/US 17/92/441	SR 500/US 192	S of Osceola Pkwy.	2.09	Project Development & Environment Study	Tech. Rep. 3 page 28	669	<u>4</u> 4	<u>0</u> 0	<u>0</u> 0	<u>0</u> 0	<u>0</u> 0	<u>DIH</u> Total	PD&E	0	673	FDOT
4244793	World Dr. Ramp	at US 192		0.05	Bridge Repair/Rehabilitation	Tech. Rep. 2 page 33	288	<u>24</u> 24	<u>0</u>	<u>0</u> 0	<u>0</u> 0	<u>0</u> 0	<u>DIH</u> Total	CST	0	312	FDOT/ Osceola Co.
4249061	SR 530/US 192	E of Bridge #920175	W of I-4	1.31	Resurfacing	Tech. Rep. 2 page 33	3,415	4 <u>97</u> 101	0 <u>0</u> 0	0 <u>0</u> 0	0 <u>0</u> 0	0 <u>0</u> 0	DIH <u>DIH</u> Total	PE CST	0	3,516	FDOT
4283282	Hoagland Blvd.	N of Shingle Creek	5th St.	1.50	Widen to 4 Lanes/ Realignment	Tech. Rep. 3 page 18	0	<u>0</u> 0	<u>11,771</u> 11, 771	<u>0</u> 0	<u>0</u> 0	<u>0</u> 0	<u>SA</u> Total	ROW	0	11,771	FDOT/ Osceola Co.
4283283	Hoagland Blvd.	US 17/92	N of Shingle Creek	1.50	Widen to 4 Lanes/ Realignment	Tech. Rep. 3 page 18	0	<u>0</u> 0	<u>5,888</u> 5,888	<u>0</u> 0	<u>0</u> 0	<u>0</u> 0	<u>SA</u> Total	ROW	0	5,888	FDOT/ Osceola Co.
4283284	Hoagland Blvd.	US 17/92	N of Shingle Creek	1.50	Widen to 4 Lanes/ Realignment	Tech. Rep. 3 page 18	0	0 <u>0</u> 0	0 <u>0</u> 0	0 <u>0</u> 0	3,951 <u>3,951</u> 7,902	0 <u>0</u> 0	LFP <u>TRIP</u> Total	CST CST	0	7,902	FDOT/ Osceola Co.
4283285	Hoagland Blvd.	N of Shingle Creek	5th St.	1.50	Widen to 4 Lanes/ Realignment	Tech. Rep. 3 page 18	0	0 <u>0</u> 0	0 <u>0</u> 0	0 <u>0</u> 0	5,738 <u>5,738</u> 11,476	0 <u>0</u> 0	CIGP <u>LF</u> Total	CST CST	0	11,476	FDOT/ Osceola Co.
4288671	SR 60	E of Hyatt Farms Rd.	W of Florida's Turnpike	19.84	Resurfacing	Tech. Rep. 2 page 33	7,246	1 183 371 64 <u>277</u> 896	0 0 0 0 0	0 0 0 0 0 0	0 0 0 0 0	0 0 0 0 0	DIH ACSA DIH NHRE <u>SA</u> Total	PE CST CST CST CST	0	8,142	FDOT
4303565	SR 60				Commercial Truck Weigh Station	Tech. Rep. 2 page 33	0	<u>592</u> 592	<u>0</u>	<u>0</u> 0	<u>0</u> 0	<u>0</u> 0	<u>DWS</u> Total	CST	0	592	FDOT
4321341	Osceola Pkwy. Extension				Project Development & Environment Study	Tech. Rep. 3 page 30	1,139	218 <u>2</u> 220	0 <u>0</u> 0	0 <u>0</u> 0	0 <u>0</u> 0	0 <u>0</u> 0	LF <u>PKYI</u> Total	PD&E PD&E	0	1,359	Osceola Co.

			Project Description	n			Historic		Project	1/15-2018 Status ar				Estimated		
FDOT Financial Management Number	Project Name or Designation	From	То	Length (Miles)	Work Description	2040 LRTP Reference	Cost Prior to 2014/15 (\$000's)	2014/15 2015/16		(\$000's) 2017/18	2018/19	Funding Sources	Project Phases	Future Cost After 2018/19 (\$000's)	Total Project Cost (\$000's)	Responsible Agency
4321342	Boggy Creek Rd.	at SR 417 Access Road			Project Development & Environment Study	Tech. Rep. 3 page 25	2,068	100 0 1 0 101 0	0 <u>0</u> 0	0 <u>0</u> 0	0 0 0	LF <u>PKYI</u> Total	PD&E PD&E	0	2,169	Osceola Co.
4332041	Carroll St.	E of John Young Pkwy.	Michigan Ave.	3.50	Widen to 4 & 6 Lanes	Tech. Rep. 3 page 25	901	4 0 2,250 0 5 0 0 0 0 0 0 4 2,255	0 0 0	0 0 0 6,728 <u>5</u> 6,733	0	LFP SA LFP <u>SA</u>	PD&E PE PE ROW ROW	21,824	31,717	Osceola Co.
4336931	Poinciana Pkwy./ Southport Connector	Florida's Turnpike	Pleasant Hill Rd.		Project Development & Environment Study	Tech. Rep. 3 page 30	3,445	12 12 0	<u>0</u>	<u>0</u> 0	0	ACSU Total	PD&E	0	3,457	Osceola Co.
4336932	Poinciana Pkwy.	CR 54	I-4 at SR 429		Project Development & Environment Study	Tech. Rep. 3 page 30	3,813	1 0 1 0	<u>0</u>	<u>0</u> 0	<u>0</u> 0	ACSU Total	PD&E	0	3,814	Osceola Co.
4354031	SR 600/US 17/92	over Blue Cypress/ Shingle Creek		0.10	Bridge Repair/Rehab	Tech. Rep. 2 page 33	0	2 0 0 0 0 0 0 0 0 0 0 0 0 0 0 0 0 0 0 0	0 <u>0</u>	0 0 0 0 0 0	0 0 0 0 0 0	DIH DS BRRP DIH <u>DS</u> Total	PE PE CST CST CST	0	652	FDOT

			Project Descriptio	n			Historic				14/15-2018 ct Status an				Estimated		
FDOT Financial Management Number	Project Name or Designation	From	То	Length (Miles)	Work Description	2040 LRTP Reference	Cost Prior to 2014/15 (\$000's)	2014/15	2015/16		(\$000's)		Funding Sources	Project Phases	Future Cost After 2018/19 (\$000's)	Total Project Cost (\$000's)	Responsible Agency
2401961	SR 15/600/US 17/92	Shepard Rd.	Lake Mary Blvd.	3.65	Widen to 6 Lanes	Tech. Rep. 3 page 18	7,034	2 54 35,854 565 328 7,217 44,020	0 0 0 0 0 0	0 0 0 0 0 135 135	0 0 0	0 0 0 0 0 0	DIH DIH DDR DI DIH <u>DS</u> Total	PE ROW CST CST CST	0	51,189	FDOT
2401962	SR 15/600/US 17/92	at Soldiers Creek PI.		0.10	Drainage Improvements	Tech. Rep. 2 page 33	7,000	1 1	<u>0</u> 0	<u>0</u> 0	<u>0</u> 0	<u>0</u> 0	<u>DIH</u> Total	CST	0	7,001	Seminole Co.
2402001	SR 46	Lake/Seminole Co. Line	1-4	4.94	Project Development & Environment Study	Tech. Rep. 3 page 29	1,876	<u>5</u> 5	0	<u>0</u> 0	<u>0</u>	<u>0</u> 0	<u>DIH</u> Total	PD&E	0	1,881	FDOT
2402002 SIS Project	SR 429/46/Wekiva Pkwy.	Wekiva River Rd.	Orange Blvd.	3.53	New Road Construction	Tech. Rep. 3 page 17	8,736	4 0 0 0 0 0 0 0 0 0 0 0 0 0 0 0 0 0 0 0	0 500 200 0 4,300 0 0 0 0 0 0	0 20,700 300 2,500 0 0 0 0 0 0 0 23,500	16,500 380 400 0 0 82,193 9,401 940 35,000 14,742 17,302 18,106	0 7,492 0 0 0 0 0 0	DIH DDR DIH DS PKED WKOC ACNP DDR DIH PKED SA STED WKOC Total	PE ROW ROW ROW ROW ROW CST CST CST CST CST CST CST	0	239,722	FDOT
2402003 SIS Project	SR 46/Wekiva Pkwy.	W of Center Rd.	1-4	1.88	Widen to 6 Lanes	Tech. Rep. 3 page 17	0	0 0 <u>0</u> 0	0 0 0 0	0 0 <u>0</u> 0	0	0 22,489 <u>249</u> 22,738	DDR ACNP <u>DIH</u> Total	PE CST CST	0	22,953	FDOT
2402004 SIS Project	SR 429/46/Wekiva Pkwy.	Orange Blvd.	W of I-4	2.64	New Road Construction	Tech. Rep. 3 page 17	418	0 4 0 50 20,000 12,680 0 75 0 0 0 0 0 32,809	0 0 0 200 0 8,000 0 840 0 0 0	0 0 300 100 0 0 20 1,100 0 0 0 0	0 245 30 0 0 20 2,325 0 0 0	0 245 11 0 0 34,013	DDR DIH DDR DIH GMR PKED WKOC PKED ACNP DIH PKED WKOC Total	PE PE ROW ROW ROW ROW ROW ROW BOW ROW BOW BOW BOW BOW BOW BOW BOW BOW BOW B	29,941	350,742	FDOT

			Project Description				Historic				14/15-2018 at Status ar				Estimated		
FDOT Financial Management Number	Project Name or Designation	From	То	Length (Miles)	Work Description	2040 LRTP Reference	Cost Prior to 2014/15 (\$000's)	2014/15	2015/16	2016/17	(\$000's)		Funding Sources	Project Phases	Future Cost After 2018/19 (\$000's)	Total Project Cost (\$000's)	Responsible Agency
2402162	SR 46	Mellonville Ave.	SR 415	2.64	Widen to 4 Lanes	Tech. Rep. 3 page 18	3,585	100 0 0 0 0	0 0 0 <u>0</u>	400 0 0 0 0 400	0	0 3,000 20,460 <u>111</u> 23,571	DDR DDR DDR <u>DIH</u> Total	PE RRU CST CST	0	27,656	FDOT
2402164	SR 46	SR 415	CR 426	4.57	Project Development & Environment Study	Tech. Rep. 3 page 18	742	<u>1</u> 1	<u>0</u> 0	<u>0</u> 0		<u>0</u> 0	<u>DIH</u> Total	PD&E	0	743	FDOT
2402165	SR 46 Detour Road	Mellonville Ave.	Brisson Ave.	0.75	Widen to 4 Lanes	Tech. Rep. 3 page 18	1,271	184 <u>358</u> 542	0 <u>0</u> 0	<u>0</u>		<u>0</u>	DIH <u>DS</u> Total	CST CST	0	1,813	
2402166	SR 46	Mellonville Ave.	SR 415	2.64	Surcharge Transfer/Detour Road/Advance Utility Relocation	Tech. Rep. 3 page 18	0	0 0 <u>0</u> 0	2,000 1,000 <u>4,893</u> 7,893	0 <u>0</u>	0	0 0 0	DDR SU <u>SU</u> Total	RRU RRU CST	0	7,893	FDOT
2402167	SR 46	SR 415	CR 426	7.39	Preliminary Engineering	Tech. Rep. 3 page 18	52	750 104 <u>100</u> 954	0 0 <u>0</u> 0	0 0 <u>0</u> 0	0	0 0 0	DDR DIH <u>DDR</u> Total	PE PE ENV	0	1,006	FDOT
2402333	SR 434	1-4	Rangeline Rd.	1.79	Widen to 6 Lanes	Tech. Rep. 3 page 8	45,463	6 4 10 <u>54</u> 74	0 0 0 <u>0</u> 0	0 0 0	0	0 0 0 0	DIH TRIP DIH <u>TRIP</u> Total	PE ROW CST CST	0	45,537	FDOT
4044181	SR 15/600/US 17/92	at SR 436		0.50	Flyover	Tech. Rep. 3 page 8	73,138	3 4 20 827 0 0 571 105 1,530	0 0 0 0 0 0 0 0	0 0 0 5 30 0	0 0 0 0 0 0	0 0 0 0 0 0 0 0	DIH DS SA SU DDR DS LF SA Total	ROW ROW ROW DSB DSB DSB DSB	0	74,731	FDOT
4044182	SR 15/600/US 17/92	at SR 436		0.65	Landscaping	Tech. Rep. 2 page 33	0	0 <u>0</u> 0	91 <u>693</u> 784			0 <u>0</u> 0	DIH <u>DS</u> Total	CST CST	0	784	FDOT
4073551	SR 415	SR 46	Seminole/Volusia Co. Line	0.90	Widen to 4 Lanes	Tech. Rep. 3 page 8	16,393	2 10 377 4 <u>0</u> 393	0 0 0 0 48 48	0 0 0 0 0 0	0 0 0 0 0	0 0 0 0 0	DIH DIH DDR DIH <u>DS</u> Total	PE ROW CST CST CST	0	16,834	FDOT

FDOT			Project Description				Historic Cost		Project St	5-2018/1 atus and 000's)				Estimated Future	Total	
Financial Management Number	Project Name or Designation	From	То	Length (Miles)	Work Description	2040 LRTP Reference	Prior to 2014/15 (\$000's)	2014/15 2015/1	6 2016/17 20	17/18	2018/19	Funding Sources	Project Phases	Cost After 2018/19 (\$000's)	Project Cost (\$000's)	Responsible Agency
4115201	SR 436 & CR 46A	over I-4		0.05	Bridge Repair/Rehabilitation	Tech. Rep. 2 page 33	117	2 <u>5</u> 25	<u>0</u> <u>0</u> <u>0</u>	<u>0</u> 0	<u>0</u> 0	<u>DIH</u> Total	CST	0	142	FDOT
4147791	SR 15/600/US 17/92	Orange/Seminole Co. Line	Lake-of-the-Woods Blvd.	1.04	Reconstruct from Rural to Urban	Tech. Rep. 2 page 33	23,951	<u>2</u> 2	0 0	<u>0</u> 0	<u>0</u> 0	<u>DIH</u> Total	PE	0	23,953	Seminole Co.
4150301	SR 434	Smith St.	Franklin St.	0.40	Preliminary Engineering	Tech. Rep. 3 page 18	1,524	<u>1</u>	0 0	<u>0</u> 0	<u>0</u> 0		PE	0	1,525	FDOT/ Seminole Co.
4150302	SR 434	Smith St.	Franklin St.	0.40	Widen to 4 Lanes	Tech. Rep. 3 page 18	8,368	100 1,886 1,0 89 24 <u>431</u>	0 0 0 0 0 384	0 0 0 0 0 0	0 0 0 0 0 0	DDR DIH LF ST10 TCSP TRIP Total	ROW ROW ROW ROW ROW		14,776	Oviedo
4150303	SR 426/CR 419	Pine Ave.	Avenue B	0.76	Widen to 4 Lanes Amendment 2/11/15	Tech. Rep. 3 page 18	838	1,302 1,898 400 4,8 0 0 0 3,600 4,8	0 0 0 0	0 0 0 0 0	0 0 4,793 <u>4,793</u> 9,586	TRIP	ROW ROW ROW CST CST		18,901	Oviedo
4150305	SR 434	Smith St.	Franklin St.	0.40	Widen to 4 Lanes	Tech. Rep. 3 page 18	0			0 0 <u>0</u> 0	0 0 <u>0</u> 0	DDR DIH <u>DS</u> Total	CST CST CST		3,753	Oviedo
4193691	SR 436	Willshire Blvd.	Lake Howell Rd.	1.17	Flyover at Red Bug Lake Rd.	Tech. Rep. 3 page 8	51,717	<u>2</u> 2	0 0	<u>0</u> 0	<u>0</u> 0		CST	0	51,719	FDOT/ Seminole Co.
4196791	CR 426	Division St.	SR 46	7.83	Pave Shoulders	Tech. Rep. 2 page 33	4,399	3 3	0 0	<u>0</u> 0	<u>0</u> 0		CST	0	4,402	Seminole Co.
4207521	Wekiva Pkwy., SR 434, SR436, US 17/92, SR 414, & SR 415 Corridors	Countywide			Advance Right-of-Way Acquisition	Tech. Rep. 2 page 33	16,480	1,721 38 12 <u>75</u> 1,846	0 0 0 0 0 0 0 0 0 0	0 0 0 <u>0</u> 0	0 0 0 <u>0</u> 0	BNIR DDR DIH <u>SA</u> Total	ROW ROW ROW	0	18,326	FDOT
4220151	SR 419/434	W of Jetta Pt.	N of Mitchell Hammock Rd.	3.72	Resurfacing	Tech. Rep. 2 page 33	4,020	1 15 45 <u>57</u> 118	0 0 0 0 0 0 0 0 0 0	0 0 0 <u>0</u> 0	0 0 0 <u>0</u> 0	DIH LF DDR <u>DIH</u> Total	PE RRU CST CST	0	4,138	FDOT
4220481	SR 436	Orange/Seminole Co. Line	Lake Howell Rd.	2.10	Drainage Improvements	Tech. Rep. 2 page 33	639	1 <u>45</u> 46	0 0 0 0 0 0	0 <u>0</u> 0	0 <u>0</u> 0	DIH <u>DIH</u> Total	PE CST	0	685	FDOT

- FDOT			Project Description				Historic			14/15-2018 ct Status ar				Estimated		
FDOT Financial Management Number	Project Name or Designation	From	То	Length (Miles)	Work Description	2040 LRTP Reference	Cost Prior to 2014/15 (\$000's)	2014/15	2015/16 2016/17	(\$000's) 2017/18	2018/19	Funding Sources	Project Phases	Future Cost After 2018/19 (\$000's)	Total Project Cost (\$000's)	Responsible Agency
4227081	SR 46	W of Mills Creek Bridge	SR 15/600/US 17/92	0.45	Resurfacing	Tech. Rep. 2 page 33	315	<u>4</u> 4	0 0	0	<u>0</u> 0	<u>DIH</u> Total	CST	0	319	FDOT
4235131	SR 434	at Little Wekiva River Outfall			Drainage Improvements	Tech. Rep. 2 page 33	1,400	2 <u>2</u> 4	0 0 0 0	٦	0 <u>0</u> 0	DIH <u>DIH</u> Total	PE CST	0	1,404	FDOT
4249001	SR 15/600/US 17/92	Shepard Rd.	Lake Mary Blvd.	3.49	Resurfacing	Tech. Rep. 2 page 33	2,636	<u>52</u> 52	0 0	0	<u>0</u> 0	<u>DIH</u> Total	CST	0	2,688	FDOT
4249011	SR 436	Avery Ln.	Lake Harriet Dr.	1.43	Resurfacing	Tech. Rep. 2 page 33	1,635	<u>8</u> 8	0 0 0	-	<u>0</u> 0	<u>DIH</u> Total	PE	0	1,643	FDOT
4272591	SR 426	Pine Ave.	SR 434/Central Ave.	0.77	Resurfacing	Tech. Rep. 2 page 33	2,304	2 13 15 1 12 23 <u>1</u> 67	0 0 0 0 0 0 0 0 0 0 0 0 0 0 0 0 0 0 0	0 0 0 0 0 0	0 0 0 0 0 0	DIH DDR DIH LF ACSA DIH <u>LF</u> Total	PE ROW ROW RRU CST CST CST	0	2,371	FDOT
4274171	SR 15/600/US 17/92	Lake Mary Blvd.	Airport Blvd.	0.96	Lighting	Tech. Rep. 2 page 33	1,225	3 <u>34</u> 37			0 <u>0</u> 0	DIH <u>DIH</u> Total	PE CST	0	1,262	FDOT/Sanford
4275651	SR 15/600/US 17/92	Bridge #770002		0.01	Bridge Repair/Rehabilitation	Tech. Rep. 2 page 33	112	2 <u>18</u> 20	0 0 0 0	0	0 <u>0</u> 0	DIH <u>DIH</u> Total	PE CST	0	132	FDOT
4306751	SR 419/434	SR 419	Tuskawilla Rd.	2.21	Resurfacing	Tech. Rep. 2 page 33	271	9 2,653 91 <u>10</u> 2,763	0 0 0 0 0 0 0 0 0 0 0 0 0 0 0 0 0 0 0	0 0	0 0 0 0 0	DIH DDR DIH <u>DS</u> Total	PE CST CST ENV	0	3,034	FDOT

MetroPlan Orlando Transportation Improvement Program Florida's Turnpike Enterprise (FTE) Projects Orange County

			Project Description				Historic				14/15-2018 ct Status ar				Estimated		
FDOT Financial Management Number	Project Name or Designation	From	То	Length (Miles)	Work Description	2040 LRTP Reference	Cost Prior to 2014/15 (\$000's)	2014/15	2015/16	2016/17	(\$000's) 2017/18	2018/19	Funding Sources	-	Future Cost After 2018/19 (\$000's)	Total Project Cost (\$000's)	Responsible Agency
2430171 SIS Project	Florida's Turnpike	at SR 417		2.69	New Interchange	Tech. Rep. 3 page 30	8,670	713 1,400 3,013 18,027 <u>1,400</u> 24,553	0 0 0 1,600 <u>0</u> 1,600	0 0 0 0 0 0	0 0 0	0 0 0 0 0 0	PKYI PKYI DI PKYI <u>PKYI</u> Total	PE RRU CST CST ENV	0	34,823	FTE
4060903 SIS Project	SR 528/Beachline Expy.	Milepost 5.65	Milepost 6.83	3.70	Landscaping	Tech. Rep. 2 page 33	165	<u>1</u> 1	<u>0</u> 0	<u>0</u>		<u>0</u> 0	<u>PKYI</u> Total	CST	0	166	FTE
4060905 SIS Project	SR 528/Beachline Expy.	I-4	Florida's Turnpike	4.20	Widen to 6 Lanes	Tech. Rep. 3 page 30	5,202	428 <u>94,483</u> 94,911	0 <u>0</u> 0	<u>690</u>	<u>0</u>	<u>0</u>	PKYI <u>PKYI</u> Total	PE CST	0	100,803	FTE
4061462 SIS Project	Florida's Turnpike	SR 50	Beulah Rd.	5.32	Signing/Pavement Markings	Tech. Rep. 2 page 33	201	<u>1</u> 1	<u>0</u> 0			<u>0</u> 0	<u>PKYI</u> Total	CST	0	202	FTE
4061481 SIS Project	Florida's Turnpike	N of Gotha Rd.	1-4	5.50	Widen to 8 Lanes	Completed before 2010	126,766	<u>1</u> 1	<u>0</u> 0			<u>0</u> 0	<u>PKYI</u> Total	CST	0	126,767	FTE
4114061 SIS Project	Florida's Turnpike	Orange/Osceola Co. Line	SR 528/Beachline Expy.	5.77	Widen to 6 Lanes	Tech. Rep. 3 page 30	5,227	2,008 0 1 <u>800</u> 2,809	0 750 0 <u>0</u> 750	0 0 <u>0</u>	0 0 0	0 0 6 <u>0</u> 6	PKYI PKYI PKYI <u>PKYI</u> Total	PE RRU CST ENV	77,538	86,330	FTE
4138081 SIS Project	Florida's Turnpike	at Taft-Vineland Rd.		0.51	Bridge Repair/Rehab	Tech. Rep. 2 page 33	0	<u>0</u> 0	<u>0</u> 0	_			<u>PKYI</u> Total	CST	0	1,000	FTE
4193271 SIS Project	Florida's Turnpike	Countywide		24.91	Canal Protection/Guardrail	Tech. Rep. 2 page 33	11	98 <u>0</u> 98	0 <u>1,901</u> 1,901	_	<u>0</u>	0 <u>0</u> 0	PKYI <u>PKBD</u> Total	PE CST	0	2,010	FTE
4223302 SIS Project	SR 528/Beachline Expy.	Milepost 4.30 Milepost 6.80	Milepost 5.60 Milepost 8.10	2.80	Signing/Pavement Markings	Tech. Rep. 2 page 33	84	10 10	<u>0</u> 0	0	0	_	<u>PKYI</u> Total	CST	0	94	FTE
4224183 SIS Project	Turkey Lake Service Plaza Reconstruction			0.57	Miscellaneous Construction	Tech. Rep. 2 page 33	6,376	2 1 <u>6</u> 9	0 0 <u>0</u> 0	0 0 0 0	0 0	0 0 <u>0</u> 0	PKYI PKYI <u>PKYI</u> Total	PD&E PE ENV	0	6,385	FTE
4232031 SIS Project	SR 417/Southern Connector	Milepost 2.91	Milepost 4.76	1.85	Resurfacing	Tech. Rep. 2 page 33	1,609	<u>2</u> 2	<u>0</u> 0	_		<u>0</u> 0	<u>PKYI</u> Total	CST	0	1,611	FTE
4232032 SIS Project	SR 417/Southern Connector	Milepost 4.00	Milepost 6.20	1.80	Signing/Pavement Markings	Tech. Rep. 2 page 33	29	3 3	<u>0</u> 0	<u>0</u> 0		<u>0</u> 0	<u>PKYI</u> Total	CST	0	32	FTE
4232033 SIS Project	SR 417/Southern Connector	Milepost 4.00	Milepost 6.20	1.80	Guardrail Improvements	Tech. Rep. 2 page 33	119	<u>6</u>	<u>0</u> 0	<u>0</u> 0		<u>0</u> 0	<u>PKYI</u> Total	CST	0	125	FTE

MetroPlan Orlando Transportation Improvement Program <u>Florida's Turnpike Enterprise (FTE) Projects</u> Orange County

FDOT			Project Description			_	Historic Cost		2014/15-201 Project Status a (\$000's)	and Cost			Estimated Future	Total	
Financial Management Number	Project Name or Designation	From	То	Length (Miles)	Work Description	2040 LRTP Reference	Prior to 2014/15 (\$000's)	2014/15 2015/16		3 2018/19	Funding Sources	Project Phases	Cost After 2018/19 (\$000's)	Project Cost (\$000's)	Responsible Agency
4290184 SIS Project	Florida's Turnpike	Orange/Osceola Co. Line	SR 528/Beachline Expy.	5.55	Resurfacing	Tech. Rep. 2 page 33	10	1 0 1 0 3,581 0 3,583 0	0 0 0 0	0 0 0 0 0 0	PKYR PKYI <u>PKYR</u> Total	PE CST CST	0	3,593	FTE
4290185 SIS Project	Florida's Turnpike	Orange/Osceola Co. Line	SR 528/Beachline Expy.	5.55	Signing/Pavement Markings	Tech. Rep. 2 page 33	0	0 0 0		<u>0</u> <u>0</u> 0	PKYR Total	CST	0	204	FTE
4290186 SIS Project	Florida's Turnpike	Orange/Osceola Co. Line	SR 528/Beachline Expy.	5.55	Guardrail Improvements	Tech. Rep. 2 page 33	0	0 1 2 239 2 240	<u>0</u>	0 0 0 0	<u>PKYI</u>	PE CST	0	242	FTE
4293261 SIS Project	Florida's Turnpike	at Orlando South Interchange		0.70	Ramp Improvement	Tech. Rep. 2 page 33	2,265	2 0 1 0 4 0 7 0	0 0 0	0 0 0 0 0 0	PKYI PKYI <u>PKYI</u> Total	PD&E PE CST	0	2,272	FTE
4293262 SIS Project	Florida's Turnpike	at Orlando South Interchange		0.70	Signing/Pavement Markings	Tech. Rep. 2 page 33	0	12 12 0		<u>0</u>	PKYI Total	CST	0	12	FTE
4293311 SIS Project	Florida's Turnpike	at I-4 northbound exit ramp		0.60	Ramp Widening	Tech. Rep. 2 page 33	20,020	6 0 211 0 217 0	<u>0</u>	0 0 0 0	PKYI <u>PKYI</u> Total	PE DSB	0	20,237	FTE
4293312 SIS Project	Florida's Turnpike	at I-4 northbound exit ramp			Signing/Pavement Markings	Tech. Rep. 2 page 33	0	49 49 0		<u>0</u>		CST	0	49	FTE
4293321 SIS Project	Florida's Turnpike	at I-4 southbound exit ramp			Improve Interchange	Tech. Rep. 2 page 33	4,063	1 0 7 0 8 0	<u>0</u>	0 0 0 0	<u>PKYI</u>	PE DSB	0	4,071	FTE
4293322 SIS Project	Florida's Turnpike	at I-4 southbound exit ramp			Signing/Pavement Markings	Tech. Rep. 2 page 33	0	10 10 0		<u>0</u>	PKYI Total	CST	0	10	FTE
4293323 SIS Project	Florida's Turnpike	at I-4 southbound exit ramp			Landscaping	Tech. Rep. 2 page 33	1	150 0 0 1,583 150 1,583	0	0 0 0 0	<u>PKYI</u>	PE CST	0	1,734	FTE
4299852 SIS Project	Florida's Turnpike	at Turkey Lake Service Plaza		0.57	Install Fencing & Additional Solar Panels	Tech. Rep. 2 page 33	30	1 0 1 0		<u>0</u> <u>0</u> <u>0</u>		CST	0	31	FTE
4299853 SIS Project	Florida's Turnpike	at Turkey Lake Service Plaza		0.57	Greenspace at Solar Array Project	Tech. Rep. 2 page 33	19	92 92 0	_	0 0		CST	0	111	FTE
4336351 SIS Project	SR 528 Eastbound	at John Young Pkwy.		0.80	Signing/Pavement Markings	Tech. Rep. 2 page 33	387	1 0 1 0		<u>0</u> <u>0</u> 0		PE	0	388	FTE
4336631 SIS Project	Florida's Turnpike	at Sand Lake Rd.			New Interchange Amendment 3/11/15	Tech. Rep. 2 page 13	0	1,600 1,600 0		<u>0</u> <u>0</u> 0	PKYI Total	PE	TBD	TBD	FTE
4339151 SIS Project	Florida's Turnpike	at SR 50 & SR 429		1.10	Landscaping	Tech. Rep. 2 page 33	2,169	1,719 <u>0</u> 1,719 0	0 0	<u>0</u> <u>0</u> <u>0</u>	<u>PKYI</u> Total	CST	0	3,888	FTE

MetroPlan Orlando Transportation Improvement Program <u>Florida's Turnpike Enterprise (FTE) Projects</u> Orange County

			Project Description				Historic		P	2014/1 roject St					Estimated		
FDOT Financial							Cost Prior to			(\$0)00's)				Future Cost After	Total Project	
Management Number	Project Name or Designation	From	То	Length (Miles)	Work Description	2040 LRTP Reference	2014/15 (\$000's)	2014/15	2015/16 2016	o/17 20	17/18		Funding Sources	Project Phases	2018/19 (\$000's)	Cost (\$000's)	Responsible Agency
4355031 SIS Project	Florida's Turnpike	at SR 528/Beachline Expy.		0.60	Landscaping	Tech. Rep. 2 page 33	13	<u>0</u> 0	<u>1,577</u> 1,577	<u>0</u> 0	<u>0</u> 0	<u>0</u> 0	<u>PKYI</u> Total	CST	0	1,590	FTE
4357841 SIS Project	Florida's Turnpike	SR 50	Orange/Lake Co. Line	1.16	Widen to 6 Lanes	Tech. Rep. 3 page 30	0	2 <u>1</u> 3	0 <u>0</u> 0	0 <u>0</u> 0	0 <u>0</u> 0	0 <u>0</u> 0	PKYI <u>PKYI</u> Total	PD&E PE	TBD	TBD	FTE
4358531 SIS Project	Florida's Turnpike	at Boggy Creek Rd. Toll Plaza			Lighting	Tech. Rep. 2 page 33	135	24 24	<u>0</u> 0	<u>0</u> 0	<u>0</u> 0	<u>0</u> 0	<u>PKYI</u> Total	CST	0	159	FTE

III-22 MetroPlan Orlando Transportation Improvement Program Florida's Turnpike Enterprise (FTE) Projects Osceola County

FDOT			Project Description				Historic Cost			14/15-2018/19 ct Status and ((\$000's)				Estimated Future	Total	
Financial Management Number	Project Name or Designation	From	То	Length (Miles)	Work Description	2040 LRTP Reference	Prior to 2014/15 (\$000's)	2014/15	2015/16 2016/17	2017/18 2	2018/19	Funding Sources	Project Phases	Cost After 2018/19 (\$000's)	Project Cost (\$000's)	Responsible Agency
4034972 SIS Project	SR 429/Western Expy.	I-4	Sand Hill Rd.	1.87	New 4-Lane Expressway	Completed before 2010	93,122	1,500 1,500	<u>0</u> 0	<u>0</u> 0	<u>0</u> 0	<u>PKYI</u> Total	Payback	0	94,622	FTE
4114064 SIS Project	Florida's Turnpike	S of Osceola Pkwy.	Orange/Osceola Co. Line	0.76	Widen to 6 Lanes	Tech. Rep. 3 page 30	270	2,000 <u>2</u> 2,002	0 0 0 0 0 0	0 <u>0</u> 0	0 <u>6</u> 6	PKYI <u>PKYI</u> Total	PE CST	3,972	6,250	FTE
4224184	Canoe Creek Service Plaza Reconstruction			0.56	Miscellaneous Construction	Tech. Rep. 2 page 33	8,520	2 9 <u>1</u> 12	0 0 0 0 0 0 0 0	0 0 <u>0</u> 0	0 0 <u>0</u> 0	PKYI PKYI <u>PKYI</u> Total	PD&E ENV DSB	0	8,532	FTE
4232021 SIS Project	SR 417/Southern Connector Extension	Milepost 0.00	Milepost 2.91	2.91	Resurfacing	Tech. Rep. 2 page 33	5,139	<u>1</u> 1	0 0 0	<u>0</u> 0	<u>0</u> 0	PKYI Total	PE	0	5,140	FTE
4232022 SIS Project	SR 417/Southern Connector Extension	Milepost 0.00	Milepost 2.91	2.91	Signing/Pavement Markings	Tech. Rep. 2 page 33	142	<u>5</u> 5	<u>0</u> 0		<u>0</u> 0	<u>PKYR</u> Total	CST	0	147	FTE
4232023 SIS Project	SR 417/Southern Connector Extension	Milepost 0.00	Milepost 2.91	2.91	Guardrail Improvements	Tech. Rep. 2 page 33	528	<u>7</u> 7	0 0 0	<u>0</u> 0	<u>0</u> 0	<u>PKYI</u> Total	CST	0	535	FTE
4289711 SIS Project	SR 417/Southern Connector Extension			1.40	Bridge Painting	Tech. Rep. 2 page 33	6	0 0 0	0 186 0 0 0 0 0 186	17 <u>750</u>	0 0 <u>0</u> 0	PKYR PKYI <u>PKYR</u> Total	PE CST CST	0	959	FTE
4293521 SIS Project	Florida's Turnpike	at Milepost 205.0		0.71	Heavy Truck Turn Around	Tech. Rep. 2 page 33	1,403	1 <u>1</u> 2	0 0 0 0 0 0	0 <u>0</u> 0	0 <u>0</u> 0	PKYI <u>PKYI</u> Total	PE CST	0	1,405	FTE
4328261 SIS Project	Florida's Turnpike	Milepost 216.0	Milepost 227.1	10.26	Resurfacing	Tech. Rep. 2 page 33	84	1,148 <u>0</u> 1,148	<u>10,761</u> <u>0</u>	<u>0</u>	0 <u>0</u> 0	PKYR <u>PKYR</u> Total	PE CST	0	11,993	FTE
4328262 SIS Project	Florida's Turnpike	Milepost 216.0	Milepost 227.1	10.26	Signing/Pavement Markings	Tech. Rep. 2 page 33	0	<u>0</u> 0	0 288 0 288	<u>0</u> 0	<u>0</u> 0	PKYR Total	CST	0	288	FTE
4328263 SIS Project	Florida's Turnpike	Milepost 216.0	Milepost 227.1	10.26	Guardrail Improvements	Tech. Rep. 2 page 33	115	1 <u>0</u> 1	0 0 3,506 0 3,506 0	<u>0</u>	0 <u>0</u> 0	PKYI <u>PKYI</u> Total	PE CST	0	3,622	FTE
4328271 SIS Project	Florida's Turnpike	Milepost 239.3	Milepost 249.3	10.00	Resurfacing	Tech. Rep. 2 page 33	70	1,231 <u>0</u> 1,231	0 0 13,291 0 13,291 0	<u>0</u>	0 <u>0</u> 0	PKYR <u>PKYR</u> Total	PE CST	0	14,592	FTE
4328272 SIS Project	Florida's Turnpike	Milepost 239.3	Milepost 249.3	10.00	Signing/Pavement Markings	Tech. Rep. 2 page 33	0	<u>0</u> 0	0 0 348		<u>0</u> 0	PKYR Total	CST	0	348	FTE
4328273 SIS Project	Florida's Turnpike	Milepost 239.3	Milepost 249.3	10.00	Guardrail Improvements	Tech. Rep. 2 page 33	175	1 <u>0</u> 1	0 0 1,450 0 1,450 0	0 <u>0</u> 0	0 <u>0</u> 0	PKYI <u>PKYI</u> Total	PE CST	0	1,626	FTE
4328851 SIS Project	Florida's Turnpike	at Three Lakes Toll Plaza		0.10	Dedicated Toll Lane Conversion	Tech. Rep. 2 page 33	149	<u>1</u> 1	<u>0</u> 0	<u>0</u> 0	<u>0</u> 0	<u>PKYI</u> Total	CST	0	150	FTE

MetroPlan Orlando Transportation Improvement Program Florida's Turnpike Enterprise (FTE) Projects Osceola County

			Project Description	1			Historic				14/15-2018 ct Status an				Estimated		
FDOT Financial Management Number	Project Name or Designation	From	То	Length (Miles)	Work Description	2040 LRTP Reference	Cost Prior to 2014/15 (\$000's)	2014/15	2015/16	2016/17	(\$000's)	2018/19	Funding Sources	Project Phases	Future Cost After 2018/19 (\$000's)	Total Project Cost (\$000's)	Responsible Agency
4339152 SIS Project	Florida's Turnpike	at Kissimmee-St. Cloud North Interchange		0.30	Landscaping	Tech. Rep. 2 page 33	661	99	<u>0</u> 0	<u>0</u>	<u>0</u> 0	<u>0</u> 0	<u>PKYI</u> Total	CST	0	670	FTE
4339361 SIS Project	SR 429	at I-4		1.00	Landscaping	Tech. Rep. 2 page 33	129	1 <u>0</u> 1	0 <u>750</u> 750	0 <u>0</u> 0	0 <u>0</u> 0	0 <u>0</u> 0	PKYI <u>PKYI</u> Total	PE CST	25	905	FTE
4339362 SIS Project	SR 417	at I-4		1.00	Landscaping	Tech. Rep. 2 page 33	93	2 2 4	0 <u>0</u> 0	0 <u>0</u> 0	0 <u>0</u> 0	0 <u>0</u> 0	PKYI <u>PKYI</u> Total	PE CST	250	347	FTE
4351691 SIS Project	Florida's Turnpike	Milepost 207.0	Milepost 208.5	1.50	Resurfacing	Tech. Rep. 2 page 33	0	1 <u>0</u> 1	858 <u>0</u> 858	0 <u>9,933</u> 9,933	0 <u>232</u> 232	0 <u>0</u> 0	PKYR <u>PKYR</u> Total	PE CST	0	11,024	FTE
4351692 SIS Project	Florida's Turnpike	Milepost 207.0	Milepost 208.5	1.50	Signing/Pavement Markings	Tech. Rep. 2 page 33	0	<u>0</u> 0	<u>0</u> 0	<u>0</u> 0	312 312	<u>0</u> 0	PKYR Total	CST	0	312	FTE
4351693 SIS Project	Florida's Turnpike	Milepost 207.0	Milepost 208.5	1.50	Guardrail Improvements	Tech. Rep. 2 page 33	0	55 <u>0</u> 55	0 <u>0</u> 0	0 <u>164</u> 164	0 <u>0</u> 0	0 <u>0</u> 0	PKYI <u>PKYI</u> Total	PE CST	0	219	FTE
4356231 SIS Project	Florida's Turnpike	Milepost 208.0	Milepost 242.0		Install Roadside Weather Information System	Tech. Rep. 2 page 33	430	67 67		<u>0</u> 0	<u>0</u> 0	0	<u>PKYI</u> Total	CST	0	497	FTE
4357731 SIS Project	Florida's Turnpike	at Yeehaw Junction Toll Plaza		0.31	SunPass Dedicated Lane Conversion	Tech. Rep. 2 page 33	0	1 <u>272</u> 273	0 <u>0</u> 0	0 <u>0</u> 0	0 <u>0</u> 0	0 <u>0</u> 0	PKYI <u>PKYI</u> Total	PE CST	0	273	FTE
4361941 SIS Project	Florida's Turnpike	US 192/441	Osceola Pkwy.	6.06	Widen to 6 Lanes	Tech. Rep. 3 page 30	0	<u>2</u> 2	<u>0</u> 0	0	<u>0</u> 0	0	PKYI Total	PE	TBD	TBD	FTE

MetroPlan Orlando Transportation Improvement Program Florida's Turnpike Enterprise (FTE) Projects Seminole County

FDOT			Project Description	ı		_	Historic Cost			Project	4/15-2018 Status ar (\$000's)				Estimated Future	Total	
Financial Management Number	Project Name or Designation	From	То	Length (Miles)	Work Description	2040 LRTP Reference	Prior to 2014/15 (\$000's)	2014/15	2015/16	2016/17	2017/18	2018/19	Funding Sources	Project Phases	Cost After 2018/19 (\$000's)	Project Cost (\$000's)	Responsible Agency
2402592 SIS Project	SR 417	E of Old Lake Mary Rd.	2,157' E of Rinehart Rd.	2.66	New 4-Lane Expressway	Completed before 2010	31,495	2,482 2,482	2,482 2,482	2,482 2,482	2,482 2,482	2,482 2,482	<u>PKYI</u> Total	Payback	14,890	58,795	FTE
4136692 SIS Project	SR 417	Milepost 37.7	Milepost 46.3	6.90	Thermoplastic for Resurfacing	Tech. Rep. 2 page 33	172	<u>2</u> 2	<u>0</u> 0		<u>0</u> 0	_	<u>PKYR</u> Total	CST	0	174	FTE
4175451 SIS Project	SR 417	Orange/Seminole Co. Line	SR 434	6.40	Widen to 6 Lanes	Tech. Rep. 3 page 30	5,834	3,502 3,502	<u>0</u> 0		<u>0</u> 0	<u>0</u> 0	<u>PKYI</u> Total	PE	88,795	98,131	FTE
4175457 SIS Project	SR 417	at Lake Jesup Toll Plaza			Signing/Pavement Markings	Tech. Rep. 2 page 33	55	<u>2</u> 2	<u>0</u> 0		<u>0</u> 0		<u>PKYI</u> Total	CST	0	57	FTE
4175458 SIS Project	SR 417	at Lake Jesup Toll Plaza		0.10	Drainage/Retention Pond Repair	Tech. Rep. 2 page 33	99	3 3	0		0	<u> </u>	PKYR Total	CST	0	102	FTE
4195674 SIS Project	SR 417				Signing/Pavement Markings	Tech. Rep. 2 page 33	60	4 4	<u>0</u> 0	_	<u>0</u> 0	<u> </u>	<u>PKYI</u> Total	CST	0	64	FTE
4276901 SIS Project	SR 417	at Aloma Ave.		0.16	Interchange Improvement	Tech. Rep. 2 page 33	1,966	2 1 <u>15</u> 18	0 0 <u>0</u> 0	0 <u>0</u>	0 0 <u>0</u> 0	0 0 <u>0</u> 0	PKYI PKYI <u>PKYI</u> Total	PD&E PE CST	0	1,984	FTE
4276902 SIS Project	SR 417	at Aloma Ave.			Signing/Pavement Markings	Tech. Rep. 2 page 33	0	<u>57</u> 57	<u>0</u> 0	<u>0</u> 0	<u>0</u> 0	<u>0</u> 0	<u>PKYI</u> Total	CST	0	57	FTE
4290231 SIS Project	SR 417	US 17/92	1-4	5.34	Resurfacing	Tech. Rep. 2 page 33	6,711	1 8 <u>76</u> 85	0 0 <u>0</u> 0	0 <u>0</u>	0 0 <u>0</u> 0	0 0 <u>0</u> 0	PKYI PKYI <u>PKYR</u> Total	PE CST CST	0	6,796	FTE
4290232 SIS Project	SR 417	US 17/92	I-4	5.34	Signing/Pavement Markings	Tech. Rep. 2 page 33	0	1 <u>316</u> 317	0 <u>0</u> 0	0 <u>0</u> 0	0 <u>0</u> 0	0 <u>0</u> 0	PKYR <u>PKYR</u> Total	PE CST	0	317	FTE
4290233 SIS Project	SR 417	US 17/92	1-4	5.34	Guardrail Improvements	Tech. Rep. 2 page 33	1,705	68 68	0	_	0	_	<u>PKYI</u> Total	CST	0	1,773	FTE
4293351 SIS Project	SR 417	Orange/Seminole Co. Line	Aloma Ave.	0.69	Widen to 6 Lanes	Tech. Rep. 3 page 30	0	<u>0</u> 0	<u>0</u> 0	. <u>∸</u> .	<u>0</u> 0		<u>PKYI</u> Total	PE	0	250	FTE
4339363 SIS Project	SR 417	at I-4		1.95	Landscaping	Tech. Rep. 2 page 33	77	1 <u>566</u> 567	0 <u>0</u> 0	<u>0</u>	0 <u>0</u> 0	0 <u>0</u> 0	PKYI <u>PKYI</u> Total	PE CST	0	644	FTE

March 2015

MetroPlan Orlando Transportation Improvement Program Management & Operations Projects Orange County

FDOT	_		Project Description				Historic				4/15-2018/ t Status and				Estimated	Total	
Financial Management Number	Project Name or Designation	From	То	Length (Miles)	Work Description	2040 LRTP Reference	Cost Prior to 2014/15 (\$000's)	2014/15	2015/16 201	6/17	(\$000's) 2017/18	2018/19	Funding Sources	Project Phases	Future Cost After 2018/19 (\$000's)	Total Project Cost (\$000's)	Responsible Agency
4149991	SR 50	Pete Parrish Blvd.	Springdale Rd.	2.51	Traffic Signals	Tech. Rep. 4 page 33	1,221	3 <u>56</u> 59	0 <u>0</u> 0	0 <u>0</u> 0	0 <u>0</u> 0	0 <u>0</u> 0	DIH <u>DIH</u> Total	PE CST	0	1,280	FDOT/ Orlando
4149992	SR 50	at Mercy Dr.		0.04	Traffic Signals	Tech. Rep. 4 page 33	261	<u>45</u> 45	<u>0</u>	<u>0</u>	<u>0</u> 0	<u>0</u> 0	<u>DIH</u> Total	CST	0	306	FDOT
4172581	International Dr.	Universal Blvd.	Oak Ridge Rd.	1.44	Improve Traffic Operations	Tech. Rep. 4 page 33	8,321	<u>1</u> 1	<u>0</u> 0	<u>0</u> 0	<u>0</u> 0	<u>0</u> 0	<u>EB</u> Total	CST	0	8,322	Orlando
4176892	Traffic Control Devices	Countywide			Funding Set-Aside	Tech. Rep. 4 page 33	0	<u>0</u> 0	863 863	<u>0</u> 0	<u>0</u> 0	<u>0</u> 0	<u>SU</u> Total	CST	0	863	MetroPlan Orlando
4217441	SR 535	at SR 536			Intersection Improvement Proportionate Share	Tech. Rep. 4 page 33	0	<u>0</u> 0	<u>579</u> 579	<u>0</u> 0	<u>0</u> 0	<u>0</u> 0	<u>LFP</u> Total	CST	0	579	FDOT
4238561	SR 15/600/US 17/92	at Horatio Ave.		0.55	Improve Traffic Operations	Tech. Rep. 4 page 33	2,007	<u>18</u> 18	<u>0</u>	<u>0</u> 0	<u>0</u> 0	<u>0</u> 0	<u>DIH</u> Total	CST	0	2,025	Maitland
4245301	SR 500/US 441	Oak Ridge Rd.	34th St.	2.44	Improve Traffic Operations	Tech. Rep. 4 page 33	2,879	<u>7</u> 7	<u>0</u> 0	<u>0</u> 0	<u>0</u> 0	<u>0</u> 0	<u>DIH</u> Total	CST	0	2,886	FDOT
4270462	Traffic Signal Retiming (On-System Roads)	Countywide			Retiming of Traffic Signals	Tech. Rep. 4 page 33	2,449	488 488	<u>488</u> 488	488 488	<u>488</u> 488	<u>0</u> 0	<u>SU</u> Total	PE	0	4,401	FDOT
4289521	SR 434/Alafaya Tr.	N of SR 50	Strategy Blvd.	2.27	Intersection Improvements	Tech. Rep. 4 page 33	1,165	<u>5</u> 5	<u>0</u> 0	<u>0</u> 0	<u>0</u> 0	<u>0</u> 0	<u>DIH</u> Total	CST	0	1,170	Orange Co.
4296111	Fort Christman Rd.	at Wheeler Rd.		0.31	Intersection Improvements	Tech. Rep. 4 page 33	1,069	1 1	<u>0</u> 0	<u>0</u> 0	<u>0</u> 0	<u>0</u> 0	<u>SA</u> Total	CST	0	1,070	Orange Co.
4300271	Orange Co. Advanced Traffic Management System	Countywide			Traffic Control Devices/System	Tech. Rep. 4 page 33	5,099	1 1	<u>0</u> 0	<u>0</u> 0	<u>0</u> 0	<u>0</u> 0	ACSA Total	CST	0	5,100	Orange Co.
4302011	Orlando Regional Computerized Signal System Phase 2	Citywide			Traffic Control Devices/System	Tech. Rep. 4 page 33	4,375	<u>5</u> 5	0	<u>0</u> 0	<u>0</u> 0	<u>0</u> 0	<u>DIH</u> Total	CST	0	4,380	Orlando
4305691	SR 438/Silver Star Rd.	2nd St.	Silver Crest Blvd.	0.34	Intersection Improvement	Tech. Rep. 4 page 33	1,424	52 <u>4</u> 56	0 <u>0</u> 0	0 <u>0</u> 0	0 <u>0</u> 0	0 <u>0</u> 0	ACSU <u>DS</u> Total	CST CST	0	1,480	FDOT
4322261	SR 426	at SR 436		0.23	Improve Traffic Operations	Tech. Rep. 4 page 33	249	10 14 30 706 <u>59</u> 819	0 0 0 0 0 0	0 0 0 0 0	0 0 0 0 0 0	0 0 0 0 0 0	DDR DIH DIH DS <u>LF</u> Total	PE PE CST CST CST	0	1,068	FDOT
4336211	SR 414/Maitland Blvd. (westbound)	at Maitland Summit Blvd.		0.81	Add Turn Lane(s)	Tech. Rep. 4 page 33	534	<u>3</u> 3	<u>0</u> 0	<u>0</u> 0	<u>0</u> 0	<u>0</u> 0	<u>DIH</u> Total	PE	0	537	FDOT

March 2015

MetroPlan Orlando Transportation Improvement Program Management & Operations Projects Orange County

			Project Description				Historic				4/15-2018/ t Status and				Estimated		
FDOT Financial Management	Project Name or			Length		2040 LRTP	Cost Prior to 2014/15				(\$000's)		Funding	Project	Future Cost After 2018/19	Total Project Cost	Responsible
Number	Designation	From	То	(Miles)	Work Description	Reference	(\$000's)	2014/15	2015/16	2016/17	2017/18	2018/19	Sources	Phases	(\$000's)	(\$000's)	Agency
4346941	SR 552/Curry Ford Rd.	at SR 436		0.10	Add Turn Lane(s)	Tech. Rep. 4		10	0	0	0	0	DIH	PE			Orange Co.
						page 33		377	0	0	0	0	HSP	PE			
								0	10	499		0	HSP	ROW			
								<u>0</u>	<u>0</u>	<u>0</u>	<u>174</u>	<u>0</u>	<u>HSP</u>	CST			
							6	387	10	499	174	0	Total		0	1,076	
4354461	Greater Orlando Transit	Countywide			Arterial Traffic Management	Tech. Rep. 4		2,819	2,823	2,851 2,851	<u>0</u>	<u>0</u>	DS	DSB			Orange Co.
	Signal Equipment					page 33	0	2,819	2,823	2,851	0	0	Total		0	8,493	
4355251	Gatlin Ave.	at Barber Park Access Rd./			Intersection Improvements	Tech. Rep. 4		<u>158</u>	<u>0</u>	<u>0</u>	<u>0</u>	<u>0</u>	<u>LF</u>	PE			Orange Co.
		Kennedy Ave.				page 33	0	158	0	0	0	0	Total		0	158	
4355261	SR 434/Alafaya Tr.	at Corporate Blvd.			Intersection Improvement	Tech. Rep. 4		<u>2</u>	<u>0</u>	<u>0</u>	<u>0</u>	<u>0</u>	<u>SU</u>	PE			Orange Co.
						page 33	300	2	0	0	0	0	Total		0	302	
4355541	Vineland Ave.	at SR 535			Intersection Improvement	Tech. Rep. 4		<u>2</u>	<u>0</u>	<u>0</u>	<u>0</u>	<u>0</u>	<u>SU</u>	PE			Orange Co.
						page 33	300	2	0	0	0	0	Total		0	302	

March 2015

MetroPlan Orlando Transportation Improvement Program Management & Operations Projects Osceola County

FDOT Financial			Project Description				Historic Cost Prior to				14/15-2018 ct Status an (\$000's)				Estimated Future Cost After	Total Project	
Management Number	Project Name or Designation	From	То	Length (Miles)	Work Description	2040 LRTP Reference	2014/15 (\$000's)	2014/15	2015/16	2016/17	2017/18	2018/19	Funding Sources	Project Phases	2018/19 (\$000's)	Cost (\$000's)	Responsible Agency
4176893	Traffic Control Devices	Countywide			Funding Set-Aside	Tech. Rep. 4 page 33	0	<u>0</u> 0	<u>110</u> 110	<u>0</u> 0	<u>0</u> 0	<u>0</u> 0	<u>SU</u> Total	CST	0	110	MetroPlan Orlando
4183211	SR 500/US 17/92	SR 530/US 192	Donegan Ave.	1.10	Add Turn Lane(s)	Tech. Rep. 4 page 33	2,966	350 20 260 65 17 0 0	0 0 0 0 0 0 0	0 0 0 0 0 5 160 1,748 1,913		0 0 0 0 48 0 0 48	DDR DIH BNIR DDR DIH DDR DIH DDR DIH DIS Total	PE PE ROW ROW CST CST CST	0	5,639	FDOT
4270463	Traffic Signal Retiming (On-System Roads)	Countywide			Retiming of Traffic Signals	Tech. Rep. 4 page 33	239	<u>75</u> 75	<u>75</u> 75	<u>75</u> 75	<u>75</u> 75	<u>0</u> 0	<u>SU</u> Total	PE	0	539	FDOT
4325931	Cypress Pkwy.	at Doverplum Ave.		0.50	Add Left Turn Lane	Tech. Rep. 4 page 33	512	<u>2</u> 2	<u>0</u> 0	<u>0</u> 0	<u>0</u> 0	<u>0</u> 0	<u>SU</u> Total	CST	0	514	Osceola Co.
4349161	John Young Pkwy.	at W. Oak St.			Intersection Improvement	Tech. Rep. 4 page 33	450	<u>2</u> 2	<u>0</u> 0	<u>0</u> 0	<u>0</u> 0	<u>0</u> 0	ACSU Total	PE	0	452	Kissimmee
4350791	Osceola Pkwy.	at Dyer Blvd.			Intersection Improvement	Tech. Rep. 4 page 33	637	<u>2</u> 2	<u>0</u> 0	<u>0</u> 0	<u>0</u> 0	<u>0</u> 0	<u>SU</u> Total	CST	0	639	Osceola Co.
4355191	Traffic Signal Cabinet Upgrades	City of Kissimmee			Traffic Control Devices/ System	Tech. Rep. 4 page 33	0	804 804	<u>0</u> 0	<u>0</u> 0	<u>0</u> 0	<u>0</u> 0	<u>SU</u> Total	CST	0	804	Kissimmee
4355281	Poinciana Blvd.	at Old Tampa Hwy.			Intersection Improvement	Tech. Rep. 4 page 33	1,540	<u>2</u> 2	<u>0</u> 0	<u>0</u>	<u>0</u> 0	<u>0</u> 0	<u>SU</u> Total	CST	0	1,542	Osceola Co.

MetroPlan Orlando Transportation Improvement Program Management & Operations Projects Seminole County

FDOT			Project Description	1			Historic Cost			Project	/15-2018 Status ar (\$000's)				Estimated Future	Total	
Financial Management Number	Project Name or Designation	From	То	Length (Miles)	Work Description	2040 LRTP Reference	Prior to 2014/15 (\$000's)	2014/15 20)15/16			2018/19	Funding Sources	Project Phases	Cost After 2018/19 (\$000's)	Project Cost (\$000's)	Responsible Agency
2402334	SR 434	Mingo Tr.	Milwee St.	0.67	Add Turn Lanes	Tech. Rep. 4 page 33	1,152	5 3 <u>247</u> 255	0 0 <u>0</u> 0	0 0 <u>0</u> 0	0 0 <u>0</u> 0	0 0 <u>0</u> 0	DIH DIH <u>LFP</u> Total	PE ROW ROW	TBD	TBD	Seminole Co.
2402691	Congestion Mitigation	Regionwide			Projects to be Identified by Congestion Management System	Tech. Rep. 4 page 33	0	000	<u>0</u> 0	2,915 2,915	3,020 3,020	4,732 4,732	<u>SU</u> Total	CST	0	10,667	MetroPlan Orlando
4176891	Traffic Control Devices	Countywide			Funding Set-Aside	Tech. Rep. 4 page 33	0	<u>0</u> 0	278 278	<u>0</u> 0	<u>0</u> 0	<u>0</u> 0	<u>SU</u> Total	CST	0	278	MetroPlan Orlando
4270464	Traffic Signal Retiming (On-System Roads)	Countywide			Retiming of Traffic Signals	Tech. Rep. 4 page 33	1,021	188 188	188 188	<u>188</u> 188	<u>188</u> 188	<u>0</u> 0	<u>SU</u> Total	PE	0	1,773	FDOT
4295851	CR 46A	W of Georgia Ave.	E of Marshall Ave.	4.12	Intersection Improvements	Tech. Rep. 4 page 33	505	7 660 <u>0</u> 667	0 356 <u>0</u> 356	0 300 <u>686</u> 986	0 245 <u>0</u> 245	0 <u>0</u>	ACSA LF <u>HSP</u> Total	PE ROW CST	0	2,759	Seminole Co.
4321411	SR 46	at Jungle Rd. & Rest Haven Rd.		1.81	Add Left Turn Lane	Tech. Rep. 4 page 33	792	<u>2</u> 2	<u>0</u> 0	<u>0</u>	<u>0</u> 0		ACSU Total	CST	0	794	Seminole Co.
4326421	SR 434	at Winding Hollow Blvd.			Add Turn Lanes	Tech. Rep. 4 page 33	146	4 4	<u>0</u> 0	<u>0</u> 0	<u>0</u> 0		ACSA Total	PE	TBD	TBD	Winter Springs
4326422	SR 434	at Tuskawilla Rd.		0.04	Add Turn Lanes	Tech. Rep. 4 page 33	168	1,102 1,102	<u>0</u> 0	<u>0</u>	<u>0</u> 0		<u>SU</u> Total	CST	0	1,270	Winter Springs
4330401	SR 434	Mitchell Hammock Rd.	Alexandria Blvd.		Traffic Signals	Tech. Rep. 4 page 33	0	358 <u>0</u> 358	0 <u>0</u> 0	0 <u>811</u> 811	0 <u>0</u> 0	0 <u>0</u> 0	HSP <u>HSP</u> Total	PE CST	0	1,169	Seminole Co.
4347131	SR 46 Sanford Amtrak Station	International Pkwy.	Airport Blvd.	3.02	Improve Traffic Operations	Tech. Rep. 4 page 33	81	20 1,116 1,136	0 <u>0</u> 0	0 <u>0</u> 0	0 <u>0</u> 0	0 <u>0</u> 0	DIH <u>ACNP</u> Total	PE CST	0	1,217	Sanford
4347821	Mitchell Hammock Rd.	at SR 426			Add Turn Lanes	Tech. Rep. 4 page 33	507	4 4	<u>0</u> 0	<u>0</u> 0	<u>0</u> 0	<u>0</u> 0	<u>SU</u> Total	CST	0	511	Seminole Co.
4355201	Seminole Co. Fiber Expansion Project				Traffic Control Devices/ System Amendment 2/11/15	Tech. Rep. 4 page 33	0	1,302 1,302	<u>0</u> 0	<u>0</u> 0	<u>0</u> 0	<u>0</u> 0	<u>LF</u> Total	CST	0	1,302	Seminole Co.

MetroPlan Orlando Transportation Improvement Program <u>Maintenance Projects</u> Orange County

FDOT	_		Project Description			-	Historic Cost				4/15-2018 t Status an (\$000's)				Estimated Future	Total	
Financial Management Number	Project Name or Designation	From	То	Length (Miles)	Work Description	2040 LRTP Reference	Prior to 2014/15 (\$000's)	2014/15	2015/16	2016/17	2017/18	2018/19	Funding Sources	Project Phases	Cost After 2018/19 (\$000's)	Project Cost (\$000's)	Responsible Agency
2442961	Primary Roads MOA	within City of Apopka			Routine Maintenance	Tech. Rep. 2 page 33	1,053	<u>77</u> 77	<u>0</u> 0	<u>0</u> 0	<u>0</u> 0	<u>0</u> 0	<u>D</u> Total	MNT	0	1,130	Apopka
2442962	Primary Roads MOA	within City of Apopka			Routine Maintenance	Tech. Rep. 2 page 33	0	<u>0</u> 0	77 77	<u>77</u> 77	<u>77</u> 77	<u>77</u> 77	<u>D</u> Total	MNT	77	385	Apopka
2442981	Primary Roads MOA	within City of Ocoee			Routine Maintenance	Tech. Rep. 2 page 33	647	<u>0</u> 0	25 25	2 <u>5</u> 25	<u>25</u> 25	<u>25</u> 25	<u>D</u> Total	MNT	0	747	Ocoee
2448231	Joint Pond Agreement with Orange Co.				Routine Maintenance	Tech. Rep. 2 page 33	61	<u>3</u> 3	3 3	<u>3</u> 3	<u>3</u> 3	<u>3</u> 3	<u>D</u> Total	MNT	3	79	Orange Co.
2451551	SR 408/East-West Expy.			13.65	Bridge Inspections	Tech. Rep. 2 page 33	1,624	<u>499</u> 499	<u>0</u> 0	<u>400</u> 400	<u>0</u> 0	<u>400</u> 400	TM11 Total	MNT	0	2,923	CFX
2451901	CFX Facilities	within Orange Co.		22.46	Routine Maintenance	Tech. Rep. 2 page 33	36,458	2,643 2,643	2,760 2,760	2,760 2,760	2,800 2,800	2,800 2,800	TM11 Total	MNT	0	50,221	CFX
2453813	I-4 Lighting	within Orange Co.			Routine Maintenance	Tech. Rep. 2 page 33	3,900	<u>284</u> 284	284 284	<u>284</u> 284	<u>0</u> 0	<u>0</u> 0	<u>D</u> Total	MNT	0	4,752	Orlando Util. Comm.
4057871	Orange Co. MOA				Routine Maintenance	Tech. Rep. 2 page 33	768	<u>83</u> 83	<u>57</u> 57	<u>57</u> 57	<u>57</u> 57	<u>58</u> 58	<u>D</u> Total	MNT	0	1,080	Orange Co.
4066601	1-4	within Reedy Creek Improvement District			Routine Maintenance	Tech. Rep. 2 page 33	2,284	<u>182</u> 182	182 182	<u>182</u> 182	<u>183</u> 183	<u>183</u> 183	<u>D</u> Total	MNT	0	3,196	RCID
4109572	I-4				Road Rangers Service Patrol	Tech. Rep. 2 page 33	4,694	<u>501</u> 501	<u>502</u> 502	<u>503</u> 503	<u>500</u> 500	<u>0</u> 0	<u>SU</u> Total	MNT	0	6,700	FDOT/LYNX
4136156	Lighting Agreements	within Orange Co.			Lighting Maintenance	Tech. Rep. 2 page 33	7,767	<u>1,293</u> 1,293	1,334 1,334	1,438 1,438	<u>1,468</u> 1,468	<u>1,448</u> 1,448	<u>DDR</u> Total	MNT	0	14,748	Orange Co./ FDOT
4168111	SR 528/Beachline Expy.				Toll Facilities Maintenance	Tech. Rep. 2 page 33	206	23 <u>2</u> 25	23 <u>0</u> 23	23 <u>0</u> 23	23 <u>0</u> 23	23 <u>0</u> 23	PKM1 <u>TM05</u> Total	MNT MNT	23	346	FTE
4175388	Turnpike District Headquarters				Office Renovations	Tech. Rep. 2 page 33	0	<u>193</u> 1 9 3	<u>0</u> 0	<u>0</u> 0	<u>0</u> 0	<u>0</u> 0	<u>D</u> Total	MNT	0	193	FTE
4180769	FDOT Orlando Office Complex				Fixed Capital Outlay	Tech. Rep. 2 page 33	0	<u>50</u> 50	0 0	<u>0</u> 0	<u>0</u> 0	<u>0</u> 0	<u>D</u> Total	MNT	0	50	FDOT
4181081	Primary Roads MOA	within Orange Co.			Routine Maintenance	Tech. Rep. 2 page 33	35,348	3,800 3,800	6,000 6,000	6,200 6,200	6,300 6,300	6,400 6,400	<u>D</u> Total	MNT	0	64,048	Orange Co.
4182321	SR 528/Beachline Expy.	Milepost 7.80	SR 520		Routine Maintenance	Tech. Rep. 2 page 33	2	<u>5</u> 5	<u>5</u> 5	<u>5</u> 5	<u>0</u> 0	<u>0</u> 0	TM11 Total	MNT	0	17	CFX
4182322	SR 408/East-West Expy.	W SR 50	E SR 50		Routine Maintenance	Tech. Rep. 2 page 33	0	<u>5</u> 5	<u>5</u> 5	<u>5</u> 5	<u>5</u> 5	<u>5</u> 5	TM11 Total	MNT	0	25	CFX
4182323	SR 528/Airport Expy.				Routine Maintenance	Tech. Rep. 2 page 33	0	<u>1</u> 1	1 1	<u>1</u> 1	<u>1</u> 1	<u>1</u> 1	TM11 Total	MNT	0	5	CFX

MetroPlan Orlando Transportation Improvement Program <u>Maintenance Projects</u> Orange County

FDOT			Project Description				Historic Cost				14/15-2018 ct Status ar (\$000's)				Estimated Future	Total	
Financial Management Number	Project Name or Designation	From	То	Length (Miles)	Work Description	2040 LRTP Reference	Prior to 2014/15 (\$000's)	2014/15	2015/16	2016/17	2017/18		Funding Sources	Project Phases	Cost After 2018/19 (\$000's)	Project Cost (\$000's)	Responsible Agency
4182324	SR 417/GreeneWay	SR 536	Orange/Seminole Co. Line		Routine Maintenance	Tech. Rep. 2 page 33	0	<u>5</u> 5	<u>5</u> 5	<u>5</u> 5	<u>5</u> 5	<u>5</u> 5	TM11 Total	MNT	0	25	CFX
4182325	SR 408/East-West Expy. Extensions				Routine Maintenance	Tech. Rep. 2 page 33	0	<u>5</u> 5	<u>5</u> 5	<u>5</u> 5	<u>5</u> 5	<u>5</u> 5	TM11 Total	MNT	0	25	CFX
4220392	Mill & Resurface	Various Locations			Routine Maintenance	Tech. Rep. 2 page 33	742	<u>0</u> 0	<u>548</u> 548	<u>0</u> 0	<u>0</u> 0	<u>0</u> 0	<u>D</u> Total	MNT	0	1,290	Orange Co./ FDOT
4220427	Performance Aesthetics	Various Locations			Routine Maintenance	Tech. Rep. 2 page 33	750	<u>750</u> 750	750 750	<u>750</u> 750	<u>750</u> 750	750 750	<u>D</u> Total	MNT	0	4,500	Orange Co./ FDOT
4256382	Drainage Repair	Various Locations			Routine Maintenance	Tech. Rep. 2 page 33	0	<u>0</u> 0	350 350	<u>0</u> 0	<u>0</u> 0	<u>0</u> 0	<u>D</u> Total	MNT	0	350	Orange Co./ FDOT
4260221	US 441	Hunters Creek			Routine Maintenance	Tech. Rep. 2 page 33	61	<u>12</u> 12	12 12	<u>12</u> 12	<u>12</u> 12	12 12	<u>D</u> Total	MNT	0	121	Orange Co.
4291532	Performance Sidewalk	Various Locations			Routine Maintenance	Tech. Rep. 2 page 33	314	314 314	314 314	<u>314</u> 314			<u>D</u> Total	MNT	0	1,889	Orange Co./ FDOT
4291601	Pavement Markings	Various Locations			Routine Maintenance	Tech. Rep. 2 page 33	1,360	430 430	430 430	<u>430</u> 430	<u>500</u> 500	<u>500</u> 500	<u>D</u> Total	MNT	0	3,650	Orange Co./ FDOT
4291633	Performance Pavement	Various Locations			Routine Maintenance	Tech. Rep. 2 page 33	148	<u>148</u> 148	148 148	<u>148</u> 148	<u>148</u> 148	148 148	<u>D</u> Total	MNT	0	888	Orange Co./ FDOT

MetroPlan Orlando Transportation Improvement Program <u>Maintenance Projects</u> Osceola County

			Project Description				Historic				14/15-2018 t Status an				Estimated		
FDOT Financial Management	Project Name or			Length		2040 LRTP	Cost Prior to 2014/15				(\$000's)		Funding	Project	Future Cost After 2018/19	Total Project Cost	Responsible
Number	Designation	From	То	(Miles)	Work Description	Reference	(\$000's)	2014/15	2015/16	2016/17	2017/18	2018/19	Sources	Phases	(\$000's)	(\$000's)	Agency
2443831	City of Kissimmee MOA				Routine Maintenance	Tech. Rep. 2 page 33	1,737	<u>118</u> 118	<u>118</u> 118	<u>118</u> 118	<u>118</u> 118	<u>118</u> 118	<u>D</u> Total	MNT	118	2,445	Kissimmee
2448471	Osceola Co. MOA				Routine Maintenance	Tech. Rep. 2 page 33	941	<u>72</u> 72	<u>72</u> 72	<u>72</u> 72	<u>72</u> 72	<u>72</u> 72	<u>D</u> Total	MNT	72	1,373	Osceola Co.
2448491	Agreement between Osceola & Orange Co. & OBT Devel. Board				Routine Maintenance	Tech. Rep. 2 page 33	467	3 <u>7</u> 37	37 37	3 <u>7</u> 37	44 44	44 44	<u>D</u> Total	MNT	44	710	Orange Co. Osceola Co. OBT. Devel.
4067751	City of St. Cloud MOA				Routine Maintenance	Tech. Rep. 2 page 33	157	<u>11</u> 11	<u>11</u> 11	<u>11</u> 11	<u>11</u> 11	<u>11</u> 11	<u>D</u> Total	MNT	11	223	St. Cloud
4136159	Lighting Agreements	within Osceola Co.			Lighting	Tech. Rep. 2 page 33	1,890	<u>243</u> 243	<u>252</u> 252	<u>575</u> 575	319 319	269 269	<u>DDR</u> Total	MNT	0	3,548	Osceola Co./ FDOT
4181091	Primary Roads MOA	within Osceola Co.			Routine Maintenance	Tech. Rep. 2 page 33	3,714	<u>625</u> 625	<u>650</u> 650	<u>675</u> 675	<u>700</u> 700	<u>725</u> 725	<u>D</u> Total	MNT	0	7,089	Osceola Co./ FDOT

MetroPlan Orlando Transportation Improvement Program <u>Maintenance Projects</u> Seminole County

FDOT	-		Project Description				Historic Cost				1/15-2018 Status ar (\$000's)				Estimated Future	Total	
Financial Management Number	Project Name or Designation	From	То	Length (Miles)	Work Description	2040 LRTP Reference	Prior to 2014/15 (\$000's)	2014/15	2015/16	2016/17	2017/18	2018/19	Funding Sources	Project Phases	Cost After 2018/19 (\$000's)	Project Cost (\$000's)	Responsible Agency
2445491	City of Casselberry MOA				Routine Maintenance	Tech. Rep. 2 page 33	1,004	<u>92</u> 92	<u>70</u> 70	<u>70</u> 70	<u>70</u> 70	<u>70</u> 70	<u>D</u> Total	MNT	70	1,446	Casselberry
2448521	Seminole Co. MOA				Routine Maintenance	Tech. Rep. 2 page 33	79	<u>0</u> 0	<u>0</u> 0	<u>0</u> 0	<u>11</u> 11	<u>11</u> 11	<u>D</u> Total	MNT	0	101	Seminole Co.
2448531	City of Longwood MOA				Routine Maintenance	Tech. Rep. 2 page 33	688	<u>52</u> 52	<u>52</u> 52	<u>55</u> 55	<u>55</u> 55	<u>55</u> 55	<u>D</u> Total	MNT	55	1,012	Longwood
2448801	City of Winter Springs MOA				Routine Maintenance	Tech. Rep. 2 page 33	820	<u>62</u> 62	<u>62</u> 62		<u>62</u> 62		<u>D</u> Total	MNT	62	1,192	Winter Springs
4136157	Lighting Agreements	within Seminole Co.			Lighting	Tech. Rep. 2 page 33	1,757	<u>241</u> 241	<u>250</u> 250	321 321	325 325	<u>276</u> 276	<u>DDR</u> Total	MNT	0	3,170	Seminole Co./ FDOT
4181101	Primary Roads MOA	within Seminole Co.			Routine Maintenance	Tech. Rep. 2 page 33	18,345	<u>1,772</u> 1,772	<u>2,822</u> 2,822	2,548 2,548	2,600 2,600	2,600 2,600	<u>D</u> Total	MNT	0	30,687	Seminole Co./ FDOT
4220411	City of Oviedo MOA				Routine Maintenance	Tech. Rep. 2 page 33	335	44 44	<u>44</u> 44	<u>44</u> 44	<u>44</u> 44	44 44	<u>D</u> Total	MNT	44	599	Oviedo
4291632	Pavement Markings	within Seminole Co.			Routine Maintenance	Tech. Rep. 2 page 33	1,281	<u>427</u> 427	<u>427</u> 427	<u>427</u> 427	900 900	450 450	<u>D</u> Total	MNT	0	3,912	Seminole Co./ FDOT
4353831	I-4 Runoff Management Facilities	within Altamonte Springs			Periodic Maintenance	Tech. Rep. 2 page 33	0	4,500 4,500	<u>0</u> 0	<u>0</u> 0	<u>0</u> 0	<u>0</u> 0	<u>DDR</u> Total	MNT	0	4,500	Altamonte Springs

III-33 March 2015

MetroPlan Orlando Transportation Improvement Program Fixed Capital Outlay Projects Orange County

			Project Description				Historic		Project	1/15-2018 Status ar				Estimated		
FDOT Financial Management Number	Project Name or Designation	From	То	Length (Miles)	Work Description	2040 LRTP Reference	Cost Prior to 2014/15 (\$000's)	2014/15 2015/16		(\$000's) 2017/18	2018/19	Funding Sources	Project Phases	Future Cost After 2018/19 (\$000's)	Total Project Cost (\$000's)	Responsible Agency
4175386	Florida's Turnpike Dist. Headquarters				Office Renovations	Tech. Rep. 2 page 33	379	1 0 1 0	0 0	<u>0</u> 0	<u>0</u>	PKYI Total	CST	0	380	FTE
4175387	Florida's Turnpike Dist. Headquarters				Office Renovations	Tech. Rep. 2 page 33	27	5 5 0	<u>0</u> 0	<u>0</u> 0	<u>0</u> 0	<u>PKYI</u> Total	CST	0	32	FTE
4180763	FDOT Orlando Office				Minor Renovations/Repairs	Tech. Rep. 2 page 33	210	5 5 0	<u>0</u>	<u>0</u> 0	<u>0</u> 0	<u>DIH</u> Total	CST	0	215	FDOT
4223441	FDOT Orlando Office				Major Renovation Design	Tech. Rep. 2 page 33	0	0 0 0	<u>552</u> 552	<u>0</u> 0	<u>0</u> 0	FCO Total	PE	0	552	FDOT
4223442	FDOT Orlando Office				Major Renovation Construction	Tech. Rep. 2 page 33	0	0 103 0 0 0 103	<u>0</u>	0 <u>26,588</u> 26,588		DIH <u>FCO</u> Total	DSB DSB	0	26,691	FDOT
4239643	FDOT Orlando Maintenance Office				Minor Renovations/Repairs	Tech. Rep. 2 page 33	0	53 0 53 0	<u>0</u> 0	<u>0</u> 0	<u>0</u> 0	FCO Total	CST	0	53	FDOT
					Seminole (County										
4353631	FDOT Oviedo Maintenance Office				Minor Renovations/Repairs	Tech. Rep. 2 page 33	0	250 250 0	<u>0</u> 0	<u>0</u> 0	<u>0</u> 0	FCO Total	CST	0	250	FDOT

MetroPlan Orlando Transportation Improvement Program <u>Miscellaneous Projects</u> Orange County

			Project Description				Historic				4/15-2018 t Status an				Estimated		
FDOT Financial							Cost Prior to				(\$000's)				Future Cost After	Total Project	
Management Number	Project Name or Designation	From	То	Length (Miles)	Work Description	2040 LRTP Reference	2014/15 (\$000's)	2014/15	2015/16	2016/17	2017/18		Funding Sources	_	2018/19 (\$000's)	Cost (\$000's)	Responsible Agency
0001051 SIS Project	SR 528/Beachline Expy. (East)			4.96	Toll Plaza Operations	Tech. Rep. 2 page 33	3,020	<u>150</u> 150	<u>0</u>	<u>0</u>	<u>0</u> 0	<u>0</u> 0	PKYO Total	OPS	0	3,770	CFX
0001112 SIS Project	SR 408			13.65	Toll Plaza Operations	Tech. Rep. 2 page 33	76,504	<u>7,200</u> 7 ,200	7,250 7,250	7,300 7,300	7,350 7,350	7,375 7,375	TO11 Total	OPS	0	112,979	CFX
0001118 SIS Project	Orlando Airport Expy.			2.19	Toll Plaza Operations	Tech. Rep. 2 page 33	25,003	2,630 2,630	2,650 2,650	2,720 2,720	<u>2,750</u> 2, 750	2,775 2,775	TO11 Total	OPS	13,875	52,403	CFX
4130195	Traffic Signal Maintenance	Countywide			Reimbursement	Tech. Rep. 4 page 33	7,050	<u>1,046</u> 1,046	1,037 1,037	<u>1,043</u> 1,043	<u>1,074</u> 1,074	<u>1,047</u> 1,047	<u>DDR</u> Total	OPS	0	12,297	Orange Co./ FDOT

Osceola County

	0 1,872 FDOT
PE	FDOT
PE	
	TBD TBD
1	PE PE

Seminole County

Γ	4130197	Traffic Signal	Countywide	Reimbursement	Tech. Rep. 4		<u>402</u>	<u>401</u>	<u>401</u>	417	<u>399</u>	<u>DDR</u>	OPS			Seminole Co./
		Maintenance			page 33 2	2,675	402	401	401	417	399	Total		0	4,695	FDOT
	4318071	Autotrain Gateway	in Sanford	Improve Transportation	Tech. Rep. 2		2	0	0	0	0	DIH	PD&E			FDOT
		Improvements		Network Surrounding	page 33		3,000	0	<u>0</u>	<u>0</u>	<u>0</u>	DIS	PE			
				Amtrak Autotrain Facilities		754	3,002	0	0	0	0	Total		0	3,756	
															•	

(This page intentionally left blank)

Section IV

MetroPlan Orlando Transportation Improvement Program Federal & State Funded Bicycle & Pedestrian Projects

MetroPlan Orlando Transportation Improvement Program Federal & State Funded Bicycle & Pedestrian Projects Orange County

FDOT Financial			Project Description	n		-	Historic Cost Prior to				4/15-201 t Status a (\$000's)	nd Cost			Estimated Future Cost After	Total Project	
Management Number	Project Name or Designation	From	То	Length (Miles)	Work Description	2040 LRTP Reference	2014/15 (\$000's)	2014/15	2015/16 2	016/17	2017/18	2018/19	Funding Sources	Project Phases	2018/19 (\$000's)	Cost (\$000's)	Responsible Agency
2395051	Bicycle/Pedestrian Contingency Box	Orlando Urban Area (Orange, Osceola, & Seminole Counties)			Bike Path/Trail Projects to be Identified	Overview page 46	0	642 687 1,329	3,040 2,325 5,365	8,588 <u>350</u> 8,938	2,326	2,325	TALU	CST CST	0	40,761	MetroPlan Orlando
4280461	Orlando	Citywide			Sidewalk Improvement Project	Overview page 46	5,040	1,157 <u>6</u> 1,163	0 <u>0</u> 0	0 <u>0</u> 0	0 <u>0</u> 0	0	SU <u>TALU</u> Total	CST CST	0	6,203	Orlando
4280471	Pine Hills Trail Ph. 2	Alhambra Dr.	Clarcona-Ocoee Rd.		Bike Path/Trail	Overview page 46	827	1 1,106 1,000 2,346 1,505 5,958	0 0 0 0 0 0	0 0 0 0 0	0 0 0 0 0 0	0 0 0 0	SE ACSU SA SU <u>TALU</u> Total	PE CST CST CST CST	0	6,785	Orange Co.
4290541	SR 500/US 441	S of Gore St.	S of Central Blvd.	0.77	Sidewalk	Overview page 46	1,464	142 142	<u>0</u> 0	<u>0</u> 0			<u>DIH</u> Total	CST	0	1,606	OBT Devel. Board
4297821	SR 520	Milepost 4.34	Orange/Brevard Co. Line	13.87	Pedestrian/Wildlife Underpass	Overview page 46	481	<u>5</u> 5	<u>0</u>	<u>0</u> 0	0	0	<u>DIH</u> Total	CST	0	486	FDOT
4302252	Shingle Creek Trail	Orange/Osceola Co. Line	SR 482/Sand Lake Rd.		Bike Path/Trail	Overview page 46	3,901	<u>2</u> 2	<u>0</u> 0	<u>0</u> 0	0		<u>50</u>	PE	8,300	12,203	Orange Co.
4302253	Shingle Creek Trail	SR 482/Sand Lake Rd.	Oak Ridge Rd.		Bike Path/Trail	Overview page 46	500	<u>1</u>	<u>0</u> 0	<u>0</u> 0	<u>0</u> 0		ACSU Total	PE	3,000	3,501	Orange Co.
4302254	Shingle Creek Trail	Central Florida Pkwy.	SR 528/Beachline Expy.		Bike Path/Trail	Overview page 46	0	0	<u>0</u>	2,000 2,000	<u>0</u> 0	0	TALT Total	CST	0	2,000	Orange Co.
4302255	Shingle Creek Trail	SR 528/Beachline Expy.	Destination Pkwy.		Bike Path/Trail	Overview page 46	0	0 0 <u>0</u> 0	0 0 <u>0</u> 0	862 611 <u>1,528</u> 3,001	0 0 <u>0</u> 0	0 0	TALT TALU	CST CST CST	0	3,001	Orange Co.
4302256	Shingle Creek Trail	Destination Pkwy.	SR 482/Sand Lake Rd.		Bike Path/Trail	Overview page 46	0	<u>0</u> 0	1,000 1,000	<u>0</u> 0			TALT Total	CST	0	1,000	Orange Co.
4304561	SR 436	Curry Ford Rd.	Old Cheney Hwy.	2.33	Sidewalk	Overview page 46	2,642	1 1	<u>0</u>	<u>0</u> 0	_		<u>DIH</u> Total	CST	0	2,643	Orlando
4306721	Orlando Sidewalks	Various Locations on State Roads		7.04	Sidewalks	Overview page 46	2,660	19 <u>110</u> 129	0 <u>0</u> 0	0 <u>0</u> 0		0	DIH <u>DIH</u> Total	PE CST	0	2,789	Orlando

MetroPlan Orlando Transportation Improvement Program Federal & State Funded Bicycle & Pedestrian Projects Orange County

			Project Description	on			Historic		F	roject S	15-2018/19 tatus and C				Estimated		
FDOT Financial Management Number	Project Name or Designation	From	То	Length (Miles)	Work Description	2040 LRTP Reference	Cost Prior to 2014/15 (\$000's)	2014/15 2	015/16 20	· ·	\$000's) 017/18 201		Funding Sources	Project Phases	Future Cost After 2018/19 (\$000's)	Total Project Cost (\$000's)	Responsible Agency
4315291	Brookshire Elementary School Sidewalks				Sidewalk	Overview page 46	15	2 10 <u>78</u> 90	0 0 <u>0</u> 0	0 0 <u>0</u> 0	0 0 <u>0</u> 0	0 0 <u>0</u> 0	SA ACTA <u>TALT</u> Total	PE CST CST	0	105	Winter Park
4349151	SR 50 Pedestrian Overpass	Gertrude's Walk	Dinkey Line Trail		Pedestrian/Wildlife Overpass	Overview page 46	0	2,311 1,044 <u>5,841</u> 9,196	0 0 <u>0</u> 0	0 0 <u>0</u> 0	0 0 0 0	0 0 <u>0</u> 0	ACSA SA <u>SU</u> Total	CST CST CST	0	9,196	Orlando
4355211	St. Andrew's Trail	Cady Way Trail	Aloma Ave.		Bike Path/Trail	Overview page 46	0	362 362	<u>0</u> 0	<u>0</u> 0	<u>0</u> 0	<u>0</u> 0	<u>SU</u> Total	PE	1,800	2,162	Winter Park
4355221	Maitland/Eatonville Wayfinding				Bicycle Route Signs	Overview page 46	0	265 265	<u>0</u> 0	<u>0</u> 0	<u>0</u>	<u>0</u> 0	<u>SU</u> Total	CST	0	265	Maitland


MetroPlan Orlando Transportation Improvement Program Federal & State Funded Bicycle & Pedestrian Projects Osceola County

FDOT Financial			Project Description	1			Historic Cost Prior to		Pr	oject	/15-201 Status a (\$000's)	and Cost			Estimated Future Cost After	Total Project	
Management Number	Project Name or Designation	From	То	Length (Miles)	Work Description	2040 LRTP Reference	2014/15	2014/15	2015/16 201	6/17	2017/18	2018/19	Funding Sources	Project Phases	2018/19 (\$000's)	Cost (\$000's)	Responsible Agency
4280431	Kissimmee Trail Overpass	N of US 192	between Donegan Ave. & Columbia Ave.	0.04	Pedestrian/Wildlife Overpass	Overview page 46	8,316	1 1	<u>0</u> 0	<u>0</u> 0	<u>C</u>	0 0	<u>SA</u> Total	CST	0	8,317	Kissimmee
4302251	Shingle Creek Trail	Lake Toho City Trail	Orange/Osceola Co. Line		Bike Path/Trail	Overview page 46	2,964	2 <u>1</u> 3	0 <u>0</u> 0	0 <u>0</u> 0	0 <u>0</u> 0	0	ACSU <u>SU</u> Total	PE PE	6,000	8,967	Kissimmee
4302257	Shingle Creek Trail	S of US 192	Shingle Creek Park		Bike Path/Trail	Overview page 46	2,831	<u>5</u> 5	<u>0</u>	<u>0</u> 0	<u>C</u>		ACTU Total	CST	0	2,836	Kissimmee
4315281	Coral Ave.	W. Jackson St.	Carroll St.	0.07	Sidewalk	Overview page 46	6	1 <u>0</u> 1	0 <u>69</u> 69	0 <u>0</u> 0	0 <u>0</u> 0	0	SA <u>ACTA</u> Total	PE CST	0	76	Osceola Co.
4315282	Brown Chapel Rd.	N of 5th St.	N of Sugar Mill Ln.	0.05	Sidewalk	Overview page 46	9	1 0 <u>0</u> 1	0 16 <u>65</u> 81	0 0 <u>0</u> 0	0 0 <u>0</u>	o o	ACTA TALT	PE CST CST	0	91	Osceola Co.
4315283	Ventura Elementary School Sidewalks			0.91	Sidewalk	Overview page 46	19	1 0 <u>0</u> 1	0 14 <u>127</u> 141	0 0 <u>0</u> 0	0 0 <u>0</u>	0 0	SA ACTA <u>TALT</u> Total	PE CST CST	0	161	Osceola Co.
4329531	Underwood Ave.	Jack Brack Rd.	Carson St.	0.74	Sidewalk	Overview page 46	40	2 <u>0</u> 2	0 <u>320</u> 320	0 <u>0</u> 0	0 <u>0</u>	0	ACSA SR2S Total	PE CST	0	362	Osceola Co.
4330411	Pleasant Hill Elementary School Sidewalks			0.10	Sidewalk	Overview page 46	84	2 <u>0</u> 2	0 <u>627</u> 627	0 <u>0</u> 0	0 <u>0</u> 0	_	SR2S	PE CST	0	713	Osceola Co.
4330421	Boggy Creek Elementary School Sidewalks			0.71	Sidewalk	Overview page 46	27	2 <u>0</u> 2	0 <u>171</u> 171	0 <u>0</u> 0	0 <u>0</u> 0		ACSA SR2S Total	PE CST	0	200	Osceola Co.
4330741	Lakeview/Michigan Ave. Elementary School Sidewalks				Sidewalk	Overview page 46	35	3 <u>0</u> 3	0 <u>293</u> 293	0 <u>0</u> 0	0 <u>0</u> 0	0		PE CST	0	331	Osceola Co.
4335511	Reserve Funds for Context Sensitive Projects ©				Funding Action	Overview page 46	0	10 <u>38</u> 48	0 2,809 2,809 2	0 2,810 2,810	2,810 2,810	0	30	PE CST	0	8,477	FDOT

[©] The reserve funds in project #4335511 originated with the increase in the allocation of SU funds for MetroPlan Orlando resulting from the establishment of Kissimmee as an urbanized area. MetroPlan Orlando's policy regarding the use of these funds is that they be programmed for Context Sensitive projects throughout the MetroPlan Orlando region. These projects can include such improvements as bicycle & pedestrian facilities (bike lanes, wider sidewalks, etc.), transit improvements (bus rapid transit/BRT, designated transit lanes, bus bays and shelters, etc.) as well as minor intersection improvements, landscaping and drainage improvements that help improve traffic flow on existing roads without adding capacity.

MetroPlan Orlando Transportation Improvement Program Federal & State Funded Bicycle & Pedestrian Projects Seminole County

FDOT			Project Description				Historic Cost			Project	/15-2018 Status ar (\$000's)				Estimated Future	Total	
Financial Management Number	Project Name or Designation	From	То	Length (Miles)	Work Description	2040 LRTP Reference	Prior to 2014/15 (\$000's)	2014/15	2015/16	2016/17	2017/18	2018/19	Funding Sources	Project Phases	Cost After 2018/19 (\$000's)	Project Cost (\$000's)	Responsible Agency
4174841	SR 46 Gateway	Rinehart Rd.	Airport Blvd.	2.20	Sidewalk	Overview page 46	1,881	3 1 0 2 6	0 0 70 <u>0</u> 70	<u>0</u>	0 0 0 <u>0</u> 0	0 0 0 <u>0</u>	DIH DIH DS <u>SA</u> Total	PE CST CST CST	0	1,957	Seminole Co.
4249291	Seminole-Wekiva Trail	South End	Orange/Seminole Co. Line		Bike Path/Trail	Overview page 46	1,814	<u>5</u>	<u>0</u> 0	<u>0</u>	<u>0</u> 0	<u>0</u>	<u>SA</u> Total	CST	0	1,819	Seminole Co.
4278981	CR 46A/Persimmon Ave.	Southwest Rd.	W 8th St.	0.47	Sidewalk	Overview page 46	596	3	<u>0</u> 0	<u>0</u>	<u>0</u> 0	<u>0</u> 0	<u>SA</u> Total	CST	0	599	Sanford
4278991	CR 46A	W of Club Rd.	E of Old Lake Mary Rd.	1.25	Sidewalk	Overview page 46	114	2 0 0 2	0 0 <u>0</u> 0	0 107 <u>448</u> 555	0 0 <u>0</u> 0	0 0 <u>0</u> 0	EB SA <u>TALU</u> Total	PE CST CST	0	671	Sanford
4279001	Wirz Trail Ph. 3	Winter Park Dr.	N of Magnolia Ave.		Sidewalk	Overview page 46	1,746	3	_	<u>0</u>	<u>0</u> 0	<u>0</u> 0	<u>SA</u> Total	CST	0	1,749	Casselberry
4295971	Citrus Ave., Grove Ave., Bear Gulley Rd.				Sidewalks	Overview page 46	294	1	<u>0</u>	<u>0</u>	<u>0</u> 0	<u>0</u> 0	<u>SA</u> Total	CST	0	295	Seminole Co.
4295981	Snow Hill Rd.	CR 419	Jacobs Tr.	0.40	Sidewalk	Overview page 46	290	3	<u>0</u> 0	<u>0</u>	<u>0</u> 0	<u>0</u> 0	<u>SA</u> Total	CST	0	293	Seminole Co.
4296101	Lawton Elementary School Sidewalks				Sidewalk	Overview page 46	704	3	<u>0</u> 0	<u>0</u>	<u>0</u> 0	<u>0</u> 0		CST	0	707	Oviedo
4349141	Evans St.	CR 419/E. Broadway St.	Lockwood Blvd.		Bike Path/Trail	Overview page 46	0	16 <u>372</u> 388	0	0 0 0	0 <u>0</u> 0	0 <u>0</u> 0	ACTU <u>TALU</u> Total	CST CST	0	388	Oviedo
4354981	Rinehart Rd.	CR 46A	SR 46		Bike Path/Trail	Overview page 46	0	57 <u>497</u> 554	0 <u>0</u> 0	0 <u>0</u> 0	0 <u>0</u> 0	0 <u>0</u> 0	SU <u>TALT</u> Total	CST CST	0	554	Seminole Co.



Section V

MetroPlan Orlando Transportation Improvement Program Locally Funded Highway Projects

V-1

March 2015

MetroPlan Orlando Transportation Improvement Program Locally Funded Highway Projects City of Kissimmee

			Project Descripti	ion			Historic					5-2018/19 atus and Cos	t		Estimated		
							Cost Prior to				(\$)	000's)			Future Cost After	Total Project	
Project Number	Project Name or Designation	From	То	Length (Miles)	Work Description	2040 LRTP Reference	2014/15 (\$000's)	2014/15	2015/16	2016/17	2017/18	2018/19	Funding Sources	Project Phases	2018/19 (\$000's)	Cost (\$000's)	Responsible Agency
92001	Bill Beck Blvd.	Mill Slough Rd.	Boggy Creek Rd.	0.60	New 2-Lane Construction ⊕	Tech. Rep. 3 page 25	0	<u>0</u> 0	800 800	<u>500</u> 500	<u>500</u> 500	<u>0</u>	<u>Local</u> Total	PE/ROW/CST	0	1,800	Kissimmee
92086	Carroll St.	Columbia Ave.	Thacker Ave.	1.50	Widen to 4 Lanes	Tech. Rep. 3 page 25	0	<u>1,800</u> 1,800		<u>0</u> 0	<u>0</u>	<u>0</u>	<u>Local</u> Total	PE/ROW/CST	4,000	6,500	Kissimmee & Developer
92087	Neptune Rd.	Broadway Ave.	City Limits	0.50	Resurfacing and improvements	Tech. Rep. 2 page 33	0	<u>0</u> 0	300 300	<u>400</u> 400	400 400	<u>400</u> 400	<u>Local</u> Total	PE/ROW/CST	0	1,500	Kissimmee
92088	Hoagland Blvd.	5th St.	Pleasant Hill Rd.	2.00	Widen to 4 Lanes/Realign ⊕	Tech. Rep. 3 page 18	0	<u>0</u> 0	<u>0</u> 0	<u>600</u> 600	600 600	1,100 1,100	<u>Local</u> Total	PE/ROW/CST	0	2,300	Kissimmee

[•] Project includes bike lanes and sidewalks.

MetroPlan Orlando Transportation Improvement Program Locally Funded Highway Projects Orange County

			Project Description	on			Historic			F	Project St	5-2018/19 atus and C			Estimated		
Project Number	Project Name or Designation	From	То	Length (Miles)	Work Description	2040 LRTP Reference	Cost Prior to 2014/15 (\$000's)	2014/15	2015/16	2016/17		2018/19	Funding Sources	Project Phases	Future Cost After 2018/19 (\$000's)	Total Project Cost (\$000's)	Responsible Agency
75001	Alafaya Tr.	Mark Twain Blvd.	Innovation Way	3.70	Widen to 4 Lanes	Tech. Rep. 3 page 5	20,051	1,500 1,500	<u>0</u> 0	<u>0</u> 0	<u>0</u> 0	<u>0</u> 0	TIF/Private Total	CST	0	21,551	Orange Co.
75037	All American Blvd.	Edgewater Dr.	Forest City Rd. (SR 434)	0.70	Widen to 4 Lanes & New 4-Lane Road	Tech. Rep. 3 page 5	4,069	3,800 <u>200</u> 4,000	0	<u>0</u>	0 <u>0</u> 0	200 <u>0</u> 200	TIF	CST ROW	0	13,469	Orange Co.
75002	Boggy Creek Rd.	Orange/Osceola Co. Line	SR 417	1.50	Widen to 4 Lanes	Tech. Rep. 3 page 21	1,578	<u>0</u> 0		<u>0</u> 0	<u>0</u> 0	2,750 2,950	Gas/TIF Total	ROW	9,580	14,108	Orange Co.
75034	Destination Pkwy. Phase IB/IIA	Tradeshow Blvd.	East of Lake Cay	0.78	New 4-Lane Road	Tech. Rep. 3 page 5	4,801	6,400 6,400	<u>0</u> 0	<u>0</u> 0	<u>0</u> 0	<u>0</u> 0	TIF/I-Drive CRA Total	CST	0	11,201	Orange Co.
75040	Dean Rd.	University Blvd.	Orange/Seminole Co. Line	1.02	Widen to 4 Lanes	Tech. Rep. 3 page 24	14	<u>0</u> 0	<u>0</u> 0	<u>0</u> 0	<u>0</u> 0	2,000 2,000	TIF/Gas Tax Total	PE	13,500	15,514	Orange Co.
75056	Econlockhatchee Tr.	Lake Underhill Rd	SR 50	1.44	Widen to 4 Lanes	Tech. Rep. 3 page 5	3,965	600 600	<u>0</u> 0	<u>0</u>	<u>0</u> 0	<u>0</u> 0	Fees/TIF/Gas Total	CST	19,600	24,165	Orange Co.
75009	Ficquette Rd.	W of Overstreet Rd.	S of CR 535	0.40	Widen to 4 Lanes	Tech. Rep. 3 page 5	7	800 800	<u>0</u> 0	<u>0</u> 0	<u>0</u> 0	<u>0</u> 0	TIF/Private Total	CST	0	807	Orange Co.
75010	Holden Ave.	John Young Pkwy.	Orange Blossom Tr.	1.30	Widen to 4 Lanes & New 4-Lane Road	Tech. Rep. 3 page 5	7,096	2,391 <u>8,900</u> 11,291	0 <u>6,200</u> 6,200	0 <u>3,056</u> 3,056	0 <u>0</u> 0	•	TIF/SalesTax TIF/SalesTax Total	ROW CST	0	27,643	Orange Co.
75057	Innovation Way (North)	SR 417 Ramp	1.5 Mi. E. of SR 417 Ramp	1.50	New 4-Lane Road	Tech. Rep. 3 page 5	0	<u>0</u>	<u>0</u>	<u>0</u>	<u> </u>	0	TIF/Private Total	PE	Φ	Φ	Orange Co.
75058	Innovation Way (South)	Moss Park Rd.	OUC Railroad Coal Line	1.50	New 4-Lane Road	Tech. Rep. 3 page 5	0	<u>0</u>	<u>0</u>	<u>0</u>	<u>0</u>	0 0	TIF/Private Total	PE	Θ	Φ	Orange Co.
75059	Innovation Way	over BeachLine Exwy.		1.06	New 4-Lane Interchange with Expressway Ramps	Tech. Rep. 3 page 6	Φ	<u>o</u> o	<u>o</u>	<u>0</u>	<u>0</u> 0	0 0	TIF/CFX/ <u>Private</u> Total	PE/ROW/CST	Φ	Φ	Orange Co.
75013	International Dr.	S. Westwood Blvd.	N. Westwood Blvd.	2.20	Widen to 6 Lanes	Tech. Rep. 3 page 6	1,136	<u>8,000</u> 8,000	846 846	<u>0</u>	<u>0</u> 0	<u>0</u> 0	I-Drive CRA Total	CST	0	9,982	Orange Co.
75060	International Dr.	Destination Pkwy.	Sand Lake Rd.	2.80	Add Transit Lanes	Tech. Rep. 3 page 32	585	2,500 2,500	5,000 5,000	2,500 2,500	<u>0</u> 0	<u>0</u> 0	I-Drive CRA Total	CST	0	10,585	Orange Co.
75069	International Dr.	At Orange County Convention Center		0.06	Add Pedestrian Bridge	Overview page 46	139	4,500 4,500	3,510 3,510	<u>0</u> 0	<u>0</u> 0	<u>0</u> 0	I-Drive CRA Total	CST	0	8,149	Orange Co.
75044	John Young Pkwy.	over Sand Lake Rd.		2.00	New 6-Lane Interchange with Ramps	Tech. Rep. 3 page 18	0	<u>14,910</u> 14,910	<u>0</u> 0	<u>0</u> 0	<u>0</u> 0	<u>0</u> 0	<u>TIF</u> Total	PE/ROW	0	14,910	Orange Co.
75016	Kennedy Blvd.	Forest City Rd.	Wymore Rd.	1.80	Widen to 4 Lanes	Tech. Rep. 3 page 24	4,667	1,576 <u>1,600</u> 3,176	0	1,000 <u>0</u> 1,000	0 <u>0</u> 0	0 <u>4,100</u> 4,100		PE ROW	21,190	38,220	Orange Co.

The Innovation Way projects are being funded by a developer under a road agreement. The funding amounts are not included in Orange County's Capital Improvement Program.

MetroPlan Orlando Transportation Improvement Program Locally Funded Highway Projects Orange County

			Project Description	on			Historic				Project Sta				Estimated		
Project Number	Project Name or Designation	From	То	Length (Miles)	Work Description	2040 LRTP Reference	Cost Prior to 2014/15 (\$000's)	2014/15	2015/16	2016/17	2017/18	00's) 2018/19	Funding Sources	Project Phases	Future Cost After 2018/19 (\$000's)	Total Project Cost (\$000's)	Responsible Agency
75071	Richard T. Crotty Pkwy. (formerly East-West Rd.)	SR 436	Dean Rd.	5.07	New 4-Lane Road	Tech. Rep. 3 page 25	12,407	0	0	0	0	<u>100</u> 100	TIF/Gas Tax Total	ROW	45,800	58,307	Orange Co.
75063	Rouse Rd.	Lake Underhill Rd.	SR 50	1.73	Widen to 4 Lanes	Tech. Rep. 3 page 5	45,080	<u>622</u> 622	<u>0</u>	<u>0</u> 0	<u>0</u>	<u>0</u> 0	Sales Tax/TIF Total	CST	0	45,702	Orange Co.
75024	Taft-Vineland Rd.	Orange Blossom Tr.	Orange Ave.	2.00	Widen to 4 Lanes	Tech. Rep. 3 page 22	2,466	645 <u>2,575</u> 3,220	364 2,880 3,244	0 <u>4,128</u> 4,128		1,000 <u>0</u> 1,000	TIF/Gas Tax <u>TIF</u> Total	PE ROW	20,700	37,488	Orange Co.
75051	Texas Ave.	Oak Ridge Rd.	Holden Ave.	1.50	Widen to 4 Lanes	Tech. Rep. 3 page 25	900	<u>0</u> 0	<u>0</u> 0	0	<u>0</u> 0	346 346	TIF/Gas Tax Total	ROW	22,000	23,246	Orange Co.
75073	Valencia College Ln.	SR 417	Econlockhatchee Tr.	1.04	Widen to 4 Lanes	Tech. Rep. 3 page 23	6,368	<u>917</u> 917	<u>0</u> 0	<u>0</u> 0	<u>0</u> 0	<u>0</u> 0	Private/TIF/Sales Total	PE	6,250	13,535	Orange Co.
75026	Wetherbee Rd.	Balcomb Rd.	Orange Ave.	1.47	Widen to 4 Lanes & Lighting	Tech. Rep. 3 page 6	3,426	3,500 3,500	<u>500</u> 500	<u>0</u> 0	<u>0</u>	<u>0</u> 0	<u>Sales Tax</u> Total	CST	0	7,426	Orange Co.
75028	Wildwood Ave.	International Dr.	Palm Pkwy.	1.63	New 4-Lane Road, Bridge, & Lighting	Tech. Rep. 3 page 6	20,627	400 400	<u>0</u>	<u>0</u> 0	<u>0</u>	<u>0</u> 0	<u>TIF</u> Total	CST	0	21,027	Orange Co.
75035	Wildwood Ave.	Palm Pkwy.	Apopka-Vineland Rd.	1.07	New 4-Lane Road	Tech. Rep. 3 page 6	0	<u>0</u> 0	<u>0</u>	3,400 3,400	3,400 3,400	<u>0</u> 0	<u>TIF</u> Total	CST	0	6,800	Orange Co.
75064	Woodbury Rd.	Lake Underhill Rd.	SR 50	1.50	New 4-Lane Road	Tech. Rep. 3 page 3	4,261	<u>0</u> 0	<u>0</u>	<u>0</u> 0	<u>0</u>	2,000 2,000	<u>TIF</u> Total	PE	18,400	24,661	Orange Co.
75074	Caneel Bay Blvd.	Crosston Cr.	Orange/Osceola Co. Line	0.27	New 2-Lane Road	Tech. Rep. 3 page 6	Φ	<u>0</u>	<u>0</u>	<u>0</u>	<u>0</u>	<u>0</u>	<u>DRI</u> Total	CST	0	Φ	Orange Co.

⁽¹⁾ The Caneel Bay Blvd. project is being funded by a developer under a Development of Regional Impact (DRI). The funding amounts are not included in Orange County's Capital Improvement Program.

MetroPlan Orlando Transportation Improvement Program Locally Funded Highway Projects City of Orlando

			Project Descripti	on			Historic				Project St	5-2018/19 atus and Cos	t		Estimated		
Project Number	Project Name or Designation	From	То	Length (Miles)	Work Description	2040 LRTP Reference	Cost Prior to 2014/15 (\$000's)	2014/15	2015/16	2016/17		2018/19	Funding Sources	Project Phases	Future Cost After 2018/19 (\$000's)	Total Project Cost (\$000's)	Responsible Agency
75075	Grand National Dr./ Greenbriar Pkwy.	Oak Ridge Rd.	Sand Lake Rd.	1.70	Realign & Widen to 4 lanes Φ	Tech. Rep. 3 page 23	1,200	1,000 1,000	<u>0</u> 0	<u>0</u> 0	<u>0</u>	<u>0</u> 0	<u>IFT</u> Total	PE	10,000	12,200	Orlando
75076	Boggy Creek Rd.	Jetport Dr.	SR 417	6.50	Widen to 4 Lanes	Tech. Rep. 3 page 22	0	<u>150</u> 150	1,000 1,000	<u>0</u> 0		<u>0</u>	<u>IFT</u> Total	PE	40,072	41,222	Orlando
75077	Augusta National Dr.	SR 15 (Hoffner Ave.)	Bent Pine Dr.	0.25	New 2 Lane Road ⊙	Tech. Rep. 3 page 25	200	<u>400</u> 400	1,000 1,000	<u>0</u> 0		<u>0</u>	<u>IFT</u> Total	PE/ROW	1,500	3,100	Orlando
75033	Pres Barack Obama Pkwy. (formerly Mission Rd. Ext.)	Metrowest Blvd.	Old Winter Garden Rd.	2.00	New 4-Lane Road & New 2 - Lane Road Extension ⊙	Tech. Rep. 3 page 25	2,000	<u>0</u> 0	<u>0</u> 0	1,000 1,000		<u>0</u> 0	<u>IFT</u> Total	PE/ROW	14,000	17,000	Orlando
75065	Boone Ave Extension	Anderson St.	Sylvia Ln.	0.13	New 2 Lane Road	Tech. Rep. 3 page 25	2,384	800 800	<u>0</u> 0	<u>0</u> 0	<u>0</u> 0	<u>0</u> 0	<u>IFT</u> Total	PE/ROW	1,400	4,584	Orlando
75078	Hazeltine National Dr.	Goldenrod Rd.	Narcoossee Rd.	1.10	New 4-Lane Road ⊙	Tech. Rep. 3 page 25	0	<u>150</u> 150	<u>0</u>	<u>0</u>	<u>0</u> 0	<u>0</u> 0	<u>IFT</u> Total	PE/ROW	2,710	2,860	Orlando
75080	Terry Ave.	Washington St.	Colonial Dr.	0.70	New 2 Lane Road ⊙	Tech. Rep. 3 page 25	0	<u>0</u> 0	<u>200</u> 200	<u>0</u> 0		<u>0</u> 0	<u>IFT</u> Total	PE/ROW	2,200	2,400	Orlando
75081	Narcoossee Rd.	Goldenrod Rd.	Lee Vista Blvd.	1.00	Widen to 4 Lanes ©	Tech. Rep. 3 page 3	0	6,000 6,000	<u>0</u> 0	<u>0</u> 0	<u>0</u> 0	<u>0</u> 0	<u>IFT</u> Total	PE/ROW	6,000	12,000	Orlando
75082	Econlockhatchee Tr.	Lee Vista Blvd.	Orlando City Limits	2.30	Widen to 4 Lanes ©	Tech. Rep. 3 page 22	0	0 <u>0</u> 0	1,250 <u>0</u> 1,250	0 <u>14,600</u> 14,600		0 <u>0</u> 0	IFT <u>IFT</u> Total	PE CST	0	15,850	Orlando

[•] Project includes bike lanes and sidewalks.

MetroPlan Orlando Transportation Improvement Program <u>Locally Funded Highway Projects</u> Central Florida Expressway Authority

			Project Description	n			Historic Cost			Pr	oject Sta	5-2018/19 atus and C 000's)			Estimated Future	Total	
Project Number	Project Name or Designation	From	То	Length (Miles)	Work Description	2040 LRTP Reference	Prior to 2014/15 (\$000's)	2014/15	2015/16	2016/17	2017/18	2018/19	Funding Sources	Project Phases	Cost After 2018/19 (\$000's)	Project Cost (\$000's)	Responsible Agency
99074 SIS Project	SR 417	SR 552/Curry Ford Rd.	Lake Underhill Rd.	1.60	Widen to 6 Lanes	Tech. Rep. 3 page 35	7,053	<u>7,076</u> 7,076	<u>0</u> 0	<u>0</u>	<u>0</u> 0	<u>0</u> 0	<u>CF</u> Total	CST	0	14,129	CFX
99092 SIS Project	SR 417	Econlockhatchee Tr.	Orange/Seminole Co. Line	2.30	Widen to 6 Lanes	Tech. Rep. 3 page 4	0	<u>0</u> 0	<u>0</u>	<u>0</u> 0	<u>0</u>	<u>1,708</u> 1,708	<u>CF</u> Total	PE	TBD	TBD	CFX
99093 SIS Project	SR 408	Good Homes Rd.	E of Hiawassee Rd.		Widen to 8 Lanes	Tech. Rep. 3 page 4	0	<u>775</u> 775	<u>4,611</u> 4,611	11,788 11,788	<u>0</u>	<u>0</u> 0	<u>CF</u> Total	PE/CST	0	17,174	CFX
99094 SIS Project	SR 408	SR 417	Alafaya Tr.	3.00	Widen to 8 Lanes	Tech. Rep. 3 page 4	0	<u>1,064</u> 1,064	<u>1,064</u> 1,064	<u>0</u> 0	<u>11</u> 11		<u>CF</u> Total	PE/Partial CST	TBD	TBD	CFX
99095 SIS Project	SR 528	Narcoossee Rd.	SR 417	1.90	Widen to 8 Lanes	Tech. Rep. 3 page 30	0	<u>0</u> 0	<u>0</u>	<u>0</u>	<u>0</u>	<u>1,008</u> 1,008	<u>CF</u> Total	PE	TBD	TBD	CFX
99096 SIS Project	SR 528	at SR 436			Bridge Deck Replacement	Tech. Rep. 2 page 33	0	358 358	<u>5,044</u> 5,044	<u>0</u>	<u>0</u> 0	<u>0</u> 0	<u>CF</u> Total	PE/CST	0	5,402	CFX
99097 SIS Project	SR 528	at Econlockhatchee River			Bridge Repair	Tech. Rep. 2 page 33	0	<u>490</u> 490	<u>1,147</u> 1,147		<u>0</u>		<u>CF</u> Total	PE/CST	0	1,637	CFX
99026 SIS Project	Misc. Safety, Guardrail, Drainage & Roadway Lighting	Systemwide			Miscellaneous Upgrades	Tech. Rep. 2 page 33	4,400	600 600	<u>400</u> 400	400 400	<u>800</u> 800	800 800	<u>CF</u> Total	PE/CST	TBD	TBD	CFX
99098 SIS Project	SR 408	SR 436	Chickasaw Tr.	2.00	Landscaping	Tech. Rep. 2 page 33	0	<u>156</u> 156	<u>115</u> 115	<u>0</u> 0	<u>0</u> 0	<u>0</u> 0	<u>CF</u> Total	Maintenance	0	271	CFX
99099 SIS Project	SR 417	at SR 528			Ramp Improvements	Tech. Rep. 2 page 33	0	922 922	<u>1,680</u> 1,680	<u>0</u>	<u>0</u> 0		<u>CF</u> Total	PE/CST	0	2,602	CFX
99100 SIS Project	SR 429	at CR 535			Add Deceleration Lane	Tech. Rep. 2 page 33	0	<u>1,265</u> 1,265	<u>0</u> 0		<u>0</u> 0	<u>0</u> 0	<u>CF</u> Total	PE/CST	0	1,265	CFX
99101 SIS Project	SR 528 ROW Corridor				Right of Way	Tech. Rep. 3 page 30	0	12,000 12,000	<u>0</u> 0	<u>0</u>	<u>0</u>		<u>CF</u> Total	ROW	0	12,000	CFX
99101 SIS Project	SR 528 Additional Parcels				Right of Way	Tech. Rep. 3 page 30	0	16,000 16,000	<u>0</u> 0		<u>0</u> 0		<u>CF</u> Total	ROW	0	16,000	CFX
99102 SIS Project	SR 451	at US 441			Landscaping	Tech. Rep. 2 page 33	0	<u>40</u> 40	<u>22</u> 22	<u>0</u>	<u>0</u>	<u>0</u> 0	<u>CF</u> Total	Maintenance	0	62	CFX
99103 SIS Project	SR 429	at SR 414			Landscaping	Tech. Rep. 2 page 33	0	<u>429</u> 429	<u>20</u> 20	10 10	<u>0</u>		<u>CF</u> Total	PE/Installation Maintenance	0	459	CFX
99022	John Land Apopka Expy.	N of US 441	Boy Scout Rd.	3.03	Landscaping	Tech. Rep. 2 page 33	0	<u>1,307</u> 1,307	<u>21</u> 21	<u>21</u> 21	<u>21</u> 21	<u>0</u> 0	<u>CF</u> Total	PE/Installation Maintenance	0	1,370	CFX
99104 SIS Project	SR 408 Eastern Extension	Challenger Pkwy.	SR 520	7.30	New 4-Lane Expressway	Tech. Rep. 3 page 30	0	340 340	<u>1,335</u> 1,335	330 330	1,500 1,500	<u>0</u> 0	<u>CF</u> Total	PD&E/ Line & Grade	0	3,505	CFX
99105 SIS Project	Wekiva Pkwy Section 1A	US 441 Interchange	N of Ponkan Rd.	2.30	New 4-Lane Expressway Amendment 1/7/15	Tech. Rep. 3 page 5	0	2,110 21,633 <u>14,319</u> 38,062	5,528 0 <u>40,876</u> 46,404	0	0 0 <u>0</u> 0	0 0 <u>0</u> 0	CF TIFIA <u>CF</u> Total	PE ROW CST	0	97,483	CFX

MetroPlan Orlando Transportation Improvement Program <u>Locally Funded Highway Projects</u> Central Florida Expressway Authority

			Project Description	on			Historic Cost			F	Project Sta	5-2018/19 atus and Co 000's)	st		Estimated Future	Total	
Project Number	Project Name or Designation	From	То	Length (Miles)	Work Description	2040 LRTP Reference	Prior to 2014/15 (\$000's)	2014/15	2015/16	2016/17	2017/18	2018/19	Funding Sources	Project Phases	Cost After 2018/19 (\$000's)	Project Cost (\$000's)	Responsible Agency
99078 SIS Project	Wekiva Pkwy Section 1B	N of Ponkan Rd.	N of Kelly Park Rd.	2.30	New 4-Lane Expressway Amendment 1/7/15	Tech. Rep. 3 page 5	4,562	3,375 21,182 <u>10,173</u> 34,730	5,436 0 <u>40,692</u> 46,128	1,359 0 <u>10,173</u> 11,532	0 0 <u>0</u> 0	0 0 <u>0</u> 0	CF TIFIA <u>CF</u> Total	PE ROW CST	0	96,952	CFX
99079 SIS Project	Wekiva Pkwy Section 2B	N of Kelly Park Rd.	E of CR 437	2.00	New 4-Lane Expressway Amendment 1/7/15	Tech. Rep. 3 page 5	6,438	2,916 29,902 0 <u>0</u> 32,818	2,961 14,951 23,750 <u>0</u> 41,662	5,900 0 31,641 <u>15,499</u> 53,040	2,950 0 23,750 <u>0</u> 26,700	0 0 0 <u>0</u>	CF TIFIA CF <u>TIFIA</u> Total	PE ROW CST CST	0	160,658	CFX
99080 SIS Project	Wekiva Pkwy Section 2A	E of CR 437	E of Mt. Plymouth Rd.	2.00	New 4-Lane Expressway Amendment 1/7/15	Tech. Rep. 3 page 5	2,750	424 2,706 0 <u>0</u> 3,130	2,227 2,706 7,401 <u>0</u> 12,334	4,432 0 0 29,604 34,036	1,252 0 4,697 <u>2,704</u> 8,653	0 0 0 <u>0</u>	CF TIFIA CF <u>TIFIA</u> Total	PE ROW CST CST	0	60,903	CFX
99081 SIS Project	Wekiva Pkwy Section 2C	Orange/Lake Co. Line	SR 46 E of Round Lake Rd.	1.30	New 4-Lane Expressway Amendment 1/7/15	Tech. Rep. 3 page 5	1,352	1,400 3,150 0 <u>0</u> 4,550	0 <u>0</u>	6,228 0 2,236 46,508 54,972	3,259 0 24,765 <u>0</u> 28,024	0 0 0 <u>0</u>	CF TIFIA CF <u>TIFIA</u> Total	PE ROW CST CST	0	92,059	CFX
99082 SIS Project	SR 429/Wekiva Pkwy.	US 441	E of Mt. Plymouth Rd. & NW to SR 46		New 4-Lane Expressway (Right of Way)	Tech. Rep. 3 page 5	49,109	50,317 50,317	20,344 20,344	16,062 16,062	<u>6,605</u> 6,605	6,051 6,051	<u>CF</u> Total	ROW	0	148,488	CFX
99106 SIS Project	Wekiva Pkwy. Gantries				New 4-Lane Expressway	Tech. Rep. 3 page 5	0	<u>173</u> 1 73	939 939	939 939	<u>0</u>	4,238 4,238	<u>CF</u> Total	PE/CST	0	6,289	CFX
99023 SIS Project	SR 408	at SR 417 (Phase 1)		1.21	Add Ramps, Mill & Resurface	Tech. Rep. 3 page 4	7,853	<u>6,169</u> 6,169	24,436 24,436	<u>0</u> 0	<u>0</u>	<u>0</u> 0	<u>CF</u> Total	PE/CST	0	38,458	CFX
99043 SIS Project	SR 429/Western Expy.	at Schofield Rd.			Add New Interchange	Tech. Rep. 3 page 5	171	<u>11,999</u> 11,999	311 311	<u>0</u> 0	<u>0</u>	<u>0</u> 0	<u>CF</u> Total	CST	0	12,481	CFX
99083 SIS Project	SR 417	at Boggy Creek Rd. Ph. 3			Add System Interchange	Tech. Rep. 3 page 4	27,924	31,724 31,724	<u>16,652</u> 16,652	<u>0</u> 0	<u>0</u>	<u>0</u> 0	<u>CF</u> Total	CST	0	76,300	CFX
99046 SIS Project	SR 417	at Florida's Turnpike (Partial)			Add New Interchange	Tech. Rep. 3 page 30	23,373	14,266 14,266	<u>0</u> 0	<u>0</u> 0	<u>0</u>	<u>0</u> 0	<u>CF</u> Total	CST	0	37,639	CFX
99107 SIS Project	SR 528	at Innovation Way			Add New Interchange	Tech. Rep. 3 page 5	0	<u>19,797</u> 19,797	39,676 39,676	<u>1,551</u> 1,551	<u>0</u> 0	<u>0</u> 0	<u>CF</u> Total	Design/Build	0	61,024	CFX
99108 SIS Project	SR 408	at I-4 Ultimate			Reconstruct Interchange	Tech. Rep. 2 page 11	0	<u>250</u> 250	<u>500</u> 500	<u>500</u> 500	75,500 75,500	75,500 75,500	<u>CF</u> Total	Contribution	0	152,250	CFX
99015 SIS Project	SR 528	Boggy Creek Rd.	SR 436	2.10	Demolish Existing Mainline Toll Plaza	Tech. Rep. 4 page 33	51,416	18,298 18,298	26,507 26,507	134 134	<u>0</u> 0	0	<u>CF</u> Total	CST	0	96,355	CFX
99049 SIS Project	Toll Collection System Upgrade & Replacement				Upgrade/Replace System	Tech. Rep. 4 page 33	19,731	<u>4,101</u> 4,101	<u>6,136</u> 6,136	27,796 27,796	29,738 29,738	8,891 8,891	<u>CF</u> Total	Upgrade/ Replace	0	96,393	CFX

Note: For the Wekiva Pkwy. projects on Sections 1A, 1B, 2B, 2A and 2C, the funding plan shown is based upon the receipt by CFX of the approval of TIFIA funding equaling \$193,695,000 in FY 2014/15, TIFIA funding distribution to CFX as of July 1, 2018 and TIFIA funding payback from CFX from FY 2018/19 through FY 2048/49.

March 2015

MetroPlan Orlando Transportation Improvement Program <u>Locally Funded Highway Projects</u> Central Florida Expressway Authority

			Project Descriptio	n			Historic Cost			P	roject Sta	5-2018/19 atus and Co 000's)	st		Estimated Future	Total	
Project Number	Project Name or Designation	From	То	Length (Miles)	Work Description	2040 LRTP Reference	Prior to 2014/15 (\$000's)	2014/15	2015/16	2016/17	2017/18	2018/19	Funding Sources	Project Phases	Cost After 2018/19 (\$000's)	Project Cost (\$000's)	Responsible Agency
99054 SIS Project	Miscellaneous ITS Projects				System Upgrades and Equipment	Tech. Rep. 4 page 33	30,557	6,752 6,752	<u>5,458</u> 5,458	2,579 2,579	<u>171</u> 171	<u>513</u> 513	<u>CF</u> Total	PE/CST	0	46,030	CFX
99055 SIS Project	Miscellaneous Signing	Systemwide			Signing & Pavement Markings	Tech. Rep. 2 page 33	1,500	<u>150</u> 150	<u>150</u> 150	<u>150</u> 150	<u>150</u> 150	<u>150</u> 150	<u>CF</u> Total	PE/CST	0	2,250	CFX
99070 SIS Project	Trailblazer Upgrades	Systemwide			Signing	Tech. Rep. 2 page 33	1,977	<u>1,040</u> 1,040	<u>600</u> 600	600 600	<u>500</u> 500	1,000 1,000	<u>CF</u> Total	PE/CST	0	5,717	CFX
99109 SIS Project	E-PASS Logo Replacement	Systemwide			Signing	Tech. Rep. 2 page 33	0	<u>155</u> 15 5	2,131 2,131	<u>0</u> 0	<u>0</u> 0	<u>0</u> 0	<u>CF</u> Total	PE/CST	0	2,286	CFX
99110 SIS Project	Ramp Striping & Option Lane Arrows	Systemwide			Signing	Tech. Rep. 2 page 33	0	<u>569</u> 569	<u>0</u> 0	<u>0</u> 0	<u>0</u> 0	<u>0</u> 0	<u>CF</u> Total	CST	0	569	CFX
99111 SIS Project	SR 429	Seidel Rd.	CR 535	8.40	Guide Sign Upgrades	Tech. Rep. 2 page 33	0	2,092 2,092	<u>0</u> 0	<u>0</u> 0	<u>0</u> 0	<u>0</u> 0	<u>CF</u> Total	CST	0	2,092	CFX
99112 SIS Project	Sign Panel Replacement Projects	Systemwide			Signing	Tech. Rep. 2 page 33	0	1,299 1,299	1,868 1,868	2,257 2,257	<u>597</u> 597	1,139 1,139	<u>CF</u> Total	PE/CST	0	7,160	CFX
99113 SIS Project	Central Florida Expressway Authority Logo Replacement	Systemwide			Signing	Tech. Rep. 2 page 33	0	<u>1,802</u> 1,802	<u>0</u> 0	0	<u>0</u> 0	<u>0</u> 0	<u>CF</u> Total	PE/CST	0	1,802	CFX
99114 SIS Project	SR 417	SR 50	Orange/Seminole Co. Line	3.50	Resurfacing	Tech. Rep. 2 page 33	0	6,031 6,031	2,850 2,850	<u>0</u> 0	<u>0</u> 0	<u>0</u> 0	<u>R&R</u> Total	PE/CST	0	8,881	CFX
99071 SIS Project	SR 417	International Dr.	Moss Park Rd.	17.00	Resurfacing	Tech. Rep. 2 page 33	0	9,125 9,125	21,778 21,778	0	<u>0</u> 0	<u>0</u> 0	<u>R&R</u> Total	PE/CST	0	30,903	CFX
99115 SIS Project	SR 408	Econ River Bridge	Rouse Rd.	1.50	Resurfacing	Tech. Rep. 2 page 33	0	2,652 2,652	1,205 1,205	<u>0</u> 0	<u>0</u> 0	<u>0</u> 0	<u>R&R</u> Total	PE/CST	0	3,857	CFX
99089 SIS Project	SR 408	SR 50 (West)	1-4	8.10	Resurfacing	Tech. Rep. 2 page 33	0	<u>0</u> 0	<u>0</u> 0	<u>0</u> 0	1,103 1,103	17,042 17,042	<u>R&R</u> Total	PE/CST	0	18,145	CFX
99088 SIS Project	SR 429	Seidel Rd.	CR 535	8.40	Resurfacing	Tech. Rep. 2 page 33	0	<u>0</u> 0	<u>0</u> 0	<u>0</u> 0	929 929	17,442 17,442	<u>R&R</u> Total	PE/CST	0	18,371	CFX
99090 SIS Project	SR 528	SR 436	SR 520 (East) SR 417 (South)	21.70	Resurfacing	Tech. Rep. 2 page 33	0	<u>0</u> 0	<u>0</u> 0	<u>0</u> 0	<u>0</u> 0	11,126 11,126	<u>R&R</u> Total	PE/Partial CST	TBD	TBD	CFX
99091 SIS Project	Miscellaneous Resurfacing Projects	Systemwide			Resurfacing	Tech. Rep. 2 page 33	0	3,042 3,042	<u>200</u> 200	250 250	300 300	250 250	<u>R&R</u> Total	PE/CST	0	4,042	CFX
99058 SIS Project	Miscellaneous Drainage, Fencing, Bridge Repair, Roof Relacement, etc.	Systemwide			Renewal/Replacement Projects	Tech. Rep. 2 page 33	0	5,235 5,235	2,405 2,405	2,288 2,288	1,240 1,240	3,450 3,450	<u>R&R</u> Total	PE/CST	0	14,618	CFX
99059 SIS Project	Miscellaneous Landscape Projects	Systemwide			Landscaping	Tech. Rep. 2 page 33	3,871	<u>1,266</u> 1,266	<u>720</u> 720	750 750	<u>750</u> 750	800 800	<u>CF</u> Total	PE/CST	0	8,157	CFX
99073	Goldenrod Rd.	Cargo Rd.	Narcoossee Rd.	2.40	Resurfacing	Tech. Rep. 2 page 33	748	4,353 4,353	<u>0</u> 0	<u>0</u> 0	1,002 1,002	<u>0</u> 0	<u>NSP</u> Total	CST	0	6,103	CFX

MetroPlan Orlando Transportation Improvement Program Locally Funded Highway Projects Osceola County

			Project Description	on			Historic				oject Sta	5-2018/19 atus and Cos	st		Estimated		
Project Number	Project Name or Designation	From	То	Length (Miles)	Work Description	2040 LRTP Reference	Cost Prior to 2014/15 (\$000's)	2014/15	2015/16	2016/17 20		2018/19	Funding Sources	Project Phases	Future Cost After 2018/19 (\$000's)	Total Project Cost (\$000's)	Responsible Agency
92041	Bill Beck Blvd.	Osceola Pkwy.	Fortune Rd./ Boggy Creek Rd.	0.80	New 4-Lane Road	Tech. Rep. 3 page 25	638	<u>0</u> 0	<u>0</u> 0	<u>0</u>	<u>0</u> 0	7,981 7,981	<u>LFS</u> Total	PD&E ROW/CST	0	8,619	Osceola Co.
92042	Simpson Rd./ Boggy Creek Rd. Phase I	Myers Rd.	Orange/Osceola Co. Line	1.68	Widen to 4 Lanes	Tech. Rep. 3 page 28	3,678	3,282 3,282			<u>0</u> 0	9,198 9,198	<u>LFS</u> Total	ROW/CST	0	19,858	Osceola Co.
92043	Simpson Rd./ Boggy Creek Rd. Phase II	Hilliard Isle Rd.	Myers Rd.	1.40	Widen to 4 Lanes	Tech. Rep. 3 page 28	1,563	<u>0</u> 0	<u>0</u> 0		<u>0</u> 0	12,082 12,082	<u>LFS</u> Total	PE/ROW/CST	0	13,645	Osceola Co.
92078	Buenaventura Blvd.	Osceola Pkwy.	Buttonwood Dr.	1.40	Widen to 6 Lanes	Tech. Rep. 3 page 26	0	0 <u>0</u> 0	0 <u>0</u> 0	<u>0</u>	<u>0</u> 0 0	893 <u>6,107</u> 7,000	GCOF <u>LOST</u> Total	PE ROW/CST	0	7,000	Osceola Co.
92070	Canoe Creek Rd.	US 192	Deer Run Rd.	1.34	Widen to 4 Lanes	Tech. Rep. 3 page 25	11	<u>0</u> 0	0	<u>0</u> 0	<u>0</u> 0	18,674 18,674	<u>LFS</u> Total	PE/PD&E ROW/CST	0	18,685	Osceola Co.
92079	Carroll St.	John Young Pkwy.	Michigan Ave.	1.51	Widen to 5 Lanes	Tech. Rep. 3 page 25	351	900 <u>0</u> 900	0	0 <u>0</u> 0	0 <u>3,540</u> 3,540	0 <u>5,310</u> 5,310	GCOF GCOF Total	PE/PD&E ROW/CST	0	10,101	Osceola Co.
92077	Westside Blvd.	Florence Villa Grove Rd.	Bella Cita Blvd.	3.00	2-Lane Paving	Tech. Rep. 2 page 33	0	<u>0</u> 0	<u>0</u> 0		<u>0</u> 0	2,600 2,600	<u>LFS</u> Total	PE/ROW/CST	0	2,600	Osceola Co.
92080	Hoagland Blvd.	US 17/92	5th St.	2.61	Widen to 4 Lanes/Realignment	Tech. Rep. 3 page 26	4,367	<u>0</u> 0	<u>0</u> 0		<u>0</u> 0	47,503 47,503	<u>LOST</u> Total	PE/ROW/CST	0	51,870	Osceola Co.
92071	Neptune Road Phase II	Partin Settlement Rd.	Old Canoe Creek Rd.	3.49	Widen to 4 Lanes	Tech. Rep. 3 page 25	1,783	<u>0</u> 0	<u>0</u> 0	<u>0</u> 0	<u>0</u> 0	64,257 64,257	<u>LFS</u> Total	PE/ROW/CST	0	66,040	Osceola Co.
92072	Neptune Road Phase III	Old Canoe Creek Rd.	US 192/441	0.49	Widen to 4 Lanes	Tech. Rep. 3 page 25	411	<u>0</u> 0	<u>0</u> 0	<u>0</u> 0	<u>0</u> 0	9,082 9,082	<u>LFS</u> Total	PE/ROW/CST	0	9,493	Osceola Co.
92073	Old Canoe Creek Rd.	Kissimmee Park Rd.	Canoe Creek Rd.	2.23	Widen to 4 Lanes	Tech. Rep. 3 page 25	1,934	<u>0</u> 0	<u>0</u> 0	_	<u>0</u> 0	26,939 26,939	<u>LFS</u> Total	PE/ROW/CST	0	28,873	Osceola Co.
92085	Osceola Parkway Phase II	Buenaventura Blvd.	Boggy Creek Rd	2.70	Widen to 4 Lanes	Tech. Rep. 3 page 7	1,850	9,853 9,853	10,988 10,988	<u>0</u> 0	<u>0</u> 0	<u>0</u>	<u>LFS</u> Total	CST	0	22,691	Osceola Co.
92082	Poinciana Blvd. Phase IV	Pleasant Hill Rd.	Crescent Lakes Way	5.80	Widen to 4 Lanes	Tech. Rep. 3 page 25	0	<u>0</u> 0	<u>5,000</u> 5,000	<u>0</u>	<u>0</u> 0	<u>0</u> 0	<u>LOST</u> Total	PE/CST	0	5,000	Osceola Co.
92064	Shady Ln.	Partin Settlement Rd.	US 192	0.55	Widen to 5 Lanes	Tech. Rep. 3 page 25	631	0 <u>0</u> 0	0 <u>0</u> 0	300 <u>0</u> 300	0 <u>0</u> 0	0 <u>14,756</u> 14,756	LFS <u>LFS</u> Total	PD&E/PE ROW/CST	0	15,687	Osceola Co.
92075	Simpson Rd.	US 192/441	Fortune Rd	0.43	Widen to 4 Lanes	Tech. Rep. 3 page 28	1,203	<u>0</u> 0	<u>0</u> 0	<u>0</u>	<u>0</u> 0	8,259 8,259	<u>LFS</u> Total	PE/ROW/CST	0	9,462	Osceola Co.
92033	Sinclair Rd.	Goodman Rd.	Tradition Blvd.	1.40	New 4-Lane Road	Tech. Rep. 3 page 25	801	<u>0</u> 0	<u>0</u> 0	<u>0</u>	2,300 2,300	<u>0</u> 0	<u>LFS</u> Total	PE/ROW/CST	0	3,101	Osceola Co.

Note: All projects include sidewalks and non-designated bike lanes with the exception of the Goodman Road project.

MetroPlan Orlando Transportation Improvement Program Locally Funded Highway Projects Osceola County

			Project Description	on			Historic			ſ	Project St	5-2018/19 atus and C			Estimated		
Project Number	Project Name or Designation	From	То	Length (Miles)	Work Description	2040 LRTP Reference	Cost Prior to 2014/15 (\$000's)	2014/15	2015/16	2016/17		2018/19	Funding Sources	Project Phases	Future Cost After 2018/19 (\$000's)	Total Project Cost (\$000's)	Responsible Agency
92067	Southport Connector	Cypress Pkwy.	Canoe Creek Rd.	13.00	New 4-Lane Limited Access Roadway	Tech. Rep. 3 page 30	505	<u>0</u> 0	<u>0</u> 0	1,800 1,800	<u>0</u> 0	3,500 3,500	LOST Total	PD&E/PE	TBD	TBD	Osceola Co.
92089	Reaves Rd.	Pleasant Hill Rd.	Lake Toho	1.20	New 2 Lane Facility	Tech. Rep. 3 page 25	0	<u>0</u> 0	<u>0</u> 0	<u>0</u> 0	<u>0</u> 0	9,163 9,163	<u>LFS</u> TOTAL	PE/ROW/CST	0	9,163	Osceola Co.
92090	Hickory Tree Rd.	Deer Run Rd.	US 192/441 (West)	4.43	Widen to 4 Lanes	Tech. Rep. 3 page 26	0	<u>0</u> 0	<u>0</u> 0	<u>0</u> 0	<u>0</u> 0	38,967 38,967	<u>LFS</u> TOTAL	PE/ROW/CST	0	38,967	Osceola Co.
92091	Orange Ave.	Osceola Pkwy.	Orange/Osceola Co. Line	0.81	Widen to 4 Lanes/Realignment	Tech. Rep. 3 page 25	0	<u>0</u> 0	<u>0</u> 0	<u>0</u> 0	<u>0</u> 0	10,419 10,419	<u>LFS</u> TOTAL	PE/ROW/CST	0	10,419	Osceola Co.
92092	Fortune Road Ext.	Neptune Rd.	US 192/441	0.91	New 2 Lane Facility	Tech. Rep. 3 page 29	0	<u>0</u> 0	<u>0</u> 0	<u>0</u> 0	<u>0</u> 0	6,246 6,246	<u>LFS</u> TOTAL	PE/ROW/CST	0	6,246	Osceola Co.
92093	TNR Access Rd.	US 441	end of property	3.50	New 2 Lane Facility	Tech. Rep. 3 page 29	0	<u>0</u> 0	<u>0</u> 0	<u>0</u> 0	<u>0</u> 0	<u>5,125</u> <u>5,125</u>	<u>LFS</u> TOTAL	PE/ROW/CST	0	5,125	Osceola Co.
92094	Partin Settlement Bridge	Aeronatutical Dr.	US 192/441		Replace Bridge	Tech. Rep. 2 page 33	0	<u>0</u> 0	<u>0</u> 0	<u>0</u> 0	<u>0</u> 0	2,142 2,142	<u>LFS</u> TOTAL	PE/ROW/CST	0	2,142	Osceola Co.
92095	Old Vineland Rd.	US 192 (west)	US 192 (east)	1.33	New 2 Lane Facility	Tech. Rep. 3 page 26	0	<u>0</u> 0	<u>0</u> 0	<u>0</u> 0	<u>0</u> 0	29,044 29,044	<u>LFS</u> TOTAL	PE/ROW/CST	0	29,044	Osceola Co.

MetroPlan Orlando Transportation Improvement Program Locally Funded Highway Projects Reedy Creek Improvement District

			Project Description	on			Historic			2014/15-2018/19 Project Status and C			Estimated		
							Cost Prior to			(\$000's)			Future Cost After	Total Project	
Project Number	Project Name or Designation	From	То	Length (Miles)	Work Description	2040 LRTP Reference	2014/15 (\$000's)	2014/15	2015/16 2016/17	2017/18 2018/19	Funding Sources	Project Phases	2018/19 (\$000's)	Cost (\$000's)	Responsible Agency
RCID-1	SR 536 Slip Ramp	SR 536 W of I-4	Buena Vista Dr.	0.59	New Single Lane Ramp	Tech. Rep. 2 page 33	1,207	<u>2,172</u> 2,172		0 0 0	<u>RCID</u> Total	CST	0	3,379	RCID

MetroPlan Orlando Transportation Improvement Program Locally Funded Highway Projects Seminole County

			Project Descripti	ion			Historic				2014/15- Project Stati	us and Cos	st		Estimated		
Project Number	Project Name or Designation	From	To	Length (Miles)	Work Description	2040 LRTP Reference	Cost Prior to 2014/15 (\$000's)	2014/15	2015/16 201	6/17	2017/18 2		Funding Sources	Project Phases	Future Cost After 2018/19 (\$000's)	Total Project Cost (\$000's)	Responsible Agency
77003	Dean Rd.	Orange/Seminole Co. Line	SR 426	1.10	Widen to 4 Lanes♥	Tech. Rep. 3 page 8	15,482	340 340	<u>0</u> 0	<u>0</u> 0	<u>0</u> 0	<u>0</u> 0	<u>Sales Tax</u> Total	CST	0	15,822	Seminole Co.
77005	Wymore Rd.	Lake Destiny Dr.	Spring Lake Blvd.	0.93	Bicycle/Pedestrian & Stormwater Improvements	Overview page 46	4,216	7,852 <u>500</u> 8,352	<u>0</u>	0 <u>0</u> 0	0 <u>0</u> 0	0 <u>0</u> 0	LOGT/RIF/OCST Sales Tax Total	CST CST	0	12,568	Seminole Co.
77006	New Oxford Rd.	SR 436	US 17/92	1.00	Widen to 4 Lanes & Roadway Extension ⊕	Tech. Rep. 3 page 29	8,200	4,000 4,000	<u>0</u> 0	<u>0</u>	<u>0</u>	<u>0</u> 0	OCST Total	CST	0	12,200	Seminole Co.
77007	SR 46A/W. 25th St.	W of Club Rd.	E of Hartwell Ave.		Safety/Stormwater Improvements/ Widen Road/Add Turn Lanes/ Curb & Gutter	Tech. Rep. 4 page 33	1,560	50 900 425 <u>514</u> 1 ,889	0 0 <u>0</u>	0 0 0 0	0 0 0 <u>0</u>	0 0 0 0	LAP/Grant OCST Sales Tax <u>LAP/Grant</u> Total	PE ROW CST CST	0	3,449	Seminole Co.

[•] Project includes bicycle lanes and sidewalk facilities.

Section VI

MetroPlan Orlando Transportation Improvement Program Aviation Projects

Greater Orlando Aviation Authority

FDOT Financial				Historic Cost Prior to		Proj∈		-2018/19 & Cost (\$	000s)		Estimated Future Cost After	Total Project	Consistent with
Management Number	Airport/Responsible Agency	Project Description	2040 LRTP Reference	2014/15 (\$000's)	2014/15	2015/16	2016/17	2017/18	2018/19	Funding Sources	2018/19 (\$000's)	Cost (\$000's)	Airport Master Plans?
4097911	Orlando Executive Airport/ Greater Orlando Aviation Authority	Construct Hangars	Overview page 8	0	275 <u>3,225</u> 3,500	0 <u>0</u> 0	0 <u>0</u> 0	0 <u>0</u> 0	0 <u>0</u> 0	DDR <u>DPTO</u> Total	0	3,500	Yes
4183181 SIS Project	Orlando International Airport/ Greater Orlando Aviation Authority	Interim Widening of South Access Rd.	Overview page 8	0	7,515 1,678 <u>3,064</u> 12,257	0 0 <u>0</u> 0	0 0 <u>0</u> 0	0 0 <u>0</u> 0	0 0 <u>0</u> 0	DIS DPTO <u>LF</u> Total	0	12,257	Yes
4185141	Orlando Executive Airport/ Greater Orlando Aviation Authority	Taxiway C2 Extension	Overview page 8	0	0 0 <u>0</u> 0	0 0 <u>0</u> 0	0 0 <u>0</u> 0	0 0 <u>0</u> 0	17 313 <u>17</u> 347	DPTO FAA <u>LF</u> Total	0	347	Yes
4312011 SIS Project	Orlando International Airport/ Greater Orlando Aviation Authority	Dowden Rd. Extension	Overview page 8	0	0 <u>0</u> 0	0 <u>0</u> 0	0 <u>0</u> 0	15,000 <u>15,000</u> 30,000	0 <u>0</u> 0	GMR <u>LF</u> Total	0	30,000	Yes
4315871	Orlando Executive Airport/ Greater Orlando Aviation Authority	Aviation Preservation Project	Overview page 8	394	454 251 <u>706</u> 1,411	818 130 <u>948</u> 1,896	329 575 <u>903</u> 1, 807	1,000 0 <u>1,000</u> 2,000	1,000 0 <u>1,000</u> 2,000	DDR DPTO <u>LF</u> Total	0	9,508	Yes
4315881 SIS Project	Orlando International Airport/ Greater Orlando Aviation Authority	Terminal Improvements	Overview page 8	18,587	7,315 766 <u>8,081</u> 16,162	0 0 <u>0</u> 0	0 0 <u>0</u> 0	0 0 <u>0</u> 0	0 0 <u>0</u> 0	DDR DPTO <u>LF</u> Total	0	34,749	Yes
4315891 SIS Project	Orlando International Airport/ Greater Orlando Aviation Authority	Security Improvements	Overview page 8	10	0 500 <u>500</u> 1,000	0 500 <u>500</u> 1,000	500 0 <u>500</u> 1,000	500 0 <u>500</u> 1,000	500 0 <u>500</u> 1,000	DDR DPTO <u>LF</u> Total	0	5,010	Yes
4336201 SIS Project	Orlando International Airport/ Greater Orlando Aviation Authority	FAA Airfield Improvements	Overview page 8	15	2,923 177 <u>3,108</u> 6,208	3,200 0 3,200 6,400	3,000 0 <u>3,000</u> 6,000	3,000 0 <u>3,000</u> 6,000	2,615 0 <u>2,615</u> 5,230	DDR DPTO <u>LF</u> Total	0	29,853	Yes

Greater Orlando Aviation Authority

FDOT Financial				Historic Cost Prior to		Pro	2014/15 ject Status	-2018/19 & Cost (\$0	000s)		Estimated Future Cost After	Total Project	Consistent with
Management Number	Airport/Responsible Agency	Project Description	2040 LRTP Reference	2014/15 (\$000's)	2014/15	2015/16	2016/17	2017/18	2018/19	Funding Sources	2018/19 (\$000's)	Cost (\$000's)	Airport Master Plans?
4353111 SIS Project	Orlando International Airport/ Greater Orlando Aviation Authority	Terminal Capacity Improvements	Overview page 8		0 <u>0</u>	6,000 <u>6,000</u>		5,850 <u>5,850</u>	5,099 <u>5,099</u>	DDR <u>LF</u>			Yes
	-			0	0	12,000		11,700	10,198	Total	0	45,498	
4353121 SIS Project	Orlando International Airport/ Greater Orlando Aviation Authority	Terminal Improvements	Overview page 8	0	0 <u>0</u> 0	2,344 <u>2,344</u> 4,688	2,163	2,400 <u>2,400</u> 4,800	2,400	DDR <u>LF</u> Total	0	18,614	Yes
4357111 SIS Project	Orlando International Airport/ Greater Orlando Aviation Authority	South Terminal Complex	Overview page 8	0	57,940 12,760 <u>70,700</u> 141,400	0	0 0 0	0 0 0 0	0 0 <u>0</u> 0	DIS GMR <u>LF</u> Total	0	150,400	Yes

Kissimmee Gateway Airport

FDOT Financial				Historic Cost Prior to		Pro	2014/15 ject Status	5-2018/19 & Cost (\$	000s)		Estimated Future Cost After	Total Project	Consistent with
Management Number	Airport/Responsible Agency	Project Description	2040 LRTP Reference	2014/15 (\$000's)	2014/15	2015/16	2016/17	2017/18	2018/19	Funding Sources	2018/19 (\$000's)	Cost (\$000's)	Airport Master Plans?
4184911 SIS Project	Kissimmee Gateway Airport/ City of Kissimmee	Aviation Safety Project	Overview page 8	7	784 4 100 <u>4</u> 892	852 0 <u>886</u>	31 0	1,100 0 1,100	1,100 0 0 1,100 2,200	DDR DPTO FAA <u>LF</u> Total	0	8,655	Yes
4315561 SIS Project	Kissimmee Gateway Airport/ City of Kissimmee	Extend Runway 6 & Taxiway B Design	Overview page 8	0	0 <u>0</u> 0	0 <u>0</u> 0	160 <u>40</u> 200	0 <u>0</u> 0	0 <u>0</u> 0	DDR <u>LF</u> Total	0	200	Yes
4315571 SIS Project	Kissimmee Gateway Airport/ City of Kissimmee	Rehab Taxiways C & A Construction	Overview page 8	0	0 0 <u>0</u> 0	200 3,600 <u>200</u> 4,000	0 <u>0</u>	0 0 <u>0</u> 0	0 0 0	DPTO FAA <u>LF</u> Total	0	4,000	Yes
4315581 SIS Project	Kissimmee Gateway Airport/ City of Kissimmee	Rehab Taxiways C & A Design	Overview page 8	0	120 <u>30</u> 150	<u>0</u>	0 <u>0</u> 0	0 <u>0</u> 0	0 <u>0</u> 0	DPTO <u>LF</u> Total	0	150	Yes
Candidate© KGA - 1 SIS Project	Kissimmee Gateway Airport/ City of Kissimmee	Entry Road Beautification	Overview page 8	0	<u>10</u> 10	<u>10</u> 10	10 10	10 10	<u>0</u> 0	<u>LF</u> Total	0	40	Yes
Candidate KGA - 38 SIS Project	Kissimmee Gateway Airport/ City of Kissimmee	Connector Taxiways D-1, A-5, I & North Ramps - Construction	Overview page 8	0	0 0 <u>0</u> 0	0 0 <u>0</u> 0	0 0 0 0	0 0 <u>0</u> 0	1,995 53 <u>53</u> 2,101	FAA FDOT <u>LF</u> Total	0	2,101	Yes
Candidate KGA - 39 SIS Project	Kissimmee Gateway Airport/ City of Kissimmee	Rehab Edge Lighting & Signage for Runway 15-33 - Construction	Overview page 8	0	0 0 <u>0</u> 0	616 16 <u>16</u> 648	0	0 0 <u>0</u> 0	0 0 0	FAA FDOT <u>LF</u> Total	0	648	Yes

¹ Projects shown as "Candidate" are not currently programmed in FDOT's Five Year Work Program, but are included in the Kissimmee Gateway Airport's Joint Automated Capital Improvement Program (JACIP) as candidates for funding.

Kissimmee Gateway Airport

1				ı							1	1	
FDOT Financial				Historic Cost Prior to		Proj	2014/15 ject Status	5-2018/19 5 & Cost (\$	000s)		Estimated Future Cost After	Total Project	Consistent with
Management Number	Airport/Responsible Agency	Project Description	2040 LRTP Reference	2014/15 (\$000's)	2014/15	2015/16	2016/17	2017/18	2018/19	Funding Sources	2018/19 (\$000's)	Cost (\$000's)	Airport Master Plans?
Candidate KGA - 41 SIS Project	Kissimmee Gateway Airport/ City of Kissimmee	Taxiway D Capacity Enhancements Hold Apron - Construction	Overview page 8	0	0 0 0	380 10 <u>10</u> 400	0 0 0	0 0 0	0 0 <u>0</u>	FAA FDOT <u>LF</u> Total	0	400	Yes
Candidate KGA - 42 SIS Project	Kissimmee Gateway Airport/ City of Kissimmee	Rehab Runway 6/24 & MIRLS Construction	Overview page 8	0	0 0 0 0	1,995 53 <u>53</u> 2,101	0	0 0 0 0	0 0 0 0	FAA FDOT LF Total	0	2,101	Yes
Candidate KGA - 43 SIS Project	Kissimmee Gateway Airport/ City of Kissimmee	Rehab Terminal Building	Overview page 8	0	0 <u>0</u> 0	0 <u>0</u> 0	0 <u>0</u> 0	0 <u>0</u> 0	240 <u>60</u> 300	FAA <u>LF</u> Total	0	300	Yes
Candidate KGA - 44 SIS Project	Kissimmee Gateway Airport/ City of Kissimmee	Rehab Edge Lighting & Signage for Runway 15/33 - Design	Overview page 8	0	0 <u>0</u> 0	120 <u>30</u> 150	0 <u>0</u> 0	0 <u>0</u> 0	0 <u>0</u> 0	FDOT <u>LF</u> Total	0	150	Yes
Candidate KGA - 18 SIS Project	Kissimmee Gateway Airport/ City of Kissimmee	Rehab Taxiways C and A from Runway 15 - Construction	Overview page 8	0	0 0 <u>0</u> 0	0 0 <u>0</u> 0	0 0 0 0	0 0 <u>0</u> 0	3,800 100 <u>100</u> 4,000	FAA FDOT <u>LF</u> Total	0	301	Yes
Candidate KGA - 47 SIS Project	Kissimmee Gateway Airport/ City of Kissimmee	Heliport - Design	Overview page 8	0	0 <u>0</u> 0	0 <u>0</u> 0	17 <u>4</u> 21	<u>0</u>	0 <u>0</u> 0	FDOT <u>LF</u> Total	0	21	Yes
Candidate KGA - 48 SIS Project	Kissimmee Gateway Airport/ City of Kissimmee	Rehab Edge Lighting & Signage for Runway 15/33 - Construction	Overview page 8	0	0 0 <u>0</u> 0	618 16 <u>16</u> 650	0	0 0 <u>0</u> 0	0 0 <u>0</u> 0	FAA FDOT <u>LF</u> Total	0	650	Yes
Candidate KGA - 50 SIS Project	Kissimmee Gateway Airport/ City of Kissimmee	Airport Master Plan Update (AMP MP2)	Overview page 8	0	0 0 <u>0</u> 0	238 6 <u>6</u> 250	0 <u>0</u>	0 0 <u>0</u> 0	0 0 <u>0</u> 0	FAA FDOT <u>LF</u> Total	0	250	Yes

Kissimmee Gateway Airport

FDOT Financial Management Number	Airport/Responsible Agency	Project Description	2040 LRTP Reference	Historic Cost Prior to 2014/15 (\$000's)	2014/15	2014 Project Sta 2015/16 2016/		6000s)	Funding Sources	Estimated Future Cost After 2018/19 (\$000's)	Total Project Cost (\$000's)	Consistent with Airport Master Plans?
Candidate KGA - 51 SIS Project	Kissimmee Gateway Airport/ City of Kissimmee	Heliport - Construction	Overview page 8	0	0 <u>0</u> 0	0 <u>0</u> 0	0 131 0 3 0 134	0	FAA <u>FDOT</u> Total	0	134	Yes

Orlando Sanford International Airport

FDOT Financial Management Number	Airmout /Dean anaile la Amanau	Ducie et Description	2040 LRTP	Historic Cost Prior to 2014/15	2014/15	Proj 2015/16	ject Status	5-2018/19 & Cost (\$		Funding	Estimated Future Cost After 2018/19	Total Project Cost	Consistent with Airport Master Plans?
	Airport/Responsible Agency	Project Description	Reference	(\$000's)	2014/15			2017/18	2018/19	Sources	(\$000's)	(\$000's)	
4098071 © SIS Project	Orlando Sanford International Airport/ Sanford Airport Authority	Expand Terminal Building	Overview page 8		0 <u>0</u>	1,000 <u>1,000</u>	<u>1,000</u>	0 <u>0</u>	0 <u>0</u>	DDR <u>LF</u>			Yes
				0	0	2,000	·	0	0	Total	0	4,000	
4098081 ②	Orlando Sanford International Airport/	PCN Computation for Pavement	Overview		1,811	1,801	912	2,000		DDR			Yes
SIS Project	Sanford Airport Authority		page 8	1,816	<u>1,811</u> 3,622	1,801 3,602	912 1,824	<u>2,000</u> 4,000		<u>LF</u> Total	0	18,864	
4144531	Orlando Sanford International Airport/	Construct Taxiway F	Overview		0	0	300	0	0	DDR			Yes
SIS Project	Sanford Airport Authority		page 8		0	0	5,000 <u>300</u>	0	0	FAA <u>LF</u>			
				0	0	0		0	0	Total	0	5,600	
4315981	Orlando Sanford International Airport/	Construct Taxiway T	Overview		0	0	310	0	0	DDR			Yes
SIS Project	Sanford Airport Authority		page 8		0	0	5,500 <u>310</u>	0	0	FAA LF			
				0	0	o o	6,120	0	0	Total	0	6,120	
4316001	Orlando Sanford International Airport/	Discretionary Capacity Airport	Overview		1,157	92		1,133	987	DDR			Yes
SIS Project	Sanford Airport Authority	Improvement Project	page 8		0 <u>1,157</u>	50 142		0 <u>1,133</u>	0 <u>987</u>	DPTO <u>LF</u>			
				13,045	2,314	<u>142</u> 284	<u>129</u> 258	2,266		Total	0	20,141	
4332781	Orlando Sanford International Airport/	Extend Runway 18-36 - Construction	Overview		0	0	0	4,400	0	GMR			Yes
SIS Project	Sanford Airport Authority		page 8	0	<u>0</u> 0	0	0	<u>4,400</u> 8,800	<u>0</u> 0	<u>LF</u> Total	0	8,800	
4353131	Orlando Sanford International Airport/	Construct Taxiway A - Phase 2	Overview		0	325		0	0	DPTO			Yes
SIS Project	Sanford Airport Authority		page 8		0	5,850 <u>325</u>	0	0	0	FAA <u>LF</u>			
				0	0	6,500	0	0	0	Total	0	6,500	

The funds for project #4098071 are shown as programmed in FDOT's Five Year Work Program. The Sanford Airport Authority's Joint Automated Capital Improvement Program (JACIP) shows \$1,000,000 each in state and local funds allocated in each year from FY 2014/15 through FY 2018/19.

② The funds for project #4098081 are shown as programmed in FDOT's Five Year Work Program. The Sanford Airport Authority's Joint Automated Capital Improvement Program (JACIP) shows \$7,000,000 each in state and local funds allocated in FY 2016/17.

Orlando Sanford International Airport

FDOT Financial				Historic Cost Prior to		Proj	2014/15 ject Status	-2018/19 & Cost (\$	000s)		Estimated Future Cost After	Total Project	Consistent with
Management Number	Airport/Responsible Agency	Project Description	2040 LRTP Reference	2014/15 (\$000's)	2014/15	2015/16	2016/17	2017/18	2018/19	Funding Sources	2018/19 (\$000's)	Cost (\$000's)	Airport Master Plans?
4353141 SIS Project	Orlando Sanford International Airport/ Sanford Airport Authority	Rehab West Apron - Phase 3	Overview page 8	0	0 0 <u>0</u> 0	0 0 <u>0</u> 0	389 7,000 <u>389</u> 7,778	0 0 <u>0</u> 0	0 0 <u>0</u> 0	DPTO FAA <u>LF</u> Total	0	7,778	Yes
Candidate © SIS Project OSIA - 30	Orlando Sanford International Airport/ Sanford Airport Authority	Replace Terminal Building Passenger Loading Bridges	Overview page 8	0	1,300 1,300	1,300 1,300		<u>1,300</u> 1,300	1,300 1,300	<u>LF</u> Total	0	6,500	Yes
Candidate SIS Project OSIA - 46	Orlando Sanford International Airport/ Sanford Airport Authority	Replace Airfield Incandescent Lighting with LED Illumination	Overview page 8	0	<u>78</u> 78	<u>0</u>	<u>0</u>	<u>0</u>	<u>0</u>	<u>FDOT</u> Total	0	78	Yes
Candidate SIS Project OSIA - 42	Orlando Sanford International Airport/ Sanford Airport Authority	Rehab Southwest Ramp & Apron (Phase 3)	Overview page 8	0	7,000 389 <u>389</u> 7,778	0 <u>0</u>	0	0 0 <u>0</u> 0	0 0 <u>0</u> 0	FAA FDOT <u>LF</u> Total	0	7,778	Yes
Candidate SIS Project OSIA - 62	Orlando Sanford International Airport/ Sanford Airport Authority	Extend Runway 18-36 - Design	Overview page 8	0	1,125 55 <u>55</u> 1,235	0	0	0 0 <u>0</u> 0	0 0 <u>0</u> 0	FAA FDOT <u>LF</u> Total	0	1,235	Yes
Candidate SIS Project OSIA - 63	Orlando Sanford International Airport/ Sanford Airport Authority	Design/Construct Large Commercial Maintenance Hanger/Reservation Center	Overview page 8	0	0 <u>0</u> 0	3,500 <u>3,500</u> 7,000	<u>0</u>	0 <u>0</u> 0	0 <u>0</u> 0	FDOT <u>LF</u> Total	0	7,000	Yes
Candidate SIS Project OSIA - 71	Orlando Sanford International Airport/ Sanford Airport Authority	Design & Construct Taxiway Alpha (Phase 3)	Overview page 8	0	0 0 <u>0</u> 0	4,950 275 <u>275</u> 5,500	<u>0</u>	0 0 <u>0</u> 0	0 0 <u>0</u> 0	FAA FDOT <u>LF</u> Total	0	5,500	Yes
Candidate SIS Project OSIA - 51	Orlando Sanford International Airport/ Sanford Airport Authority	Construct New Airfield Electrial Vault	Overview page 8	0	0 0 <u>0</u> 0	1,425 38 <u>37</u> 1,500	0 <u>0</u>	0 0 <u>0</u> 0	0 0 <u>0</u> 0	FAA FDOT <u>LF</u> Total	0	1,500	Yes

VI-8

March 2015

① Projects shown as "Candidate" are not currently programmed in FDOT's Five Year Work Program, but are included in the Sanford Airport Authority's Joint Automated Capital Improvement Program (JACIP).

Orlando Sanford International Airport

FDOT Financial				Historic Cost Prior to		Proje		5-2018/19 5 & Cost (\$	000s)		Estimated Future Cost After	Total Project	Consistent with
Management Number	Airport/Responsible Agency	Project Description	2040 LRTP Reference	2014/15 (\$000's)	2014/15	2015/16	2016/17	2017/18	2018/19	Funding Sources	2018/19 (\$000's)	Cost (\$000's)	Airport Master Plans?
Candidate SIS Project OSIA - 9	Orlando Sanford International Airport/ Sanford Airport Authority	Improve Airport Entrance near Airport Blvd. & Mellonville Ave.	Overview page 8	0	<u>0</u> 0	300 300	<u>0</u> 0	<u>0</u> 0	<u>0</u> 0	<u>LF</u> Total	0	300	Yes
Candidate SIS Project OSIA - 44	Orlando Sanford International Airport/ Sanford Airport Authority	Design & Construct "Cell Phone" Parking Lot	Overview page 8	0	0 <u>0</u> 0	150 <u>150</u> 300	0 <u>0</u> 0	0 <u>0</u> 0	<u>0</u>	FDOT <u>LF</u> Total	0	300	Yes
Candidate SIS Project OSIA - 65	Orlando Sanford International Airport/ Sanford Airport Authority	Extend Runway 18-36 - Acquire Land (Phase 2)	Overview page 8	0	0 0 <u>0</u> 0	2,250 125 <u>125</u> 2,500	0 0 <u>0</u> 0	0 0 <u>0</u> 0	0 0 <u>0</u> 0	FAA FDOT <u>LF</u> Total	0	2,500	Yes
Candidate SIS Project OSIA - 43	Orlando Sanford International Airport/ Sanford Airport Authority	Install Artificial Turf on SFB Primary Air Carrier Runway to Minimize Wildlife Intrusion	Overview page 8	0	0 0 <u>0</u> 0	0 0 <u>0</u> 0	3,000 80 <u>80</u> 3,160	3,000 80 <u>80</u> 3,160	80 <u>80</u>	FAA FDOT <u>LF</u> Total	0	9,480	Yes
Candidate SIS Project OSIA - 36	Orlando Sanford International Airport/ Sanford Airport Authority	Purchase & Install Automated Vehicle Identifier System	Overview page 8	0	0 <u>0</u> 0	0 <u>0</u> 0	150 <u>150</u> 300	0 <u>0</u> 0	0 <u>0</u> 0	FDOT <u>LF</u> Total	0	300	Yes
Candidate SIS Project OSIA - 50	Orlando Sanford International Airport/ Sanford Airport Authority	Replace Airfield Signs Affected by Change in Runway Magnetic Heading	Overview page 8	0	0 0 <u>0</u> 0	0 0 <u>0</u> 0	1,035 58 <u>58</u> 1,151	0 0 <u>0</u> 0	0	FAA FDOT <u>LF</u> Total	0	1,151	Yes
Candidate SIS Project OSIA - 61	Orlando Sanford International Airport/ Sanford Airport Authority	Widen Airport Blvd. from Mellonville Ave. to CR 427	Overview page 8	0	0 <u>0</u> 0	0 <u>0</u> 0	2,453 <u>818</u> 3,271	0 <u>0</u> 0	0	FDOT <u>LF</u> Total	0	3,271	Yes
Candidate SIS Project OSIA - 72	Orlando Sanford International Airport/ Sanford Airport Authority	Rewire Multiple Runways & Taxiways to New (2nd) Airfield Electical Vault	Overview page 8	0	0 0 <u>0</u> 0	0 0 <u>0</u> 0	1,350 75 <u>75</u> 1, 500	0 0 <u>0</u> 0	0 0 <u>0</u> 0	FAA FDOT <u>LF</u> Total	0	1,500	Yes

Orlando Sanford International Airport

FDOT Financial				Historic Cost Prior to				5-2018/19 5 & Cost (\$6	000s)		Estimated Future Cost After	Total Project	Consistent with
Management Number	Airport/Responsible Agency	Project Description	2040 LRTP Reference	2014/15 (\$000's)	2014/15	2015/16	2016/17	2017/18	2018/19	Funding Sources	2018/19 (\$000's)	Cost (\$000's)	Airport Master Plans?
Candidate SIS Project OSIA - 73	Orlando Sanford International Airport/ Sanford Airport Authority	Reconstruct, Widen & Light Taxiways Romeo & Echo	Overview page 8	0	0 0 0 0	0 0 <u>0</u> 0	0 0 <u>0</u> 0	5,850 325 <u>325</u> 6,500	0 <u>0</u>	FAA FDOT <u>LF</u> Total	0	6,500	Yes
Candidate SIS Project OSIA - 12	Orlando Sanford International Airport/ Sanford Airport Authority	Construct Access Road for Northside Aviation Complex (Phase 1)	Overview page 8	0	0 0 0 0	0 0 <u>0</u> 0	0 0 <u>0</u> 0	630 35 <u>35</u> 700	0 0 <u>0</u> 0	FAA FDOT <u>LF</u> Total	0	700	Yes
Candidate SIS Project OSIA - 52	Orlando Sanford International Airport/ Sanford Airport Authority	Relocate Taxiway Bravo west of Funway 18/36 & Taxiway Kilo	Overview page 8	0	0 0 0 0	0 0 <u>0</u> 0	0 0 <u>0</u> 0	7,000 184 <u>184</u> 7,368	0 0 <u>0</u> 0	FAA FDOT <u>LF</u> Total	0	7,368	Yes
Candidate SIS Project OSIA - 64	Orlando Sanford International Airport/ Sanford Airport Authority	Relocate Taxiway K	Overview page 8	0	0 0 <u>0</u> 0	0 0 <u>0</u> 0	0 0 <u>0</u> 0	2,790 155 <u>155</u> 3,100	0 0 <u>0</u> 0	FAA FDOT <u>LF</u> Total	0	3,100	Yes
Candidate SIS Project OSIA - 69	Orlando Sanford International Airport/ Sanford Airport Authority	Acquire Land with 65 DNL Contours from Approved 2004 NEM (Phase 8)	Overview page 8	0	0 0 0 0	0 0 <u>0</u> 0	0 0 <u>0</u> 0	7,469 197 <u>197</u> 7,86 3	0 0 0	FAA FDOT <u>LF</u> Total	0	7,863	Yes
Candidate SIS Project OSIA - 74	Orlando Sanford International Airport/ Sanford Airport Authority	Add 2 TSA Passenger Screening Lanes to Passenger Screening Checkpoints	Overview page 8	0	0 <u>0</u> 0	0 <u>0</u> 0	0 <u>0</u> 0	0 <u>0</u> 0	200 <u>200</u> 400	FDOT <u>LF</u> Total	0	400	Yes

Section VII

MetroPlan Orlando Transportation Improvement Program *Transit Projects*

FDOT Financial			Historic Cost Prior to				14/15-2018 Status & Cos			Estimated Future Cost After	Total Project		Consistent with Transit
Management Number	Project Description	2040 LRTP Reference	2014/15 (\$000's)	2014/15	2015/16	2016/17	2017/18	2018/19	Funding Sources	2018/19 (\$000's)	Cost (\$000's)	Responsible Agency	Development Plan?
2465431	Purchase Vehicles & Related Equipment	Tech. Rep. 3 page 32	50,727	<u>15,437</u> 15,437	<u>0</u> 0	<u>0</u> 0	<u>0</u> 0	<u>0</u> 0	<u>FTA</u> Total	0	66,164	CFRTA/LYNX	Yes
2465441	Third Operating Base - Site Selection, Design & Construction - Section 5307/5309	Tech. Rep. 3 page 32	15,975	12,000 <u>3,000</u> 15,000	0 <u>0</u> 0	0 <u>0</u> 0	0 <u>0</u> 0	0 <u>0</u> 0	FTA <u>LF</u> Total	0	30,975	CFRTA/LYNX	Yes
2465561	Fourth Operating Base Northern Facility Design & Construction	Tech. Rep. 3 page 32	0	800 <u>200</u> 1,000	0 <u>0</u> 0	0 <u>0</u> 0	0 <u>0</u> 0	0 <u>0</u> 0	FTA <u>LF</u> Total	0	1,000	CFRTA/LYNX	Yes
2465721	Transit Centers, Super Stops, Passenger Amenities, Transit Enhancements Section 5307/5309	Tech. Rep. 3 page 32	23,500	15,000 <u>1,977</u> 16,977	3,000 <u>750</u> 3,750	<u>750</u>	0 <u>0</u> 0	0 <u>0</u> 0	FTA <u>LF</u> Total	0	47,977	CFRTA/LYNX	Yes
2465722	Transit Centers, Super Stops, Passenger Amenities, Transit Enhancements	Tech. Rep. 3 page 32	0	3,000 <u>750</u> 3,750	0 <u>0</u> 0	0 <u>0</u> 0	0 <u>0</u> 0	0 <u>0</u> 0	FTA <u>LF</u> Total	0	3,750	CFRTA/LYNX	Yes
2465941	Purchase Commuter Vans Section 5307/5309	Tech. Rep. 3 page 32	11,897	4,272 <u>1,068</u> 5,340	1,068 <u>267</u> 1,335	<u>0</u>	0 <u>0</u> 0	0 <u>0</u> 0	FTA <u>LF</u> Total	0	18,572	CFRTA/LYNX	Yes
2465942	Purchase Commuter Vans Amendment 12/10/14	Tech. Rep. 3 page 32	0	1,068 <u>267</u> 1,335	1,500 <u>375</u> 1,875	<u>375</u>	1,500 <u>375</u> 1, 87 5	0 <u>0</u> 0	FTA <u>LF</u> Total	0	6,960	CFRTA/LYNX	Yes
2465951	Facility Improvements/Equipment Section 5307/5309 Amendment 12/10/14	Tech. Rep. 3 page 32	11,079	5,000 <u>1,000</u> 6,000	1,000 <u>300</u> 1,300	<u>250</u>	1,000 <u>250</u> 1,250	0 <u>0</u> 0	FTA <u>LF</u> Total	0	20,879	CFRTA/LYNX	Yes
2465981	Capital Cost of Contracting	Tech. Rep. 3 page 32	1,300	100 100	100 100	<u>0</u> 0	<u>0</u> 0	<u>0</u> 0	<u>FTA</u> Total	0	1,500	CFRTA/LYNX	Yes
4147491	Associated Capital Maintenance & Support Equipment - Section 5307/5309	Tech. Rep. 3 page 32	17,558	32,000 <u>9,500</u> 41,500	10,000 <u>2,500</u> 12,500	<u>0</u>	0 <u>0</u> 0	0 <u>0</u> 0	FTA <u>LF</u> Total	0	71,558	CFRTA/LYNX	Yes
4147492	Associated Capital Maintenance & Support Equipment	Tech. Rep. 3 page 32	0	10,000 <u>2,500</u> 12,500	0	0 <u>0</u> 0	0 <u>0</u> 0	0 <u>0</u> 0	FTA <u>LF</u> Total	0	12,500	CFRTA/LYNX	Yes

FDOT Financial			Historic Cost Prior to				014/15-2018 Status & Cos			Estimated Future Cost After	Total Project		Consistent with Transit
Management Number	Project Description	2040 LRTP Reference	2014/15 (\$000's)	2014/15	2015/16	2016/17	2017/18	2018/19	Funding Sources	2018/19 (\$000's)	Cost (\$000's)	Responsible Agency	Development Plan?
4152591	Regional Transit System Modeling Study	Tech. Rep. 3 page 32	239	15 64 <u>8</u> 87	0 0 <u>0</u> 0	0 0 <u>0</u> 0	0 0 0	0 0 <u>0</u> 0	DDR DPTO <u>DS</u> Total	0	326	CFRTA/LYNX	Yes
4212091	New Freedom Program	Tech. Rep. 3 page 32	6,230	800 800 1,600	0 <u>0</u> 0	0 <u>0</u> 0	0 <u>0</u> 0	0 <u>0</u> 0	FTA <u>LF</u> Total	0	7,830	CFRTA/LYNX	Yes
4224301	MetroPlan Orlando - Public Transportation Planning Studies Support - Section 5305D	Overview page 6	2,584	101 805 <u>101</u> 1,007	65 518 <u>65</u> 648	0 0 <u>0</u> 0	0 0 0	0 0 0 0	DPTO DU <u>LF</u> Total	0	4,239	MetroPlan Orlando	Yes
4241181	Section 5311 Operating Assistance	Tech. Rep. 3 page 32	1,928	374 <u>374</u> 748	667 <u>667</u> 1,334	700 <u>700</u> 1,400	0 <u>0</u> 0	0 <u>0</u> 0	DU <u>LF</u> Total	0	5,410	CFRTA/LYNX	Yes
4242531	Intelligent Transportation System Enhancements	Tech. Rep. 3 page 32	9,813	3,750 3,750	3,750 3,750	<u>0</u> 0	<u>0</u> 0	<u>0</u> 0	<u>FTA</u> Total	0	17,313	CFRTA/LYNX	Yes
4242541	Security Training	Tech. Rep. 3 page 32	8,016	2,500 2,500	2,500 2,500	<u>0</u> 0	<u>0</u> 0	<u>0</u> 0	<u>LF</u> Total	0	13,016	CFRTA/LYNX	Yes
4242551	LYMMO Upgrade - Fixed Guideways Improvements - Section 5339	Tech. Rep. 3 page 32	1,040	800 800	400 400	<u>0</u> 0	<u>0</u> 0	<u>0</u> 0	<u>FTA</u> Total	0	2,240	CFRTA/LYNX	Yes
4242553	LYMMO Upgrade	Tech. Rep. 3 page 32	0	500 <u>125</u> 62 5	500 <u>125</u> 625	500 <u>125</u> 62 5	500 <u>125</u> 625	0 <u>0</u> 0	FTA <u>LF</u> Total	0	2,500	FDOT	Yes
4247831	Operating Assistance Block Grant	Tech. Rep. 3 page 32	216,182	1,445 8,659 1,000 <u>103,383</u> 114,487	1,532 8,860 1,000 <u>103,383</u> 114,775	1,253 8,855 1,000 <u>103,383</u> 114,491	0 0 0 0	0 0 0 0 0	DDR DPTO FTA <u>LF</u> Total	0	559,935	CFRTA/LYNX	Yes
4251471	Commuter Assistance/Car Share Program/ reThink	Tech. Rep. 3 page 32	4,221	165 <u>750</u> 915	0 <u>915</u> 915	0 <u>915</u> 915	0 <u>943</u> 943	0 <u>943</u> 943	DDR <u>DPTO</u> Total	0	8,852	FDOT	Yes

			Historic			20	14/15-2018	/19		Estimated			Consistent
FDOT Financial			Cost Prior to		1		Status & Cos			Future Cost After	Total Project		with Transit
Management Number	Project Description	2040 LRTP Reference	2014/15 (\$000's)	2014/15	2015/16	2016/17	2017/18	2018/19	Funding Sources	2018/19 (\$000's)	Cost (\$000's)	Responsible Agency	Development Plan?
4254421	Capital for Buses & Equipment (includes SU Set-Aside from MetroPlan Orlando)	Tech. Rep. 3 page 32	17,292	7,851 1,963 <u>7,851</u> 17,66 5	2,052 <u>8,210</u>	1,736 <u>6,</u> 944	7,107 1,777 <u>7,107</u> 15,991	0 0 <u>0</u> 0	FTAT LF <u>SU</u> Total	0	85,044	CFRTA/LYNX	Yes
4284321	Purchase Transit Coaches (Seminole Co. Funding Share)	Tech. Rep. 3 page 32	0	1,500 <u>375</u> 1,875	0	0 <u>0</u> 0	0 <u>0</u> 0	0 <u>0</u> 0	FTA <u>LF</u> Total	0	1,875	CFRTA/LYNX	Yes
4284331	LYNX Central Station Improvements (Seminole Co. Funding Share)	Tech. Rep. 3 page 32	0	550 <u>138</u> 688	0 <u>0</u> 0	0 <u>0</u> 0	0 <u>0</u> 0	0 <u>0</u> 0	FTA <u>LF</u> Total	0	688	CFRTA/LYNX	Yes
4314051	MetroPlan Orlando - Public Transportation Planning Studies Support - Section 5305D	Overview page 6	0	0 0 0 0	0 0 0 0	65 518 <u>65</u> 648	67 533 <u>67</u> 667	67 533 <u>67</u> 667	DPTO DU <u>LF</u> Total	0	1,982	MetroPlan Orlando	Yes
4321911	Operating JARC Transit Services - Section 5316	Tech. Rep. 3 page 32	1,271	218 <u>122</u> 340	0	0 <u>0</u> 0	0 <u>0</u> 0	0 <u>0</u> 0	DU <u>LF</u> Total	0	1,611	CFRTA/LYNX	Yes
4331302	LYMMO Expansion on Columbia St. from Sligh Blvd. to Orange Ave.	Tech. Rep. 3 page 32	0	1,500 <u>1,500</u> 3,000	0	0 <u>0</u> 0	0 <u>0</u> 0	0 <u>0</u> 0	LF <u>NSTP</u> Total	0	3,000	CFRTA/LYNX/ Orlando	Yes
4333061	Operating Assistance Block Grant	Tech. Rep. 3 page 32	0	0 0 0 0 0	0 0 0 0 0	0 0 0 0 0	1,289 9,084 1,000 <u>103,383</u> 114,756	1,618 9,384 1,000 <u>103,383</u> 115,385	DDR DPTO FTA <u>LF</u> Total	0	230,141	CFRTA/LYNX	Yes
4333091	Rural Transportation - Section 5311	Tech. Rep. 3 page 32	0	0 <u>0</u> 0	0 <u>0</u> 0	0 <u>0</u> 0	735 <u>735</u> 1,4 70	772 <u>772</u> 1,544	DU <u>LF</u> Total	0	3,014	CFRTA/LYNX	Yes
4333401	Purchase 40 Paratransit Vehicles	Tech. Rep. 3 page 32	0	3,360 <u>840</u> 4,200	0	0 <u>0</u> 0	0 <u>0</u> 0	0 <u>0</u> 0	FTA <u>LF</u> Total	0	4,200	CFRTA/LYNX	Yes
4337451	FlexBus Demonstration - Operations	Tech. Rep. 3 page 32	0	780 <u>780</u> 1,560	0	0 <u>0</u> 0	0 <u>0</u> 0	0 <u>0</u> 0	DPTO <u>LF</u> Total	0	1,560	Altamonte Springs, Casselberry, Longwood, Maitland	Yes

FDOT Financial			Historic Cost Prior to				014/15-2018 Status & Cos			Estimated Future Cost After	Total Project		Consistent with Transit
Management Number	Project Description	2040 LRTP Reference	2014/15 (\$000's)	2014/15	2015/16	2016/17	2017/18	2018/19	Funding Sources	2018/19 (\$000's)	Cost (\$000's)	Responsible Agency	Development Plan?
4351751	Transit Service Demonstration Extend Evening Hours for Links 20 & 57	Tech. Rep. 3 page 32	0	272 <u>272</u> 544	0 <u>0</u> 0	0 <u>0</u> 0	0 <u>0</u> 0	0 <u>0</u> 0	DPTO <u>LF</u> Total	0	544	CFRTA/LYNX	Yes
4352501	Capital for Buses & Equipment Section 5307	Tech. Rep. 3 page 32	0	0 0 <u>0</u> 0	0 0 0 0	0 0 <u>0</u> 0	0 0 <u>0</u> 0	7,334 1,834 <u>7,334</u> 16,502	FTAT LF <u>SU</u> Total	0	16,502	CFRTA/LYNX	Yes
4357121	Section 5339 Capital Grant Amendment 12/10/14	Tech. Rep. 3 page 32	0	5,443 <u>1,361</u> 6,80 4	2,400 <u>600</u> 3,000	2,400 <u>600</u> 3,000	2,304 <u>576</u> 2,880	0 <u>0</u> 0	FTA <u>LF</u> Total	0	15,684	CFRTA/LYNX	Yes
4360291	Section 5310 Grant for Elderly & Individuals with Disabilities Program	Tech. Rep. 3 page 32	0	878 878 1,274 <u>352</u> 3,382	0 0 0 0 0	0 0 0 <u>0</u>	0 0 0 <u>0</u>	0 0 0 <u>0</u>	FTA LF FTA <u>LF</u> Total	0	3,382	CFRTA/LYNX	Yes
4369461	Operating Assistance for Fixed Route Service Amendment 12/10/14	Tech. Rep. 3 page 32	0	28 <u>28</u> 56	0 <u>0</u> 0	0 <u>0</u> 0	0 <u>0</u> 0	0 <u>0</u> 0	DU <u>LF</u> Total	0	56	CFRTA/LYNX	Yes
4372801	Purchase 10 Buses/Construct Pine Hills Super Stop Amendment 2/11/15	Tech. Rep. 3 page 32	0	9,381 <u>2,350</u> 11, 73 1	<u>0</u>	0 <u>0</u> 0	0 <u>0</u> 0	0 <u>0</u> 0	FTA <u>LF</u> Total	0	11,731	CFRTA/LYNX	Yes

(Orange, Osceola, Seminole & Volusia Counties) 10

FDOT Financial			Historic Cost Prior to				14/15-201 Status & Co	8/19 ost (\$000s)		Estimated Future Cost After	Total Project		Consistent with Transit	
Management Number	Project Description	2040 LRTP Reference	2014/15 (\$000's)	2014/15	2015/16	2016/17	2017/18	2018/19	Funding Sources	Project Phases	2018/19 (\$000's)	Cost (\$000's)	Responsible Agency	Development Plan?
4129942 SIS Project	Central Florida Commuter Rail System (SunRail) Intermodal Hub Capacity Project Contamination Assessment & Remediation	Tech. Rep. 3 page 32	89,147	50 130 519 500 52 1,299 15 2,500 1,000 3,243 215 108 108 3,168 1,584 1,584 1,584	0 1,000 0 50 1,200 1,000 0 0 2,040 0 0 0 0 0 5,290	1,000 0 50 1,200 1,000 0 0 2,140 0 0 0	0 1,000 0 50 2,200 0 0 1,573 0 0 0 0 4,823	0 1,000 0 0 50 2,200 0 0 1,670 0 0 0 0 4,920	DDR DPTO DS DS DIH DPTO DS LF DPTO DPTO DFTA DIS LF	PD&E PD&E PD&E PD&E PE	2,500	128,189		Yes
4129943 SIS Project	Central Florida Commuter Rail System (SunRail) Design/Build Stations - Contract Incentive	Tech. Rep. 3 page 32	57,244	5 243 104 98 4 1 241 380 72 6 36 30 1,067 <u>6</u> 2,293	0 0 0 0 0 0 0 0 0 0 0 0	0 0 0 0 0 0 0 0 0 0 0 0	0 0 0 0 0 0 0 0 0 0 0 0	0 0 0 0 0 0 0 0 0 0	DIH DFTA LF NSTP DFTA LF DFTA DFTA DFTA DFTA DFTA DPTO LF NSTP NSTP DIH Total	PE CST	0	59,537	FDOT	Yes

① The total SunRail project funding for all the counties affected by the project are shown in the MetroPlan Orlando TIP and are not broken out by county, at the request of FDOT. The same funding amounts will also be shown in the Volusia County MPO's TIP.

(Orange, Osceola, Seminole & Volusia Counties)

FDOT Financial			Historic Cost Prior to				014/15-201 Status & C	18/19 ost (\$000s		Estimated Future Cost After	Total Project		Consistent with Transit	
Management Number	Project Description	2040 LRTP Reference	2014/15 (\$000's)	2014/15	2015/16	2016/17	2017/18	2018/19	Funding Sources	Project Phases	2018/19 (\$000's)	Cost (\$000's)	Responsible Agency	Development Plan?
4129944 SIS Project	Central Florida Commuter Rail System (SunRail) Construct Fixed Guideway Improvements - Phase 1	Tech. Rep. 3 page 32	330,275		0 0 0 0 0 0 0 0 0 0 0 0 0 0 0 0 0 0 0	Ĭ	0 0 0 0 0 0 0 0 0 0 0 0 0 0 0 0 0 0 0	0 0 0 0 0 0 0 0 0 0 0 0 0 0 0 0 0 0 0	Total	ROW ROW ROW ROW ROW ROW ROW ROW ROW CST	0	349,221	FDOT	Yes
4129946 SIS Project	Central Florida Commuter Rail System (SunRail) Manufacture Locomotives, Cab Cars, & Coaches	Tech. Rep. 3 page 32	65,959	1,738 1,070 520 260 260 57 28 <u>28</u> 3,961	0 0 0 0 0 0 0	0 0 0 0 0 0 0 0 0	0 0 0 0 0 0 0 0 0	0 0 0 0 0 0 0 0	DFTA LF DFTA LF NSTP DFTA LF NSTP	CST CST CST CST CST CST CST CST	0	69,920	FDOT	Yes

(Orange, Osceola, Seminole & Volusia Counties)

FDOT Financial			Historic Cost Prior to				014/15-201 Status & Co	8/19 ost (\$000s)			Estimated Future Cost After	Total Project		Consistent with Transit
Management Number	Project Description	2040 LRTP Reference	2014/15 (\$000's)	2014/15	2015/16	2016/17	2017/18	2018/19	Funding Sources	Project Phases	2018/19 (\$000's)	Cost (\$000's)	Responsible Agency	Development Plan?
4129947 SIS Project	Central Florida Commuter Rail System (SunRail) Positive Train Control - Phase 1	Tech. Rep. 3 page 32	14,158	89 89 <u>799</u> 977	3,500 3,500 <u>0</u> 7,000	0 <u>0</u>	0 0 <u>0</u> 0	0 0 <u>0</u> 0	LF NSTP <u>DIH</u> Total	CST CST CST	0	22,135	FDOT	Yes
4129948 SIS Project	Central Florida Commuter Rail System (SunRail) Operations & Maintenance	Tech. Rep. 3 page 32	36,008	0 1,511 1,254 7,456 9,959 12,097 3,297 4,903 40,477	4,028 0 8,475 0 11,665 3,000 <u>0</u> 27,168	8,926 0 0 0 13,121	4,610 8,146 0 0 14,491 3,000 0 30,247	4,739 7,885 0 0 0 15,357 3,000 0 30,981	DFTA DI DIS DPTO DS LF DPTO DS Total	OPS OPS OPS OPS OPS OPS CAP	28,737	223,150	FDOT	Yes
4205616 SIS Project	Central Florida Commuter Rail System (SunRail) Design/Build/Maintain Contract, Vehicle Contract, Stations Contract	Tech. Rep. 3 page 32	24,688	10,088 5 141 5,750 <u>5,663</u> 21,647	0 0 0 0 0 0	0 0 0 0 0 0	0 0 0 0 0 0	0 0 0 0 0	DFTA DPTO DS LF <u>NSTP</u> Total	CST CST CST CST CST	0	46,335	FDOT	Yes
4205617 SIS Project	Central Florida Commuter Rail System (SunRail) Construction Contingency - Phase 2 South Funding Action	Tech. Rep. 3 page 32	0	1,590 795 <u>795</u> 3,180	0 0 <u>0</u> 0	0 0 <u>0</u> 0	0 0 <u>0</u> 0	0 0 <u>0</u> 0	DFTA LF <u>NSTP</u> Total	CST CST CST	0	3,180	FDOT	Yes
4205618 SIS Project	Central Florida Commuter Rail System (SunRail) Construction Contingency - Phase 2 North Funding Action	Tech. Rep. 3 page 32	0	700 350 <u>350</u> 1,400	0 0 <u>0</u> 0	0 0 <u>0</u> 0	0 0 <u>0</u> 0	0 0 <u>0</u> 0	DFTA LF <u>NSTP</u> Total	CST CST CST	0	1,400	FDOT	Yes

MetroPlan Orlando Transportation Improvement Program Commuter Rail Projects (Orange, Osceola, Seminole & Volusia Counties)

FDOT Financial			Historic Cost Prior to	Cost Project Status & Cost (\$000s) Prior to										Consistent with Transit
Management Number	Project Description	2040 LRTP Reference	2014/15 (\$000's)	2014/15	2015/16	2016/17	2017/18	2018/19	Funding Sources	Project Phases	2018/19 (\$000's)	Cost (\$000's)	Responsible Agency	Development Plan?
4234461	Central Florida Commuter Rail System (SunRail)	Tech. Rep. 3		100	0	0	0	0	DFTA	PE			FDOT	Yes
SIS Project	Fixed Guideway Improvements - Phase 2 North	page 32		75	0	0	0	0	LF	PE				
				75	0	0	0	0	NSTP	PE				
				23,423	0	0	0	0	DFTA	CST				
				11,712	0	0	0	0	LF	CST				
				11,712	0	0	0	0	NSTP	CST				
				3,224	0	0	0	0	DFTA	CST				
				1,612	0	0	0	0	LF	CST				
				1,612	0	0	0	0	NSTP	CST				
				3,000	0	0	0	0	DFTA	CST				
				1,500	0	0	0	0	LF	CST				
				<u>1,500</u>		<u>0</u>	<u>0</u>	<u>0</u>	<u>NSTP</u>	CST				
			0	59,545		Ō	0	0	Total		0	59,545		

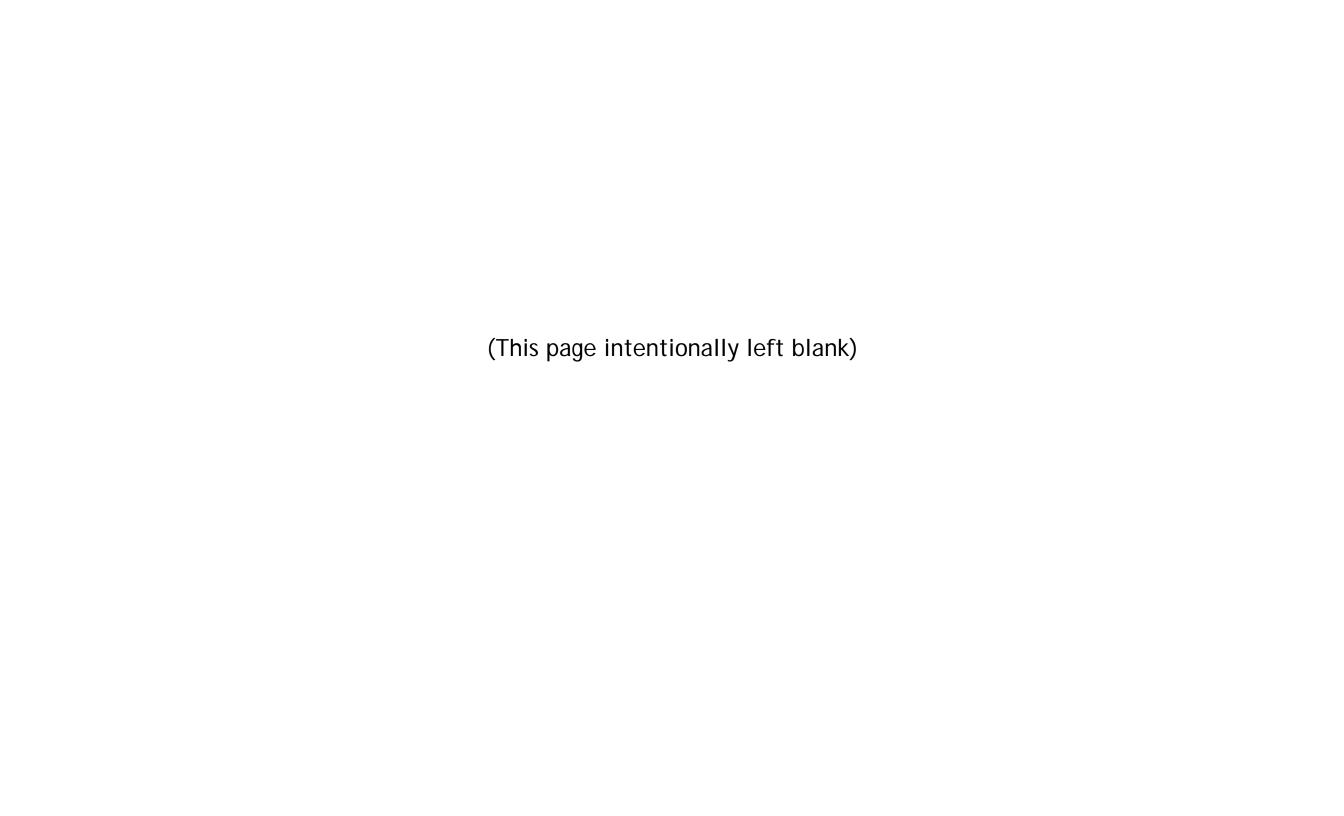
VII-9 March 2015

(Orange, Osceola, Seminole & Volusia Counties)

FDOT Financial			Historic Cost Prior to				14/15-201 Status & Co	8/19 ost (\$000s)		Estimated Future Cost After	Total Project		Consistent with Transit	
Management Number	Project Description	2040 LRTP Reference	2014/15 (\$000's)	2014/15	2015/16	2016/17	2017/18	2018/19	Funding Sources	Project Phases	2018/19 (\$000's)	Cost (\$000's)	Responsible Agency	Development Plan?
4234469 SIS Project	Central Florida Commuter Rail System (SunRail) Fixed Guideway Improvements - Phase 2 South	Tech. Rep. 3 page 32	111,341	27 13 13 100 50 50 51,399 26,832 21,753 36 5,563 2,782 2,782 101 1 6,479 3,113 3,237 124 124,455	0 0 0 0 0 0 0 0 0 0 0 0 0 0 0 0 0 0 0	0 0 0 0 0 0 0 0 0 0 0 0 0 0 0 0 0 0 0	0 0 0 0 0 0 0 0 0 0 0 0	0 0 0 0 0 0 0 0 0 0 0	DFTA LF NSTP DFTA LF NSTP DFTA LF NSTP DS DFTA LF NSTP DIH DS DFTA DIS LF NSTP Total	ENV ENV ENV PE PE PE CST	0	235,796		Yes
4259391 SIS Project	Central Florida Commuter Rail System (SunRail) Self Insurance Retention Fund	Tech. Rep. 3 page 32	0	<u>5,000</u> 5,000	<u>0</u> 0	0	<u>0</u> 0	<u>0</u> 0	<u>DS</u> Total	OPS	0	5,000	FDOT	Yes
4259841 SIS Project	Central Florida Commuter Rail System (SunRail) Operations & Maintenance	Tech. Rep. 3 page 32	1,792	0 0 <u>2,500</u> 2,500	0 2,465 <u>0</u> 2,46 5	0	0 0 0 0	0 0 <u>0</u> 0	DI DIS <u>LF</u> Total	OPS OPS OPS	0	8,228	FDOT	Yes
4284561 SIS Project	Central Florida Commuter Rail System (SunRail) In-House Overhead	Tech. Rep. 3 page 32	1,188	350 350	<u>350</u> 350	350 350	350 350	350 350	<u>D</u> Total	ADM	0	2,938	FDOT	Yes
4292142	US 441 Corridor (Orange Blossom Express) Alternative Analysis	Tech. Rep. 3 page 32	694	39 1,500 <u>500</u> 2,039	0 0 <u>0</u> 0	0 0 0 0	0 0 0	0 0 <u>0</u> 0	LF DDR <u>LF</u> Total	PLN PD&E PD&E	0	2,733	FDOT	Yes

(Orange, Osceola, Seminole & Volusia Counties)

FDOT Financial			Historic Cost Prior to				14/15-20° Status & C	18/19 ost (\$000s	Estimated Future Cost After	Total Project		Consistent with Transit		
Management Number	Project Description	2040 LRTP Reference	2014/15 (\$000's)	2014/15	2015/16	2016/17	2017/18	2018/19	Funding Sources	Project Phases	2018/19 (\$000's)	Cost (\$000's)	Responsible Agency	Development Plan?
4292151	OIA/Innovation Way/Medical City Connector Alternative Analysis	Tech. Rep. 3 page 32	1,690	3 3,000 1,000 <u>34</u> 4,037	0 <u>0</u>	0 0 0 0	0 0 0 0	0 0 0 0 0	LF DDR LF <u>DIH</u> Total	PLN PD&E PD&E PD&E	0	5,727	FDOT	Yes
4292152	OIA Connector Spur - Study Amendment 9/10/14	Tech. Rep. 3 page 32	135	110 <u>0</u> 110	<u>5,000</u>	0 <u>0</u> 0	0 <u>0</u> 0	0 <u>0</u> 0	DDR <u>DS</u> Total	PLN PD&E	20,000	25,245	FDOT	Yes
4331661	SunRail Feeder Bus Services - Phases 1 & 2	Tech. Rep. 3 page 32	283	0 <u>486</u> 486	498 <u>0</u> 498	512 <u>0</u> 512	<u>0</u>	<u>0</u>	DIS <u>DPTO</u> Total	OPS OPS	556	3,402	LYNX	Yes
4337231 SIS Project	Central Florida Commuter Rail System (SunRail) Rail Capacity Project - Osceola Co.	Tech. Rep. 3 page 32	0	22,182 22,182		<u>0</u> 0	<u>0</u> 0	<u>0</u> 0	<u>SIB1</u> Total	CST	0	22,182	FDOT	Yes
4355241 SIS Project	Central Florida Commuter Rail System (SunRail) Operations & Maintenance	Tech. Rep. 3 page 32	0	6,300 6,300		<u>0</u> 0	<u>0</u> 0	<u>0</u> 0	<u>D</u> Total	MNT	0	6,300	FDOT	Yes
4357111	Orlando International Airport Intermodal Center	Tech. Rep. 3 page 32	0	0 52,700 <u>52,700</u> 105,400	<u>55,178</u>	0 0 <u>0</u> 0	0 0 <u>0</u> 0	0 0 <u>0</u> 0	DPTO LF <u>TRIP</u> Total	CAP CAP CAP	0	246,400	FDOT	Yes



Section VIII

MetroPlan Orlando Transportation Improvement Program Transportation Disadvantaged Projects

Warch 2015

MetroPlan Orlando Transportation Improvement Program Transportation Disadvantaged Projects

FDOT Financial			Historic Cost Prior to		Pr		5-2018/19 Is & Cost (\$	Estimated Future Cost After	Total Project			
Management Number	Project Description	2040 LRTP Reference	2014/15 (\$000's)	2014/15	2015/16	2016/17	2017/18	2018/19	Funding Sources	2018/19 (\$000's)	Cost (\$000's)	Responsible Agency
2485311	Trip and Equipment Grant	Overview page 3	39,258	411 <u>3,698</u> 4,109	0 <u>0</u> 0	0 <u>0</u> 0	0 <u>0</u> 0	0 <u>0</u> 0	LF <u>TDTF</u> Total	0	43,367	Transportation Disadvantaged Commission
2485312	Local Coordinating Board Planning Grant	Overview page 3	995	<u>97</u> 97	<u>0</u> 0	<u>0</u> 0	<u>0</u> 0	<u>0</u> 0	<u>TDTF</u> Total	0	1,092	Transportation Disadvantaged Commission

Section IX

MetroPlan Orlando Transportation Improvement Program Transportation Planning Projects

MetroPlan Orlando Transportation Improvement Program Transportation Planning Projects

FDOT Financial			Funding Prior to				014/15-20 Status & (18/19 Cost (\$000	s)		Est. Funding After	Total	
Management Number	Project Description	2040 LRTP Reference	2014/15 (\$000's)	2014/15	2015/16	2016/17	2017/18	2018/19	Funding Sources	Project Phases	2018/19 (\$000's)	Funding (\$000's)	Responsible Agency
	· · · · · · · · · · · · · · · · · · ·		(40003)								(40003)	(4000 3)	ů ,
4179611	MetroPlan Orlando Transportation Planning	Overview		1,355	,	1,355	1,355	1,355	PL	PLN			MetroPlan
		page 7		<u>108</u>		0	<u>0</u>	<u>0</u>	<u>VPPP</u>	PLN			Orlando
			6,747	1,463	1,355	1,355	1,355	1,355	Total		0	13,630	
4372281	Regional Complete Streets Study Program	Overview		200	0	0	0	0	<u>SU</u>	PLN			MetroPlan
	Amendment 2/11/15	page 7	0			0	0	0	Total		0	200	Orlando

Section X

MetroPlan Orlando Transportation Improvement Program FY 2019/20-2039/40 Prioritized Project List

This section contains the unfunded highway, bicycle and pedestrian, and transit projects or project phases that are included in the FY 2019/20-2039/40 Prioritized Project List, which was approved by the MetroPlan Orlando Board on September 10, 2014. This list of projects will be used by the Florida Department of Transportation in developing their FY 2015/16-2019/20 Five Year Work Program. The Five Year Work Program will then be used by MetroPlan Orlando staff to prepare the FY 2015/16-2019/20 TIP in 2015. The process of developing the Prioritized Project List is described in more detail in the TIP Executive Summary beginning on page I-3.

MetroPlan Orlando FY 2019/20-2039/40 Prioritized Project List Highway Projects

National Highway System (NH) Funded Projects

Priority Number/ County	FDOT Financial Management Number	Project Name or Designation	From	То	Length (Miles)	Work Description	Latest Project Phase Funded	Project Phase(s) Remaining Unfunded	Estimated Remaining Cost (Present-Day)
1 Orange Co./ Seminole Co.	4321931	1-4	W of SR 435/Kirkman Rd.	E of SR 434	21.10	Ultimate Configuration for General Use & Managed Lanes	Partial CST 2014/15®	Remaining CST	\$349,000,000
2 Orange Co.	2424847	1-4	S of SR 528/Beachline Expy.	W of SR 435/Kirkman Rd.	3.90	Ultimate Configuration for General Use & Managed Lanes	Partial PE 2015/16	Remaining PE/ ROW/CST	\$224,500,000
3 Seminole Co.	2425924	1-4	E of SR 434	Seminole/Volusia Co. Line	10.30	Ultimate Configuration for General Use & Managed Lanes	Partial PE 2015/16	Remaining PE/ ROW/CST	\$455,000,000
4 Orange Co.	2424848	1-4	Orange/Osceola Co. Line	W of SR 528/Beachline Expy.	5.80	Ultimate Configuration for General Use & Managed Lanes	Partial PE 2015/16	Remaining PE/ ROW/CST	\$301,200,000
5 Osceola Co.	4314561	1-4	2.8 mi. S of Polk/Osceola Co. Line	Orange/Osceola Co. Line	10.65	Ultimate Configuration for General Use & Managed Lanes	Partial PE 2015/16	Remaining PE/ ROW/CST	\$70,930,000

The ultimate configuration of I-4 from west of Kirkman Road to east of SR 434 is being funded with a combination of federal, state, OOCEA and Turnpike funds, along with toll revenues from the managed lanes. The toll revenues will provide the majority of the project's funding, and the managed lanes will be operated and maintained by a private concessionaire through a public/private partnership. Construction of the project is expected to begin in early 2015 and take approximately 6 years.

MetroPlan Orlando FY 2019/20-2039/40 Prioritized Project List Highway Projects

Surface Transportation Program (SU/DDR) Funds

Priority Number/ County	FDOT Financial Management Number	Project Name or Designation	From	То	Length (Miles)	Work Description	Latest Project Phase Funded	Project Phase(s) Remaining Unfunded	Estimated Remaining Cost (Present-Day)
1 Orange Co./ Orlando	2394221 2394963	SR 434/Forest City Rd. SR 423/John Young Pkwy.	Edgewater Dr. SR 50	Orange/Seminole Co. Line Shader Rd.	2.09 2.20	Widen to 6 Lanes Widen to 6 Lanes	ROW 2015/16 ROW 2015/16	CST CST	\$12,850,000 \$14,340,000
2 Longwood (TRIP #8)		SR 434 SR 434	at CR 427 Range Line Rd.	US 17/92	2.10	Improve Intersection/ Multimodal/Context Sensitive Improvements®		PE/ROW/CST PE/ROW/CST	\$10,000,000 \$14,000,000
3 Oviedo (TRIP #4)	4150303	SR 426/CR 419 CR 419	Pine Ave. Avenue B	Avenue B Bishop Dr.	0.76 1.20	Widen to 4 Lanes - Phase 2 Widen to 4 Lanes - Phase 3	Partial ROW 2015/16/ Partial CST 2018/19 PD&E completed	Remaining ROW/CST PE/ROW/CST	\$28,300,000 \$13,700,000
4 Orange Co.	2392037 2392038	SR 50 SR 50	E. Old Cheney Hwy. Chuluota Rd.	Chululta Rd. SR 520	2.10 3.50	Widen to 6 Lanes Widen to 6 Lanes	ROW 2018/19 PE 2014/15	CST ROW/CST Total =	\$22,300,000
5 Orange Co.		SR 527/Orange Ave.	SR 482/Sand Lake Rd.	SR 15/Hoffner Ave.	1.80	Multimodal/Context Sensitive Improvements	Planning Study completed	PE/CST	\$1,275,000 (PE only) ②
6 Orange Co.		SR 434/Alafaya Tr.	SR 50	McCulloch Rd.	3.00	Multimodal/Context Sensitive Improvements	Planning Study completed	PE/CST	\$2,347,500 (PE only) ②
7 Winter Park	4084291	SR 15/600/US 17/92 & Lee Rd. Extension	Norfolk Ave. SR 15/600/US 17/92/	Monroe St. Webster Ave.	2.00 0.25	Construct medians/improve intersections/extend road	PD&E completed	PE/ROW/CST	\$16,000,000
8 Seminole Co.	2402167 2402164	SR 46	SR 415	CR 426	7.50	Safety Improvements - Phase 1 Widen to 4 Lanes - Phase 2	PE 2014/15 PD&E underway	CST PE/ROW/CST	\$2,000,000 \$65,000,000
9 Osceola Co./ Kissimmee	4184033	John Young Pkwy.	Pleasant Hill Rd.	Portage St.	2.20	Widen to 6 Lanes & Flyover at Pleasant Hill Rd.	ROW 2016/17	CST	\$39,500,000
10 Orange Co.		SR 535 SR 535	Orange/Osceola Co. Line SR 536/World Center Dr.	SR 536/World Center Dr. I-4	2.00 1.50	Widen to 6 Lanes Widen to 8 Lanes		PD&E/PE/ ROW/CST	\$2,390,000 (PD&E only)

[•] Multimodal/Context Sensitive improvements are non-capacity projects designed to improve traffic flow on constrained roadways without adding lanes. These projects can include such improvements as bicycle & pedestrian facilities (bike lanes, wider sidewalks, etc.), transit improvements (bus rapid transit/BRT, designated transit lanes, bus bays and shelters, etc.) as well as minor intersection improvements, landscaping and drainage improvements that help improve traffic flow on existing roads without adding capacity.

² Priorities 5 and 6 and 10 through 50 are candidate projects for state funds for PD&E and design phases and the only cost estimates for these projects that are currently available are for those phases. The full cost estimates for these projects will also include the right-of-way (if applicable) and construction phases, and these full cost estimates will be shown on this list once they have been provided by the local jurisdictions. Once the full cost estimates for these projects have been provided, the projects may eventually be reprioritized in order to maximize funding equity among the three counties.

MetroPlan Orlando FY 2019/20-2039/40 Prioritized Project List <u>Highway Projects</u>

Surface Transportation Program (SU/DDR) Funds

Priority Number/ Jurisdiction	FDOT Financial Management Number	Project Name or Designation	From	То	Length (Miles)	Work Description	Latest Project Phase Funded	Project Phase Remaining Unfunded	Estimated Remaining Cost (Present-Day)
11 Ocoee		SR 438/Silver Star Rd.	SR 429	Bluford Ave.	0.90	Widen to 4 Lanes		PD&E/PE/ ROW/CST	\$890,000 (PD&E only)
12 Orlando		SR 527/Orange Ave.	Pineloch Ave.	Anderson St.	1.80	Multimodal/Context Sensitive Improvements	Planning Study nearing completion	PE/CST	\$2,000,000 (PE only)
13 Seminole Co./ Casselberry		SR 436	US 17/92	Wilshire Dr.	1.00	Widen to 8 Lanes/ Multimodal/Context Sensitive Improvements		PD&E/PE/ ROW/CST	\$750,000 (PD&E only)
14 Alt. Springs (TRIP #13)		SR 436	Newburyport Ave.	CR 427/Ronald Reagan Blvd.	0.12	Intersection Improvements		PE/ROW/CST	\$250,000 (PE only)
15 Seminole Co. (TRIP #17)		SR 434	SR 417	Mitchell Hammock Rd.	3.60	Widen to 4 Lanes		PD&E/PE/ ROW/CST	\$1,500,000 (PD&E only)
16 Osceola Co.		US 17/92	Polk/Osceola Co. Line	1,900' W of Poinciana Blvd.	4.53	Widen to 4 Lanes		PD&E/PE/ ROW/CST	\$750,000 (PD&E only)
17 Sanford		US 17/92	SR 417	SR 46/1st St.	2.80	Multimodal/Context Sensitive Improvements		PE/CST	\$1,500,000 (PE only)
18 Orange Co./ Orlando		SR 436	Orlando International Airport	Orange/Seminole Co. Line	11.00	Multimodal/Context Sensitive Improvements (to include BRT)		PD&E/PE/ ROW/CST	\$2,500,000 (PD&E only)
19 Orlando		SR 527/Orange Ave.	SR 50	Princeton St.	1.30	Multimodal/Context Sensitive Improvements		PE/CST	\$1,000,000 (PE only)
20 Orlando		Virginia Dr./Forest Ave./ Corrine Dr.	SR 527/Orange Ave.	Bennett Rd.	2.60	Multimodal/Context Sensitive Improvements		PE/CST	\$1,000,000 (PE only)
21 Orange Co.		SR 15/Conway Rd.	at Gatlin Ave.			Add Turn Lanes		PD&E/PE/ ROW/CST	\$500,000 (PD&E/PE only)
22 Alt. Springs		SR 436	1-4	US 17/92	3.00	Multimodal/Context Sensitive Improvements		PE/CST	\$1,500,000 (PE only)
23 Orange Co.		SR 424/Edgewater Dr.	at SR 426/Fairbanks Ave.			Add Turn Lanes		PD&E/PE/ ROW/CST	\$500,000 (PD&E/PE only)

MetroPlan Orlando FY 2019/20-2039/40 Prioritized Project List <u>Highway Projects</u>

Surface Transportation Program (SU/DDR) Funds

Priority Number/ Jurisdiction	FDOT Financial Management Number	Project Name or Designation	From	То	Length (Miles)	Work Description	Latest Project Phase Funded	Project Phase Remaining Unfunded	Estimated Remaining Cost (Present-Day)
24 Orange Co.		SR 500/US 441	at Piedmont Wekiva Rd.			Add Turn Lanes		PD&E/PE/ ROW/CST	\$500,000 (PD&E/PE only)
25 Orange Co.		SR 551/Goldenrod Rd.	SR 408	SR 50	2.00	Multimodal/Context Sensitive Improvements		PE/CST	\$1,432,500 (PE only)
26 Orlando		SR 526/Robinson St.	Rosalind Ave.	Maguire Blvd.	1.89	Multimodal/Context Sensitive Improvements		PE/CST	\$1,000,000 (PE only)
27 Orange Co.		SR 424/Edgewater Dr.	at SR 423/Lee Rd.			Add Turn Lanes		PD&E/PE/ ROW/CST	\$500,000 (PD&E/PE only)
28 Longwood		US 17/92	Shepard Rd.	Dog Track Rd.	2.50	Multimodal/Context Sensitive Improvements		PE/CST	\$1,500,000 (PE only)
29 Orange Co./ Orlando		SR 436	Orlando International Airport	Orange/Seminole Co. Line	11.00	Multimodal/Context Sensitive Improvements (to include BRT)		PD&E/PE/ ROW/CST	\$5,400,000 (PE only)
30 Casselberry		SR 436	Wilshire Dr.	Orange/Seminole Co. Line	3.50	Multimodal/Context Sensitive Improvements		PD&E/PE/ ROW/CST	\$2,250,000 (PD&E/PE only)
31 Orange Co.		SR 426/Aloma Ave.	SR 436	Orange/Seminole Co. Line	1.50	Multimodal/Context Sensitive Improvements		PE/CST	\$1,185,000 (PE only)
32 Orange Co.		SR 482/Sand Lake Rd.	SR 500/US 441	SR 527/Orange Ave.	2.30	Multimodal/Context Sensitive Improvements		PE/CST	\$1,695,000 (PE only)
33 Orlando		SR 50	Bumby Ave.	Old Cheney Hwy.	1.90	Multimodal/Context Sensitive Improvements		PE/CST	\$1,500,000 (PE only)
34 Orlando		SR 552/Curry Ford Rd.	Crystal Lake Dr.	SR 436	2.03	Multimodal/Context Sensitive Improvements		PE/CST	\$1,000,000 (PE only)
35 Orange Co.		SR 423/Lee Rd.	at I-4			Add Turn Lanes		PD&E/PE/ ROW/CST	\$500,000 (PD&E/PE only)
36 Orlando		SR 435/Kirkman Rd.	SR 482/Sand Lake Rd.	SR 50	7.00	Multimodal/Context Sensitive Improvements		PE/CST	\$500,000 (PE only)
37 Alt. Springs		SR 434	Maitland Blvd.	SR 436	2.00	Multimodal/Context Sensitive Improvements		PE/CST	\$750,000 (PE only)

MetroPlan Orlando FY 2019/20-2039/40 Prioritized Project List <u>Highway Projects</u>

Surface Transportation Program (SU/DDR) Funds

Priority Number/ Jurisdiction	FDOT Financial Management Number	Project Name or Designation	From	То	Length (Miles)	Work Description	Latest Project Phase Funded	Project Phase Remaining Unfunded	Estimated Remaining Cost (Present-Day)
38 Seminole Co.		US 17/92	Lake Mary Blvd	SR 417	1.00	Widen to 6 Lanes		PD&E/PE/ ROW/CST	\$500,000 (PD&E only)
39 Orange Co.		SR 500/US 441	at Plymouth Sorrento Rd.			Add Turn Lanes		PD&E/PE/ ROW/CST	\$500,000 (PD&E/PE only)
40 Orlando		SR 50	N. Tampa Ave.	Hughey Ave.	1.40	Multimodal/Context Sensitive Improvements		PE/CST	\$750,000 (PE only)
41 Orlando		SR 500/US 441	SR 50	Clarcona-Ocoee Rd.	4.80	Convert roadway segment from rural to urban		PE/CST	\$750,000 (PE only)
42 Orlando		SR 50	SR 435/Kirkman Rd.	N. Tampa Ave.	3.10	Multimodal/Context Sensitive Improvements		PE/CST	\$500,000 (PE only)
43 Seminole Co.		SR 434	SR 436	Montgomery Rd	2.50	Widen to 6 Lanes		PD&E/PE/ ROW/CST	\$1,000,000 (PD&E only)
44 Osceola Co.		SR 500/US 441	US 192	Osceola Pkwy.	2.25	Multimodal/Context Sensitive Improvements		PE/CST	\$1,000,000 (PE only)
45 Osceola Co.		US 17/92	Poinciana Blvd.	Pleasant Hill Rd.	3.10	Multimodal/Context Sensitive Improvements		PE/CST	\$500,000 (PE only)
46 Osceola Co.		SR 535/Vineland Rd.	US 192	Orange/Osceola Co. Line	1.06	Widen to 6 Lanes		PD&E/PE/ CST	\$1,000,000 (PD&E only)
47 Osceola Co. (TRIP #10)		CR 525/Neptune Rd.	Partin Settlement Rd.	US 192	3.96	Widen to 4 Lanes		PD&E/PE/ ROW/CST	\$750,000 (PD&E only)
48 Osceola Co.		CR 527/Orange Ave.	Osceola Pkwy.	Orange/Osceola Co. Line	0.54	Widen to 4 Lanes		PD&E/PE/ CST	\$500,000 (PD&E only)
49 Osceola Co.		CR 530/Simpson Rd. CR 530/Simpson Rd.	US 192 Hilliard Isle Rd.	Fortune Rd. CR 531/Boggy Creek Rd.	1.25 3.20	Widen to 4 Lanes Widen to 4 Lanes		PD&E/PE/ ROW/CST	\$750,000 (PD&E only)
50 Osceola Co.		CR 534/Hickory Tree Rd.	Hunting Lodge Rd.	US 192	5.10	Widen to 4 Lanes		PD&E/PE/ ROW/CST	\$750,000 (PD&E only)

MetroPlan Orlando FY 2019/20-2039/40 Prioritized Project List Management & Operations Projects

Priority Number	Jurisdiction	Project Name or Designation	From	То	Length (Miles)	Work Description	Latest Project Phase Funded	Project Phase(s) Remaining Unfunded	Estimated Remaining Cost (Present-Day)
①	Orange Co. Osceola Co. Seminole Co.	Traffic Signal Coordination	Regionwide			Coordinate traffic signal timing on various corridors	PE underway	CST	\$650,000
1	Edgewood	Orange Ave.	Gatlin Ave.	Holden Ave.	0.10	Intersection enhancement	PE underway	ROW/CST	\$425,000
2	Altamonte Springs	Maitland Blvd. (westbound)	Maitland Summit Blvd.	SR 434 off-ramp	0.50	Add auxiliary lane	PE underway	ROW CST	\$500,000 \$1,500,000
3	Kissimmee	John Young Pkwy.	at Oak St.			Intersection rechannelization	PE 2013/14	ROW CST	\$400,000 \$1,500,000
4	Orange Co.	Vineland Ave.	at SR 535			Improve intersection	PE 2013/14	CST	\$1,500,000
5	Orange Co.	Corporate Blvd.	at Alafaya Tr.			Improve intersection	PE 2013/14	CST	\$500,000
6	Orange Co.	Powers Dr.	at North Ln.			Improve intersection	PE 2013/14	CST	\$500,000
7	Orlando	Citywide Pedestrian Traffic Signals	throughout City of Orlando			ADA Traffic Signal System Improvement (including audible pedestrian signals)		CST	\$2,500,000
8	Orange Co.	Wallace Rd.	at Dr. Phillips Blvd.			Improve intersection	PE underway	CST	\$1,100,000
9	Orange Co.	Barber Park Access Rd.	at Gatlin Ave.			Improve intersection	PE 2014/15	CST	\$1,000,000
10	Orlando	ITS Masterplan Update	throughout City of Orlando			Update Citywide ITS Master Plan		PE	\$200,000
11	Seminole Co.	Fiber Expansion Project	Various Links			ITS/Fiber Project	PE 2014/15	CST	\$1,300,000
12	Seminole Co.	CR 419	at Lockwood Blvd.			Improve intersection		CST	\$275,000
13	Seminole Co.	SR 434	at Sand Lake Rd			Improve intersection		CST	\$650,000
14	Orlando	City of Orlando ATMS	Throughout City of Orlando			Travel Time System		PE CST	\$200,000 \$500,000
15	Osceola Co.	County Adaptive Travel Time System	Various Corridors			ITS Adaptive System Equipment		PE CST	\$100,000 \$1,000,000
16	Osceola Co.	Cypress Pkwy.	at Pleasant Hill Rd.			Mast Arm Signal		PE CST	\$30,000 \$220,000

The traffic signal coordination project is a high-priority project that will need to be funded in the near future. The TTC recommended including this project at the top of the M&O list without a priority number since this is an ongoing project from year to year.

MetroPlan Orlando FY 2019/20-2039/40 Prioritized Project List Management & Operations Projects

Priority Number	Jurisdiction	Project Name or Designation	From	То	Length (Miles)	Work Description	Latest Project Phase Funded	Project Phase(s) Remaining Unfunded	Estimated Remaining Cost (Present-Day)
17	Orange Co.	Orange County ATMS Phase 4	throughout Orange County			Expansion of ATMS		Design/Build	\$3,691,000
18	Seminole Co.	Seminole County ATMS	throughout Seminole County			Expansion of ATMS		Design/Build	\$3,119,000
19	Orlando	CCTV expansion	various			Instal CCTV at 10 locations		CST	\$75,000
20	Orlando	Ethernet Upgrade	Metrowest Blvd.	Hiawassee Rd.		Convert to Ethernet		CST	\$500,000
21	Orlando	Controller assembly replacement Phase 1				Replace traffic signal controller at 14 locations.		CST	\$300,000
22	Orlando	Controller assembly replacement Phase 2				Replace traffic signal controller at 14 locations.		CST	\$300,000
23	Orlando	Controller assembly replacement Phase 3				Replace traffic signal controller at 14 locations.		CST	\$300,000
24	Orlando	Controller assembly replacement Phase 4				Replace traffic signal controller at 14 locations.		CST	\$300,000
25	Orlando	Fiber Optic Network asset management system	Citywide			Implement asset management system including inventory		PE	\$500,000
26	Orlando	City of Orlando ATMS	throughout City of Orlando			Expansion of ATMS		Design/Build	\$1,676,000
27	Osceola Co.	Osceola County ATMS	throughout Osceola County			Expansion of ATMS		Design/Build	\$1,313,000
28	Kissimmee	City of Kissimmee ATMS Phase 1				15 ATMS traffic signals		CST	\$2,000,000
29	Orange Co.	Waterford Lakes Pkwy.	at Lake Cypress Cir.			Improve intersection		PE CST	\$75,000 \$150,000
30	Orange Co.	Woodbury Rd.	at Lake Underhill Rd.			Improve intersection		PE CST	\$200,000 \$910,000
31	Orange Co.	Woodbury Rd.	at Waterford Lakes Pkwy.			Improve intersection		PE CST	\$75,000 \$150,000
32	Orange Co.	Woodbury Rd.	at Golfway Blvd.			Improve intersection		PE CST	\$200,000 \$480,000
33	Orange Co.	Woodbury Rd.	at SR 50			Improve intersection		PE CST	\$150,000 \$360,000

March 2015

MetroPlan Orlando FY 2019/20-2039/40 Prioritized Project List Management & Operations Projects

Priority Number	Jurisdiction	Project Name or Designation	From	То	Length (Miles)	Work Description	Latest Project Phase Funded	Project Phase(s) Remaining Unfunded	Estimated Remaining Cost (Present-Day)
34	Orange Co.	Sand Lake Rd.	at Sandpoint Blvd.			Improve intersection		PE	\$150,000
35	Orange Co.	Curameng Dr.	at Dean Rd.			Improve intersection		PE CST	\$150,000 \$500,000
36	Seminole Co.	SR 434	at Mitchell Hammock Rd.			Improve intersection		PE CST	\$250,000 \$1,650,000
37	Seminole Co.	SR 436	at Montgomery Rd.			Exten EB dual left turn lanes		PE CST	\$100,000 \$400,000
38	Seminole Co.	Dike Rd.	at Lake Howell HS			Additional turn lanes		PE CST	\$100,000 \$400,000
39	Seminole Co.	SR 419	at US 17/92			Additional turn lanes		PE CST	\$150,000 \$650,000
40	Orange Co.	Roberson Rd.	at Windermere Rd.			Roundabout		PE ROW CST	\$250,000 \$250,000 \$1,200,000
41	Orange Co.	SR 438/Silver Star Rd.	at Hiawassee Rd.			Improve intersection		PE CST	\$250,000 TBD
42	Orange Co.	SR 438/Silver Star Rd.	at Pine Hills Rd.			Improve intersection		PE CST	\$250,000 TBD
43	Orlando	Fiber Optic Extension Dowden Rd.	at Narcoossee Rd.			Extend RCSS to Randal Park, SR 417, Innovation Way		CST	\$250,000
44	Kissimee	ATMS Phase 2				Expansion of ATMS		CST	\$1,800,000
45	Osceola Co.	Osceola Pkwy.	John Young Pkwy.	US 441		Add lanes/Improve intersections		CST	\$2,000,000

Bicycle and Pedestrian Projects

Priority Number	Project Type	Project Sponsor	Project Name or Designation	From	То	Length (Miles)	Work Description	Latest Project Phase Funded	Project Phase(s) Remaining Unfunded	Estimated Remaining Cost (Present-Day)
	ı				ose gaps in the Coast-to-Co					
Φ	RST	Orange Co.	Pine Hills Trail Ph. 3	Clarcona-Ocoee Rd.	Orange/Seminole Co. Line	3.00	Shared Use Path		PE/ROW/CST	\$9,948,000
①	RST	Orange Co.	Clarcona-Ocoee Trail	Pine Hills Trail	Hiawassee Rd.	1.50	Shared Use Path		PE/ROW/CST	\$4,371,600
	RST	FDOT	Seminole/Volusia Gap	Lake Monroe Wayside Park (Seminole Co.)	Spring-to-Spring Trail (Volusia Co.)		Shared Use Path		PE/CST	To be determined
1	SRTS	Seminole Co.	Forest City Elementary School	on Camden Ro	d. & Wessex Rd.	0.52	Sidewalks		PE/CST	\$345,090
2	SRTS	Osceola Co.	Ventura Elementary School		rom Boggy Creek Rd. entura Blvd.	0.79	Sidewalk		PE/CST	\$145,372
3	SRTS	Osceola Co.	Highlands Elementary School	on Green Meadow Cir	r. & N. Beaumont Ave.	0.46	Sidewalks		PE/CST	\$95,856
4	SRTS	Osceola Co.	East Lake Elementary School	333	from Turnberry Blvd. e Breeze Way	0.36	Sidewalk		PE/CST	\$141,617
5	SRTS	Seminole Co.	Spring Lake Elementary School		Ave., Lynchfield Ave., nson Dr., & Trinity Ave.	1.04	Sidewalks		PE/CST	\$399,525
6	SRTS	St. Cloud	Michigan Ave. Elementary School	along 17th S	t. in St. Cloud	0.83	Sidewalk		PE/CST	\$421,756
7	SRTS	Casselberrry	Casselberrry Elementary School		Queens Mirror Cir. & on Lost Lake Ln.	0.01	Sidewalks		PE/CST	\$85,000
8	SRTS	Osceola Co.	Koa Elementary School	on Koa St. from New Ca	astle Ave. to Laurel Ave.	0.72	Sidewalk		PE/CST	\$251,352
9a	RST	Orlando	Shingle Creek Trail Phase 2	Sand Lake Rd.	Oak Ridge Rd.	2.25	Shared Use Path	PE 2011/12	ROW/CST	\$3,000,000
9с	RST	Orange Co.	Shingle Creek Trail Phase 3b	Orange/Osceola Co. Line	Town Loop Blvd.	2.00	Shared Use Path	PE 2011/12	ROW/CST	\$4,000,000
9d	RST	Osceola Co.	Shingle Creek Trail Phase 4	Shingle Creek Park	Orange/Osceola Co. Line	2.60	Shared Use Path	PE 2012/13	ROW/CST	\$3,000,000

Note: The BPAC recommends that 20% of MetroPlan Orlando's set-aside of Surface Transportation Program (SU) funds for bicycle & pedestrian projects and Transportation Alternative (TALU) funds be set aside each year for Safe Routes to School projects (#1-8). The BPAC also recommends that statewide and district-wide TALU funds be directed toward regionally significant trail projects.

The Pine Hills Trail Phase 3, Clarcona-Ocoee Trail and Seminole/Volusia Gap projects will help close the gaps in the Coast-to-Coast Trail system within the MetroPlan Orlando area. As a result, the BPAC considers these to be high-priority projects, and is recommending that these projects be placed at the top of the bicycle & pedestrian section of the PPL without priority numbers, since they are candidates for special funding that could become available, and will <u>not</u> be competing for SU funds with the other projects on the list.

Bicycle and Pedestrian Projects

Priority Number	Project Type	Project Sponsor	Project Name or Designation	From	То	Length (Miles)	Work Description	Latest Project Phase Funded	Project Phase(s) Remaining Unfunded	Estimated Remaining Cost (Present-Day)
10	RST	Sanford	Riverwalk Phase 3	Mangustine Ave.	Central Florida Zoo	2.35	Shared Use Path		PE/CST	\$4,000,000
11	RST	Oviedo	Florida National Scenic Trail Connections	Lockwood Road	Harrison Street	1.00	Sidewalk along Evans St., CR 419 & Reed Ave.		PE/CST	\$300,000
12	Mobility	Kissimmee	Downtown Kissimmee Streetscape Phase 1	Broadway Ave. from Ne Sproule Ave. from Chur		0.42	Streetscape		PE/CST	\$3,708,000
13	Mobility	Winter Park	St. Andrews Trail	Cady Way Trail	Aloma Ave.	0.50	Shared Use Path	PE 2014/15	CST	\$1,800,000
14	RST	Orange Co.	West Orange Trail Phase 4	Rock Springs Rd./ Welch Rd. Intersection	Kelly Park & Wekiva Springs State Park	6.80	Shared Use Path		PE/CST	\$5,175,000
15	Mobility	Oviedo	Pine. Ave. Sidewalks			0.60	Sidewalks connecting streets & Cross Seminole Trail		PE/CST	\$308,466
16	Mobility	LYNX	LYNX Systemwide Bicycle Parking				Bike racks & lockers at various LYNX stops		PE/CST	\$269,000
17	Mobility	Orlando	Orlando Main Street District Plans	Audobon Park, Colle South, Ivanhoe V			Develop plans for bicycle & pedestrian improvements		PE	\$300,000
18	Mobility	Kissimmee	Central Ave. Bike & Ped Project	Martin Luther King Blvd.	Donegan Ave.	1.50	Improve bicycling & walking conditions		PE/CST	\$3,000,000
19a	Mobility	Kissimmee	Downtown Kissimmee Streetscape - Phase 2	Dakin Ave Church Monument Ave Church		0.15	Streetscape		PE/CST	\$2,200,000
19b	Mobility	Kissimmee	Downtown Kissimmee Streetscape - Phase 3	Stewart Ave Church Darlington Ave Chu	n st. to Broadway Ave. rch st. to Pleasant St.	0.20	Streetscape		PE/CST	\$2,200,000
20a	Mobility	Orlando	Edgewater Dr. Streetscape	Lakeview St.	Par St.	1.50	Streetscape & bicycle & pedestrian improvements		PE	\$1,000,000
20b	Mobility	Orlando	Edgewater Dr. Streetscape	Lakeview St.	Par St.	1.50	Streetscape & bicycle & pedestrian improvements		CST	\$4,000,000

Bicycle and Pedestrian Projects

Priority Number	Project Type	Project Sponsor	Project Name or Designation	From	То	Length (Miles)	Work Description	Latest Project Phase Funded	Project Phase(s) Remaining Unfunded	Estimated Remaining Cost (Present-Day)
21a	Mobility	Orange Co.	Orange Blossom Trail Pedestrian Enhancement Phase 2a	30th St.	Gore St.	1.40	Upgrade sidewalks; remove impediments; correct ADA violations		PE/CST	\$3,904,000
21b	Mobility	Orange Co.	Orange Blossom Trail Pedestrian Enhancement Phase 2b	Church St.	SR 50	0.90	Upgrade sidewalks; remove impediments; correct ADA violations		PE/CST	\$2,500,000
22	Mobility	Winter Springs	Town Center Sidewalks			0.93	Connector paths & sidewalks along various streets in Winter Springs Town Center		PE/CST	\$292,363
23	Mobility	Casselberry	US 17/92 to Sunset Connector			0.20	Shared Use Path		PE/CST	\$300,000
24	Mobility	Winter Springs	North Village Connectivity			1.40	Sidewalks along various streets in Winter Springs		PE/CST	\$296,204
25	Mobility	Casselberry	Southcot Dr. Sidewalk	Sunset Dr.	Lake Triplett Dr.	0.25	Sidewalk & shared lane markings		PE/CST	\$300,000
26	Mobility	Oviedo	Lake Jessup Ave. Sidewalks	Mitchell Hammock Rd.	Artesia St.	2.00	Sidewalks		PE/CST	\$193,000
27	Mobility	Kissimmee	Downtown Kissimmee Path Connector	US 192	Martin Luther King Blvd.	0.45	Shared Use Path		PE/CST	\$147,500
28	Mobility	Orlando	Citywide Pedestrian Safety Crossing Improvements		Crosswalks along . & Michigan St.		Crosswalks		PE/CST	\$300,000
29	Mobility	St. Cloud	St. Cloud Sidewalks	-	ve., Vermont Ave. mbia Ave.	1.45	Sidewalks		PE/CST	\$294,073
30	Mobility	Osceola Co.	Partin Settlement Rd. Sidewalk	Shady Ln.	Fennel Slough	0.43	Fill sidewalk gap & bridge over canal		PE/CST	\$162,500

Note: Due to the high cost estimates for priorities #19, 20 and 21, the Bicycle & Pedestrian Advisory Committee (BPAC) approved the establishment of a cost cap for the bicycle & pedestrian projects in the Prioritized Project List. Based on the cap adopted by the BPAC, any new project with a cost estimate greater than \$4 million will be broken into phases of not more than \$4 million per phase. As a result of this action, the original project limits of priorities #19, 20 and 21 were split into phases, and this action applies to all future projects on the list.

Bicycle and Pedestrian Projects

Priority Number	Project Type	Project Sponsor	Project Name or Designation	From	То	Length (Miles)	Work Description	Latest Project Phase Funded	Project Phase(s) Remaining Unfunded	Estimated Remaining Cost (Present-Day)
31	Mobility	Longwood	Longwood East Pedestrian Corridors Segments 3 & 4	on Church Ave. & Grant St.		0.60	Widen substandard sidewalks		PE/CST	\$210,000
32	Mobility	Longwood	Longwood South Pedestrian Corridors Segments 1 & 4	on Church Ave. & Warren Ave.		1.00	Widen substandard sidewalks		PE/CST	\$270,000
33	Mobility	Orlando	Orlando Southeast Trail	Medical City Area		1.40	Shared Use Path		PE/CST	\$3,000,000
34	RST	Orange Co.	Little Econ Trail Phase 3	Forsyth Rd.	SR 436	1.07	Shared Use Path with overpass at SR 436		PE/CST	\$4,000,000
35	Mobility	Casselberry	Sunset Dr. Livable Streets Improvement	Button Rd.	Oxford Rd.	1.10	Widen substandard sidewalk & add shared lane markings		PE/CST	\$1,704,555
36	Mobility	Longwood	CR 427	Orange Ave.	Bay Ave.	0.33 Widen sidewalks, on-street parking & streetscaping			PE/CST	\$650,000
37	RST	Seminole Co.	Lake Monroe Loop	along Mellonville Ave. & Celery Rd.		3.60	Shared Use Path		PE/CST	\$3,000,000
38	Mobility	Orlando	Shingle Creek Trail Connector	along Metrowest B	lvd. & Kirkman Rd.	0.74	Shared Use Path		PE/CST	\$300,000
39	Mobility	Longwood	Cross Seminole Trail Connector		m Timocuan Way to le Ave.	1.50	Shared Use Path & Shared Lane Markings		PE/CST	\$300,000
40	Mobility	Kissimmee	Emory Canal Trail South	John Young Pkwy.	Shingle Creek Trail	0.40	Shared Use Path		PE/CST	\$200,000
41	Mobility	Osceola Co.	International Dr.	SR 417	Gaylord Palms Hotel	0.54	Sidewalk		PE/CST	\$178,200
42	Mobility	St. Cloud	17th St.	Canoe Creek Rd.	Missouri Ave.	0.20	Sidewalk		PE/CST	\$62,694
43	Mobility	Osceola Co.	Boggy Creek Rd.	Rustic Dr.	Narcoossee Rd.	0.52	Sidewalk		PE/CST	\$226,418
44	Mobility	Casselberrry	Oxford Rd./ Triplet Lake Dr.		riage Hill Dr./ Queen's Mirror Cir.	0.77	Shared Use Path & Shared Lane Markings		PE/CST	\$930,180
45	Mobility	Kissimmee	Emory Canal Trail North	Mabbette St. US 192	John Young Pkwy. Mabbette St.	1.89	Shared Use Path Bicycle Boulevard		PE/CST	\$580,200
46	RST	Orange Co.	Shingle Creek Trail Phase 3c	Town Loop Blvd.	Central Fla. Pkwy.	3.20	Shared Use Path		PE/CST	\$4,000,000
47	RST	Osceola Co.	Kissimmee-St. Cloud Connector	along C-Gate Cana to East Lake		1.39	Shared Use Path		PE/CST	\$703,570

X-13 March 2015

Bicycle and Pedestrian Projects

Priority Number	Project Type	Project Sponsor	Project Name or Designation	From To (N		Length (Miles)	Work Description	Latest Project Phase Funded	Project Phase(s) Remaining Unfunded	Estimated Remaining Cost (Present-Day)			
48	Mobility	Longwood	Florida Central Pkwy. Connector	along Fla. Central Pkwy., Bennett Dr. & Commerce Way from SR 434 to North Ln.				1.21	Sidewalk & Shared Lane Markings		PE/CST	\$800,000	
49	RST	Orlando	Fill Gaps in Orlando Urban Trail	from Magnolia Ave. to Park Lake St. at Orange Ave. & from South St. to Orlando Health SunRail stop			Shared Use Path		PE/CST	\$4,000,000			
50	SRTS	Osceola Co.	Buenaventura Blvd. Safe Routes to School	Sidewalks along north side of Buenaventura Blvd.			•			Sidewalk		PE/CST	\$244,448
51	Mobility	Orlando	Downtown Orlando Bicycle Study	Community Redevelopment Area of Downtown Orlando			Planning Study for bicyclist accommodation		Study	\$200,000			
52	Mobility	Kissimmee	Toho-Valencia Trail Phase 2		l Slough to Valencia ty College		Shared Use Path		PE/CST	\$295,038			
53	Mobility	Casselberry	Quail Pond Circle Connectivity	· ·	Ik between Sunset Drive & acord Park		Shared Use Path		PE/CST	\$287,000			
54	RST	Osceola Co.	Fortune/Lakeshore Trail	along Fortune Road & Lakeshore Blvd. from US 192 to Georgia Blvd.			Shared Use Path		PE/CST	\$2,808,000			
55	RST	Orange Co.	Pine Hills Trail Phase 2	Silver Star Rd.	Clarcona-Ocoee Rd.		Shared Use Path		PE/CST	\$1,591,942			
56	RST	Orlando	East/West Trail Connector	Bruton Blvd.	Inglewood Elementary School		Shared Use Path		PE/CST	\$2,500,000			

Bicycle and Pedestrian Projects (Unranked)

Priority Number	Project Type	Project Sponsor	Project Name or Designation	From	То	Length (Miles)	Work Description	Latest Project Phase Funded	Project Phase(s) Remaining Unfunded	Estimated Remaining Cost (Present-Day)
	Mobility	Orlando	I-4 Pedestrian Bridge & Ivanhoe Gateway	New Hampshire St.	Ivanhoe Blvd.	0.30	Pedestrian Bridge across Lake Ivanhoe next to I-4		PE/CST	To be determined
@	Mobility	Longwood	Longwood East Pedestrian Corridors Segment 2	on Grant St. from to Oran	3	0.60	Widen substandard sidewalks		PE/CST	\$170,000
@	Mobility	Longwood	Longwood South Pedestrian Corridors Segment 2	on Church Ave. from Reiter Park to Transmission Line		1.00	Widen substandard sidewalks		PE/CST	\$230,000
@	Mobility	Longwood	Longwood South Pedestrian Corridors Segment 3	on Church Ave. & Rangeline Rd. from Transmission Line to E.E. Williamson Rd.		1.00	Widen substandard sidewalks		PE/CST	\$220,000

① The I-4 pedestrian bridge project is unranked since the City of Orlando is requesting funding for the project other than SU funds.

② These Longwood Pedestrian Corridor projects were added to the list as unranked by the BPAC since they did not meet the BPAC's minimum scoring requirements for prioritization but are considered to be important for linkage with the other Longwood Pedestrian Corridor projects (#30 and 31) and for their proximity to the Longwood SunRail station.

MetroPlan Orlando FY 2019/20-2039/40 Prioritized Project List Transit Projects

Project Ranking	Project Description	Estimated Remaining Cost (Present-Day)	Funding Sources	Responsible Agency	Consistent with Transit Development Plan?	Comments
1	OIA Connector Spur Design/Construction Phases	\$225,000,000	FTA/FDOT/Local	FDOT	No	Rail connection from the SunRail Main Line south of the Sand Lake Road station to OIA. FDOT is attempting to enter into the project development phase with FTA in the summer of 2014.
1	Operating Assistance	\$1,000,000 \$478,000 \$9,038,000 \$127,300,000	DU (Sec. 5311) DS	LYNX	Yes	Fixed Route operating and ADA cost. Includes SunRail feeder service.
1	Capital Cost of Contracting	\$2,000,000	FTA Sec. 5307	LYNX	Yes	Federal assistance for the capital costs of contracting with private providers for demand-response and PickUpLine service.
1	Seniors/Individuals with Disabilities Program	\$1,500,000 \$500,000		LYNX	Yes	Enhanced mobility projects for the special needs of transit dependent populations beyond traditional public transportation and ADA complementary paratransit services.
1	Downtown Orlando Bus Rapid Transit System Expansion Project Development Phase	\$3,200,000	FTA Sec. 5309 Candidate Private, LF	LYNX/Orlando	Yes	North/South expansion of the Lymmo system in downtown Orlando. LPA adopted in 2012. Phase includes NEPA, Preliminary Engineering - survey, station areas, typical sections.
2	Purchase Transit Coaches	\$11,992,000 \$6,538,000 \$4,366,000	XU	LYNX	Yes	New buses for replacement of retired buses and service expansion. Includes 60-foot buses.
2	Purchase Commuter Vans	\$1,068,000 \$267,000		LYNX	Yes	New vans for replacement of retired vans and service expansion.
2	Facility Improvements/Equipment	\$2,000,000 \$500,000		LYNX	Yes	Capital expenditures for upgrades to operating and administrative facilities. This includes the cost of depreciation of vehicles and maintenance facilities provided by private contractors for public transportation service during the contract period.
3	Associated Capital Maintenance and Support Equipment	\$13,000,000 \$3,250,000	FTA, FDOT, LF Candidate LF	LYNX	Yes	Associated support equipment needed to service and maintain the bus fleet.
4	Passenger Amenities	\$2,000,000	FTA, LF, Private	LYNX	Yes	Shelters, signs, benches, trash receptacles and kiosks throughout the region.
4	Downtown Orlando Bus Rapid Transit System Expansion Construction Phase	\$32,000,000	To be determined	LYNX/Orlando	Yes	North/South expansion of the Lymmo system in downtown Orlando.
5	Corridor Express Service	\$1,600,000	LF, Private, FDOT Cand.	LYNX	Yes	Expanded express bus service along major corridors in the region. The corridors to be determined by 2012/13 corridor studies & Comprehensive Operations Analysis.

MetroPlan Orlando FY 2019/20-2039/40 Prioritized Project List **Transit Projects**

Project Ranking	Project Description	Estimated Remaining Cost (Present-Day)	Funding Sources	Responsible Agency	Consistent with Transit Development Plan?	Comments		
5	Bus Expansion Operational COA Enhancements	\$26,086,000	LF Candidate	LYNX	Yes	Funds to improve fixed route transit services as determined by the LYNX Comprehensive Operational Analysis.		
5	SunRail Essential Buses (27)	\$11,039,000	FTA, LF, FDOT Candidate	LYNX	Yes	Commuter buses essential to support access to SunRail (within 3 miles of SunRail stations). These are replacement buses needed beyond what will be funded by SunRail.		
5	SR 436 Corridor Premium Transit Corridor Study Phase	\$1,500,000	FTA, FDOT, LF Candidate	LYNX	yes	Based on alternatives analysis study of potential forms of mobility, ie. BRT, LRT, etc., in the SR 436 corridor from Apopka to Orlando International Airport.		
6	Marketing & Consumer Information	\$500,000	LF, Private FTA Sec. 5307	LYNX	Yes	Expanded customer information and marketing of transit services.		
6	Intelligent Transportation Systems/ Customer Information Systems/ Travel Planning	\$3,250,000	LF, Private FDOT/FTA	LYNX	Yes	Continued implementation of capital equipment and software to support and implement new ITS initiatives.		
7	Transit Centers/Super Stops	\$1,650,000 \$413,000		LYNX	Yes	Facilities to accommodate cross town bus routes and connection points for local and regional service.		
8	Kissimmee Intermodal Center	\$12,000,000	FDOT, LF	FDOT/Kissimmee/ Osceola Co.	Yes	Construction of parking garage.		
8Ф	ITS Enhanced Circulator - Flex Bus Construction Phase (Infrastructure)	\$3,783,000	Local/Private/Federal	Altamonte Springs Casselberry Longwood Maitland LYNX	Yes	Expansion of FlexBus within the 4-city service area beyond the 26 stations included in the demonstration project. Infrastructure would include shelters, kiosks, and GIS equipment for the buses.		
8Φ	ITS Enhanced Circulator - Flex Bus Operations	\$3,648,580	Local/Private/FDOT/ Other Service Revenues	Altamonte Springs Casselberry Longwood Maitland	Yes	Operation of expansion of FlexBus service within the 4-city service area. Cost is estimated net annual cost using adjusted costs developed for initial service.		
9	Innovation Way LRT Corridor	To be determined	FDOT, LF, Private FDOT, FTA Cand.	FDOT	Yes	Corridor Study update, design and initial construction of the proposed leg of the LRT system from International Drive to the Innovation Way/Lake Nona/Medical City/Osceola Co. NE District corridor. Subject to availability of funding. PD&E funded in 2014/15.		

¹ No additional federal or state funding will be committed to the FlexBus project (beyond what has already been programmed for the demonstration project in the FY 2013/14-2017/18 TIP) without the review and approval of the MetroPlan Orlando Board.

X-17 March 2015

MetroPlan Orlando FY 2019/20-2039/40 Prioritized Project List Transit Projects

Project Ranking	Project Description	Estimated Remaining Cost (Present-Day)	Funding Sources	Responsible Agency	Consistent with Transit Development Plan?	Comments
9	US 441 Corridor Project Development Phase	To be determined	FDOT, LF, Private FDOT, FTA Cand.	FDOT	Yes	Alternatives Analysis for potential commuter rail service in the US 441 corridor from downtown Orlando to Tavares and Eustis in Lake Co. PD&E funded in 2014/15.
9	Livable/Sustainable Development Support	\$500,000	FTA Sec. 5309	LYNX	Yes	Facility and customer enhancements and innovative services customized to address activity center needs. Projects to be determined.
9	SR 50/UCF Connector Project Development Phase	\$10,000,000	FTA, FDOT, LF Candidate	LYNX	Yes	Based on alternatives analysis study of potential forms of mobility, ie. BRT, LRT, etc., in the SR 50 corridor from the Ocoee/Winter Garden area to east of Alafaya Trail.
9	SR 50/UCF Connector Construction Phase	To be determined	FTA, FDOT, LF Candidate	LYNX	Yes	Based on alternatives analysis study of potential forms of mobility, ie. BRT, LRT, etc., in the SR 50 corridor from the Ocoee/Winter Garden area to east of Alafaya Trail.
10	SR 436 Corridor Premium Transit (BRT, LRT, etc) <i>Design/Construction Phases</i>	\$15,000,000	FTA, FDOT, LF Candidate	LYNX	yes	Based on alternatives analysis study of potential forms of mobility, ie. BRT, LRT, etc., in the SR 436 corridor from Apopka to Orlando International Airport.
10	Kissimmee Corridor/US 441 Premium Transit Corridor Study Phase	\$1,500,000	FTA, FDOT, LF	LYNX	Yes	Conduct a Corridor Study in the US 441 corridor from SR 528 to south of US 192.
10	I-Drive Area Fixed Transit Circulator System Study	To be determined	FTA LF, Private	Orange Co.	Yes	Study to evaluate potential technologies that can be utilized in implementing a circulator transportation system in the vicinity of the Orange Co. Convention Center.
10	International Drive Area Intermodal Station	\$15,000,000	FTA/FDOT/LF	LYNX/Orange Co.	Yes	Design and construction of an intermodal station at International Drive and Canadian Court on property owned by Orange Co.
10	Fourth Operating Base - Phase II Design, Construction, & Equipment Phases	\$12,000,000 \$3,000,000	FTA Sec. 5309 Candidate LF	LYNX	Yes	Costs related to construction of satellite operating and maintenance base in the northern part of LYNX's service area.
10	US 192 BRT Design/Construction Phases	\$5,000,000 - PE \$14,700,000 - CST	To be determined	Osceola Co.	Yes	New BRT on US 192 from US 27 to Shady Lane (Florida's Turnpike). Alternatives Analysis with a selected LPA was completed in December 2013.
10	LRT from SR 528 to Central Pkwy. System Construction and Fixed Guideway Operating Costs	\$1,046,900,000	FTA, FDOT, LF	FDOT	Yes	Costs related to construction and operation of 20-miles of LRT from Altamonte Springs to Orlando to the Orange Co. Convention Center.
11	Kissimmee Circulator Service - Streetcar Design/Construction Phases	\$1,500,000 - PE \$13,503,000 - CST	To be determined	Kissimmee	Yes	New streetcar running from proposed SunRail stop location in Kissimmee and back.
12	South Corridor Alternatives Analysis Study	\$1,500,000	FTA, FDOT, LF	LYNX	Yes	Alternatives analysis study in the I-4 corridor from Central Florida Pkwy. to US 192 (also known as the Attractions Corridor).

March 2015

MetroPlan Orlando FY 2019/20 - 2039/40 Prioritized Project List Candidate Projects for Transportation Regional Incentive Program (TRIP) Funds (FY 2014/15 and Beyond)

_						•							
Project ID#	Project Sponsor	Project Name	From	То	Length (miles)	Work Description	Project Phase(s)	Fiscal Year	Estimated Cost of Phase(s) (Present Day)	TRIP Funds Requested	Matching Funds Previously Provided	Additional Matching Funds to be Provided	Total Matching Funds
1	Orange Co.	SR 528/BeachLine Expy.	at Innovation Way		2.00	New Grade Separated Interchange	CST	2015/16	\$52,000,000	\$26,000,000	\$0	\$26,000,000	\$26,000,000
2	Osceola Co.	Boggy Creek Rd. (Simpson Rd.) Phase I	Myers Rd.	Boggy Creek Rd. Intersection	1.88	Widen to 4 Lanes	CST	2014/15	\$31,225,000	\$15,612,500	\$6,500,000	\$9,112,500	\$15,612,500
3	LYNX	Expand Bus Fleet				Purchase 20 new buses	Purchase	2015/16	\$12,000,000	\$6,000,000	\$0	\$6,000,000	\$6,000,000
4 (STP #3)	Seminole Co. & Oviedo	SR 426/CR 419	Pine Ave.	Bishop Dr.	1.96	Widen to 4 Lanes	PE/ROW/CST	2017/18	\$51,000,000	\$24,700,000	\$17,300,000	\$9,000,000	\$26,300,000
5	Orange Co.	Boggy Creek Rd.	CR 530/Simmons Rd.	SR 417	1.50	Widen to 4 Lanes	ROW <u>CST</u> Total	2014/15 2017/18	\$5,600,000 \$9,500,000 \$15,100,000	\$2,800,000 <u>\$4,750,000</u> \$7,550,000	\$0 <u>\$0</u> \$0	\$2,800,000 <u>\$4,750,000</u> \$7,550,000	\$2,800,000 \$4,750,000 \$7,550,000
6	Osceola Co.	Neptune Rd. Phase III	Old Canoe Creek Rd.	US 192/441	0.49	Widen to 4 Lanes	CST	2016/17	\$9,500,000	\$4,300,000	\$150,000	\$5,050,000	\$5,200,000
7	LYNX	South Operating Base				Design and Construct a south bus operating base to replace temporary base in Kissimmee.	Design/ Build	2015/16	\$14,000,000	\$7,000,000	\$0	\$7,000,000	\$7,000,000
8 (STP #2)	Seminole Co.	SR 434 at CR 427	Wilma St.	Myrtle St.	0.37	Add dual left & right turn lanes	PE/ROW/CST	2016/17	\$15,000,000	\$5,000,000	\$1,000,000	\$9,000,000	\$10,000,000
9	Orange Co.	CR 438A/Kennedy Blvd.	SR 434/Forest City Rd.	Wymore Rd.	1.80	Widen to 4 Lanes	ROW <u>CST</u> Total	2015/16 2018/19	\$12,000,000 <u>\$15,000,000</u> \$27,000,000	\$6,000,000 <u>\$7,500,000</u> \$13,500,000	\$0 <u>\$0</u> \$0	\$6,000,000 <u>\$7,500,000</u> \$13,500,000	\$6,000,000 <u>\$7,500,000</u> \$13,500,000
10a (STP #47)	Osceola Co.	Neptune Rd. Phase IIa	Partin Settlement Rd.	Canal (Turnpike Bridge)	2.28	Widen to 4 Lanes	PE/ROW/CST	2019/20	\$30,680,000	\$7,500,000	\$1,400,000	\$21,780,000	\$23,180,000
10b (STP #47)	Osceola Co.	Neptune Rd. Phase IIb	Canal (Turnpike Bridge)	Old Canoe Creek Rd.	1.17	Widen to 4 Lanes	PE/ROW/CST	2019/20	\$19,000,000	\$7,000,000	\$377,000	\$11,623,000	\$12,000,000
11	LYNX	Pine Hills Superstop				Design and Construct a Super Stop to support LYNX transit operations in Pine Hills. Will replace a former Super Stop located at Parl Promenade.	Design/ Build	2014/15	\$1,700,000	\$850,000	\$0	\$850,000	\$850,000
12	Winter Springs	Michael Blake Blvd.	SR 434			Intersection Improvements	PE/CST	2014/15	\$608,000	\$250,000	\$258,000	\$100,000	\$358,000
1———	1			l .	1	1	1	1					

Note: For funding equity purposes regarding TRIP funds, MetroPlan Orlando's policy is that, for any TRIP funding allocation for the MetroPlan Orlando area in FY 2014/15 or FY 2015/16, each of the three counties will receive a percentage of the allocation based on population percentages, with Orange County receiving 64%, Seminole County receiving 21.3% and Osceola County receiving 14.7%. Each of the counties will then set aside 22% of their TRIP funding allocations for LYNX projects. If MetroPlan Orlando receives a TRIP funding allocation in FY 2014/15 or FY 2015/16, Orange County's share of those funds will be used for the SR 528/Innovation Way interchange project (ranked #1 on the list) and the other projects on the TRIP list will remain in their current priorities as shown on the list. However, if MetroPlan Orlando does not receive any TRIP funds in FY 2014/15 or FY 2015/16, and the SR 528/Innovation Way interchange project is funded through construction with funding categories other than TRIP funds and moves off the list, Orange County's next priority, the 4-laning of Boggy Creek Road from Simmons Road to SR 417 (ranked #5 on the list), will move up to the #1 priority on the TRIP list, since Orange County has not had any projects funded with TRIP funds since FY 2008/09. For FY 2016/17 and beyond, MetroPlan Orlando's TRIP funding allocation will not be divided into percentages for the counties, and the projects on the TRIP list will be funded based on priority and the availability of TRIP funds and local matching funds.

MetroPlan Orlando FY 2019/20 - 2039/40 Prioritized Project List Candidate Projects for Transportation Regional Incentive Program (TRIP) Funds (FY 2014/15 and Beyond)

					•	1 1 201 II TO and Be you							
Project ID #	Project Sponsor	Project Name	From	То	Length (miles)	Work Description	Project Phase(s)	Fiscal Year	Estimated Cost of Phase(s) (Present Day)	TRIP Funds Requested	Matching Funds Previously Provided	Additional Matching Funds to be Provided	Total Matching Funds
13 (STP #14)	Seminole Co.	SR 436 at CR 427 Intersection improvements	Newburyport Ave	RR Crossing	0.16	Add left turn lanes & access modifications	ROW/CST	2016/17	\$2,500,000	\$1,225,000	\$75,000	\$1,200,000	\$1,275,000
14	Seminole Co.	SR 436	Maitland Ave (CR 427) Weathersfield Ave.	Palm Springs Dr Lynchfield Dr.	0.50 0.50	Add 4th Lane - Aux Iane	PE/CST	2015/16	\$3,250,000	\$1,625,000	\$0	\$1,625,000	\$1,625,000
15	Orlando	President Barack Obama Pkwy. Phase 2	Metrowest Blvd.	Raleigh St.	0.80	New 4-Lane Divided Roadway	PE <u>CST</u> Total	2013/14 2014/15	\$1,895,000 <u>\$12,286,000</u> \$14,181,000	\$0 <u>\$7,090,500</u> \$7,090,500	\$1,200,000 <u>\$0</u> \$1,200,000	\$695,000 <u>\$5,195,500</u> \$5,890,500	\$1,895,000 <u>\$5,195,500</u> \$7,090,500
16	Osceola Co.	Boggy Creek Rd. (Simpson Rd.) Phase II	Hilliard Isle Rd.	Osceola Pkwy. (Myers Rd.)	1.4	Widen to 4 Lanes	ROW/CST	2017/18	\$14,700,000	\$4,000,000	\$2,550,000	\$8,150,000	\$10,700,000
17 (STP #15)	Seminole Co., Oviedo & Winter Springs	SR 434	SR 417	Mitchell Hammock Rd.	3.42	Widen to 4 Lanes	PE/ROW/CST	2020/21	\$31,000,000	\$15,500,000	\$0	\$15,500,000	\$15,500,000
18	Orlando	Econlockhatchee Tr.	Lee Vista Blvd.	Curry Ford Rd.	2.30	Widen to 4 Lanes	PE <u>CST</u> Total	2014/15 2016/17	\$1,250,000 <u>\$14,600,000</u> \$15,850,000	\$0 <u>\$7,925,000</u> \$7,925,000	\$0 <u>\$0</u> \$0	\$1,250,000 <u>\$6,675,000</u> \$7,925,000	\$1,250,000 <u>\$6,675,000</u> \$7,925,000
19	Osceola Co.	Shady Lane	Partin Settlement Rd.	US 192	0.55	Widen to 5 Lanes	ROW/CST	2021/22	\$16,900,000	\$6,000,000	\$630,000	\$10,270,000	\$10,900,000
20	Oviedo	Mitchell Hammock Rd.	SR 426	Lockwood Blvd.	0.50	Intersection improvements	PE/ROW/CST	2016/17	\$2,500,000	\$1,250,000	\$0	\$1,250,000	\$1,250,000
21	Orange Co.	Hamlin Rd. Extension	New Independence Pkwy.	Tiny Rd.		New 4-Lane Road	PE/ROW/CST	2015/16	\$8,000,000	\$4,000,000	\$0	\$4,000,000	\$4,000,000
22	Lake Mary	Rinehart Rd.	W Lake Mary Blvd.	CR 46A	2.08	Widen to 6 Lanes	PE/CST	2018/19	\$10,000,000	\$5,000,000	\$0	\$5,000,000	\$5,000,000
23	Orlando	Boggy Creek Rd.	SR 417	Jetport Dr.	6.90	Widen to 4 Lanes	ROW <u>PE/CST</u> Total	2017/18 2018/19	\$20,000,000 \$42,700,000 \$62,700,000	\$10,000,000 <u>\$21,350,000</u> \$31,350,000	\$0 <u>\$0</u> \$0	\$10,000,000 <u>\$21,350,000</u> \$31,350,000	\$10,000,000 \$21,350,000 \$31,350,000
24	Seminole Co.	CR 46A	Orange Blvd.	Cherry Laurel Dr.	1.07	Widen to 6 Lanes	PE/CST	2018/19	\$10,000,000	\$4,900,000	\$100,000	\$5,000,000	\$5,100,000
25	Orlando	President Barack Obama Pkwy. Phase 3	Raleigh St.	Old Winter Garden Rd.	1.10	New 4-Lane Divided Roadway	PE <u>CST</u> Total	2016/17 2018/19	\$2,606,000 <u>\$16,895,000</u> \$19,501,000	\$0 <u>\$9,750,500</u> \$9,750,500	\$0 <u>\$0</u> \$0	\$2,606,000 <u>\$7,144,500</u> \$9,750,500	\$2,606,000 <u>\$7,144,500</u> \$9,750,500

X-20 March 2015

Section XI

MetroPlan Orlando Transportation Improvement Program Abbreviations & Acronyms

Abbreviations and Acronyms

Funding Codes - Federal:

AC Advanced construction funds for federally funded projects; combined with other federal funding

codes (Examples: ACIM, ACNH, ACSE, ACSU, etc.)

CM Federal Congestion Mitigation funds

DFTA FHWA funds transferred to FTA

DU FTA pass-through funds

EB Federal Equity Bonus funds

FAA Federal Aviation Administration funds

FCO Federal Fixed Capital Outlay funds

FTA Federal Transit Administration funds

FTAT FHWA Transfer to FTA

HPP Federal High Priority Project funds

HRRR Federal High Risk Rural Road funds

HSP Federal Highway Safety Program funds

IM Federal Interstate Maintenance funds

NH Federal National Highway System funds for principal arterials

PL Federal planning funds

RED Federal redistribution of funds

RHH Federal Rail-Highway Crossings Hazard funds

SA Federal Surface Transportation Program funds with no population restrictions

SN Federal Surface Transportation Program funds - mandatory non-urban

SP Federal Railroad Protective Device funds

SR Federal Railroad Hazard Elimination funds

SR2E Federal Safe Routes to School funds – either infrastructure or non-infrastructure

SR2S Federal Safe Routes to School Infrastructure funds

SU Federal Surface Transportation Program funds for urban areas with a population of over 200,000

which may be used for highway, transit or bicycle & pedestrian projects at the discretion of the

MPO

TALT/TALU Federal Transportation Alternative Funds for bicycle & pedestrian projects

TIMP Federal Transportation Improvement funds

Funding Codes - State:

BRP State Bridge Replacement funds

BRRP State Bridge Repair and Rehabilitation Program funds

CIGP State County Incentive Grant Program funds

D Unrestricted State Primary funds

DDR State District Dedicated Revenue funds

DDRF State District Dedicated Revenue matching funds

DEMW State Environmental Mitigation funds - Wetlands

DI State Inter/Intrastate Highway funds

DIH State Designated In-House funds

DIRS State funds for advanced acquisition of intrastate corridors

DIS State funds for projects on Strategic Intermodal System (SIS) facilities

DPTO State Public Transportation Office funds

DS State Primary funds for highways and public transit

DSB5 State funds for Beachline Expressway

DWS State weigh station funds

GMR State General Revenue funds for projects on Strategic Intermodal System (SIS) facilities

LF Local funds used for federal/state funded projects

LFF Local funds for matching the federal allocation

LFP Local funds for participating

PKBD Florida's Turnpike Enterprise Master Bond fund

PKLF Local support for Florida's Turnpike Enterprise projects

PKYI Florida's Turnpike Enterprise funding for new turnpike facility improvements

PKYR Florida's Turnpike Enterprise funding for rehabilitation/resurfacing, correcting deficiencies of

existing facilities

SIB1 State Infrastructure Bank funds

STED Strategic Economic Corridors funds

TDDR State Transportation Disadvantage funds - DDR use

TDTF State Transportation Disadvantage Trust Fund

TO05 Toll Operations - Beachline Expy. (east)

TO11 Toll Operations - OOCEA System

TM11 State maintenance funds for Orlando-Orange County Expressway Authority facilities

TRIP State Transportation Regional Incentive Program funds which require a 50% funding match from

local governments and operating agencies

Funding Codes - Local:

CF Construction Funds (Orlando-Orange County Expressway Authority)

CGTF Constitutional Gas Tax funds (Osceola County)

CRA Community Redevelop Agency fund (Orange County)

Gas Tax Local Option Gas Tax funds (Orange County)

GCOF General Capital Outlay funds (Osceola County)

IFT Transportation Impact Fees (City of Orlando)

LAP Local Agency Program

LFS Local funding sources (Osceola County)

LOGT Local Option Gas Tax (Seminole County)

LOST Local Option Sales Tax (Osceola County)

NSP Non-System Project funds (Orlando-Orange County Expressway Authority)

OCST One-cent Sales Tax (Seminole County)

OF Other Funds (City of Orlando)

RIF Road Impact Fees (Seminole County)

R&R Renewal & Replacement funds (Orlando-Orange County Expressway Authority)

TIF Transportation Impact Fees (Orange & Osceola Counties); Tax Increment Financing (City of

Orlando)

TIFCF Transportation Impact Fee Capital Fund (Osceola County)

Project Phase Abbreviations:

ADM Administration

CST Construction -- highway project phase

DSB Design/build

ENV Environmental Mitigation - FDOT highway project phase pertaining to filing permits with the St.

Johns Water Management District and the Florida Department of Environmental Protection

regarding the acquisition of environmentally sensitive land for highway improvements.

INC Incentive funds paid to contractors by FDOT for early project completion

MISC Miscellaneous

MNT Maintenance

OPS Operations

PD&E Project Development and Environment Study -- the project phase scheduled prior to preliminary

engineering for highway projects

PE Preliminary Engineering (design) -- highway project phase

PLN Planning

RCA Roadway Conceptual Analysis (Orange County)

ROW Right-of-Way Acquisition

RRU Relocation of Railroad Utilities

Agency & Committee Abbreviations:

BPAC Bicycle & Pedestrian Advisory Committee

CAC Citizens' Advisory Committee

CFRTA Central Florida Regional Transportation Authority (operates under the name LYNX)

FAA Federal Aviation Administration

FDOT Florida Department of Transportation

FHWA Federal Highway Administration

FTA Federal Transit Administration

GOAA Greater Orlando Aviation Authority

MAC Municipal Advisory Committee

MPO Metropolitan Planning Organization

OOCEA Orlando-Orange County Expressway Authority

RCID Reedy Creek Improvement District

TDLCB Transportation Disadvantaged Local Coordinating Board

TTC Transportation Technical Committee

Miscellaneous Abbreviations:

AA Alternatives Analysis

CMS Congestion Management System - projects that improve the traffic flow on existing roadways

without adding lanes to the roadways. May include such projects as intersection improvements,

adding turn lanes, etc.

CR County Road

DEIS Draft Environmental Impact Statement

FEIS Final Environmental Impact Statement

ETDM Efficient Transportation Decision Making - a state program designed to initiate the social and environmental review of major highway and rail projects at an earlier stage than was done previously in order to alleviate potential conflicts before a project goes into production HOV High-Occupancy Vehicle - special lanes on a limited access freeway set aside for vehicles with two or more occupants during morning and afternoon peak travel times ITS Intelligent Transportation System -- a system of safety and congestion management devices being utilized on I-4. Consists of surveillance cameras used by the Florida Highway Patrol to locate and clear accidents, etc., as well as electronic signs that notify drivers of traffic conditions MAP-21 Moving Ahead for Progress in the 21st Century - Federal transportation bill signed into law in 2012 M&O Management & Operations - relatively low-cost projects such as intersection and traffic signal improvements that help alleviate traffic congestion on roadways without adding capacity **OUATS** Orlando Urban Area Transportation Study -- the formal transportation planning process of the Orlando Urban area MPO SIS Transportation facilities considered by FDOT to be essential to Florida's economy, such as limited access freeways, major commercial airports, rail lines and stations, bus terminals, intermodal centers, waterways, seaports and spaceports SR State Road TIP Transportation Improvement Program